# SCARSDALE

A Heritage History

## SCARSIDALE STORY A Heritage History

Helen Lorraine Hultz

COPYRIGHT © 1987 BY HELEN LORRAINE HULTZ.
ALL RIGHTS RESERVED INCLUDING REPRODUCTION
IN ANY FORM WITHOUT WRITTEN PERMISSION.

PUBLISHED BY THE EVANS PUBLISHING COMPANY MORRISTOWN, NEW JERSEY IN A LIMITED EDITION.

LIBRARY OF CONGRESS CATALOG CARD NUMBER 86-082780.
TEXT IN THE CALLIGRAPHY OF HELEN LORRAINE HULTZ.
PRINTED BY MARK LITHOGRAPHERS, MORRISTOWN, NEW JERSEY.
BOUND BY LO GATTO BOOKBINDING, INC., EAST RUTHERFORD, NEW JERSEY.

DISTRIBUTED BY
THE SCARSDALE HISTORICAL SOCIETY
EDA L. NEWHOUSE, PRESIDENT

### Photographs by Scarsdale's beloved Mary Andrews

#### **Scattered Credits**

Subject	Photographer
400 Mamaroneck Road	Richard M. Lederer, Jr.
Griffen - Griffen Avenue	Carl Albert Newlin
Daniel D. Tompkins Marker	Robert Phillips
Secor Homestead	Chauncey Tompkins Secor
Apple Tree Barn	Dorothy Silverstone
221 Old Army Road	Frank MacGregor Smith

Richard M. Lederer, Jr. Village Historian, Scarsdale Columnist, *The Scarsdale Inquirer* 

<sup>&</sup>quot;Helen Hultz's book, a culmination of over forty years' work, promises to be the most comprehensive history of Scarsdale ever to be done, in the past or in the future. It will be a 'forever' contribution..."

For My 13eloved Father
Ervin Hultz

Son of David Holtz/Kultz

and Lucinda Crum

who spoke to me of distant love,

of family ties, and laid

frayed ends of Time in my hands

and For My Beloved Brother


Robert Lee Hultz

Son of Ervin Hultz and

Sophia Chappuis

who filled my childhood years

with magic



13 ronx River stillness hushed, silence glorified

Placid flow through woodland lends special beauty.

Serene in its centuries - old bed it magically claims in watery shadows its tree clad banks and rift of sky.

#### Arrowed to Solitudes

Boulders scattered haphazardly in the stone scarred stream bed impart alluring beauty to the River Bronz.

Over and over again cycles of seasons repeat, dramatize anew those tacit strangers.

tulled by caress of quiet waters, washed by rain, buffeted by winds, gripped by cold, warmed by sun, cradled by stars a this, the recurring lot of these veterans of Time.

sometimes these stone intruders make waters foam and race in glee.

Sometimes the mock islands, ramparts of a water kingdom, surrander an outpost to a sea gull that fearless, alights.

Sometimes the dark forms accent leaf fall that drifts slowly by trailing color patterns round them.

single file in broken, interrupted line they seem steppingstones, relics of a vanished causeway only giantstread.

Submarqed by riving flood the great rocks await receding flow whence they reappear unvanquished.

hing in chilled waters when the river brink is traced with icy fringe river rocks likewise are gurdled with ice.

hat the river "steam" bewhickered with quivering vapors that rise, hover, linger as river fog trapped between banks, "tis then boulders don invisible clocks.

As mannequine of the blizzard featured, transformed, boulders wear puffs of snow likewed to bellowing, glearwing sails. Yet those derelicts of ages past budge not, content to stay, silent witnesses of the ancient heritage that belongs to Scaredale.



Remnant of searred woodland

set with boulders, strewn with rock, darkened by towering trees,

#### Out of a 13 equiling 12 ast

Scarsdale, Scarsdale ~ deep, deep its roots, ages old beyond all power to say before its name was bestowed. Its name lays claim even to those nameless years, for it besits a terrain marked with catachysm and tumult of creation. When ancient it fell captive and lay clutched in the grip of an Ice Age. Twas then to a timeless count hills and vales were gouged and carved and rocks scratched. When the ice mantle receded and disappeared, left was a sculptured form set with scattered boulders from out the North. Thereafter, throughout yet another age, in response to the rhythm of changing seasons the region was transformed into forested woodland of primeval beauty.

The name that acknowledges so aptly the heritage of time was given by Calels Heathcote. It dates to 1701. That year his land elevated to manor status was created into "the Lordship and Manor of Scarsdale". The name chosen in deference and devotion to his homeland links Scarsdale in America to Britain; ancient history. It derives from the Hundred of Scarsdale counted among lands wrested from powerful Anglo-saxon tribesmen by William the Conqueror. As such the name appears in the Domesday survey that undisputed record of conquest. Scarsdale, a borrowed name, a name that bridges the old world and the new.

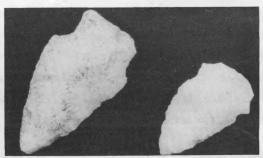
As if by some strange twist of fate or fortune events that occurred during the seventeenth century touched not a naming. Isolation ended, silence shattered, documentary history began but scarsdale yet to be is merely unmistakenly identified by descriptive location. How providential that throughout the sixteen hundreds when it came under dominion of two foreign kingdoms, was conveyed and reconveyed, it remained nameless, a wilderness unchanged.

The history of the years when scaredale locale was brought to attention of kings is preserved in records recognized as priceless treasures.

In 1640 the woodlands came within the bounds of the purchase made by Dutch Governor Keift through Cornelius Van Thienhoven for the West India Company.

A map depicting Dutch sovereignty entitled port Belgii dated 1655 and published in Amsterdam foreshadows transition years. The work attributed to Nicholas Toannis Visscher designates the region as domain of red men. The name Siwanoys declares claim of the mohegan tribesmen from the Sound to the River Bronz called by them Ahquahung. That territory theirs to roam with impunity, theirs by undisputed right.

However, sparse finds only, but very few projectile points of stone have ever been found to confirm the one time presence of the Siwanoy unto the furthest reaches of their territory.



An Indian burial ground recited as a bound mark in an old Cornell Deed is greater proof. As also, the Indian Line a specified bound at the North Charted in 1774 by Charles Webb.

Six years after the famed Visscher map was printed title to the region was signed away to one John Richbell.

Richbell, a trader from England, then residing in Oyster Bay had lately come to Long Island by way of the West Indies. In accordance with an agreement signed at Barbadoes and in keeping with instructions, Richbell purchased land on the Main from Indian proprietors.

The story of that day is told in the "Indian 12 eed" dated 23 October 1661. Wappaquewann in his own right and by order of his "brother" Manahatahan and with the consent of other Indian,

the declared rightful owners

"...doe this day alienate & estainge from mee my heires to assignes forever, these three necks of land with all the Meadows Rivers + Is lands thereunto belonging, also the sd. Richbell or his assignes may freely feed cattle or cutt timber twenty miles Northward from the marked Trees of the Necks."

Seardale thereby is but part and parcel of Richbell; commonly called Mamaroneck lands.

Almost at once Kichbell's title was threatened and held in questionable right. Caught in intrigue and rivalry of the times Indian "owners" including Wappaquewam resold the same lands the month following to a rival merchant by name. Thomas Revell. Controversy ensued, years of investigation and litigation followed.

December 24, 1661 Richbell applied to the Dutch government for a "Ground Brief" or the right to purchase from the Indians. He also applied for a "Transport" or Patent. Decision was made at length in Richbell's favor by Governor Stuyvesant and his Council and a Dutch Patent granted.

When the English took over New Amsterdam in 1664 the 10utch Patent was confirmed. Richbell had records entered of these disputed days. On May 13, 1666 the 1661 10eed was recorded at his request. Affidavite by subscribing witnesses and by Wappaquewarn were also put on record. Likewise a second 10eed that Richbell acquired 6 june 1666 further confirmed his original "Indian 10eed".

John Richbell received an English Patent for his land 16 October 1668 in the twentieth year of the reign of Charles the Second.

Title secured, John Michbell with pride and gallantry honored an obligation incurred in the West Indies.

Acknowledging that the "saile" was in return "for valuable considerations of certaine goods formerly delivered + payd unto me by Mrs. Margarett Parsons upon the Island of St. Christophers in Americae" John 12ichbell grants

"a part of a greater tract of land formerly purchased by me of the Indians, Natives, Proprietors and more lately confirmed unto me by the Right Konorable

Ffrancis Lovelace ... "

The 1seed was witnessed and signed 14 November 1668.

A - 30

Two days later Mrs. Parsons conveyed the same to her daughter Ann, wife of John Richbell. Thus in consideration of natural love and token of affection and dutiful behavoir, Ann Richbell acquired East Neck lying between Mamaroneck River and Pipin's 13rook and a third of the land mentioned in the Patent above Westchester Path which included Scarsdale.

On 23 April 1669 John Richbell himself executed a liointure Deed for the self-ame lands. Therein identified as John Richbell, Gentleman, he gave, granted, enfeoffed and settled upon John Rider of the City of New York these lands for the use and behoofe of Ann Richbell his wife.

Snatches from the Indonture describe the parcel to be held in trust by Rider, his executors and administrators for the said Ann in recompence of dower and to provide her a stay of living after the decease of John Richbell.

"all that tract of land where I now live called the fast neck

to run eastward betwirt the creeke that divides the Great Neck and the Momorronock River

"all the land as well north into the woods above Westchester Path twenty miles

"the land; below ye path southward toward; the sound

"the messuage and dwelling house and all other buildings thereon"

The clause of exemption wherein John Richbell reserved unto himself the right should be survive his wife to bequeath the premises by Will to all or some of the children of Ann never came to pass. John Richbell died the 26 day of July 1684.

The 12eed to John 12ider entered at fort James in New York 29 April 1669 was twice recorded in Westchester records 5 April 1668 and again on June 6, 1696.


A - 238

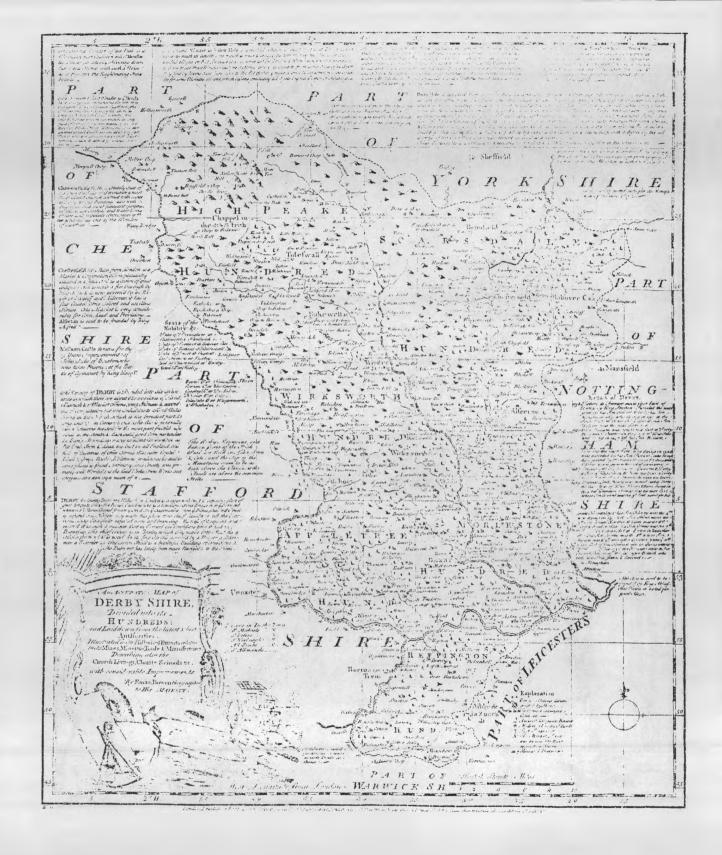
The Royal Patent granted to John Richbell was not recorded until after his death. The historic document conchectin language of kingly majesty appears in Liber A-77 of Westchester County archives entitled "A Record of the Pattent of Mistress Ann Richbell of Momorrenak" recorded May first 1686.

A - 77

With full right and authority Ann Nichbell widow, relict of John, near the close of the century negotiated for the sale of Nichbell lands to Caleb Heathcote.

The curious years came to an end. That web of chance begun in the West Indies which ensuared Scaredale gave up its nameless prize.





Antiquity Totters, tades

Realties that transcend dream, that transcend yearning await fulfillment at the coming of Caleb Heathcote.

This sixth son of "Sir Gilbert Heathcote, Knight of Chesterfield in Scarsdale, County Berby, England" arrived in America in 1691, late in the year.

His revered and distinguished heritage long of Derbyshire henceforth appears, is incorporated in Colonial setting.

In an old and venerable City Record transcribed from the official Roll published in 1885 by The New-York Historical Society the name of caleb Heathcote head, the List of Freemen in 1692.

> Freemen made in the Mayorality of Abraham De Peyster Esqr.`

March 30th. Caleb Heathcote, 1692.

Robert Mellen,

April 1st. James Salmon, Paul Baugnioux,

13. Peter Villeponteaux,

14. William Day, May 3<sup>d</sup>. Paul Droilhet,

August 26. Andrew Faucott,

September 30. Robert Anderson, October 25st. Robert Downs, Merchant,

December 20th. Andrew Groves,

William Gray,

The New-York Historical Society

1692 begins entries listing Caleb Heathcote in the original Grantee Index for Westchester County Singular, startling hy record that commences William and Mary King and Queen. Incongruously thereafter follow names of notables, names of commoner, interspersed with Indians.

under the seal of the sovereigns caleb Heathcote is named among others of beloved and faithful subjects as a member "of our Council in our Province of New York". By the same instrument their Majesties grant unto their "loveing subject Caleb Heathcote" power - power "to administer ye oathes unto all officers Civill + Military of the County of Westchester" The date 27 January 1692.

Thus with royal assent the career of "caleb Heathcote Gentleman Colonist" as 12r. 12 ixon Ryan Fox 50 knowingly styled him is launched.

Interim years that precede Manor 12ays highlight certain events that in retrospect stand out as foundation stones. caleb Heathcote in keeping with the mercantile tradition of his family as merchant adventurers engaged in extensive trading.

In 1693 while a member of the Provincial Council he was appointed Judge of the Court of Common Pleas.

He linked his name permanently to the history of Trinity Church as leader of a group called "The Managers of the Church of England in New York".

Parishes of Westchester were constituted under the 1693 Church Act. Caleb Heathcole became a Senior Warden of Westchester Parish in 1695.

1696 Caleb Heathcole acquired lotts in Westchester. He succeeded in having the village created a "130rough Town" and became its first Mayor. He was elected Colonel of the Militia. The Town granted him the right to construct mills on the Hutchinson River and he erected a grist mill.

19 October 1696 Heathcote in company with others executed the "Wampus" hand 12eed wherein Siwanoy chief: Patthunke, Wapetuck and Cohawney relinquished title to Land around North Castle.

Heathcote as one of "Nine Great Partners" bought a large tract of land in Dutchess County.

13ut it was in his own name, his name only, that Colonel Calels Heathcote with the ascribed dignity Mayor of the 13urrough Towne of Westchester was party to the Deed from Ann Richbell December 23, 1697. The date of that record so elaborately expressed

"... made the three and twentyth of December in the yeare of our Lord one thousand six hundred ninty & seven, and in the ninth yeare of our sovereignes 12 eign, William the third over England, Scotland France and Ireland, Kinge 12 efender of the faith ..."

With utmost meticulous care the Indenture is designed to secure and quarantee and quard clear title. The entire weed of feoffment that John Richbell gave to John Rider recounted. Therein reads anew

"... there had beene a marriage long since had and solemnized, between the said sohn Richbell and Ann". Now Ann Richbell is party to these presents which relinquish "the neck of land where she now dwelleth" for six Hundred Vounds

Following the confideration agreement, bounds of the parcel are repeated using identical words whereby Ann Richbell did "grant, bargaine & sell, conveigh, release + confirme" the same.

For the last time scarsdale is conveyed as part of "All the land as well north into the woods above Westchester Path twenty miles".

Ann Richbell reserved unto herself for her lifetime "the said dwelling house where she now liveth with the orchard, pasture and garden platt thereto adjoining, as also six acres of salt meadow and two acres of cleared upland on the neck".

Then at the decease of Ann Richbell the reserved portion is

"to be and remaine unto the said Caleb Heathcote his heir and assignes forever with all the before mentioned premises".

#### Indian weed of 30 march 1701

"Witnesseth that the said Patthunck, Beaupo, Kohawney. and Wapetuck, &c., for and in consideration of a certain sum of good and lawful money to them in hand paid, at or before the ensealing and delivery of these presents, by the said caleb Heathcote, the receipt whereof the said Patthunck, Beaupo, Kohawney, Wapetuck, &c., doth hereby acknowledge themselves therewith to be fully satisfied and contented and paid and thereof and therefrom do acquit, exonerate and discharge the said Caleb Heathcole, his heirs, executors, and administrators have given, granted, sold, bargained, alienated, enfeoffed, and confirmed, and do by these present give, grant, bargain, sell, alienate, enfeoffe and confirm unto the said Caleb Heathcote, his heirs and assignees forever, all our right, title, and interest in a certain tract of land lying and being in the county of Westchester, bounded as follows: To begin on the west side at southermost end of a ridge known by the name of Richbell's or Horse ridge, at a great rock, and so to run a north-north-west line to 13 roncks's river, and on the eastermost side with Mamaroneck river, and from the head thereof to 13 roncks's river, to have and to hold the said bargained premises, with every of the appurtenances thereunto belonging to the said Caleb Heathcote, his heirs and assignees, forever, and the said Caleb Heathcote, his heirs, executors, administrators, and assignees, shall and may at all times hereafter, and from time to time, peaceably and quietly have, hold, we, occupy, and enjoy, all and singular the herein before mentioned bargained premises, with their and every of their appurtenances, without the let, hindrance or molestation of them the said proprietors, their heirs or assignees. In witness whereof they have hereunto set their hands and seals, the day above written.

signed sealed and delivered in the presence of us,

Ann Mullington
13 enj. Collier
John Cooke The mark of
Kaokquerin Wonatera

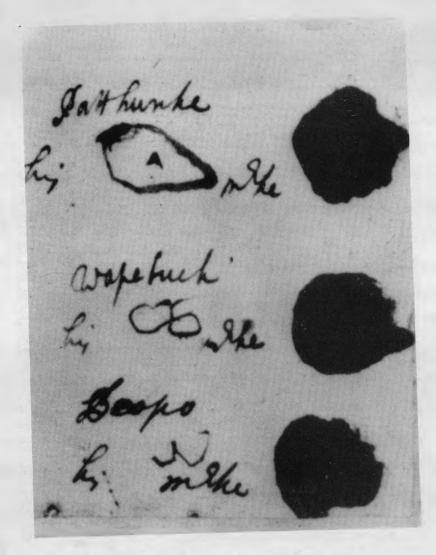
Patthunck 13eaupo Cohawney Wapetuck

"This Indenture made the twenty fourth day of ffebruary in the year of our Lord one thousand seven hundred tone/two betwirt Patthunke 13eopo Wapetuck Indian Proprietors of the one Part and Caleb Heathcote of Mamoranock Gentleman of the other part wittnesseth that the said Patthunke Beopo + Wapetuck in Consideration of a good and Certain Summe of Current hawfull summe of money of the Province to them in hand paid att or before Enjealing + delivery of these presents the receipt whereof the said Patthunke Beopo Wapetuck do hereloy Acknowledge + themselves therewith to be fully satisfyd contented + paid + thereof + therefrom do acquitt Exonerate + discharge the said Caleb Heathcote his Heirs Executors + administrators have given granted bargained sold alienated enflorfed + Confirmed + do by these presents 13 argain sell alienate enfforf + Confirm unto the said caleb Heathcote his Heirs + Assignes forever a Certain parcell or tract of Land lying + being in the County of Westchester in the Province of Newyorke butted + bounded as followeth Eastwardly by the Marked trees or westermost bounds of a Certain tract of Land sold by the said 13eopo Patthunke Wapetuck + Cohamney to the said Heathcote bearing date the thirtyth day of March one thousand seven hundred + one Northwardly by 13 ronxes River Southwardly + Westwardly by Henry flowlers purchase + others to have + to hold the said Bargained premises with Every of their apurtenance; thereunto belonging to the said Caleb Heathcole his Heirstassignes for Evert It shall + may be hawfull that he the said Caleb Heathcole his Heirs Executors + assignes shall + may att all times + hereafter + from time to time peaceably + quiettly to have hold use Occupie + Enjoy all + singular the herein before recited premises with their + every of their apurtinances without the lett hindrance or Mollestation of them the said Patthunke 13eopo + Wapetuck or any by from or under them In wittness whereof the said Pattlumke 13eopo+ Wapetuck have hereunto sett their hands + seals the day + date above mentioned


Signed sealed the livered in the presence of

John y Cooke his mark Patthunke Wapetuck 13eopo

They Indenting make the hearty fruit has of february of the year of our one thought from harden to one for Choice Ribbank Brops weferful James Broporeton of fine Bail & Call Keekest of Majormand Gentleman of the other part withruffeth that the fiel Tathunke Beofo V wafethet in Confidention of a joint Cortain fummer of Current lawfall fumme of money of this Dormain to them in Tand fait att or before Engealing & believes of they prejunts the receift whenof the faid Lathande Brops & wapetuck to wenty a knowledge & Kin-Missith to be fully Satisfy Contented their therefor to acquit Enouvate & hickory Wie fair Call Heethet his Hen; Exementer Latining hater have given greated bargamed for alienated reflected Confirmed & To by these fregents Borgam sell a linete inflore " confirm note the fit Call Hast ate his Herri & affering for home a loctor fareell or back of land Going Hing in the Country of westerly to in the Trounce of Merigade butted House of followethe Restrondy by the Mits bree or westerment bounds of a Cortain hail of land foll of the faid Bropo Bathunk Wapehul & Cohewney to the faid Heatheate bearing date the thirty the Lay of March one Shouland frame headend your Northwestly my Sooney Some fullwoodly & Westwardly by Henry Howless purchase of others to have I to had the faid Bargained printly with wary of their aportionary farcults selonging to the faid Caleb Heatheate his Herri. Saffyais for Ever & It flat Viney be lawfull hat he the fair Caleb Historic by Herry Trueton & affigure hall V may all time hereafter from time to home process ably & quiet to have had ale Occupie Hayon all Thogalow the horain before vents primity with their & Every of their aportionery without the let Kindonne or Mollertation of them the faid Rattender Grope & Wepshel is any by from or under them In withough whereof the faid Lattambe Bropo & wegetich fave breunts fet him hands Geal the day thate above mentioned higher hales I believed in the presence of Jathunke Li Dage Lancather Tyming. Jaseph purdy watehuch 4. Co. 16 the Carle Besto



Andran Seed for the fand It feed of Eaglehoter Long 24 Feb 1701



Courtexy of The New-York Historical Society

#### Caleb Heathcote

Lord of the Manor of Scarsdale whose demasne atop Heathcote Hill has been described as a large double brick manor house with gardens, spacious lawns, offices, out buildings and negro quarters.



The New-York Historical Society

The dignity bestowed in the fourteenth year of the reign of William the Third is declared as couched in the king's words "--- it is our royal will and pleasure, that the sd. Lordship and Mannour shall from honceforth be called the Lordship and Mannour of Scarsdale"

In response to petition by Caleb Heathcote. the grant was given at fort William Henry in the City of New York under the great seal of the Province.

The covered document bear the signature John Nanfan Lt. Governour & Commander in Chief of the Province of New York and territories depending thereon in America.

The exact and recognized bounds of the Manor of Scaradale

are set and described in the grant.

"Beginning at a marked tree by Mannororiack River wich is the eastermost side of the Northern bounds of Mamoronack Township, being about two miles from the country road & to run along the sd. River to the head thereof & thence on a north line untill eighteen miles from the said marked tree is compleated; westerly, beginning at a marked tree or a great rock being the westermost part of the northern bounds of the aforesed township, being about two miles from the country road, & thence to run northerly eighteen miles as the line on the eastermost side of the said land runeth, including in the sd. Mannor his eighth part of the two miles laid out for the town of Mannoronack, with the lott he now liveth on, & the lott bought of Alice Hatfeild, with the land & meadows below westerly to a path to him belonging by virtue of his deeds? conveyances, parte of with land within ye bounds aforesd. was purchased by ino. Richbell from ye Native Indian Proprietors web sd. Tino. Richbell had a grant & confirmation for ye same Coll fra Lovelace, late Gov! of ye sd. Province, Eye right of yesd. Ino. Richbell therein is legally vested in the sd. Caleb Heathcole, & other parte has been purchased by ye sd. Caleb Heathcote of ye Native Indian Proprietors."

Manor bounds do not encompass land in the White Plains. The grant specifically denies inclusion because of existing dispute between Caleb Heathcote and men of the over title.

Uncontested the bounds in the Deeds of Confirmation whereby Caleb Heathcole secured from Natives the land within the far reaches of his claun ~ and turned the year 1701 Scardale's Indian Year.

Time long since added further distinction. Searsdale is hailed as the last manor grant in America given by an English monarch.

A weed dated in 1702 ties to the "Wampus" land deal, so called. It relates to land purchased from Indians in 1696, purchased by a group of which Caleb Heathcote was member.

Letter, Patent granted "in the first yeare of our Sovereign Lady Anne" for the large tract around North Castle also included a small tract in Scaridale.

Especially significant is the Deed signed June 25 whereby Caleb Heathcote identified as "of the manor of scardale, in the country of Westchester" acquired full title to the small parcel from his partners "for divers good causes and considerations n

In the Indenture, Liber C-248, bounds of the small tract twice recited match description in the first Indian Dead

for cardale.

... begining westerly at a great rock on the westermost side at the southermost end of a ridge known by the name of Richbell's or Horse Ridge, and from thence northwest and by north to Broncks River; easterly begining at a markt tree at the eastermost side on the southermost end of the said ridge and thence north to Brunks River. "

signatures of the various Grantor add an arresturg quality to the Deed. The importance of the document the group of partners signed is further emphasized by repetition ten times throughout their names repeat.

13 anne Cozens, Robert Wallers, Cornelius De Peyster, Lancaster Syms, John Cholwell, Peter Mathews, heigh Atwood, Robert Lurling, Richard Slater,

Mathew Clarkson

All acknowledged the release 15 12 ecember 1702 before Philip French, Mayor of New York.

Beryamin Collier, Register, entered the record 12 acember 23, 1702.

An heirloom, the journal of Madam Knight, presents a glimpse of Mamaroneck in 1704. On the return lap of her overland journey made horseback from Boston to New York Sarah Knight wrote as entry for 22 December

mak, a neet, though little place, wha mavigable River before it, one of the pleasantest I ever see - Here were good Buildings, Especialy one, a very fine seat, who I had heard was a very fine Gentleman.

The New York Public Library Actor, Lenox and Tilden Tourdations

Another remnant from the past dramatically reappeared. The second Indian toed came up for sale in Philadelphia. The historic document was listed among several Heathcote records offered by order of R. Tilghman Johnston, Executor of the late col. Millard F. Bingham. Advertised in Catalogue No. 1297 of Stan V. Hankels, Auction Commission Merchant as

"2. Indian weed dated Feb. 24, 1701. 2.
Betwixt Patthunke, 13eopo and Wapetuck,
Indian Proprietors, of the one part &
Caleb Heathcote, &c., for Land in Westchester
County, New York. Signed by the three
Indian Chiefs with their marks, witnessed
by 705. Purdy, Lancaster Syms, and by
Tino. Cooke with his mark. Folio. Very rare.

Sold! Sold to George W. Field of Scaredale in 1922 according to a record of Harry Miller Lydenberg also of Scaredale and Director of The New York Public Library 1934-1941. As a Scaredale resident Mr. Field presented the old Deed to the Town Club. The Colonial treasure hangs in the Scaredale Public Library.

Colendar of Manor Days

Many an olden Manor Day slipped into the Past, ended, its story dona. Certain days remain jewel bright leept in their antique setting.

Timeworn, garbed in tattors, reappears, July 22 of 1710 when "for sundry just services" caleb Heathcote conveyed "one acker of land" to John 12hoads. Bounds exact and marked speak quaintly from the old mutilated record.

"13EGINNING at a large black oak marked - soward of ye 12 lain where ye frame for iohn 12 hodes house now lyeth thence running toward one hundred to a white oak tree marked white ... white 12 lain path & thence one hundred rod to ye black oak aforesd."

£ - 5

special sale days return in historic procession across the years 1715, 1716, 1717. Fach confirms belief and policy of Caleb Heathcote to sell manor Lands, to sell outright.

Lands sold that locate within scarsdale bounds identify as being in the manor of scarsdale as opposed to sale of lands lying in Mamaroneck.

Wilderness to Farms. Deeds perforce make use of natural features to establish markers from which bound lines run. Vaque unto perplexing thus becomes understanding thereof. Conjecture further confuses interpretation. Time at length may reveal exact locations as old descriptions revised, repeat in after years.

Many first Grantees came as strangers, left as strangers. A numbered few unlike the will.o-the-wisp folk stayed and became for long part of Scarsdale Story.

29 April 1715

caleb Heathcote fully satisfied and contented with the receipt of £ 50 from Peter Win of Maroneck, Yeoman, granted him fifty acres in the Mannor of Scarsdale near Ogden's meddow.

running from ye burch saplin on ye southwest corner of his easterly bounds, thence thirty eight rod to a Wallnut tree and thence twelve foot to a stake from thence two hundred? twelve rod westerly to a popler saplin? thence thirty eight rod to a red take being ye corner bounds of John Gidneys land aforesaid so running to ye first mentioned burch.

"AND ye said Peter Win, his heirs & assigns forever shall yearly pay ye sum of Nine pence in silver money yearly to us said caleb Heathcote his heirs + assigns in full of his share of all quit rent due to ye Crown from ye manner of scarsdale.."

13 inch
Nove. 13 udd and Joseph Fowler subscribed as witnesses.
30 April 1715 Caleb Heathcote acknowledged his voluntary act
and deed before Joseph 13 udd. A true copy of the original
was entered by W. Forster, Clerk.



for £ 50 of good and lawfull money of New York caleb Heathcote conveyed to John Gedney of Mamaroneck "One certain tract of land, situate, tying & being in ye Mannor of SCARSDALE neare Ogdens Meadow".

"13EGINNING at a large chestnut tree marked on all four sides in ye presence of Capt. Joseph 13 udd, Leiutat. Moses knap, Peter Winn & Hope Carpenter & running thence two hundred & twelve rods east & by north to a stake fourteen foot at ye southward by a white oak stadle marked on all four sides west & by south, thence north & by west thirty eight rods to a burch saplin, thence two hundred & twelve rods to a red oak saplin, west & by south & thence thirty eight rods to ye aforesaid chestnut tree & this said tract of land is in quantity fifty acres.

"TOGETHER with all & singular ye meadows, runs, streams, water courses, woods, underwoods, trees & timber with all other benefitt & priveledges & appurtenances whatsoever to ye same belonging or in anywise appertaining."

The Deed was signed by Caleb Heathcote in the presence of nosel Budd and John his Roods.

The Deed was signed by Caleb Heathcote in the presence of nosel Budd and John his Roods.

The Deed was signed by Caleb Heathcote in the presence of nosel Budd and John his Roods.

The Deed was signed by Caleb Heathcote in the presence of nosel Budd and John his Roods.

The Deed was signed by Caleb Heathcote in the presence of nosel Budd and John his Roods.

The Deed was signed by Caleb Heathcote in the presence of nosel Budd and John his Roods.

The Deed was signed by Caleb Heathcote in the presence of nosel Budd and John his Roods.

The Deed was signed by Caleb Heathcote in the presence of nosel Budd and John his Roods.

The Deed was signed by Caleb Heathcote in the presence of nosel Budd and John his Roods.

Land along the Scaredale. Mamaronack line was sold to Francis Nelson of Mamaronack, Carpenter. To him, his hairs & assigns forever for & 50 was granted

" All yt a certain tract or lottment of land fifty acres of land scituate lycing & baing within ye Mannor of ICAR(DALE aforesaid butted & bounded as followeth: Westerly by a wallnut tree being ye westermost bounds of ye lost of ground now in possession of John & Banjamin Griffin formarly belonging to John Bloodgood. thence running one hundred & sixty rod to a stake nina foot to eastward of a marke red oak tree at 40 oast corner of 42 lott formerly belonging to Peter Hatfield thence northwest fifty rod to a stake about five foot to ye westward of a market chartnut buch, thance southwest one hundred & sixty rod to a wallnut stadle market on all four sides & thance fifty rods to ye wallnut tree aforeid. "

ios. 13ndd and iosoph Cleator signed in witness.
The same day Caleb Heathcote acknowledged the sale before ios. 13ndd. A true copy of the original 12eed was entered by W. Forster, Clerk 1 April 1723.

Caleb Heathcote conveyed and confirmed unto monathan mills of mamaroneck, rooman, sixty-three acres of land.

"13 EGINNING att a walnut stadle
being ye northwest bounds of Ffrancis Nelsons lott
thance running northwest sixty rodd to a stake
with a heap of stones round it
thence one hundred & sixty rodd northeast
to a white stake betweet two walnutts stadles
thence southeast sixty six rod to a white oak stake
by ye northwest corner of Ffrancis Nelsons lott
on ye eastside."

ios. Budd and John Roods witnessed as Caleb Heathcote set his hand and seal to the record

"ye fourth day of May in ye record year of ye Raign of our roversigns Lord George
King of Great Brittain, Afrance & Ireland."



#### 2 february 1716

Eleazer Gidney of Mamaroneck purchased within the Manor of Scarsdale eighty acres by estimation for £ 62.

"13EGINNING at a red oak tree which is a corner bound of a lott of land number eight, thence running a northwest course thirty five degrees, northerly by market trees till it meets with Mamaroneck River one hundred & thirty two rods, then running down ye so. River till it meet with a red oak tree standing by ye so kiver market on two cides, thence down ye river till it meets with a shake bark walnut tree being ye eastermost corner of land bought by said Eliezer Gidney of William Venior, thence to ye red oak tree first mentioned."

Once, twice, thrice 22 April 1717 repeats to date Scarsdale Deeds given by Caleb Heathcote - registered Deeds.

memorable otherwise.

The land conveyed locates in fox Meadow. Since sold and released by Patthunck, Beaupo, Cohawney and Wapetuck the tract had been surveyed and platted. Long troddon, the old Indian trail across the bounds had been widened and improved \_ a highway leading from Eastchester to the White Plains.

In keeping, all three Grantees identify as "of Eastchester"

for £ 249 caleb Heathcote granted unto Edmund Tomking of Eastchester "two hundred forty & nine acres

+ half one acre of land more or less".

"... lying scituate and being in this County of Westchester neare ye head of Hutchinsons River in the east side of 13 runchses River E it is buted & bounded as followeth, one hundred + ninety & seaven acres of ye said tract of land begineth at ye southermost corner of John Stanton sland where it joins to ye eight acre loot of meadow as is set forth in ye drafte, thence following ye bounds of the said boot untill it meets with ye highway E soe running alongst ye said highway untill untill it meek with John Hiatk, it being one hundred E eighty rock in bredth, thence running north sixty four degrees west to ye said Brunckses river be four mentioned thence alongst ye said river to John Stantons land; thence alongst ye john stantons land and to ye fire mentioned bounds.

"Together with ye other fifty two acres of land lying on ye east side of ye said highway as is sett fourth in the draft by Mr. Berian ye Surveyor...".

for £ 124 paid by Moses Taylor of the Town of £astchester, 13lacksmith, Coll. Caleb Heathcote conveyed 124 acres "surveyed by Mr. A. 13 errian"

"... Lying situate & being in ye county of Westchester near ye head of Mutchinsons River on ye East side of 13 runks River is butted + bounded as followeth: 13 EGINNING on ye East side of ye Road or highway right over against John Hiath southermost corner thence alongst ye so, hi ... North forty degrees East one hundred seventy & seaven rodds untill it meets with Jino Hiath hand thence running alongst ye so, purchase line south eleaven dogrees west to a Walnut Tree mentioned in the draught thence running north eighty three degrees west to the first mentioned bounds."

£ - 155

Coll. Calela Heathcole sold to Jeremiah fowler of Eastchester 124 acres comprised of three parcels for £127 112/2 acres West of the highway, 7/4 acres East and 43/8 acres

fronting John Stanton and Edmund Tompkins.

... lying situate & being in ye County of westchester neare ye head of Hutchesones River on ye east side of Brunckses River & neare John Traveces Land butted & bounded as followeth to sail, one hundred & twelve acres & half one acre of ye sol tract of land is bounden on ye east to a certain stake it being ye westermost bounds of ye southermost corner of ye befour mentioned John Traveses loot, thence running westerly as ye road or highway is laid out one hundred roads E one half rod, thence running north fifty degrees west to ye before mentioned Brunckses River, thence northerly with ye sd. River one hundred & eight rod to ye sd. Traverer northermost bounds, thence couth fifty three degrees east to ye first mentioned bounds.

Together with a gore of land containing seven & one quarter of an acre of land lying on ye east side of ye said Road or highway;

also efour acres & three eights of meadow fronting to John Stanton & Edmund Tompkins is look as they are sett forth in ye drafte of Mr. 13 erian ye serveir."

## Griffen - Griffin Families

The Griffen Griffin name, part of Manor history from earliest days, dates to 1711. That year John Griffen of flushing, son of Edward and Mary who came to America in 1635, purchased land in Mamaroneck.

Perhaps John Griffen was enticed by the fact that his father had acted as interpreter for John Richbell when he purchased band in Mamaroneck from Indian proprietors.

Howbeit, from John Bloodgood who held title from Caleb Heathcote, John Griffen bought Lot Number 6 in Mamaroneck 9 June 1711.

F - 147

On 22 March 1711/12 Tohn Griffen, Senior and his Wife Elizabeth gave one full moiety of the parcel to John Griffen, Junior.

9 . 397

And 29 June 1721 they granted the other half to their son 13 enjamin Griffen.

F . 142

meantime, 4 April 1715, the brothers John and Benjamin had acquired one hundred ten acres from John Disbrow.

£ . 144

Thus from Long Island two Griffen Family lines were firmly established across the sound in Westchester.

Griffen owned lands extended Northward to the farthermost reach of Mamaroneck

Inevitable that though declared "of Mamaroneck" those selfsame Griffens set foot in scarsdale.

Edward Griffen Mary Edward \* Tohu

\* Richard

John Griffen Elizabeth

× John

\* 13enjamin Isaac Joseph Tlizabeth iacob Mary Adam Caleb Ezekiel William Sarah

John Griffen Hannah

\* John Hannah Joseph Temima Mary Elizabeth Sarah Ann 1 hebe Deborah

John Griffen vorcas (Quinby) Clapp John Zlizabeth (Clarke) ferris

\* Joseph

\* Phebe

\* Searchale Ties

Richard Griffen Swannah Haight

Camuel Sarah Richard Joshua Miriam Deborah Mary Edward

\* Jonathan Obadiah Tames Joseph Gilbert Kaiah

Benjamin Griffen Mary Disbrow

18 chjamin Elizabeth Henry \* William Caleb

Deborah

Fonathan Griffen norotky q. 2. b. Carah Gue

de c.p.

Obadiah Griffen 12 hebe Badgley Fonathan idward Michael Dorothy 13 artholomew

William Griffen Leah Chalkley Tucker

\* William Susannah \* Hester Sally

13 etky Polly

38

Bartholomew Griffen

Obadiah \* mary

Miriam

marked Trees Blaze Highways

As bound lines turned Manor land to farm lots notched trees blazed trails through wilderness

Therewith, trails changed to highways.

Reports filed by Commissioners record Scaredale roads as part of the network of early highways laid out in Westchester County.

"19 feb., 1706/7
one highway of four rod wide
through ye sixth lot into the woods

Captain Aoseph Incelle
Aonathan Hart
Austice Aoseph Purdy

mannor of scaredale Trany ye 15 "

i - 96

"WESTCHESTER COUNTY, SS. a Highway laid out in ye county of Westchester Beginning at att ye end of a road yt was laid out by ye commissioners against Henry Fowler June. land att a Chestnutt Tree runing according to marked trees through ye land commonly called Long Reach untill it comes to a tract of land purchased of Coll. Heathcote by Jeremiah fowler, Capt. For Drake & Other in Company, continuing ye aforesd., purchase of land lycing upon ye west side of a line of marked trees yt divides the latte of sd., purchase four rodds wide. Performed this twenty eight day of march 1717 . 701. Wrake

Tos. Brake The Stevenson

£ - 152

"A Public Highway laid out in ye County of West-Chester Beginning at a Publick Highway att ye North side of reremial Fowlers land yt he bought of Corll Heathcote & runing according to marked trees four rodds wide untill it comes to ye White Plaines in ye Townshipp of Rye. Performed in May 1717

By us Caleb Heathcote

Tohn Stevenson

Tokeph Brake

Tohn Hoit

Tohn Hoit

"westenesses county. A rublick Highway laid out in ye bounds of Momaroneck: Beginning att ye head of ye road formerly laid out by Cornll. Heathcote & ino. Sevenson beginning by a small Brook against John Griffins land & Henry Fowlers, June, land & runns according to marked trees along by John Roades house & soe along by marked trees thorough Corll Heathcotes land & some other till it meets with ye white Plain Road (so called). Performed this twenty eight day of May Annoge Dom. 1719. The abovesaid road laid out four rodds wide in ye narrowist place.

134 us recept Drake) Come."

of momoraneck & Scaredale, do hold, have, receive of a highway in momoraneck & Scaredale formerly laid out by ye Commissioners + for ye convenience of sol inhabitants were have altered that part of ye Rhoad that lyeth between john (frigens + Menry Fowlers land we have now laid ye Rhoad on the easterly side of sol Grifens land ye Rhoad on the easterly side of sol Grifens land ye than the fence and runs according to marked trees along by 13 enjamin Grifens house and soe along by Francis Nelsons house continuing sol rhoad according to marked trees till it comes into ye old Rhoad near ye uper corner of John Rhodes land four rods wide performed in February A.D. 1720.

ino. Stevenson)

Commissioners

The Stevenson

## peroid as willed

On the 29 day of February in the year 1719 Caleb Heathcote in perfect health made his last Will and Testament. Impressive, the original copy written on a large vellum, a treasure kept in the Historical Documents Collection at Queens College in flushing, New York. Fitting its repose for the instrument was signed, sealed, delivered and published at nearby Tamaica in the Colony of New York by Caleb Heathcote.

for his family. He entrusts his dear and well beloved wife with the full care, keeping and management of his children. Martha Heathcote is to receive all Annuities, Interest of money due and payable in England. Also she is to have sole possession use and management of his Estate and personal property in America and the Rents Interest and proffits thereof during the mirrority of the Children and her widowhood. He also bestows upon his wife £ 100 yearly for her natural life to be paid out of his estate.

To his son Gilbert Heathcote destined by birthright to succeed as Lord of the Manor Caleb Heathcote bestows his greatest legacy. In the language of his Will he explicitly

sets forth a projected future for Scardale.

"I give perice + Bequeath unto my eldest son Gilbert Heathcote my dwelling how att Mamoronock within the County of Westchester within the Colony of Newyork together with the home Lott of Land there my Barns + other Edifices with the Neck of Land called Mamoronock East neck and all my Milk Mill Dans Streams + Rights of Streams + all my Lands within the Limits of Mamoronock Township known by the name of the two Mile bounds, and also all my Lands lying on the East side of Mamorock River contiguous there to which I bought of David Jamison.

And whereas the lands which I bought from Anne nichbel within the County of Westchester aforesaid runs Eighteen Miles in length into y woods I hereby give & bequeath unto my said son Gilbert Heathcote one Thousand acres thereof to be taken up + laid out to him conveniently by my wife or by such persons as she shall appoint (If it shall so happen that I doe not settle + ascertain it myself in my life time) in this manner to with Two hundred acres of the said Lands to lye next adjacent to the Township of Mamoronock to the Northward thereof one hundred acres more to lye two Miles from the place where the said two hundred acres shall end and in like manner the quantity of one hundred acres att the end of every two miles till all said one thousand acres be compleat.

To have and to hold the said Dwelling Hous Mills Lands premises with every their appurtenances unto him the said Gilbert Heathcote + his Heirs to his & their use + behoof for ever to have the possession thereof when he arrives to the age of Twenty one years he always observeing to pay unto his Mother the money by this Will order'd to be paid out of his share unto her."

The legacy which Caleb Heathcote received from his Brother William Heathcote he gave and devised to his children. To his son Gilbert he gave £ 2500, to his son William £ 2500 and £ 1000 each to his four daughters ~ Anne, Mary, Martha and Elizabeth.

The rest of the estate he directs be divided into six equal shares two shares to william, each daughter one share. The Will specifies should William die without lawful issue half his share should go to Gilbert. The other moiety is to be divided among his daughters. Should any of his daughters die before reaching the age of twenty one and without lawful usue one half of the daughter's share should go to William and the other half be divided among the remaining daughters.

caleb Heathcote orders that every one of his children when twenty one years of age should immediately be put into possession of their respective share.

He provides that if his wife die or remarry that William Heathcote, son of his 13 rother Samuel and John Heathcote, son of his 13 rother Sir Chilbert Heathcote manage his Estate in England. His Estate in America in such case he entrusts to his two beloved 13 rothers in Law Collo Henry Smith and Major William Smith and his beloved friends Collo William Willet and Mr. Samuel Clowes.

Thereafter he admonishes by including and stating "I will that my said Children shall be Content + Satisfied with such Distribution of my said Estate amongst them."

In closing

"Laxtly I doe hereby Nominate Constitute + appoint my said well beloved wife Martha Heathcote to be my sole + whole & xecutrix of this my last will + Testament to be executed by her so long as she shall remain my widow but no longer and I doe hereby Revoke Disanul + utterly make void all other Wills Testaments + Codicils by me att any time heretofore made or Executed and I doe declare this only to be my last will + Testament."

Caleb Heathcote (2)

Two years thereafter almost to the day Caleb Heathcote died suddenly in New York. No newspapers were then published in the City. The account of his death was carried in a 12hiladelphia paper The American Weekly Mercury No.65 p. 28 for March 9-16 1721.

Not any Vessel has arrived here fince last

On the 28th Day of February last died here the Honourable Caleb Heathcote, Esq. Surveyor General of his Majesties Customs for the Eastern District of, North America, Judge of the Court of Admiralty for the Provinces of New York and New Jersey, and the Colony of Connecticut, One of his Majesties Council for the Province of New York, and Brother of Sir Gilbert Heathcote of London.

He was a Gentleman of rare Qualities, excellent Temper, and Virtuous Life and Conversation, and his Loss lamented by all that knew him, who on the Day of his Death went about doing Good, in procuring a Charitable Subscription, in which he made a very great Progress.

The New York Public Library Actor, Lanox and Tilden foundations

future Manor ways as envisioned by Caleb Heathcote so exactly planned, so carefully structured were never realized. Promised continuance thwarted, the future usurped, a different fate substituted as administered by Time. Fortune reversed.

Other mournful days followed the death of caleb Heathcote. William and Elizabeth died young. Mary also.

The tragedy for which no thought, no mention, no provision is made in the Will of more than 1850 words befell. Gilbert Heathcote, heir designate to the Lordship, died while attending school in England a victim of smallpox. With the death of Gilbert Heathcote in 1727 the Manor ceased to exist as such.

The land undivided became the inheritance of the two surviving heirs, daughter, Anne and Martha.

To Caleb Heathcote only belongs the dignity hord of the Manor of Scarsdale.

Martha Heathcote, his Wife, died 18 August 1736.

13e it remembered that distinguished Scarsdale ties with the City of New York date to Heathcote years \_ the years he was one time Mayor. Singular the coincidence that in 1711 when the Lord of the Manor was Mayor of New York that same year his 13rother Sir Gilbert Heathcote became Lord Mayor of London.

caleb Heathcote served as Mayor of New York for three terms just as his Father Gilbert Heathcote thrice served as Mayor of Chesterfield in England.

A statue, tribute to Caleb Heathcote, cast in bronze is one of six figures that adorn the facade of the Hall of Records. Cloaked in Colonial garb from high above Chambers Street he looks across at City Hall. Westward stands Trinity Church where his mortal remains buried in the old Churchyard now repose beneath the historic landmark.

Trinity Church

of

Caleb Heathcole's Day

which he served

with utmost devotion



## Gleanings Reclaim restargears

A gathering from old Libert returns glimpted of distant Manor Days. Among garnered bits realities that Time has spared mingle with realities that Time has changed to oddities.

"to repair + build goak and court house County to raise I 200."

Scarsdale I 1 13. \_ 9. Tune 1700

2 October 1701
"raising & 200 for securing the Indians
in his majties interest"
ransdale quota 0.16.6

1707 "John Clark late of kastehester sonn in law John Stanton"

1707/8 " Careb Heathcote - Tustice "

1711 " William Kaxton of Hempstead in Queens County on Nassau Island"

24th of July annoq dom 1712

"levying ye four thousand pounds
for ye payment of ye militia...

expedition to reduce Canada"

His Honour Colonel Caleb Heathcote, Esqr.

Searsdale 2 5 d

first 2.22.6

second 2.22.6 2 Dec. 1712

Searsdale

first 02.7.11

second 02.7.11 2 June 1713

L 10 000 řax Scarsdate 00.13.00 12 April 1714 5 march 1717 on Grand Tury Abraham Hyatt Polecampus Nelson Thomas Hadden

22 April 1717 John Traves John Hiatt are bound names

26 October 1720

"I, hourd GEE, of ye mannor of scaredale con of joshua Gea, merchant of London" gives and bequeaths his Estate "to my vear Brother to hua Gee and my near sister sarah Gee to be divided equally?" Will NYC 9 - 254

sessions 1300k

5 June 1722 Peter Winn Constable Samuel Drake Edmond Tomking Accessors

Anthony Hill Collector 4 June 1723 Peter Winn Constable & Collr. Teremiah fowler Francis Nelson Accessors

15 November 1723 "reter winn of scarsdale his mark being a hole in each ear & a half penny on ye foreside of ye off ear."

"John Gidney of the Manor of Scaredale his mark being a half penny on the foreside of each ear & a slir in ye near ear. "

"Teremiah fowler June, of ye fox meadow his mark being a crop on each off ear a nich in ye upper side of ye same ear and a step on the under side of the near ear."

1723 21 wecember " John Stanton under 21 admitted by John Brake of Eastchester"

" Tax for building stairs, bench seats + other things towards finishing the Court House to be paid by 15 feb. 1724 " Scarsdale 0. 16. 6

October the 24th Anno wom 1727 " John Tompking of the Mannow of Scardale Recorded the ear mark of his creatures being a step on the fore side of the off ear and a step on the under side of the near ear."

1729 27 January " JOHN TOMPKING, of fox meadow, in said County, Blacksmith"

£ . 350

Such the fragments that become a patchwork puzzle impossible to complete.

Lost along with many another needed record is the keystone piece. Gone that unquestioned authority the 13 erian Survey - never filed, never found. What a treasure to be missing from scarsdale's store.

Years Hence ~ " wayside"

Edmund Tompkins - how brief his stay, how long his tenure.

In his Will dated 28 February 1718/19 "Edmond Thompkins of the Manor of Scarsdale... Yeoman" disposing of his worldly estate unknowingly set such claim.

His Will was proved before caleb Heathcote Judge for the county of Westchester on 5 June 1719. Administration was granted unto his wife Hannah Tompkins, Noah 13 arton and Jonathan Odell also designated as Executors having renounced. The seal of the 12 rovince of New York was affixed at New York 9 January 1719 and the Will filed in Albany.

Edmund Tompkins gave his wife Hannah all his Moveable Estate, the use of his house, one hundred acres of land, and an acre and a half of salt meadow for maintenance of his children.

He gave his son Edmund the dwelling house in Eastchester and three quarters of an acre of salt meadow.

He divides other land equally among his sons Edmund, John, Elijah, Obadiah, Caleb, Roger and Joseph.

The sons in turn are directed to pay legacies to his daughters swanna, Mary and Jane.

noutine by comparison the bequests made to his wife and children as opposed to the directive and grant made to his chosen Executors.

This the Item which turned the wheel of fortune.

"... it is my further will and order for to give unto my Wife Hannah and Noah Barton f. Jonathan Odell to them and their Assignes forever One Hundred acres of Land Bounded on the West side by Brunksters River and on the North by the Land of John Stanton and on the tast by the Highway and on the South by my other hand to be sold and visposed by the said Hannah Noah and Tonathan for the payment of my 13ebtc."

Not until 9 March 1721 did Hannah Tompkins of ye Manor of scares vale as texcutrix for telmund Tompkins sell and dispose of that hundred acres. The conveyed the designated parcel to John Tompking her father-in-law for & 117. 10 shillings.

"... which id. land lyeth in forkineer, Patent journing to us Manor of Scars vale, bounded as followeth, to say: Northerly by ye land of John Clarke which was formerly John Stantons Westerly by Brunker River, Southerly by the other part of the Land which did belong to Edmund Tompking deceased, easterly by a Highway which sol. lot of land was left to be sold by ye Executors ---." I -325

Hanah + Tompkins

Signed in the presence of Lewis Guion June and John Cuer, acknowledged 16 October 1722 before Noah Barton, Justice of the Peace the need was entered ye 21.51 day of Jany 1722 by W. Forster, Clerk.

October 19,1722 John Jomkins, senr. of the town of tastchester "for divers good reasons" and "a certain sum of good plawful money" conveyed the hundred acres to his son-in-law Abraham Hyat,

Yeoman, also of Eastchester.

"ALL yt one hundred acres of land sutyated in Forkeneirs Patent, at a place called fox Meadow near ye manner of (carrideal web said one hundred acres of land ye sd John Tomkins larly bought of Hannah Tomkins widow & exect of Edmund Tomking, deceased, and is bound northerly by ye land of John Clarke, westerly by Brumesis 12iver, southerly by ye land weh did belong to ye sol. Edmund Tomking deed., and easterly by a highway to ye first station."

The resale but five years after Caleb Heathcote first sold the land was witnessed by Tho. Pinkney and R. Barton as John Tomkins signed with his mark. He acknowledged the same before Tho. Pinkney, Justice of the Peace.

A true copy of the original was entered 25 January 1722.

in the weed he himself gave seven years later. In it are clues accepted as beginnings of Wayside, scardale Colonial Shrine, named by a nephew of charles 13 utler in after years.

1729 October first Abraham Hyatt of Eastchester sold to Thomas Hadden "of ye fox meadows" the improved land

for £ 150. Now described

"A certain tract or parcel of land lying and being scituate, in yt part of ye mannor of scarsdale aforsd called for meadow Containing one hundred acres buted + bounded as followeth viz: to say:

Easterly by ye road northerly by ye land of John Vails, westerly by 13 runk's River & coutherly by ye land of John Vails, westerly by 13 runk's River & coutherly by ye land of Edmund Jonkins with all & singular the houses, barns, orchards, gardens, fences, fencings, & all other benefits & profits therefrom arising & thereunto belonging..."

The signing and sealing were witnessed by Joseph Fowler and John Cuer. On October 3,1729 Abraham Hyatt acknowledged the sale before William Willett, Esqr. Judge of the court of Common Pleas for Westchester County. 134 his order the Deed was recorded by W. Forster, cierk.

Thomas Hadden had established himself "of For Meadow". It was 22 september 1729 that he bought the identifying forty acres for £ 60 from William Fowler. This parcel on the other side of the road was bounded Northerly and easterly by land of Madam Heathcote, southerly by land of Toseph Barton and westerly by a road. Like the Hyatt - Hadden beed, the Ordenture bears corresponding mention of "Houses, barns, orchards, fences, fencings, timber, trees and underwood".

Afinal purchase on October 23, 1732 completed Hadden acres. Thomas Hadden twenty-five acres for £54 from Joshua Tompkins and his Wife (arah. The bound began at the highway and adjoined Hadden's hundred acres. The 12eed identifies the plot as land sold to Joshua Tompkins 1 12ecember 1731 by John Tompkins who declares he received it from his honored father Edmund Tompkins.

Thomas Hadden, Yeoman, lived in Fox Meadow some thirty-odd years holding his property throughout his lifetime.

His Will dated February 19, 1761, signed Thomas II Hadden was presented March 1, 1761 and entered at the order mark of cadwallader Colden in New York city.

The Last Will and Testament of Thomas Hadden wherein provision for his claves comprises half his Will gives glimpses

of life near the end of the colonial era.

"I give to Mary Werns and to my Wench Rose
the use and Profit of my house and lot of land
lying at the North End of my farm adjoining to the Road
it begins at a Cross sence a little Southerd of the hous
by the rock thence Westerly with the sence to a brook
thence up the brook to John Fisher land thence
Easterly with Fishers land to the Road thence
Southerly with the Road to the Cross sence where
it first began and the said Werns and the Wench
uso have the use of it six years after my Decease.

and igne to mary Werns and to the Wench rove a Cow and ten bushel of wheat and a baril of Meat

also Egive to my Wench Rose her bed and her wearing cloaths and a Mare that was given to her and a great Bason and a mug that was her owne

also it is my Desire and I give to my Negro Children the beding that is theirn or that they sleep on also all their wearing Cloaths

illewise I give to my Wench Rose the sum of twenty five pounds good and Lawfull money

tikewise I give to two of my Negro 130ys that is to frances and Robert the sum of twenty five pounds Each of good and Lawfull money

tikewise I give to my Negro children Amos Lazerus toennes Jacob and Elenor the sum of twenty five pounds to each of them in good and Lawfull money

and the money that I give to my Wench I order my Executors to pay it to her some after my Decease

and the money that I give to my Negro Children I order my Executors to put it out to Interest and for them to have the Interest of it as my Executors shall see they stand in need of it

also it is my Desire that ye ten sheep which my two older Negro boys hath of their own and are put out on rent that my Executors do sell them soon after my Decease and put ye money to Interest as the money above for them

likewise there is six Sheep that belongs to three of my Negro 130ys Amos Lazerus and facob which I give them and I order my Executors to sell soon after my Decease and the money to be put to Interest for them as ye money above for them also

it is my Will and Desire that at my Decease all my Negroes be Exempted from Slavery and I give them all free from any bodys claiming them as Servants

also I order my Executors at their Discretion to bind my Negro Children out to Trades as soone as may be thought by my Executors they are fit

also to take some care that they are learnt to read "

Thomas Hadden orders his Executors to sell his Weal and Personal Estate. He bequeathed & 400 to his son John Hadden, & 100 to his son Joseph Hadden, & 100 to his daughter. Abigail Tomkins and to his brother John & 10. The remainder of his money is to be put to Interest for his Wife as long as she remains his widow. At her decease or remarriage that money is to be equally divided between his sons. John McCord. Levi Devo and James McWire subscribed in witness.

On the fourth day of March 1761 before John Bartow came John McCord and Levi Devo and declared seeing Thomas Hadden sign the written Instrument bearing date 19<sup>th</sup> day of February 1761. Proving approved by Cadwallader Coldin Administration was granted unto Jonathan Griffen and Calab Hyatt 17 March 1761.

WILL NYC 22 - 497

Thus Tonathan Griffin of the Manor of Scarsdale and Caleb Hyatt of the White Plains, Yeoman, as Executors for £1200 gave a Deed to Toseph Hadden late of the City of New York now of the Manor of Scarsdale, Yeoman. 17 September 1761

"13 EGINNING at a stump standing by the road with a heap of stones laid round it a few rods to the coutherd of the house that stands in sd farm and from thence running westerly with Vine Devos land to a read oak tree standing by 13 runks 12 iver with a spruce staddle standing close to it from thance running northerly up the river untill it comes to a stake standing close to the edge of the bank of said River with a heap of stones laid round it which is a bound this land now to be granted and Thomas Vails land and from thence easterly with ed Vaik land untill it comes 10 John fisher's land and from thence southerly with sd fisher's land and then easterly with fishers land untill it comes to the above said road and then to run southerly with the road to the first mentioned bound a stump with a heap of stones laid round it, containing by actimation One hundred and fifty acres be the same more or less within said bounds "

H - 42

The Deed given by Thomas Haddon's Executors is signed by four witnesses - Mehemiah Tompkins, Peter Huggeford, William Davids and Gilbert Bloomer.

The bounds of the 150 acres as recited in the mortgage veed given by Toseph Hadden and his Wife Esther to Michael Chadderdon 5 June 1762 read

"bounded easterly by the road from the White Plains to New York, southerly by Levy Devocs Land, Wasterly by Brunk's River & northerly by Thomas Vail & John Fisher's land."

mig A - 67

The mortgage was satisfied 2 Tune 1764.
Therewith the Hadden name drops from Scaredale record.

To Have and to Hold

Within a decade the three combined parcely that comprised 124 acres conveyed to Jeremiah fowler 22 April 1717 by Caleb Heathcote for £ 127 were sold three times.

fieremiah Fowler, Senr. of Lastchester to fieremiah fowler, Junr of Eastchester 6 January 1721/2 for "a valuable consideration" \$\int 369\$

Teremiah fowler of fox Meadow, condwainer to Silvanus Palmer of Mamaroneck
4 Tanuary 1726 for "a valuable consideration"

F \_ 152

Silvanus Palmer of Mamaroneck, Yeoman to Jeremiah Fowler of Fox Meadow, cordwainer 1 August 1727 for "a Valuable consideration"

F - 296

Two of the three parcels were sold 7 December 1728. Fieremiah Fowler of Eastchester, Yeoman and Foseph Fowler of Eastchester, Gentleman sold 112 2 acres on the West side of the road and the 7 4 acre gore of land on the East side of the road to William Fowler of Rye for £240. The sale was witnessed by Fasper Drake and John Cuer. Description repeats word for word with but few variations in spelling the original Deed given by Caleb Heathcote.

The next year, declared the "second yr. of Our Soveraign Lord George, the Second" William fowler now of the Manor bought additional land, adjoining land from Joseph Drake of Eastchester.

The need of 6 May 1729 signed Toseph 13.10 rake made in the presence of Isaac Lawranc Fr. and John Cuer granted and confirmed for £ 70 two separate plots unto William Fowler "of ye Mannor of Scaresdale".

... a certain small parcel or piece of land uping & situate in a place comonly called & known by the name of fox meadow adjoining to ye Manner of scarsdale... containing twelve acres thereabouts more or less, bounded... easterly by the land of William Fowler (which he bought of Peter Winn) Southerly by land of John Vail westerly by the road that goeth to ye White Plains & northerly by a road that goeth down to Mamaroneck from ye aforesaid white Plains Road

as also one other certain piece of land which is to contain (when laid out) ye full quantity of twenty-six acres & is to be bounded northerly by ye land of William Fowler (which he bought of Tieremiah Fowler) easterly by ye white Plain road & westerly by 13 minks's River (bearing ye same breadth by ye river as it will by the road) and southerly it will be bounded by Joseph Drake's land."

G = 132

John Cuer, an evidence to the transaction, swore to the sale before frederick Philipse 14 January 1733/4 and the Indenture was recorded by W. Forster, Clerk. Recorded more than a year after William Fowler died.

30 September 1731, 15 October 1731 date signing and proving of the last Will and Testament of William Fowler.

William fowler names his Wife Mary, his Brother John fowler of the and William Forgison as Executors and orders them to sell 100 acres to pay debts,

He specifies, chooses for sale, and directs that "The land is adjoining to John Gedney's and so by samuel Drakes till it comes to 13 ronx river and so running northward in width till it makes up 100 acres.

I also order my wife. Mary to keep my children till they are of age, and to live in my house while she remains my widow.

And when my eldest son, Jasper Fowler comes of age my executors are to divide all my land between my three sons Jasper, Joshua, and Wrake Fowler.

If my wife shall prove with child and have a son, ne is to have an equal share with my sons, and if a girl, then she is to have an equal share with my doughters.

Lieave to my daughters Rebecca and Sarah each £ 20 when of age.

Teremiah Fowler, Peter Hatfield and John Barwick witnessed signing of the Will.

mary fowler died, william forginson of fox Meadow renounced leaving John Fowler the only executor.

The veed John Fowler gave to Jonathan Griffen in 1733 designates the 18 acres as late belonging to William Fowler, deceased.

"BEGINNING at by ye corner of john Gedeney's land by ye highway yt goes from Maranach to fox meddow, thence northward along sd. highway untill it comes to ye highway yt comes from ye white Plains; then westerly along that highway to a stake with a heap of stones; thence south 41° easte to a pople stadle thence south 6° easte to a read oak saplin with stones which is a corner of John Gedeneys land; thence easterly along said Gedeneys land to ye place where first begune containing eighteen acore within ye above bounds..." G-195

Samel Purdy, Gilbert Budd and John Gedney attested signing and sealing. John Gedney presented the Deed for recording before frederick Philipse 29 March 1734.

On 26 January 1733 John Fowler sold 82 acres for £123

to John Gedney.

"13EGINNING at a stake within a heap of stones by ye rhod yt. goes from White Plains to Eastchester & is ye eastermost corner of Samuel Brake's Land; thence north 36° east thirteen chain & twenty-five lincks; thence north 26° east three chain & twenty-eight links to a stake with stones about it; thence north 53° west to Brunkses river; then down ye streem of said river sixteen chains & fifty-three links to a stake set in ye ground; thence south fifty three degrees east to ye sake where first begun; containing eighty-two acres within the above bound."

claiming the remaining land. A quit-claim Deed given is march 1755 by Drake Fowler to John Fowler reviews, recounts the story that William Fowler bequeathed unto his three sons Joseph Fowler, Joshua Fowler, Drake Fowler one hundred sixty four acres. Further the Deed states that before either of the said three sons came to the full age of twenty one years John Fowler sold unto John and Benjamin Townsend and in confidence that the said three sons when of lawfull age would quit claim their right. Elisha Budd, Esq. Jacob Griffin and Benjamin Brown June. acted as arbitrators for the sons.

Convinced that the money for the land cold had "been truly expended in discharging the just debts of william fowler, deceased" Drake fowler for himself and acting for his brother joseph fowler signed the Deed to john fowler in the presence of job Hadden, j. Wetmore, Elisha 13udd, jacob Griffen and 13enjn. Brown, junr.

B November 1755 13eyamin 13rown declared before Gilbert 13loomer and Jino. 13artow, Clerk, entered the record renouncing claim to all 164 acres with the words "however the same is butted & bounded" No up dating of bounds is given. No date of sale is mentioned . G - 717

Townsend ownership evident, confirmed, established in weeds of adjoining track and later weeds of sale, but the grant of Townsend acquisition is not on record. No, not there.

where? The mail box! Unsought, Unannounced. The packet with a note signed "Weezie's Uncle" by way of introduction was sent by Richard M. Lederer, ir. He told that he had bought at auction "a-piq-in-a-poke" reputed to contain old scarsdale records. Among valuable papers long saved by the secon family were certain unrecorded Townsend records. The windfall included that coveted one

30 November 1739 John Fowler, executor of William Fowler, conveyed 1574 acres and also Jacres lying eastward of road to John and 13 enjamin Townsend.

North Joseph Castin (in possession)

East highway leading from the White Plains towards Eastchester

South John Gidney West Bronk's River

June 18, 176\_ 13enjamin Townsend and his wife Elizabeth, both of Scarsdale, mortgage 50 acres to Isaac Dean for £ 215 17; 2¢ North Mrs. Ann De Lancey and Doct Johnstons 13enedict Carpenter (in possession)

Kast road that loads from New York to the White Plains

South Grantor

West Brunkses River

Samuel Crawford and Jonathan G. Tompking witnessed.

25 May 1770 dates a mortgage need to John Townsend and John Pine for 150 acres and Tacres and 14 of an acre.

North Benedict carpenter (tenant)

Last road or highway leading from ye White Plains towards Eastchester

South formerly Capt. John Gidney, deceased West 13ronkses 12iver

13enjamin and Elizabeth Townsend appoint John Townsend and John Pine "to take to their possession the Lands and Tenements and impower them to sell".

The record was entered 25 May 1773 by Nathaniel Underhill.

of sticks and stones

bespite the swing and pointing of the compass needle early land records employ roadways as practical direction guides.

The trail out of Eastchester leading to White Plains that became Post Road with its twists and turns is considered to run North-South. Correspondingly West is toward Bronx River and East the opposite side.

Mamaroneck 120ad picturesque with its xig and zag toward the Sound is regarded to run North to South. On leaving vost Road land on the left is East, on the right West.

A pattern of sharp contrast marks follow up of lands Caleb Heathcote conveyed along the two roadways. Almost immediate transfer befell the plots lying along the road out of Eastchester. The tracks along Mamaroneck Road remained in possession of original Grantees throughout the lifetime of caleb Heathcote.

Rhodes Winn Gedney Nelson Milks all of the Manor of Scarsdale by 1716. Acclaim attaches to the name of Gedney part of Manor history for nearly eight decades.

On the last day of January 1721/2 John Gedney added to his original 1715 purchase of 50 acres. Under his 4 mark Peter winn "of ye Manor of Ccarsdall, Yeoman" sold a small parcel to John Gedney "of ye Manor of Carsdall". For & 8 15 hilling 6 pence he granted in the presence of Samuel Miller and James Woods "fore eacors & six rod of land".

"13 eginning at a burch saplen marked on fore sides & running thence seventeen rod west & by south joying to ye land of john Gedney, from thence to a stake with a heap of stones about it & running thurty eight rod to ye burch saplen wheare it first began"?

E - 328

Elijah Gedney, son of John and Mary Gedney, inherited the Gedney Estate.

The Will of John Gedney signed and sealed 13 March 1765 bears in witness signatures of Joseph Cornell, Sarah Tomkins and Benedict Carpenter.

On 11 October 1766 Benedict Carpenter, Yeoman, "being one of the People called Quakers" affirmed and declared the signing of the written Instrument before John Bartow. Thereby Sir Henry Moore Baronet, captain General and Governor in Chief of the Province of New York granted administration to Joseph Gedney and Elijah Gedney 16 October 1766.

Excerpt from the Will typify, present background images that recreate a pattern of life that prevailed during Colonial

years.

"I give to my beloved wife Mary Gedney two 13eds and Furniture at her choice also my 13esk and ryding chair and my Negro Girl Suckki and two hundred pounds out of my moveable Estate to be her own forever, also the use of the two small 1300ms at the Northeast part of my house so long as she remains my widdow

I give to my son Bartholomew Gedney the Sum of Twenty pounds over and above what I have already given him

I give to my son John Gedney the Sum of Twenty pounds and all my Wearing apparel over and above what I have already given him

I give and device unto my con flight Gedney his heir and assigns for Ever all my Lands in the Mannour of scarsdale that I have now in Possession and my Negro Man ceasar and forty pounds out of my moveable fistate to maintain him his life time and all my farming Utensils

Lorder the remainder of my moveable Estate to be equally divided into six parts and five of said parts to be equally divided between my wife and four Daughters many, Martha, Ruth and Esther and the remaining sixth part I give to the children of my Daughter Anna Deceased to be equally divided between them.

Lastly I make and ordain my beloved wife Mary Gedney, my loving brother Joseph Gedney and my conflight Gedney to be my Executors of this my last will and Testament

And in case either of my said Executors should be removed by 12 eath while I yet live my will is that my son 13 artholomew Gedney should be Executor in his her stead so removed."

will hye 25 \_ 307

3 March 1772 Mary Gedney, widow of John Gedney of Scarsdale, signed her Will.

"I give to my son Elijah Gedney to him his Heirs and Assigns for ever all the Land that belonged to me that he now has in Possession lying between his farm and the white Planesline, allso his equal share with my other Children in my moveable Estate.

I give all my moveable that to my children to be equally divided between them as if I named them all, sons and Daughters to share equally alike, and as my son John, and my Daughter Anna are both some Time since deceased I order the shares that might have fallen to them if they had been living now to be equally divided between their Children sons and Daughters all alike.

and let it be understood that my will is that my Negro woman shall have Liberty to choose her a Master, when she is sold also that this Will I now make is only a Repetition of what I have in Time past done for Elijah with respect of that Piece of Land and is in no wise to lessen what I then did

hastly I hereby appoint my sons Bartholomew Gedney and Elijah Gedney to be Executors to this my Will."
Will NYC 28 - 226

The signing by Mary Gedney with her M mark was witnessed by Toseph Hart, Christian Moreland with her x mark and 13 enedict Carpenter.

Five weeks later 13 enedict carpenter presented the Will to Edmund Fanning. He, at the command of His Excellency William Tryon, granted administration unto 13 artholomew Gedney and affixed the prerogative seal of the province of New York at Fort George 7 April 1772.

Continuing into the next generation the Gedneytie remains so briefly. Elijah Gedney of the Mannour of scardale made his Will 13 March 1773 exactly eight years after John Gedney. He patterns, structures in strict keeping many Items therefrom as he disposes of his Worldy Estate.

"Thereby order and impower my Executors --to sell all my Lands on the West Side of the Road
that leads from the White Planes to New York
and out of the Money crising --to pay all my Just bebts Funeral Charges
and Cost of proving this my last Will and
if there be any remainder --- I order it to be
given to my Wife to use as she thinks best
toward bringing up my Children

I give to my well beloved Wife sarah Gedney the Use of all my Houses + 13 arms and all the remainder of my farm and all my Moveables until my son John Gedney comes of Age if she remains my Widdow so long, for her own support and towards bringing up my children and giving them necessary learning

and after John comes of Age if she is yet my widdow I give her only the use of two small Rooms in the Northwest Corner of my House and her firewood to burn, and two of the best Beds and Furniture in my House and the Use of one of my best Horses and side Saddle and my Negro Girl named Suckee so long as she remains my Widdow

and if she marrys then I give her the Horse and Saddle and the Negro Girl named Suckee and no more to be her own for ever, except what shall fall to her in the Division of the Money that the Moveables hereafter mentioned are sold for

If my widdow shall marry before my son John comes of Age, or is yet my Widdow when he comes of Age, in the first case I order all the Moveables to be sold (Except the Horse, Saddle & Negro Girl) and in the Second case (all but the two 13 eds and their Furniture and the Horse Saddle and Negro Girl, and what Moveables are hereafter given to my Son John and the Money arising from the Sale to be devided between my Widdow, our three Daughters, and my Son John after this manner (Viz) my Widdowand Daughters all equally alike, and John but half so much as any one of them

13 ut notwith standing what is above written my will is that my Negro Girl named Hagar and as much of the Stock as my widdow Pleases shall be sold and the Money put to Interest or other ways as my widdow Pleases towards the support of my widdow and my Children with this proviso that Hagar shall have a reasonable Time to choose her a Master in

Talso desire my Executors to be very carefull of the Woodland on my farm that no waste be made before my son John Comes of Age

I give and bequeath all my farm on the East side of the above mentioned Road where I now live and the 13 wildings thereon, and all my farming Utensik unto my son John Gedneyto him and his heir and Assigns for ever he allowing his Mother the Priveledges that I have above given her if she remains my Widdow

Lastly I hereby appoint my loving Wife Sarah Gedney and my brother Bartholomew Gedney, and my friend Samuel Crawford to by Executors of this my last Will and Testament revoking all former Wills by me made, Confirming this to be my last Will made this thirteenth Day of March in the year of our Lord one thousand seven hundred and seventy three.

Will NYC 28 - 609

Absalom Gedney, Joshua 13arns, 13enedict Carpenter subscribed as witnesses.

of Westchoster County 27 April 1773, affirmed the signing and sealing. Thereafter by command and authority of his Excellency William Tryon administration was granted unto Sarah Gedney and Samuel Crawford 10 June 1773 under the signature of Edmd Fanning.

Administration caught, overshadowed by realities attendant to years of struggle for Independence was but partially administered.

with the death of the last Executor who died intestate administration resumed.

A decade after the proving and recording, the document of colonial Scarsdale was again recorded, annexed to a record of 25 1December 1784. Therein The People of the State of New York whereas Goods Chattels, credits mentioned in the Will were never fully administered granted administration to Jonathan G. Tompkins he being principal Creditor of Elijah Gedney. Will NYC 37 - 330

## 13 lackouts in Colonial Years

A mythic quality marks a somewhat legendary past created by events untold, events half recalled that belong to times brightened by candlelight and log fire. Names introduce shadowy forms, strangers become real, then after brief stay return to shadow. Each unknown exacts its tell from the Fox meadow story.

12 April 1717 by Caleb Heathcote to Moses involor its bounds recited exactly when he in turn conveys the same.

Moses fowlar along with Thomas Pinkney witnessed the sale of the plot for L 140 to Joseph Taylor of Mile Square, Condwinder.

Toreph Taylor and Wife Mary on 17 March 1721 (old 84 acres to Toreph Barton of Tamaica in Queens County. Barton paid £ 127 for the parcel

"13EGINNING on the part side of a highway over against john liats land or couthermost corner, thence running along ye so highway north fourty degrees east one hundred & twenty three rods untill it cometh to john Gees land, thence running by ye said john Gees land to a line called ye Purchase line, thence running along the said Purchase line south eleven degrees west to a walnut tree mentioned in the draught, thence running north eighty three degrees west to ye first mentioned bounds as is set forth in ye draught by Mr. Petter Berrian, surveyor."

F - 348

Edifices and buildings are noted in the 19eed witnessed by Noah Barton, John Cuer, John Forguson in the 8th year of his present majestys Reign George of Great Britain, France & Ireland Ving 19efender of the Faith.

Ten years later, 4 December 1731, Toreph Barton and Wife Abigail received & 24.5 for the 84 acres from Tonathan Pearley. Barton and Pearley both identified "of ye manor of Scarrdale". The bounds of 1721 repeat word for word with but few changes of spelling --- forty --- walnutt --- Pater Barrian. The withesses in the 1731 transaction are Buth Nelson, John Gedney and John Yong.

The sale acknowledged 22 January was recorded 25 January 1731 by W. forster, Clerk.

A . 351

Therewith the record breaks. Lost Joseph Taylor. Lost Jonathan Passley.

At once t land declared North bound of Edmund Tomking in 1717 is beset with unknowns. Never recorded, that Indenture signed by Cateb Heathcote to John Stanton. Otherwise it is variously confirmed.

on quareh 1718/q John Stanton sold to John Clark a Carpenter of Eastchester 74 acres for 274.

"... being seventy acres more or less as it was laid out and surveyed by Mr. Berian butted + bounded as followeth, to say, sixty six acres and three quarters of an acre of the said land being part of the one hundred and sixteen acres of land as it is in the draught by the surveyor sett forth

is bounded on the north by the other part of the sd. lott and on the South by Edmund Tomkins land & on ye east to ye highway for ye west to Brunckses River, bearing the equal & proportionable breath with the other fifty acres of land as it appears to be included & sett forth in the draught

together with seven acrest one quarter of one acre of land lying on the east side of the said highway as it is sett forth in the draught by Mr. 13 erian"

2 - 270

John Brake and John Spring witnessed the sale.
On 21 December 1719 the two declared before Nouth Barton.
The Beed was recorded 24 June 1720.

Three weeks after selling to John Clark, John Stanton made his will. The two documents combine, remain as a fragmentary page belonging to fox meadow.

mores Taylor, John Drake and John Spring witnessed signing of John Stanton's Will 30 March 1718/19.
Therein, his Wife Lake Stanton and Jeremiah Fowler are named joint executors. The instrument States

"I give to my well beloved for "ofeph Stanton to him and his heirs and assigns all that One Hundred Acres of Land lying in the manner of Scaredale in ye county agoresaid which I bought of Colonel Caleb Heatheote..."

70 Will NYC 9 - 134

The Will was proved . Time 1719 before Caleb Heathcote Esque Tudge of the Court of Common Pleas for the County of Westchester.

John 12 rake, Yeaman, of Eastchester was appointed Guardian of Joseph Stanton and John Stanton, the sons, both under the age of twenty one years 21 12 ecember 1723.

£ - 385

The 74 acres reappear. 30 November 1724 James Cauby of New Rockel conveys to John Vail of Eastchester, Carpenter. James Camby asserts that he is

"- lawfully seized & possessed of ye same in mine own proper right, as a firm good perfect & absolute estate of inheritance."

A change in bound names occured since 1719.

"--- sixty six acres & three quarters of one acre
of the sd. land is bounded vix to say
south by ye land of Edmund Tomkins, deceased,
east by ye highway, west by 13 munksis River
& north by ye land of Anthony Hill

the other seven acres & a quarter of an acre to compleat ye humber of seventy four acres afford. lyeth on ye east side of ye said highway as it is set forth in ye draught by Mr. Petter Berian ye Surveyor ...."

Timber, trees, underwoods, runs of water, swamps, ponds, pools, fences and fencings are mentioned - but no houses, no buildings.

John Brake and John Cuer signed in Witness.
John Cuer declared the act before William Willett 9 May 1726.

With Thomas Vail the last of the family in possession ownership passed to the Tompkins family.

Thomas Vail died intestate. Ideninistration of his estate was granted to his Widow Sarah Vail 22 February 1785.
Thomas Vail, Yeoman, Scandale.

71

Anthony Hill is established by 1724 as a newcomer into the manor. According to family record he is acknowledged to be of English descent and came to America in 1720 from Holland.

memoirs state he first settled in New York City, became a freeholder, but soon removed to scarsdale. His marriage to Mary Ward places about 1726. A Land Record given in the City in 1726 is cited which describes him as of for Meadows.

wortchester County Deads record that in 1727 and again in 1728 Anthony Hill bought land from Samuel Wrake.

Samuel Drake states he possesses the land "in his own proper right as a firm good perfect absolute 4 indefeasible estate of inheritance."

"12 E GINNING on ye couthwest corner of said

Camual Drakes land, thence running north westerly
by ye land of Anthony Hill to Brunks's Rivar,
thence running along ye river easterly twenty one rods
to a white oak stake with stones round it,
thence running southeasterly a straight line through ye land
of said Camuel Drake's untill ye coutheast corner bounds
bears & is in a line twenty one rods from ye first
mentioned bounds & twenty one rods & ye bounds
on ye coutheast corner is a small white oak sapplin marked
& Jurther ye first bounds herein mentioned
is ye first bounds of ye land herein sold to Anthony Hill."

John Winn and John Cuer subscribe as witnesses. John Cuer declares the same before William Willett 4 March 1730.

The 1728 purchase on 21. Tanuary added 42 acres for £26. "Easterly by the road, northerly by ye land said Samuel 12 rake now possesseth which Tohus 12 rake hath a deed for, westerly by 12 runke's River & southerly by said Anthony Hill's land

TOGETHER with all & singular ye edefect & buildings thereon standing as all & singular the timber trees underwoods fences & fencings."

G - 37

Pater ferris and John Cuer witnessed. John Cuer appeared, declared before William Willett 29 December 17,32.

The children of Anthony and Mary (Ward) Hill were all born at for Meadow \_

William, Uriah, Anthony, Andrew, Cornelius Charity, Jane, Mary, Miriam

Charity Hill married Leave Bhoades, (r. of Scaredale. William and Uriah sattled in Butchess County, now Putnam, on land Anthony Hill purchased from Indians. All dwelt elsewhere.

Anthony Hill died intertate at for Meadow. Administration was granted to MaryHill Widow and Reliet of Anthony Hill at fort George in the City of New York 12 February 1760.

Order for Inventory of Goods, Chattels and Credits and settlement of the estate of the said Anthony Hill is signed by James De Lancey Esq. His Majesty's Lieutenant Governor and Commander in Chief in and over the Province of New York, and the Territories depending thereon in America.

NYC 21/2 - 293

After the death of Anthony Hill, Mary Hill left Scarsdale. She lived out her life, 93 years, at Red Mill, now Mahopac falls with her son William.

Jamuel Drake of fox Meadow claims a long established heritage. He is a grandson of Samuel Drake, Sr. who came to Eastchester from Fairfield, Connecticut in 1663. And he is a great grandson of John Drake who came to Boston in 1630 in the Winthrop fleat. Later, 1640, he settled in Windsor, Connecticut.

Samuel born 3 November 1699 is youngest of six children of toseph Wrake and Mary (Shute) Wrake of Eastchester.

In Land Records of Westchester County Samuel Brake appears solely as Grantor. Other oblique references only suggest how he acquired title. Two Wills contain clues for speculation.

The Will of his Brother Toseph Drake, Tune. 20 November 1711
"I give and bequeath unto my honoured father
Toseph Brake and my loveing Brother Tohn Brake
all my lands and meadows and privilleges
to be Equally Divided between my ffather
and my Brother John Brake."
Will NYC 8. 122

The Will of his father Toseph Draka 10 March 1731

"I give + bequeath unto my well beloved son samuel Drake the sum of five shillings current money of New York to him his heirs and Assigns forever to be levyed and paid out of my moveable Estate by my executors after my decease he having rece'd the rest of his portion altready."

Will NYC 11-275

Samuel Brake married Mary Guion.
Four of the sons served in the War of the Revolution, served up County-Gilbert, Feremiah, Samuel and 13 enjamin.
Gilbert held rank of Lieutenant-Colonel, Samuel a Colonel.

During War years Samuel Drake of fox Meadow died. With his death, 13 Fanuary 1774, 12rake family ties break. His ancestral line signifies the import of his Scarsdale years.

Samuel Brake Toseph Braka Samuel Brake Tohn Brake Mary Shuta Ann Barlowe Elizabeth Rogers

Levi Devoe, his name survives many an after year, of tropeated linked with William Popham. But when he came into the Manor, when he left is locked in uncertainty.

That Levi nevoe owned land that once did belong to Edmund Tomking, land which Tomking deviced to his cong, is established by location. That nevoe sold to William Popham though undoubted was long unconfirmed by recorded record.

During the last years of the Colonial era certain documents detail fragments relating to his Scaredale days.

Levi Bereau signed as witness to the Will of Finance Hadden of Scaredale February 19, 1761.

When Thomas Hadden land was sold in 1761 to Toseph Hadden, Levy Devoe is named as the south bound

Again in 1762 recorded as vene were he is named in mortgage weeds one given by Foseph Hadden and Wife and another by Fames Varian and Wife. He is designated as south bound replacing "southerly by ye land of Edmund Fornkins".

The Will of Daniel De Voo of Westchester dated 27 October 1773 and presented 8 November 1773 is filed in New York City.

"Item whereas I have a mortgage on lands
that my son Levi De Voo possesses I have cancelled
the said Mortgage and I Do hereby discharge and
forever quit claim for myself my heirs Executors and
Assigns him the said Levi De Voo his heirs
Executors and Administrators of the said Mortgage
and I will and Bequeath unto him the said
Levi De Voo the sum of twenty shillings
to be paid immediately after my death."
Will NYC 30-272

Levi 12e voo, John 12e voo, sons, and Richard Odell, son\_in\_law, executed the Will which was indorsed for probate 18 April 1774.

On the seventeenth of may in the year 1775
Levi Deveau of the Manor of Scarchale in the County
of Westchaster, Yeoman, and Anne his wife signed
an Indenture of Mortgage to Samuel Benson Funr of Mearlem
in the outward of the City of New York, Yeoman.
To secure payment of £ 260 they granted, bargained

"ALL that certain tract or parcel of land (ituate, lying & being in the manor of (caredale, afd., containing eighty one acres & fifty six rods 13 EGINNING at a stone fence near a walnut tree. Standing in the line from thence to 13 runxes 12 iver North fifty seven degrees west fifty one chains and thirty seven links to a spruce & red oak standing by the said 13 runxes 12 iver and thence as the river runs till it comes to the land of the late. Honorable sames the hains and thirty eight links thence south sixty five degrees east fifty two chains & fifty links to the road thence upon a straight line to the place of beginning leaving a road from 13 runxes 12 iver to a walnut tree two rods wide.

AND Also all that other certain tract or parcel lying & being in the Manor of Scardale bounded as follows, that is to say:

13 EGINNING at the road that leads from Eastchester to the White Plains at the North courner of John Fishers land that lies on the east side of the road that is now in the possession of John Wilsey running southeasterly by and with the said John Fishers land to Benja Griffens land from thence northerly by & with said Benjamin Griffens land to the said John Fishers land to the aforesaid road to the first mentioned bounds where this second tract first began.

tying on the west side of the afd. road bounded easterly by the road or highway:
Northerly by Thomas Vails land westerly by the said John Fishers land & Southerly by the said John Fisher land

the last above mentioned two tracts contain together forty three acres and an half be the same more or less."

[Mig C - 23]

The mortgage witnessed by Tonathan fowler June and Philip Pell was proved before Tonathan fowler 17 May 1775.

The first described parcel was sold 6 sune 1789 to William Popham.

The Mortgage was redeemed, discharged 3 July 1798.

Listed in the 1790 Census living in the 70wn of White Plains "Devoe, Levi 1-1-1" Levi 12evoe and Wife.

Granted by Turf and Twig

Tonathan Milk sold the 63 acres of Manor land purchased by him from Caleb Heathcate in 1716, sold his holding piece by piece.

A memorandum telk that fonathan mills confirmed with quaint and olden ceremony "on ye tenth day of October Anno. Dom. one thousand seven hundred & twenty six" the grant of eighteen acres given under his mark. He "delivered quiet & peaceable possession & seizin of ye land" to Benjamin Griffen "by turf and twigg in ye presence of us titus his Pennington and John Griffen".

sale of ten acres adjoining land of francis Nelson went unrecorded. However, a 1733 Deed includes the plot. That year on October 8 francis Nelson and Wife Anne for I 250 conveyed 60 acres to William Barker of Mamaroneck, Blacksmith.

The bounds of fifty acres copy exactly the description in the original Beed given by Caleb Heathcote. The small parcel is bounded

"13 EGINNING at a stake web is a bound

of ye first mentioned pareel of land,

then northwesterly ten rods, thence southwest

one hundred & sixty rods to a stake

on ye north by said Mills land

thence southeast ten rods to a walnut bush,

thence from ye bush to the stake first mentioned

containing ten acres."

Richard Cornell and Gerardus Brake witnessed the signing and sealing of the presents.

29 November 1738 Gerardus Brake appeared and declared the sale before frederick Philipse who thereby allowed the peed to be recorded by W. forster, Clerk.

78

The 19eed Tonathan milk of ye manner of Scaredale gave 9 May 1732 to Pollecarpus Nelson of Momaroneck, Youman, recounts in brief the history of the plot which he freely, fully and absolutely granted for Fourty Pounds.

"... one massuge or tract of land setuate lying & being in John 12 ichbels tattent near by ye lands belonging to momeroneck being thirty five ackers & is butted & bounded as followeth westwardly by ye lands yt was formerly Coll. Heathcote & now in ye possession of John Magfarling northwardly by ye land of John 12 hods & a direct line to a burch tree standing by ye 12 hode. Joing up to for meaddows estwardly by ye said road and southwardly by ye land of Frances Nelson

with all ye housen outhousen orchard & all manner of other fruit trees rails gardens forces & all other improvements thereon \_\_\_ "

G \_ 80

John + 120gars and Nah. Palmer witnessed.

28 March 1733

Nehemiah Palmer (who being one of the People called Quakers) upon his solemn affirmation declared before William Willet. He examined the weed and allowed the Clerk, W. Forster, to copy the original for record.

134 terms of his Will filed in New York City
23 March 1738/9 Polecarpus Nelson of Mamaroneck
bequeathed the Scarsdale holding to one of his five sons
under the date 3 October 1737.

"I give unto my fourth son klijah Nelkon all that my lands House + Improvements which I have in ye mannor of scarsdale + purchased of fionathan milk there

also I give unto my sed son Elijah
one hundred acres of land of my right
in sed Tract of Land called ye nine partners

To have 4 to hold the above Lands in scarsdale

4 4 One hundred acres in 4º nine partners Tract

with every the appurtenances unto both of them

belonging unto my sd son Elijah Hellson

his heirs 4 assigns and to his and their use benefit

and behoof absolutely forever "

Will NYC 13 - 201

The sons Malaer Shalel Hashbax, Thomas and Enoch each receive 200 acres in the Dutchess County Tract. Shadrack, the youngest son, is given the house and lands in Mamaroneck and salt meadows at Rye.

The daughter (ilser, wife of Isaac Gidney, is allotted £ 1 105 having already received her share of the estate.

The remainder and recidue of moveable ketate is to be shared equally by his Wife Ruth Nelson and daughters krana, Gloriana, kether, Ruth and Mary.

colon Holms, George Denies and Samil Durdy signed, subscribing witnesses.

Administration of the Will granted by the Court assigned final accounting to his brother Francis Nelson and to his brother in - law fino. Gidney - the two whom. Polacarpus Nelson, oldest son of fiohn Nelson of Mamaroneck, had nominated as his chosen Executors.

POLYCARPE! NELSON

WAS

13012N

IVLY 21 ABOT.4.
A. CLOCK. IN. THE. MO
RAING. IN. THE. YEAR
1688. I. FINNIST, MY. CORS
AND. QUIT. THE. LAND. IN
WITHES, HEREOF. MY. HART, MY
HAND. DESERTE D. DESEMBER. 19

The self styled epitaph all but completes the story.

The Nelson record for Scarsdale breaks abruptly save that

"mahal shahal Hashbash Nolson, who being an infant under ye age of twenty one years is admitted by Isaac Sibney quardian ... 13th day of October in ye thirteenth year of his majesty's Reign Anno Dom 1739 by me ...ohn Thomas Judge"

Exther Melcon ... under the age of twenty one years is admitted by Richard Cornell Jun'r her quardian ... the eighth day of May in the 17th year of his majestics reign Anno Domini 1744 by me, Sam'll Purdy Judge"

4 - 348

Elijah Nelson? It remains for a scaredale Deed of 1756 filed with Early Town Records of Mamaroneck wherewith . Tohn Roads by turf and twig conveyed 40 acres to william Barker to disclose the south bound as "the land william griffen lately bought of Elijah nelson". A - 15

# Monathan Griffen

recorded his tar Mark 26 March 1728.

"a crop on the near ear & a half penny on each side and a hole in ye off ear"

£ - 196

(horthy thereafter Tonathan Griffen came into the manor of Scaredale. Two of his recorded land purchases link to mystery that surrounds Peter Winn, William Forgason and Wife Mary.

In 1732 July 3 Jonathan Griffen of the Manner of Phillips Burrough bought 40 acres adjoining land of John Gedney for £ 50 from William and Mary Forgason of Crumpond. This land by location once belonged to Peter Winn. missing the record that talk from whom, when the Grantons acquired the premises

"with all ye edifect as house & all other buildings, orchards, gardings, timber, trees, fences..."

9 - 122

The peed sealed, delivered in the presence of Toshua Tompkins and Edmd. Tompkins was presented for recording before frederick Philipse, Judge, 9 march 1734 by Joshua Tompkins.

meanwhile, 6 January 1733, Jonathan Griffen made another purchase. From John Fowler as Executor he bought 18 acres for £ 27. The plot adjoining land of John Gedney lay

"by ye highway yt goet from M

to for meddow, thence northward along the highway
untill it comes to ye highway yt. comes

from ye White 1 lains "G-195

The piece of land included the 12 acre parcel sold in 1727 by Toseph Brake to William Fowler and described as bounded on the East by land which Fowler "bought of Peter Winn".

## Quaker Shadows

13ut twelve years after Indian title to Mamaronack lands was vested in John 12ichbell the Quaker set foot.

While Goorge fox, sounder of Quakerism, preached at Council 12ock in Oyster 13ay 7 August 1672 two followers namely stames honcaster and Christian Holden crossed over and "held a meeting at Kyo on ye Continent" The place where they proclaimed tenets of the new doctrine actually locates in the present town of mamaroneck.

Near the close of the 16 hundreds certain friends loft Long Island, settled in Westchester.

An historic record from early manor years remains. Calob Meathcote presided over a Court of General Sessions when a patition signed by Josiah Munt, John Fferris and Morsman Mullines to have their place of meeting registered in accordance to the Act of Parliament was read at their "Mumble Request". Thereon, 6 June 1704, the Court ordered that the petition be recorded. Just legal sanction established that "the meeting of Decenter productants called Quakers be held at John ferris in Westchester and at Samuel Palmers in Mamaroneck"

C - 1047

From 1704 until 1739 Mamaroneck meetings were held at the house of Samuel Valmer.

The first recorded meeting for worship in Mamaroneck appears in the minutes of flushing Monthly Meeting of 2 August 1711.

Varehace monthly meeting which encompassed Westchester, mamaronack and 1840 was established 9. June 1725. Meetings were first hold 1726/7" at the house of James Mott" then from 12 Sept. 1728 to 1 Nov. 1731 "at the house of Josiah Quinby". Thereafter the place is undeclared.

On the 9 day of the 11th month 1728 a 1reparative meeting was appointed to be kapt on the first fifth day of Every Month Momaroneck " Cames Mott, O Palmer, John Gregen, Nohemiah Palmer and (. Mott are appointed Mambers.

> Noteworthy is the minute for the 10th day of 40 Tel Month 1730. "Richard and handh Cornwell Certifycate from the Monthly Meeting at Wastbary was read and well approved of."

That Removal Cartificate recorded in The Farliest 1300k of Minutes

of Westbury Monthly Meeting reads

"at amonthly meeting held at the meeting house at Westbury the 29 day of the 5th mo 1730 a certificate was signed for Richard Cornell & hannah his wife, to the monthly meeting at mamerinick within the bounds or limits whereof they are removed to."

# relected entries relate to Cornell family early years.

12th day of the 9th month Richard Cornwell to next quartarly moeting Samuel Vail 13th day of the 3d Month Richard Cornwell Yearly macking 1731 John Grafan 9th day of the first moonth Richard Cornwall proposal mary ferris of marriage 1731/2 10th day yo 6th moonth Totals Hunt to Next Richard Commell quarterly meeting 1732 10th day of ye third Moonth Foriah Hunt to Next Yearly meeting 17.33 Richard Cornell 14th day of the 4th moonth Richard Cornwoll appointed to inspact 9th day of the 6th moonth Richard Cornall to report Josiah Hunt next Quarterly 13th day of ye 7th moonth Michard Cornwall to make up accounts 9th day of 3rd Mooneh with the treasurer Nehamiah Palmar Joseph Cornel proposal Beh day of 8 mo Phoba Ferris of marriaga Richard Cornall to Next Yearly meeting 1735 (ilvanice Palmer

16.10.1736

virection of Yearly Meeting

"...the Year of our Lord beginneth
on the 25 Day of March Shall not
be made use of from and after
the last day of December 1751."

8 . 12 . 1738

Foreph Rodman appointed
"one of the Overseers of Mamaroneck
inecting instead of Fohn Grefon"
(first use of word Overseers)

8 day of ye first month 1738/9 "Tokeph Rodman Obadiah Nehemiah Kilvanus Palmer

are Appointed to Agree with Workmen and 1 rovid Material for 13 wilding a meeting house "inivity foot Square"

Twelfth day

of second month

1739

alco

3.9.1739

"this meeting Appoints
To saph Rodman and Tohn Burling
to purchase a half Acre of Land
of Silvanus Palmer and Receive a 1200d
for the same for the use of the meeting"

The need recorded 23 march 1752 confirms that Silvanus Palmer, son of Samuel, conveyed a plot for a meeting house lot to Trustees Nehemiah Palmer, John Griffen, Benjamin Valmer and William Mott.

6 . 9 . 1739

" Toroph Rodman
appointed Collector for money to build
mtg. house at Mamaroneck "

The Mamaroneck Meeting House of 1739 in strict keeping with Quaker belief in simplicity was not a "steepled church" but described as "one story high with a chimney on it"

14th day of 12 m

" at the meeting house"

14 day of 8 mo

Benjamin Cornal
Abigail Stavenson
Intention of taking each other in marriage

11 day of 9 mo

"report for momarineck
that the meeting is kept twice a week and
as for love and unity things are pretty well"

4 . 12.1742

Subscription "direction of Yearly Meeting to raise money toward paying for a piece of land in New York to be Added to the meeting house ground there"

9 day of 42 12 mo

"This meeting doth order the Clark of this meeting to get a Quarto Bound Book for the use of this meeting."

3. 4. 1753

Came Micajah Cudney and
Rijah Cudney with a Warrant
from Fonathan Griffin Captain
of Chardale + Mamaroneck and
took a Cow and Calf Value £.5 --for my felf and fon 13 anadict
not Appearing in Army on the Muster day
at 18ye as the Warrant Specified
13 anedict Carpenter

13th 1mo

"Cama James Hunt
Constable of Scarsdale and took
(as he said) two Bushels of Wheat
worth 3/6 as he told me for Preist Rate
the demand being 12/
Joseph Cornell

5th 7mo
1763

Tohn Griffan accepted for mambarkhip

9th 10m0

"Benedict Carpenter
desires a few lines from this meeting
to signific his clearness
in Relation to Marriage "

10th 6ma 1773

"ferris Commell desires a Certificate on Account of Marriage this meeting appoints 13 enjamin 12 almer and Edward 13 urling to make enquiry into his clearness and prepare a few lines and bring to Next Monthly meeting"

8th 7m0 1773

"--- a Certificate was read and signed by the Clerk on behalf of this meeting for Ferris Cornell --Directed to the Monthly Meeting at Flushing"

14th 7m0 1774

"Kephan Cornell

A Richard Burling

are to take a deed of uses for the land where

the meeting house is built at Mamaroneck

of Edward Burling and Foseph Griffen and

12 eport to the monthly meeting "

Quary 17 - Answer
"no Negroes Imported, 13 ought or sold of late
and those that have them in a degree of Moderation
as far as we know "

gth qmo

"Tarrix Cornell
"Tarrix Cornell
"Tames Fowler
and Tames Horton
are added to
Stephen Cornell
4 Richard Burling
to take deeds for the lands 4 meeting houses
at mamaroneck and the Purchase and
make Report to the Next Monthly Meeting"

### Claim and Counterclaim

A quasi-silence enshrouds the advent of the Quaker one Richard Cornell of cow Neck from across the Sound. He is acknowledged, honored as the first Quaker to come into the area. In the early years of the seventeen hundreds the name Cornell attaches to large holdings across which falls the shadow of John Richbell.

The cornell lands had been sold neither by caleb Heathcote nor his heirs. The story, tangled and long and complicated, drags through many a year. The account of controversy pieced together from scattered record begins in the reign of charles II, ends in the reign of George and touches both sides of the Atlantic.

peclaration accompanying Inventory of the Estate of John Richbell, 26 July 1684, submitted by Thomas Hatfield, Henry Fowler and John Neilson foreshadows difficulty dire and troublesome.

"And as for a certain tracte of land we leave that for our superiors consideration and understanding the use thereof, apprizement made by us."

inree Mortgages executed by John Richbell but never satisfied by him are involved.

- to cornelius Steenwyck of New York
  in Dutch and English 20 November
  £ 125 on West Neck 1673
- to Robert Richbell of Southampton in old England for 99 years 16 May
  - for 99 years 16 may 1675
- to Thomas Kelland of Boston

  £ 100 on Middle Neck 7 July

  and West Neck 1676

The New-York Historical Society

The manor of scarsdale adjoining the mortgaged lands was caught in litigation that followed transfer of Richbell ownership.

During intervening years the 1675 Mortgage passed from Robert Richbell ir to his son siames Richbell. Next the Mortgage Deed became property of Edward Richbell, grandson. He with consent of Mary Richbell daughter and executrix of Robert Richbell ir secured an attorney to act on his behalf.

13y letter bearing date 7 March 1689 Edward Richbell empowered William Pinhorn to enter and take possession of the mortgaged premises.

Thus by virtue of authority given him William Pinhorn

in the County of 13 eighan in East New Tersey

of money to him in hand paid for the uses of the said Edward Richbell by Samuell Palmer of Mamoroneck, aforesaid the receipt whereof is hereby acknowledged hath bargained, sold, assigned + sett over and by these presents doth bargaine, sell, assigne + sett over unto the said Samuell Palmer, his heirs, executors and assigns All that the above mentioned indenture of mortgage & the sume & sumes of money therein mentioned, & thereupon due & payable

To Have and To Hold the premises to the said samuel Palmer, his heirs executors + assignes forever. Intestimony whereof, the said William Penhorne, hath hereunto sett his hand + seale the first day of May 1695."

samuell Haight and Wm. Nicoles signed in witness.

William Pinhorne acknowledged the sale before Roger Mompesson, Chief Austice of the province of New York 15 March 1705.

Samuel Palmer purchased the land from the Indians. On the fifth day of November 1701 "for a valuable consideration" the Indian Ann Hook released and confirmed unto Samuell Palmer his heirs and assignes forever

"ALL that my parcell or tract of land formerly called Mangopson Neck, now called by the name of the Great Neck, which is butted and bounded as hereafter express, that is to say, easterly by a brook called by name Pipins brook, which runs into the salt water creek, and so running round alonge by the Sound and so runing up to a brok called by the name of cedar or Pine brook.

Together with a parcell of land running up said brook by a range of marked trees untill they meet with the marked trees of Colf. Caleb Heathcote and from thence running by the afore said range of marked trees downe to the said 12 ipins brook to the aforesaid salt water creek "C - 369

Following promise to "forever warrt + defend the said samuel, his heir; + assigns" the mark of Ann + + Hook and the marks of four other Indians were made in the presence of 13 enjamin Collier. Ann Hook acknowledged the written deed before James Mott, Justice of the 12 eace, 6 November 1701 and it was entered by 13 enjamin Collier, Crerk.

On the first day of January next, 1701, Samuel Palmer executed a Deed with John Foster and Abigail his Wife of 130ston. Therein Abigail is identified as late the Widow of Thomas Kelland and holder of the 1676 Mortgage. For "a certaine sume of 900d flawfull money to them in hand paid" the Grantors renounced all claim. The covenant carries all three names Thomas Kelland, John Foster and Abigail his Wife. It grants that the premises would in no way be charged or incumbered in estate. The Deed voiding the Mortgage signed John Foster, Abigail Foster was acknowledged that day before Penn Jonsend in the province of Massachusetts 13ay, in New England.

Samuel Palmer of Mamaroneck by his will dated 18 March 1712/13 deviced Middle Nech to his four sons Nehemiah, Obadiah, Sylvanus and Solomon. £ - 133

8 ffebruary 1722 Josiah Quinby and Others purchased the reversion from Edward Richbell.

John Rodman Jun an associate of the Palmers sold his right in the premises to Josiah Quinby, Richard Cornell and John Townsend. Thus they along with the Palmers were involved in the dispute arising out of the Steenwyck Mortgage.

That first Mortgage given in 1673 had been assigned to Frederick Philipse and by terms of his will went to Sacobus Van Cortland and Adolph Philipse. Thereupon the two negotiated with Edward Richbell for release of all John Richbell land except Palmer claim to land between Westchester Path and the Sound.

Through a technicality van cortland and Philipse laid claim to that part of Middle Neck lying North of Westchester Path extending into the woods. Division lines bounding the Necks were disputed — did the lines run North or North - Northwest?

Articles of Agreement made 27 May 1723 faited to resolve differences.

Suit was brought in January 1725.

The case in Chancery 3 April 1727.

Obadiah Palmer

Nehemiah Palmer

Silvanus Palmer

Solomon Palmer

Adolph

Tosiah Quinby

Thomas Townsend

Richard Cornell

Henry Cock

Adolph Philipse
75 Jacobus Van Cortlands

The Complainants Council was comprised of Mr. Hamilton of Philadelphia, Mr. Kensey, Mr. Smith and Ta. Alexander.

The Alexander Papers preserve the record.

13riefs, legal arguments and evidence review and reveal dispute \_intrigue \_delay\_disagreement \_ accusation \_ broken promises \_ attempted settlement \_ related documents.

13 May 17 27 the decision was given that Middle Neck, like East Neck and West Neck, extended 20 miles into the woods.

Tames Mott, son-in-law of John Richbell, was granted Letters of Administration by William Burnett, Governor, to settle Robert Richbell's estate 2 November 1728. The same day James Mott assigned to the Palmers the Richbell Mortgage. On 28 November 1728 he assigned and set over the Helland Mortgage to the Palmers.

Trespass Trespass on Manor Lands

The question remained still unresolved the bound line between the East Neck and the Great Neck.

An old paper filed at the Hall of Becords in New York preserves, presents the 1733 account of an ejectment suit against Social Quinby. The action was brought by Fames the Lancey and Anne his Wife and Martha Heathcote Junr. under the Age of twenty one years represented by Mrs. Martha Heathcote wiclow, her mother.

November 6, 1733 Joseph Murray their attorney reminds that in the Term of the Court October last past complaint of trespass was made.

"that he the said Tosiah the twelfth way of Tune in the year of our Lord one thousand seven hundred and thirty two with force And Armes — did break + Enser

And their Trees to Witt one hundred thes small trees one hundred White Oak Trees one hundred black oak Trees one hundred Walnutt trees all of the Vallue of forthy pounds curr! Money of New York there growing

Did then + there cutt down + carry away and also other trees of them \_\_\_ to with other one hundred small trees one hundred white Oak trees, one hundred black oak trees one hundred red Oak trees one hundred Walnutt trees All of the Vallue of other fortypounds like Money these also lately Growing

vid then and there Girdle cutt + Destroy

And also the Herbage of them... to the Vallue

of twenty pounds like Money there lately growing

he the said Josiah by Walking with his feet Did then + there Tread down + consume And other Herbage of them ... to the Vallue of other twenty pounds like Money there likewise Growing

with certain cattle to witt horses + cowes And hogs with Eat up Tread down + consume + Other harms to them

As the said Fosiah Quinby by William Smith his Attorney — saith that he is not Guilty of the trespass Aforesaid in Manner + form as the aforesaid "

The case assigned on the fourth Tuesday in March was concluded in Westchester at Westchester County Court before Lewis Morris Esq. Chief Justice of the Supreme Court.

"Josiah Quinby is Guilty of the trespass within Mentioned in Manner + form as the Aforesaid James to Lancey + Anne his Wife And Martha Heathcote Jun! within against him thereof have complained + they assess the damages of the same James to Lancey + Anne his Wife + Martha Heathcote Jun. by occasion of the trespass afore (aid besides their costs + charges by them about their Suite in that behalf Expended to four pounds for their Costs + charges aforesaid to six pence."

The Deed Josiah Quinby gave to Richard Cornell his father in law dated 3 October 1738 reads with double meaning in controversial setting.

"... Whereas josiah Quinby of Mamaroneck...
Yeoman is entitled by purchase to certain lands in ye county of Westchester in the great & middle neck of john Richbell's pattent in said Mamaroneck, in company with Richard Cornell & others & is also entitled to certain lands in ye pattent of john Pell in said County (in both as yet undivided & ye certain quantity not known, as ye said deeds & articles for his said rights may at large appear)

Now know YE, that ye said flosiah Quinby for & in consideration of ye sum of NINE HUNDRED POUNDS, current money of New York, secured to be paid to him by Richard Cornell of Mamaroneck afore sol by ye first day of May, next ensuing Hath given granted and by these presents absolutely do give grant bargain sell assure release convey + confirm unto ye said Richard Cornell his heirs & assigns forever Three hundred acres of land to be taken off & out of ye said fiosiah Quinbys right to ye said grant & middle neck in John Richbell's pattent or John Pell's pattent or part in both to make up said three hundred acres, at ye election of said Richard Cornell & preferrable to any by his first choice

... it is ye intention said Quinby & this deed yt said Wichard Cornell or assigns shall have & take in possession ye farm & improvements he hath made at a place called horse ridge wich is supposed to be in said pattents and to be ye grant or part of said three hundred acres

... Toxiah Quinby for ye consideration aforesed doth grant bargain & sell unto the said Richard Cornell his heirs & assignes his now dwelling house in Mamaroneck aforesed, with one acre and a half of land thereto adjoining bounded easterly by ye countey road, northerly & westerly by the land of Henry Disbrow & southerly by ye land of James Moti

... ye following movable part of his estate that is to say one Negro man named Aaron also all his horses & mares (except one breeding mare called saybrook) also one barrow hog two sows & ten pigs also all his Neat Cattell being about twenty one in number (except only one cow)

Miso one cart & two plows with ye irons unto them belonging, also all wheat Egrain standing being + growing & other appurtenances & moveables upon ye said josiah Quinbys farm aforesd, at horse ridge

Also all Esingular his household goods of what sort soever (excepting only ... one bedd Esurniture, one table, one looking glass, one iron pott, one brass kettle, twenty shillings worth of pewter, six chairs with rush bottoms & one clock Eall his waring apparrell for himself Esamily "

The Deed signed Josiah Quinby, Hannah Quinby was witnessed by John Neally and Jno. Carhartt. 27 March 1739 John Carhartt declared the signing before John Thomas, Judge, whereby the sale was recorded.

Regardless of pall of rightful ownership Richard Cornell added the disputed lands to his own question ridden holding. Trespass claim but transferred, remained unsettled, outlasted his lifetime. In the interim Richard Cornell son of John son of Thomas became a cornerstone of Scarsdale history. To his heirs befell the problem.

Children	r of Richard an	d Hannah (Thorne) Cornell
Mary	7.10.1703	m. Edward Sands
Deborah	1 . 3 . 1705	m. Matthew Franklin
		a Quaker Preacher
Richard	6.10.1708	m. Mary Ferric
Hannah	26. 2.1711	m. Toriah Quinby
Tioceph	4.11.1712	m. Phebe Ferris
Phebe Thorne	6, .3. 1715	m. Ebenezer-Haviland
		Tohn Williams
ciohn	30 . 7 . 1716	unm.
Rebecca	30 , 7 . 1716	m. Edward 13 urling
£lizabeth	15 - 11 - 1717	m. Aaron Palmer
		m. saron Quinby
Benjamin	18. 9.1723	m. Abigail Stevenson

pominance of Cornell among allied and early established families is emphasized in a count of staves held in the Township of Mamaroneck and the Manor of Scarsdale by Toseph Sutton,

capt. taken	April	the 5th	17.55.	
-------------	-------	---------	--------	--

	ale	emalo
Owners Name	ξ	4
Allair, Elizabeth	5	1
Barker, vaniel	1	0
Barker, William	1	-1
Baylis, Nicolas	1	1
Bloomer, Reuben	0	1
13ridd, underhill	2	2
Cornell, Moseph	- 1	1
Cornell, Richard	2	- 1
Cornell, Richard June.	1	1
Disbrow, Hanah	1	1
Gidney, John	1	1
Griffen, Benjamin	0	1
Griffen, William	1	0
Griffin, Tonathan	1	1
Hading, Thomas	1	1
Hill, Anthony June.	1	1
Merrit, Edward	- 1	0
Palmer, Benjamin	0	- 1
Palmer, Nehemiah	2	1
Palmer, Nehemiah, inn.	1	1
Roads, John	1	0
Stevenson, John	2	1
Kutton, Toseph	1	0
Townsend, John	0	1

Early New York State Census Records 1663\_1777

Richard Cornell born 26.1.1678 died 15 April 1757 the year after the death of Hannah his Wife. With the words "I Richard cornnell of the mannor of Scarsdale" begins his Will dated 31 October 1756. Proved the year following, 4 May 1757, his order sets the future Cornell pattern that traces through Scarsdale history for the century next ensuing and beyond.

"it is my will that my four sons
Richard Joseph John and Benjamin Comnell
Shall have and I do give unto them, all my Lands
lying in Scarsdale New Rochel and Momarineck
not before this disposed of by Deeds and that it shall be
equally divided between my said sons above named
to hold the same to them their heirs + assigns forever."
Will Nyc 20.251

soit was that thereafter claim of trespass — trespass on Manor Lands was made. Four separate ejectment suits were instituted against 13 enjamin Cornell, Toseph Cornell, Peter Cornell son of Richard 2 deceased, and John Cornell.

"The 1300k of the Supreme Court of Judicature" at the Hall of Records in the City of New York with entries from July 31, 1764 to August 3, 1766 contains two dockets pertaining to the Suits.

p.37 3 August 1764 John Denn exdim

Anne De Lancey + Lewis Johnston @ Copy Hicks John Cornel

John Denn exdim same

(a) Copy Jones

Benjamin Cornell The Like

p. 38

Mr. T. Jones

The same Mr. A.V. Cortlandt

exdim, Same

@ The Like To seph cornell

The same exdim same

Deter cornell

of Westchester County were related to some of the parties concerned. So Facobus 13 leecher, Esq. of New Rochelle and Fonathan 13 rown of Rye Gent. were appointed elisors to return a Fury.

A view of the premises by the Jury was ordered.

The rannel was to be returned before 28 August and viewing by Jurors to be four days later.

130th 1°laintiff and Defendant had the right to choose a person or persons to show and survey on his part. p. 258 3 August 1765 John Vennedem

Ann the Lancey and Lewis Tohnston

13 enjamin Cornell

Copy T. Jones

Thomas iones reports that ionathan Hampton will show premises for the Plaintiff and that Timothy Wetmore will show for the Defendant.

No further entries appear in court Records.

The conclusion is told dramatically by a great-great grandson of Caleb Heathcote, Edward Floyd De Lancey. With the Articles of Agreement executed 21 March 1769 in his possession the renowned historian wrote the story for the "History of Westchester County" by T. Thomas Scharf.

The People

"William, Earl of Stirling Peter Van Brugh Livingston, John Stevens, John Reid, Walter Rutherford, Robert R. Livingston, Gentlemen, William Smith Jun Esq., Thomas Smith Esq., Joseph cornell, John Cornell, Benjamin Cornell, and Sarah Cornell, Executors of Peter Cornell, Edward Burling, Benjamin Palmer, John Palmer, Yeomen, Mary Ashfield Spinster, Sarah Morris as widow and Richard Morris Esq., William Smith Jun", Esq., Surviving Executors of Lewis Morris deceased, James Kinsey of New Jiersey, and John Thomas jun". Of Westchester, of the one part

#### and

Anne to Lancey widow of the Honourable Tames to Lancey Esq. to beceased and Lewis Johnston of terth Amboy, New Tersey, Physician of the other part"
The Arbitrators

"Samuel Wyllys of Tiericho Long Island, Gentleman, Abraham Clark of Elizabethtown, New Tiersey, Stephen Crane of the same place, Gentlemen, William Nicoll Tof Islip, Suffork County Esq."

The task set in the Articles of Agreement was "to fix the true point near and below Westchester Path from which the dividing line was to be run in a North Northwesterly direction."

The hearings were long. Much evidence was presented. The Counsel for Anne toe Lancey and Lewis Johnston was Thomas Jones. The Counsels for the others were Whitehead Hicks, John Morin Scott and William Smith Jung.

## The unanimous decision

"we do award, order judge, and determine, that the place where the straight line of partition that is to run between the said two Necks or Tracts of Land shall begin in the middle of the creek or run of water leading from Dirty Swamp where the said creek or Run of Water crosses Westchester old Path."

## The boundary thus established

"except in one instance where the line went through one of the houses, which threw a little of the land west of the line and on the Middle Neck."

"the result was to show the Cornell farms were in the Manor of Scarsdale where Colonel Heathcote had originally laid them out."

#### Whence and Whither

magfarling -- M Farland -- Macfarling -- Macfarland -- Mefarlen -- Mackfarlin -- Mefarlen -- all one and the same neighbors of Rhodes, Barker, Cornell, Ciriffon, morrell. Whence and when the family came into the manor of scarsdale is not on record. The name maintained more than half a century puzzling, perplexing, tragedy the most frequent leagnote.

In 1732 John Magfarling is a bound to land Jonathan Milk conveyed to Polecarpus Nakon.

The Will of John Mackferlin of (care Dale Mannor in the county of West Chester and province of New York is filed in New York City. Dated 27 December 1742 and proved 13 August 1744. He names his Wife Jannett and John King of New Rockelle his Executors. John his Rods and John King witnessed signing the Will wherein

"I give and bequeath unto my Oldest con John Mackfartin the sum of five shillings to be paid by my Executors on wemand

As for my tetate in Lands Houses Goods and Chattak I give and bequeath unto my Beloved Wife Jannett During her Widowhood or Natural life she paying all Debts and Charges contracted or owing by me on my account and at her Decease or Marriage the Estate to be sold both Moveable and Immoveable and the Money Divided into three Equal parts

one of which shall be wivided equally between my two sons John + Joseph

the other two thirds shall be given to my two youngest sans 12 obert and James each one third of the whole estate

Item to prevent any Mardship that may arise to my Beloved wife in case my Children prove undulifull I will and Impower her hereby to make the Best of the Estate she can and having sold it take thirty pounds of the price it sells for to her own use part or portion

and Lett the Residue to vivided.

amongst my four Sons in Proportions above said."

Will NYC 15 - 260

On 3 February 1747 Westchester county !! Records under the signature of Santh Purdy, Judge, declare Robert Mac Farling a ward of William Barker and James Mac Farling a ward of Lewis Angevine.

G - 404

#### From across the Boundary

first beyond the scarsdale - Mamaroneck line on the west side close by the highway leading to Mamaroneck stands the Griffin homestead. The original old dwelling recalling the brother, John and Benjamin Griffin is incorporated in the enlarged structure.

The land on which the house stands long declared "the choicest portion of John Richbell's plantation" was conveyed to John Griffin of Flushing in Queens 29 June 1711. The parcel sold by John 13loodgood who had title from Caleb Heathcote identifies as Lot, No. 6 on the 1774, Manor, Map.

This land across the sound in Westchester acquired, perhaps enticed by the fact that his father Edward Griffin acted as interpreter when John Richbell purchased his land from Indian proprietors.

Howbeit "in consideration of natural affection and fatherly love" the plot was twice conveyed by John Greffin Sr. and his Wife Elizabeth.

A moiety was granted to John Greffin, June. G - 397 22 March 1711/12

A full moiety was granted to their son Benjamin Griffin 1 June 1721. F - 142

Meantime John and Benjamin and their father made purchase 4 April 1715 of 110 acres in Mamaroneck from John Dubrow.

Two lines of the Griffin family descended from Edward' John? extablished in the Mamaroneck - Scarsdale area.

Griffen Griffin Griffen

Griffin Griffen

Legacies from his father established william Griffen both in Mamaroneck and Scarsdale. Benjamin Griffen by his Will of 1 May 1731, proved 14 June 1731, bequeathed to his son William

. 20 acres of land in the Seventh Lott in Mamaroneck

"eighteen acres of land lying in the Mannor of Scarsedale which I bought of Fionathan Mills"

· a share of Salt meadow and fresh meadow

WILL NYC 11 - 129

As william Griffen of Mamaroneck that son of 13enjamin and mary (12isbrow) Griffen bought land in the Manor of Scarsdale in 1748.

john Roads of the manner of scarsdeal and Isaac Roads of Philippes Manner in Dutchess County granted to William Griffen, Yeoman. The need given — what a foiled and tantalizing substitute for the original unrecorded need mentioned and partially quoted. The secondhand treasure only remains to recount, verify and repeat early history otherwise lost.

Released in consideration of £15.5 paid and secured to be paid "ALL that a certain fifty accord of land setuate and lying in the manner of SCARSDEAL, in the County of westchester, it being part of that one hundred accers which I bought of Caleb Hethcot, Exqr. as by a deed from him, to me nohn Hoads, doth fully appear, and the aboverd. fifty acare is bounded as followeth, vixt, 13 EGINING at a stake with stones aboutit, by the road, thence runing along (aid road nine chains to the corner of Richard Cornell Land, thence runing round said cornells land till it comes to the high way or road which leads to New Rachal, thance by said road untill it come to a black oak trea marked, thence runing coutherly as the fence now stands eleven chains, to a stake with stone about it thence esterly to a stake with stons about at the road where it first began, containing within the above mentioned bounds fifty acers, nither more nor less."

G - 430

in the presence of i. Wetmore, Gill. Bloomer and William Barker. The bargain made 9 may 1748 was presented 23 May 1748 before Samuel Purdy and recorded by 13. Nicoll.

from his Mother Mary Griffen, William Griffen received a legacy in 1760 ~ her bequest to him a bond and seven sheep.

WILL NYC 21 - 488

this name one of three inscribed on the 1774 Manor Map "Cornell. Wm. Griffin. Wm. Barker" as owners of the land northward of the Scarsdale. Mamaroneck line.

Honetheless, both amiss and lost, records that establish when and from whom William Griffen acquired the greater part of his estate.

Other names attach to veeds that confirm his title or that contain clues to ponder.

# Edge of forever

134 repute it was in the year 1713 that Richard Cornall of Cow Nack on Long Island purchased 500 acres from hour of Samuel Palmer Quaker Records establish the year - 1730.

As opposed to his coming when Richard Cornell a near half century later bequeathed his lands to his sons they lay in the midst of Quaker settlement Griffen - Barker - Gedney - Fowler - Townsend - Carpenter

In 17.57 Cornell lands were taken over by the next generation. The bequest expressed in keeping with the pattern of the day bid for eternity with the words "my said sons to hold the same to them their heir and assigns forever"

The inherited lands as equally divided among the four sons compounds obscurity. The division needs be divined variously.

Piecameal answers backtrack through Wilk, transfers, Land Records and surveys. Each documented proof contributes, recreates the Cornell legend perpetuated from generation unto generation.

Cornell Family history that relates to Colonial years gleaned and briefed repeats in Genealogy entries, in last Wills and Testaments and Quaker Records.

These early years established and structured the firm foundation of the Cornell name destined to shape the contury next ensuing and beyond.

Cornelly of scaredale

Richard 2 Richard

Richard Cornell and Mary Ferris 11.3.1732

Peter 1932 Sarah Haviland 3.5.1751

Executors
Mary Cornell
Peter Cornell
Benjamin Cornell

Witnesses Ebenezer Haviland Abigail Cornell Hannah Cornell

Dated 28 May 1758

Nichard Cornell 1708\_1758 10 June

The very year after Richard Cornell the eldest son came into his inheritance he signed his own Will.

"Ido give unto my son Peter cornell my Riding Horse given me by my father Rich'd Cornell deceased and my wearing appearell and one half of my lands bying in the manner of Scarsdale

I do order my lands att North Castle to be sold ... and as much out of my moveable Estate as shall make two hundred pounds to be put at Interest for my Grandaughter Mary Cornell and to be paid unto her when she shall come to the age of Eighteen years or marryes which shall first happen

I give unto my wife Mary cornell all the rest of my moveable Estate. forever and the one half of all my lands. House Barn and Orchard and meadow during her widow hood and no longer and at the expiration of the time of her widow hood then the whole Land and Tenements. I give unto my son Peter Cornell to him his heirs and assigns forever."

12 roved 22 August 1758

Joseph Cornell and 12 hebe ferrix 20 June 1734

accept Cornell 1712 - 1771 4.11.

noseph 1735 Sarah Hadden 15 auly 1756

Hannah 1736

Tames fowler 1 1100. 1758

12ichard 1738 1748

<arah 17.39

mary 1741 John Merritt 17. 4. 1766

Tohn 1743 Alice Williams

Ferris 1748 Anne Cornell 7.1.1773 Hannah Quinby 13.10.1791

15.8. 1810 Abijah Haight

sarah Cock

"I Toseph Cornnell of Scarsdale

I give unto my beloved wife 12 hebe Cornnell my best bed and furniture in my House and my Negro woman named Mercy and my ryding Chair and harness to be her own ---

and further I give my said wife the use and profits of one half of all my Lands and Buildings where I now live and likewise of that piece of Land that lies on the East side of the road between the Lands that was Peter Cornnell, and Benjamin Cornnells so long as she remains my Widdow, which priviledges are to be esteemed in full satisfaction for her Right of 100wer

I give to my son roseph Cornnell one third part of all my Lands in New Hampshire Government and a Negro 13 oy named Steven

I give to my son John cornnall all my Lands at Horse Ridge and a piece of salt meadow lying at Mamaroneck and one third part of all my Lands in New Hampshire Government and a Negro 1304 named Aaron

I give to my son ferris Cornnell all my Lands and Buildings where I now live and that piece of land that lies between the Lands of Benjamin Cornell and Veter Cornnells on the East side of the Road, and one third part of all my Lands in New Hampshire Government and a Negro 130y named 10mp

he paying to his brother John Cornnall sixty pounds and allowing his Mother the priviledge I have given her and what is hereunder given his two Sisters Sarah and 19hebe

I give to my Daughter, Sarah Cornnell and Phabe Cornnell one hundred pounds apiece, and the use of the two Westermost Rooms in my House ... to use untill they Marry and likewise Sarah if she chooses to Keepa Horse I hereby give her the priviledge to keep it on the Farm with Grass and Hay accordingly

I order my Executors to pay to my daughter Hannah three pounds ... out of my moveable Estate I give the use of the remainder to my widow ... after her Decease or Marriage then to be sold and the Money to be equally divided between my son Joseph Cornnell and my three Daughters Sarah Mary and 12hebe

not withstanding any thing above Written ... my Negroes be allowed to choose their Masters when ... sold ."
Will Arc 28 - 187

Executors
17hebe Cornnell
Toseph Cornnell
Ferris Cornnell

witnesses Elijah Gedney Samuel Townsend Benedict Carpenter

pated proved
1 Nov. 30 Dec.
1771 1771
Entered 28 Jan.
1772

John Cornell

John Cornell 1716 1783 30.7.

When Richard Cornell devised his Lands to his four sons to be equally divided he specifically willed

"that if my con John Commell should die without issue lawfully begotten of his 130dy and that if he dont dispose of his Lands to some of his 13 rothers or sisters or their heirs that after his Death his said Lands which I have given him shall be equally divided between mythree sons 13 ichard Joseph and 13 enjamin Cornnell or to their heirs and assigns forever."

Will NYC 21 - 85

In 1775 John Cornell fold, sold his farm on Quaker Ridge to his nephew Stephen Cornell.

The Will of John cornell dated the eighth day of the tenth month called October 1771 was proved 23 April 1784.

Benjamin cornell and Abigail Stevenson 13enjamin cornell 1723 - 1771 18.9 25.7

By command of Hix Excellency

William Tryon captain General and

Governor the Prerogative (eal

the Tenth Day of September 1771

to the Will of Benjamin Cornell

of the Province of New York was affixed at fort George

Hannah 8.9.1744

John 13urling Jr.

9.1.1767

Jane 18.9.1746

Joseph Griffin

16.4.1772

Stephen 1.2.1749

Margaret Haviland

17.8.1775

Deborah 1.2.1749

Willett 13owne

6.9.1769

Anne 10.9.1753

13enjamin Haviland

16.1.1777

Phebe 25.10.1755

10,10,1774

14.1.1758

11.4.1764

14.1.1758

22.6.1760

10.8.1760

23.8.1761

of the Mannor of Scarsdale.

12ated 22 March 1763
he declared himself "in an inderferent State of Health in 13ody, yet of Sound Mind and Memory."

"I do hereby give unto my loving wife Abigail my Horse and Chair and my Negro 1304 call'd Subiter

I do hereby give unto my oldest son Stephen my Negro 1304 call'd Prince, and all my wearing Appearall, and a Horse that is called his

Igive unto my Son 13enjamin Cornell my clock

I do further give to my loving wife Abigail the use and benefit of all my real and personal Estate provided she should remain my Widow to bring up my Children until they and each of them come to be of age or Marry and then their part or portion be paid them

Parmelia farrington 9.5.1804 Sarah 4.11.1764

Alice Sutton 19.3.1783

Sarah Abigail

13 enjamin

13enjamin

when my son stephen shall come to be of age or Marry then my said Wife shall have the use of one half of my real Estate

Executory
Abigail Cornell
Hannah Cornell
John Cornell

after my son Benjamin Cornell shall come to be of age or Marry my Wife then shall have and enjoy the use of one Third of my real Estate during her natural life provided she should remain my Widow

Witnesses Edward Burling Edward Burling Junt Rebeka Burling I give and bequeath unto my eldest son Stephen Cornell the one half of all my Lands and Rights in Lands to him and his Heirs forever

pated proved
22 March 29 Aug.
1763 1771

I give unto my con Benjamin Cornell the other one half of all my Lands to him and his Heirs forever "
Will NYC 28 - 62

Benjamin Cornell provides that should either Stephen or 13 enjamin die before coming of age and without lawful issue the survivor is to have the entire landed estate.

The Moveable Estate except for his Watch given to Abigail his Wife is to be sold and divided among the Daughters namely Hannah, stane, Deborah, Anne, Phebe and Abigail.

When Stephen receives his half of the real Estate he is to pay each of the above named Daughters Ten Pounds. Should he also inherit Benjamin's half, Twenty Pounds.

Should 13 enjamin receive Stephen's share his obligation to each of the Daughters is set at Twenty Pounds.

Abigail is to support her Daughter Sarah until she comes of age. Stephen and Benjamin are to share in her support in equal proportion.

Peter cornell and sarah Haviland 3 May 1751

Peter Cornell 1732-1767

Mary 30.3.1753 Nathan Palmer 21 May 1772

"I leave to my wife my brown chair horse and riding chair and £ 250.100 out of my moveable estate ... with an allowance for rescented value ofgoods given her by her father and a negro girl

Thomas 19.10.1754 Hannah Lynch 1.6.1779

I leave to my daughter Mary my bald mare

Richard 4.2.1760 Elizabeth Angevine

I leave to my son Thomas my watch and my stallion and saddle and bridle

Nancy Purdy

I leave to my wife Sarah the use of all personal extate --- until

Ebenezer 20.12.1761 Elizabeth Purdy

> oldest son is of age then 3/4 second son is of age then 1/2 third son is of age then 1/4 youngest son is of age then 1/3

Haviland 1.7.1764 mary gale

Lavinia Storms

Executors 13 enjamin Cornell James Horton, Jr. Thomas Cornell

my sons are to be put to trades.

Witnesses John Burling, Jr. John Flandrea Timothy Wetmore

If my wife marries, the executors are to have the use of the estate for the same purpose, and my sons, Thomas, Richard, Ebenezerand Haviland are to have it when of age.

pated Proved

My wife is to have the use of 1/3 after my youngest son comes of age." WILL NYC 26 - 47

24 march 22 Aug. Sarah (Haviland) Cornell 1767 1767 married Joshua Hatfield in 1774.

Abigail 2 Stephen

daughter of (clement) (teventon

Abigail (Stevenson) Cornell
1727 - 1805

The map drawn by Robert Erckine in 1779, Map No.59 of Roads about White Plains without intent emphasizes the passing of the second generation of Cornell. Inscribed the names (tephen Cornell, Thomas Cornell and In Cornell.

13ejore Abigail Cornell of the Town of Scarsdale made her Will her son Stephen Cornell had died.

"I bequeath unto my two Grandchildren Catharine Hossier and John Burling twelve dollars equally between the two

Grandson William Bowne twelve dollars

Vaughter Abigail Cornell one 13ed and 13ed Furniture

All the remainder of my Estate amongst my Daughters

Anne Griffen
Anne Haviland
12hebe Gibb
Abigail Cornell
if dead to their children

Will # - 167

13 enjamin Cornall William H. Cornall

Witnesses Permelia Cornell Tesse Cornell Tane Cornell

Admr. to
13 anjamin Cornell

1)atad 2 March 180.5

1'roved 5 Nov. Admr. 25 June

5 1805

iTolm Griffen 1 Sept. 13 Sept. 1758 1759 proved

"I John Griffen of mamaroneck give and bequeath unto my dear and well beloved wife Hannah Griffen the North West end of my now Dwelling house Viz ye three lower Rooms and the Closet for her proper we to live in as long as she shall remain my Widow but in no wise to sell or rent her Rite to any body Except my son Joseph Griffen

I further Order that the rest of my Estate shall lay and Remain in the hands of my son doseph Griffen untill the deceas of my widow for the bringing up of my small children

unto my

Son John Griffen 2 25

daughter Hannah Griffen 2 25
unto my five daughters
Temima, Mary, Elizabeth
Sarah and Anne

each & 25

unto my three youngest daughters
Phebe, Ame and Debrah

each & 45

and firther Order my son, ioseph Griffen to pay all the above mentioned Legacies at my Widows deceas or marriage in consideration whereof I will and bequeath unto my well beloved son ioseph Griffen all my Estate Real and Personal — both in Mamaroneck and elsewhere?

Witnesses

Maher Nekon William Criffen John Jownsend

Will NYC 21 - 407

Windfall Most Historic

controversy that long delayed settlement of disputed lands in the Manor of Cortlandt underiably became that ill wind of good fortune.

When ejectment suit was finally instituted against a tenant the Supreme Court of Judicature in the Province of New York ruled Trial at 13ar required a Jury of the County of Westchester.

In response to Court order Is: Willet, Sheriff, compiled a List of Freeholders in Westchester County.

The return designating residents eligible for summons dated 25 February 1763 filed 801 names - 16 in Scarsdale.

In the Monor of Care Balening Livie John from - Geoman Eleazar Gloney - Yeoman William Barker .. Younan William Griffin Yeoman Benjaminlornel ... Yeoman Fitos Cornel - German Joseph Gornel - Yeoman John Gioney - Yeoman 310. Sonathan Griffin Yoman. Anoraco Hill -- Yeoman John Veal ... Yeoman Joseph Hadden .... Yeoman Vevine Devos ... Yeoman John Foris --- Yoman Hezekiah Gudney - Somme

Courtesy of the New-York Historical Society

The names of Scarsdale landowners in 1763 read against names entered on the 1774 Manor Map confirms, verifies significant changes within the decade.

# moving Mamaroneck meeting House

when and why the Quaker meeting House was moved from the mamaroneck location to scaredale became lost to memory.

The original records covering the procedure are carried in Minutes of Purchase Quarterly Meeting, manaroneck Preparative meeting and Westbury Meeting.

31<sup>st</sup> of 1<sup>st mo</sup> 1767 The Quarterly Meeting held at Purchase received a request from the Monthly Meeting at the Purchase which was from the Preparative Meeting at Mamaroneck.

The Meeting desired approbation + concurrence of Yearly Meeting

"in removing the Meeting House that is at Mamaroneck so that the meeting house may be placed near the Center of the friends belonging to said Weekly Meeting which this Meeting approves of but as it dont appear that they have fixed on the particular place where the house should be set if removed, therefore this Meeting appoints the following friends as a Committee to assist the friends belonging to that meeting in cheasing the place, and to make report thereof to the next Quarterly Meeting, Vizt:

John Clapp, Joseph Causton, John Griffin + Thomas Vail"

31.st of 10th, Mo 1767 The report states

"we have made enquiry of 13 enjamin Cornel of the price of the land to set the meeting house on, and as he is willing to take ten pounds for one acre for that use, and is not willing to part with any more, we are of opinion, that the expense of removing the meeting house at Mamaroneck, and setting it upon said land, will amount to a bout one hundred pounds, including the purchase money for the land, we cannot determin what the house will sell for; Signed by Edward 13 urling, John Clapp, The Vail, John Cromwell"

dissatisfaction about setting on a piece of ground belonging to 13 enjamin Cornel, therefore this meeting appoints samuel weam, raceb Underhill, Moses Quinby, wavid Halstead and Zephaniah Birdsall to take a review of the place that may be most convenient and to meet the members of said weekly meeting on that account, and said committee or two of them are to take a deed for the land that is concluded to set the meeting house on and make report to the next quarterly meeting.

30th of 4th mo 1768

"The friends that were appointed to take a review... of the places proposed to set the meeting house on for Mamaroneck Weekly meeting --- are of the opinion that a piece of land, of Benjamin Palmer's, near and adjoining . John Cornel's land, is the most suitable for that purpose, as being near the center of said weekly meeting, and as 13 enjamin Palmer offered to give half an acre of land to our society for that use and purpose, and John Cornell half an acre of land adjoining to it for the same use, and also each of them to sall half an acre for three pounds tan shillings a piece, therefore this meeting approves of having a meeting house set up and erected on said land of Benjamin Palmars and appoints Edward Burling and Toroph Griffin to take Deeds of Benjamin Palmer and John Cornell for said land

and John Cornell Edward Burling and Joseph Griffin and Benjamin Cornell, or the Majority of them, are appointed a committee, to sall the meeting house at Mamaroneck with the ground it stands on, and the land to the westward of the house adjoining the road, the width of the house, and give a deed for the same

of 13 anjamin Palmer aforesaid

if that house should be sold, the new house to be near the dimensions of the old meeting house, and to be one story high with a Chimney to it

and a report to be made by said committee to next quarterly meeting

and said committee or some of them, are to get a subscription made by the weekly meeting of Mamaroneck and bring it to the next quarterly meeting "

6th of 8th mo

" Edward Burling -- informed this meeting that deads were taken by Benjamin Palmer and John Cornel, for about one acre of land from each

and that the meeting house was removed from Mamaroneck and set on said land of Benjamin Palmers

and that the expence of removing the house and setting it up & compleating it, will amount to about highty pounds, including the seven pounds for one sere of land, bought of 13enjamin Palmer and John Cornel

ond that a subscription was made by friends belonging to the weekly meeting of Mamaroneck, amounting to Twenty Right pounds, toward the expense of said house, beside the land given

This meeting desires each monthly meeting to get subscriptions made, to raise money for that use, and pay the same to the aforesaid committee, and make report thereof to the next quarterly meeting"

4th of 2d , MO 1769

"This meeting appoints, John Clapp and Benedict Carpenter, to inspect into the accounts of the committee that were appointed to remove and rebuild the meeting house at Mamaroneck, and of the subscriptions paid towards it, and make report at the next quarterly meeting

This meeting desires the monthly meetings, to forward and compleat their subscriptions, and pay the money raised, to the committee appointed to rebuild the meeting house at mamaroneck, and make report to the next quarterly meeting."

6th of 5th mo 1769

"13 enedict Carpenter and John Clapp produced an account of Eighteen pounds ten shillings and five pence now in arrear toward defraging the expances of removing and rebuilding Mamaroneck meeting house, which with One pound five shillings interest allowed to Edward 13 urling, for money advanced on that occation, makes, Nineteen pounds, fifteen shillings, and five pence

and twanty eight shillings was paid in at the meeting, which reduces it to Eighteen pounds 1/5 now 10 we

and the monthly meetings are desired to make subscriptions and pay the money to the committee for rebuilding said house as soon as they conveniently can, and make report to next quarterly meeting "

3d of 11th mo 1770

"whereas this meeting did some time ago conclude to remove the meeting house at Mamaroneck to a more convanient place which this meeting has been heretofore informed was done, and a great part of the expense paid, this meeting therefore desires, the committee that was then appointed to do the service of removing said house to acquaint next quarterly meeting, how the meeter is with relation to the subscriptions ordered by this meeting, also what money is now due on said account if any ""

2ª of 2ª mo 1771

"An account from the monthly meeting "
( blank )

Note - The entry is incomplete

11th of 4 mo 1771

"Collection of £ 18.5 which was paid towards negrating the Ballance on Mamaroneck meeting house Expense "

## Once and Again

## Names entered in Richard Cornell June Account 1300k 17,37-1773

1737

Joseph Sutton Matthew Wooll Matthew 12ow John Baylos Richard Cornell Toroph Cornell William Barker mary Shamecon Isaac Khodes Joseph Cartain John Fisher camuel Brake Pater Ferris James Secon Charles Maurend 12 achel Williams Icrel Taylor margreatt Angevine Sam! Hustas Jacob Haviland moses Headen Tolen Macfarlen Gilkon Clapp

1739 Rachell Angevine Elesabeth Valmer Lewis Angevine John Headen John 1304d George Kenecott Anthony Hill Charles 13oyd Minah Chattarton Elicha Avery James Bavis Elecabath Smallshanks Henry Dichrow Miciah Cudney John Churchill

1758 Charles Larance

1759 John Townsand

Robert Names

Tohn Belsha Tohn Macfarlan Toseph Macfarlan

1767 Peter Cornell

1773

klijah Gedney's kx. 13enjamin Cornell to 4 Glns. 12um 0-19\_4 Cash from Sarah Gedney

William Sutton

nsdalle

Ben i am ul i de r





The picture que brown thingle house at 1020 Post Road claims in sitence years long past. Once the home of Benjamin Underhill, it portrays both his inheritance and his story.

The great grandson of Captain John Underhill identified unmistakenly with sobriquet "the Indian fighter" is in turn unmistakenly designated in family record 13 enjamin Underhill of Scarsdale.

The old farm house from Colonial days is reminiscent of early underhill homes on Long Island especially Captain John's in Flatlands demolished in 1929. It stands a Scarsdale treasure of Butch instrumes and architecture.

The ancestral inharitance that is Benjamin underhill's is captured by the name Kanilworth given by Captain John Underhill to his Long Island "hill country" estate \_ lands acquired from the Matinecock Indians. Kenilworth or Killingworth signifies the castled Old World background of John Underhill that link in a documented lineage of the family dating to the thirteen hundreds.

13 enjamin Underhill of Scarsdale traces to

Captain John Underhill and his second wife.



Courtery of The New York Public Library

Home of Captain John Underhill that stood in Flatlands, Long Island, New York

John underhill 5 Oct. 21 of 7 mo. 1672 1672 Elizabeth feake pelore H 'Nov. Married before Tanuary 1759 Elizabeth feake daughter of Lieut. Robert and Elizabeth (fowner\_Winthrop) feake Nathaniel Underhill 22 nd 12 mo. 10 Nov. 1710 Mary Ferris before 9 May Married 12 March 1685/6 Mary ferris daughter of John and Mary (Jackson) forris Nathaniel Underhill 11 Aug. 27 Nov. 1775 Mary Hunt 22 July 1692 Married 19 April 1711 mary Hunt daughter of John and Grace (fowler) Hunt John Underhill 2 Aug. c. 20 April Ann Elizabeth Bowne 16 Aug. 13 June 1722 1786 married Ann Elizabeth Bowne daughter of John and Elizabeth (Lawrence) 13 owne of Flushing

13ENTIAMIN UNDERHILL

Fonathan Griffin 13enjamen Griffin Fisher Vail Benjamin Underhill Gedney and Cornwalls Land

Thus among long established names inscribed by Charles Webb on the 1774 map as owners of land lying on the East side of the highway reading from Eastchester to White 12 lains appears the newcomer 13 onjamin underhill.

He the latest, the last yeoman to come into the manor.

from whom and when Benjamin underhill acquired his lands went unrecorded. Lost save for other 13 each. When conveyed by Benjamin Underhill and his Wife Elizabath to their son Toshua the Indenture states the 56 acre parcel, the North portion, was acquired from John Ferris. The owner formerly of the 42 acre parcel adjoining on the South is not identified therein. However, two mortgage needs on adjoining land declare that plot "late the property of 13 anjamin Griffen"

John Ferris named in the 1812 1seed is recorded in 1763 a freeholder of Scarsdale ~ a list that does not include Bonjamin Underhill.

In years void of recorded incidents itemized accounts kept by Stephen Cornell include 13 enjamin Underhill. Entries listing his homespun purchases date

1774 2nd 8 mo. 1775 22 nd 5 mo. 28th 8 mo. 27th 9.Mo.

1776 1st 3mo. 12th 3mo.

deide from Rum and Molacces his shopping 2 Gal Jugg 2 Stone Pots 4 lb. of Shot Paper of Pins Nottingham Mug

Buring the days of divided loyalty Benjamin underhill declared allegiance to the King.

13 enjamin Underhill and Elizabeth 13 onnot bear family names long distinguished in Colonial annals. The birth dates of their children span the years that mark the change from Manor Colony to Town of (caredala.

Benjamir	underhill
10 March	22 Sept.
•	1818
Elizabel	th 13 onnet
11 Tuly	24 19ec.
1747	1838
married 16	December 1768

Tohn	20 March	23 Aug.	Either Pell
	1770	1837	
Sarah	30 Fan.	11 Aug.	Abraham Lyon
	1772	1832	
Hannah	19 June	24 Nov.	Stephen Horton
	1774	1863	
Joshua	22 Feb.	1 Dec.	Margaret Angevine
	1776	1852	d. 12 (ept. 1816
			d. 7 Oct. 1818
			Mary Underhill d. 13 July 1825
			d. 12 may 1872
Mary	24 April	20 March 1866	13arnes Underhill
	1779	1866	
12 avid 13.	12 Tan. 1782		Margaret E. White
Euphema	3 Oct.	5 April 1864	Ummarried
	1784	1864	
Şıçannah	26 Nov.		Richard Griffin
,,	1786		33
Elizabeth	26 Jan.		
	1789		
Tane	26 .ian.	20 May	
- 1001 C	1789	1791	
	107	1 6 -1 1	

The Manor Relegated to History

Shorn of Manor status by the death of Gilbert Heathcote at age of twenty years the lands descended to daughters.

Although deprived of title the lands retained luster lent by famous names and long lay an undivided inheritance.

As such, to effect easier management, on 1544 and 4544 in 1738 Martha Heathcote Johnston and husband lewis Johnston of Perth Amboy, New Jersey by lease and release conveyed their undivided half part to Andrew Johnston. He, July 7, 1738, reconveyed the same to 10 hewis Johnston.

Thereafter records falter. The story is told briefly more than a century and a half later by Edward Floyd the Lancey, told in generalities. Uneventful those years of muted existence were not. He writes of leases and deeds given, of lands sold and states "a great deal of the Manor was sold to tenants or strangers".

30 July 1760 marks the dividing line between beeds and Leases given under the names of James be Lancey, Anne Heathcote be Lancey and Lewis Johnston and the beeds and Leases given by Anne Heathcote De Lancey and Lewis Johnston.

In the year 1773 Anne De Lancey and Lewis Johnston started proceedings to make partition of uncold lands and advertised the intent in two New York City newspapers.

Dr. Johnston died. Proceedings were started anew, reinstituted in the names of Anne De Lancey and the Heirs of Lewis Johnston ~ namely Heathcote Johnston, John Burnet, Ann Burnet, Bowes Reed and Margaret Reed.

The required advertisement appeared weekly January 20,1774 - March 17,1774 in the NEW-YORK WEEKLY printed by James Rivington and in the Journal: Appearing by John Holt from January 6,1774 - March 17,1774.

#### TO ALL PERSONS Interessed in the Lands bereaster mentioned:

WHEREAS Francis Love-lace, Esq: Governor General, under his Royal Highness James Duke of York, Albany. &c. of all his territories in America, by his letters patent, under his hand and feat; bearing date at fort James, in New-York, on Manhattans Island, the as h day of October, in the asth year of the reign of his late Majefly King Charles the Second, Ausoque Domini 3668, therein reciting, that there was a certain tract or par celos land, within the

Government of New-York, upon the math; contained in three Necks; of which the eastermost is bounded with a small river, called Mamaroneck rivet; being also the east bounds or limits of the said Government upon the main; and the well-ermost with the gravelly or stony Brook or river, which makes the east limits of the land, known by the name of Mr. Pelt's purchase, having to the fouth, the sound, and running to northward from the marked, which faid track or parcel of land had been lavinly purchased of the original laddan proprietors, by Joho Richhell, of Mamarpucck, Gent in whose possession then it was, and his title thereunto sufficiently proved both at several Cours of sessions, as also as the General Court of Assizes; for a confirmation, therefore, unto the faid John Richhell, in his possession, and enjoyment of the premises; he the faid Francis Lovelace, did, by virtue of the culinission and authority unto him given, by his Royal Hi, hress, give, ratify, consum, and grant unto the faid John Richhell, and to his heirs and assigns forever, all the before recited parcel or track of load.

AND WHEREAS Caleb Heathcote, Eig: afterwards became feised, if fee of the greatest part of the lands contained in the eastermost of the faid three necks, granted by Francis Lovelace, unto the aforefaid John Richbell, in manuer and form afore-

AND WHEREAS his late Majefty King William the Third, by his letters patent, under the great feal of the colony of New York, bearing date on the aril day of March. in the fourteenth year of his reign zono dumini 1701, did grant and confirm unto Calch Heathcote, Eig, and to his heirs and affigns forever, all his right and title of, in, and to tuch lands as he was intitled to in the faid east nech ; in which faid confirmation, the faid lands are described to be a tract of land in the county of Westchester; beginning at a marked tree, by Mamaroncele river, which is the eastermost fide of the northern bounds of Mamaroneck. Township, being about two miles from the country goad, and to run along the faid river to the head thereof, and thence on a northern line until eighteen miles from the faid marked tree, is completed westerly at the marked tree, or a preat rock, being the wettermost part of the faid northern bounds of the aforefaid township, being about two miles from the faid country road, and thence to rou mortherly eighteen miles, as the line on the cafter-most fide of the faid land runneth, including therein his eighth part of the two miles laid out for the town of Mamaroneck, with lot he then lived on; and the lot hought of Alice Hatfield, with the lands and meadows below Wellerly, to a path to him belonging, by virtue of his deeds and conveyances, part ot which lands within the bounds aforefaid, was purchased by John Richbell, from the native Indian proprietors f which faid John Richhell, had a grant and confirmation for the fame, from Colonel Fran-cis Lovelace, late Governor of the faid province; and the right of the faid John Richbell, therein, was legally vested in the faid Caleb Heathcote; and

other part had been purchased by the said Caleb Heathcore, of the native Indian proprietor.

AND WHEREAS Widiam Penoyer, and Thomas Pepoyer, of Mamaroneek, in the county of Westchefter aforesaid, did, on the Bih day of December, 2700, for a valuable confideration, grant, bargain, and fell, unto the aforefaid Galeb Heathcote, and to his heirs and affigus forever, all their right, title, and interest, of lands and meadow in the township of Mamaroneck; being the home lot-where the faid Penoyers then lived, two long lot-ments laid out to faid Penoyers, by the inhabitants of Mamaroneck, that is to fay, the lots number two and thece, with all the falt and fresh meason, or any lands or meadows anyways appertaining or be-longing to them, within the town of Mamaroneek aforetaid. AND WHEREAS Thomas Penoyer, of Stamford, in the county of Fairfield, and colony of Connecticut, in New England, did, on the 26th day of December, 1716, for a valuable confideration, grant, bargain, and fell, unto the aforefaid Caleb Heathcote, and to his heirs and iffigns forever, a certain right or track of land, lying within the bounds of Mamaroneck aforefail, to wit, the one twelfth part of all the land lying west of the river called Mamaroneck river; and east of a brook which runs down into a creek, that parts or runs between the east neck so called, and the neck which Mr Samuel Palmer then lately lived upon; and be-tween the country road; and a line extended two miles northerly or morth from Aid road; bounded with other tights of land, whether laid out or not laid out, or both together, by the faid river, called Mamaroneck river, on the cast; and by the brook abovefaid; on the wift, and by the faid line extended two miles north or northerly, on the north; and by the faid country road on the fouth, or how otherwife the faid lands may be bounded, or reputed to be bounded: And aifo, a certain right of meadow, fituate within the bounds of Mamaronette. lying below or fourtherly of the country soad; and one twaith part of one third part of all the meadows both falt and fresh, lying on, or adjacent to the neck, commonly called the east neck, whether laid out, or to lay out, and however the fame is bounded or reputed to be bounded. And where at I the subscriber, am a part owner of all the lands contained in the feveral tracks before mentioned, which remain unfold, and undisposed of by the aforciaid Caleb Heathcote, in his life time, or by his descendants, since his death; and am inclined to have partition made of the fame, pursuant to one certain act of the Licutenant Governor, the Council, and General Affembly, of the colony of New York, entitled " An act tor the more effectual collecting his Majefty's quit rents, in the colony of New-York, and for partition of lands in order thereto," paffed the 8th day of January, 176m. And of one other certain set of the Governor, the Council, and General Assembly, of the faid colony of New York, entitled "And act to continue an act, entitled an act, for the more effectual collecting his Majefly's act, for the more curetian concerning in majority a quit rents, in the colony of New York, and for par-tition of lands in order thereto," And also, to con-tinue other act, entitled "an act to explain part of an act, entitled "an act for the more effectual collecting his Majefly's quit rents, in the colony of New-York, and for partition of lands in order there-New-York, and for partition of lands in order thereto," passed the path day of December, 1768. I do therefore, hereby give notice, that Philip Pell, of the Manor of Pelham, Jacobus Bleecker, of New-Rochell, and William Sutton, of Mamaroneck, and all of the county of Westhesker Edges. (persons not interested in the faid lands) are appointed commissioners, for the partition of the said lands; and that they, the said commissioners, will most on Taesday the rain day of January next, at the house of January next, at the house of January at New-Rochell, in the county of Westhesser aforesaid, to proceed to the partition of the said lands; and all persons interested in the faid lands, are hereby required to attend on the day, and at the place atoresaid, for the purposes show meatithe place atorefaid, for the purpoles above mentioacd. Given under my hand, the rath day of October, in the year of our Lord 6773. 6—18 LEWIS JOHNSTON.

The advertisement gives an historical review beginning with the grant Penoyer. cateb Heathcote bought Francis Lovelace, describes the lands which under the Kichbell right and later purchases, from vected in Caleb Heathcote, include, land, from cortain Indian proprietory,

The New York, Journal or General, Advertiser 14 October 1773
The Rare 1300k Division The New York Public Library

To all Persons interested in the Lands hereafter mentioned.

WHEREAS Francis Lovelace, VV Efq. Governor General, under his Royal Highmes James Duke of York, Albany, &c. of all his territories in America, by his letters patent, under his hand and seal, bearing date at Fort James, in New-York, on Manhattan's Island, the 16th day of Octocher, in the twentieth year of the reign of his Majesty King Charles the second, annoq. domini, 1668, therein reciting, that there was a certain tract or parcel of land within the government of New-York, upon the main, contained in three mecks, of which the cafternoft is bounded with a fmall river, called Mamaroneck river, being also the east bounds or limits of the faid government upon the main, and the westermost with the granulus of the main, and the westermost with the granulus of the main, and the westermost with the granulus of the main, and the westermost with the granulus of the main, and the westermost with the granulus of the main and the westermost with the granulus of the main and the westermost with the granulus of the main and the westermost with the granulus of the main and the westermost with the granulus of the main and the westermost with the granulus of the main of the main of the main and the granulus of the main of the welly or flony brook or river, which makes the ear-limits of the land known by the name of Mr. Sell's nurchase, having to the fouth the found, and run-ing northward from the marked trees upon the find necks, twenty miles into the woods; which faid track or parcel of land had been lawfully purchased of the original Indian proprietors, 'y John Rich-bell, of Mamaroneck, gent. in whose possession then it was, and his title thereunto safficiently proved, both at feveral courts of leffions, as also at the general court of affizes; for a confirmation there-fore unto the faid John Richbell, in his possession and enjoyment of the premises; he the faid Francis Lovelace, did, by virtue of the commission and authority unto him given, by his Royal Higharfs, give, ratify, confirm, and grant, unto the faid John Richbell, and to his heirs, and edigns, for ever, all the before recited track or parcel of land

AND WHEREAS Caleb Heathcote, Elg: afterwards became feined in fee of the greatest part of the lands contained in the eastermost of the faid three necks granted by Francis Levelace, wato the aforefaid John Richbell, in manner and form afore-faid.

AND WHEREAS his late Majetly King William the third, by letters patent, under the great feal of the colony of New-York, bearing date on the twenty-field day of March, in the fourteenth year of his reign, anno, domini, 1701, Did grant and confirm

unto Caleb Heathcote, Efg; and to his heirs and affigus for ever, ALL his right and title of, in, and to fuch lands as he was entitled to, in the faid call neck ? in which faid confirmation the faid lands are deferibed to be a fract of land in the county, of Well Cheffer, Regioning at a marked tree by Mamaroneck river, which is the eaftermost side of the northern bounds of Mamaroneck townfhip, being about two miles from the country road, and to ren along the faid river to the head thereof; and theacook a north line, until eighteen miles from the faid marked tree are completed; westerly at the marked tree or a great rock, being the westermost part of the faid northern bounds of the aforefaid township, being about two miles from the feid country road; and thence to run northerly cit!toen miles, as the line on the eaftermoft fide of the Gid land zingerth, including therein his eighth port of the two miles laid out for the town of Maintroneck, with the lot he then lived on, and the lot, bought of Alice Hatfield, with the lands and meadow below, westerly to a path to him belonging, by where of his deeds and conveyances, part of which lands within the bounds aforesaid, was purchafed by John Richbell, from the native Indian proprietors; which faid John Richbell, had a grant confirmation for the same, from Colonel Francis Lovelace, late Governor of the faid Province, and the right of the Gid John Richbell, therein was legally vested in the faid Caleb Heathcote, and other part had been purchased by the faid Caleb Hearbente, of the native Indian proprietors.

AND WHEREAS William Penoyer, and Thomas Penoyer, of Mamaroneck, in the county of Well Chofter aforefaid, did, on the eighth day of D. cember, 1708, for a valuable confideration, grant, bargain and fell unto the aforefaid Caleb Heathiene, and to his heirs and affigns, for ever, all their right, title, and intereft, of lands and mea-dow in the township of Mauratoneck, being the home for where the faid Penoyers then lived, two long lotments laid out to faid. Penoyers, by the inhabitants of Mamaroueck, that is to fay, the lots number two and three, together with all the fatt and fresh theadows, or any lands or meadows any ways appettaining or belonging to them within the town of Mammoneck aforefaid. AND WHEREAS Thomas Penoyer of Stamford, in the county of Fairfield, and colony of Connecticut, in New England, did, ou the twenty-fixth day of De-cember, 1746, for a valuable confideration, grant, bargain and fell, unto the aforefaid Caleb Heath-cote; and to his heirs and affigns, for ever, a certain right or tract of land, lying within the bounds of Massaroneck aforefaid, to wit, the one twelfth part of all the lands lying west of the river called Mamaroneek river, and east of a brook which runs down into a creek that parts or tuos between the east neck so called, and the neck which Mr. Samuel Palmer then lately lived upon, and between the country read and a line extended two miles northerly, or north from faid road, bounded with other rights of land whether laid out or not laid out, or both together, by the faid river, called Mamaroneck river, on the east, and by the brook abovefaid on the west, and by the faid line extended two miles north or northerly, on the north; and by the faid country road on the fouth, or how otherways the faid lands may be bounded or reputed to be bounded. And also a certain right of meadow fituate within the bounds of Mannaroueck, lying below, or fouthely of the country read; and one twelfth part of one third part of all the meadows; both felt and fresh, leading to the country read; lying on, or adjacent to the acck commonly called the eaft neck, whether find out, or to lay, out, and however the fame is bounded or reputed to be bounded.

AND WHEREAS the faid Caleb Heathcore died feined, of a certain unch of and fu Harrifon's purchafe, in the faid county of Well Chafter, now in the possession of Coemadt Coon, which find track the policilion of Coemack Coon, which said track of land last mentioned, begins at an oak tree by Mamaronack river, and runs from thence, to a chefunt tree on the same river, and adjoining to the lands of Jacob Gidney; then running northerly to a walqut tree, also adjoining to the lands of the said Jacob Gidney, and from thence still mortherly, to a heap of stones, thence southerly to the road leading from Job Haddon's, to Mamaroneck; thence northerly along the road to a black oak tree, thence northerly along the hadds of Caleb Gidney. thence northerly along the Rads of Caleb Gidney, to the lands of Joseph Haviland, thence fouls wefterly along faid Haviland's land, to Mauraroneck river aforglaid; and from thence along the faid river, as the same runs, to the place of Beginning. containing 227 acres, one quarter of an acre, and thirty-three rods. AND WHEREAS we the subscribers, are past owners of all the lands contained in e2, which remain unfold, and undifposed of by the faid Caleb Heathcote, in his life time, or by his descendants since his death, and are inclined to have partition made of the fame, pursuant to one certain act of the Lieutenant Governor, the Council, and General Assembly, of the colony of New-York, entitled, " An act for the more effectual collecting his Majefly's quit-rents in the co'ony of New-York, and for partition of lands in or And to one other certain act of the Governor, the Council, and General Affembly, entitled, " An act to continue an act, entitled, an act for the more effectual collecting his Majesty's quit-rents in the colony of New-York, and for partition of lands in order thereto." And also to continue one other act, entitled, "An act to explain part of an act, entitled, an act for the more effectual collectact, entitled, an act for the more effectual collecting his Majelly's quit-rents in the colony of New-York, and for partition of landa in order thereto," passed the 3oth day of December, 1768. We do therefore hereby give notice, that Philip Pell, of the maner of Pelham, Jacobus Elecker, of New-Rochelle, and William Sutton, of Mamaroneck, and all of the county of West-Chester. Esquires, (persons not interested in the faid lands) are appointed. Commissioners for the nativities thereof pointed Commissioners for the partition thereof. pursuant to the acts aforesaid; and that they, the faid Commissioners will meet on Tuefday the fifth day of April next, at the house of James Belly, in New-Rochelle, in the county of West-Chester aforefaid, to proceed to the partition of the same lands. And all persons interested in the faid lands, are hereby required to attend on the day, and at the place aforefaid, for the purposes abovernessioned. Given under our hands, this 30th day of December, in the year of our Lord, 1773.


HEATHCOTE JOHNSTON. JOHN BURNETT, ANN BURNETT. 27, 28. BOWES REED. MARGARET REED

The Advertisement as repeated includes land in Harrison. The names of Heirs replace the name of Lewis Tohnston.

The New York, Tournal or General Advertiser 3 march 1774 The New York Public Library The Rare 1300k Division

Commissioners named to effect the partition Philip Pell, Jacobus Bleecker and William Sutton—all residents of Westchester County met at the home of Thomas Bosly in New Rochelle 5. April 1774. Philip Pell Jr. appointed Clerk was sworn by Thomas Jones of the Supreme Court.

meeting on June 6, 1774 at the house of William Sutton the Commissioners ordered notice that they would proceed with the survey and make partition. The Clerk reported he served surveyor. General Colden notice on the second day of May. Charles webb acknowledged to be one of the greatest surveyors of the time was then appointed under oath. Joseph Purdy and Gilbert Robinson were named Chain Bearers and Doty Doughty "flagg carrier".



Gunter's Chain 100 links = 66 feet
Photograph by Howard F. Welsh

### As Surveyed and Divided

The Survey was begun 7 June 1774 in presence of the Commissioners.

First is set the outline of the manor following the perimeter.

Specially chosen bound marks entered on the Map declare the touch of wilderness. Some ring familiar through Time and Story.

field 13ook Snatches

- p. 7 "13 eqining at a 13 unch of Hocks on the tast side of Mamaronack 12 iver, where the fresh Water falls into the salt
  - 23 --- to a White oak tree in the Indian Line marked £: C: on the fouthwesterly line of the Whiteplains
  - 24 to the East side of the new 12 oad to the Whiteplains
  - 25 to a Basswood stump
  - 26 to an old stump
  - 27 to an old Chestnut stump -- to an £1m tree mark'd, on the £ast side of the Road to the white plains
  - 28 --- to a white oak capplin mark'd on the East cide
    of 13runcks river about thirty links South
    of a Small 13rook runing into said River
    Thence Southerly along said River, South
- 35 --- to a heap of stones at the southwest corner of Lott number twelve in the North line of Edward 13urlings Land
- 11 ... to a stake set in the Ground in the North North West Line run by 13 ancher ... to a heap of stones in the North Line of
- 42 Township of mamaroneck ...

  to a 13tack oak tree at 18ichbelk 18ock

  ... to a Stone set in the Ground at dirty Swamp
- along the Sound as it runs includ the long
  13 each point so called to the mouth of mamaroneck
  Harbour and thence along the said Harbour
- 49 --- to the Country 120ad
- 50 ... to the North East Corner of the Ledge
- 51 to a 12ock near the North wing of the fish Wair, thence to run across the Creak to the place of 13 equing"

Every page of the field 1300k typifies the exacting, detailed work pattern Charles Webb followed throughout the survey.

Quoted, representative of skill, style and manner of the Time, is the complete description of Parcel No. 8. Chosen as example because of early Huquenot association the portion lying West of the road "The Eli Angevine farm" and by later association the parcel on the East side the "Angevine" of James Fenimore Cooper. Field 1300k

- p. 92 "Lott Number Eight also in the aforesaid North Division,
  Begins at the North East corner of said Lott and
  Southeast Corner of Land in possession of Ferris Cornwall,
  and from thence runs South ten degrees fifteen minutes East,
  five chains sifteen links, South six degrees
  - thirty minutes East, three chains, to the North east corner of Lott number seven, thence along said Lott, South fifty eight degrees thirty minutes West, three chains forty links; South fifty three degrees fifteen minutes West, five chains, South fifty nine degrees twenty minutes West, ten chains; South fifty eight degrees West, five chains South fifty five degrees West, two chains sixty links; South seventy degrees West, three chains seventy links South forty two degrees thirty minutes West, five chains fifty links, to the Boad leading to the White plains—Thence South fifty one degrees West, one chain
  - twelve links across said Road,

    South sixty one degrees East fifty links to a heap of stones touth forty four degrees West three chains twenty four links, south sixty degrees West, three chains sixty two links; south fifty five degrees West, eleven chains; south fifty five degrees West, eight chains sixteen links; North sixty one degrees West, fifty links to a heap of stones—thence North twenty one degrees forty five minutes West, nine chains; North twenty three degrees thirty minutes West, Eight chains sixty three links to a black oak tree;

    North sixteen degrees East, five chains;

- North fourteen degrees thirty minutes East, three chains, North twenty degrees thirty minutes East, two chains to a heap of stones at the North West corner thence. North seventy two degrees forty minutes West, one chain sixty eight links to the Southwest corner of ferris Cornwalls Land; North seventy eight degrees, forty five minutes East, three chains, North Eighty one degrees, thirty minutes East, ten chains eighty links to the Road leading to the Whiteplains, North thirteen degrees thirty minutes East, two chains ninety four links across said Road to the North West Corner of the Land on the East side, thence
- North seventy eight degrees thirty minutes East, wo chains eighty three links;
  North seventy nine degrees East, ten chains forty four links, North seventy five degrees East, three chains sixteen links; North sixty five degrees East, four chains twenty three links, North seventy one degrees fifteen minutes East, six chains ninety four links;
  North seventy two degrees thirty minutes East seven chains;
  North seventy five degrees thirty minutes East,
  two chains seventeen links;
  South Eighty five degrees thirty minutes East,
  one chain two links;
- fifteen minutes East, two chains ninety links to the place where this Lott first began containing Ninety nine Acres one rood and five rods exclusive of the Road to the whiteplains and the Boad to Griffens Land."

Here and there culled from monotony of chains and links are bits of information that Time has made historic, keys to the past.

#### field 1300k

- p. 67 Lott Number One
  in possession of Joseph Griffen
  --- to a heap of stones in the West Line
  of William Chriffens Land
  - 68 Lott Number Two
    begins at a heap of stones twelve links North
    of a Red oak tree in the North Line
    of the Township of Mamaroneck
  - 69 \_\_\_ Sixteen Acres one rood and twenty three rock
  - 70 Lott Number Three
    --- to a Walnut tree mark'd at the North East corner
    of said Griffens Land
  - of Land in the possession of James second
  - Lott Number Four
    begins at a heap of stones at the south east corner
    in the West Line of Land in the possession
    of William Saxton and from thence runs along
    the Cornwell's Land
  - 74 Lott Number Five
    ---to the North east corner of the Widow
  - 75 of 13 enjamin cornwall's Land, thence along the Northerty Line of said cornwall's Land
  - 76 ... to the Road runing to the White Plains
  - 77 ... corner of Lott number seven \_\_\_ to a heap of stones
  - 18 on the West side of the Road to the White plains
  - 79 --- to a heap of stones on the North Side
    of the New Road to the Whiteplains
    then along the North side of the said 120ad
    --- across said Road to a heap of stones
    at the South West corner of Francis Seconds

- p. 80 Lott Number Six
  ...near the dwelling House of Stephen Tompking
  at the Northwest corner of Lott Number Three
  - 87 Lott Number Seven
    --- to a heap of stones on the North side of the New Road leading to the White plains
  - 92 Lott Number Eight
    Southeast Corner of Land in possession of Ferris Cornwall
  - 97 Lott Number Nine
    Begins at the South west corner in the fast Line
    of the fox meadows and from thence runs North
    --- to a heap of Stones at the North east corner
    in the Indian Line
  - -- to a Basswood stump
    -- to an old Chestnut stump
    -- to an old Chestnut stump
  - 99 ... to an Elm tree on the East side of the 120ad leading to the Whiteplains
  - 100 --- to the East Line of the Nine hundred acres formerly sold
  - regins at 13 muncks River thirty links West
    of a large white Oak tree
    South ... to the Road to the Whiteplains;
    thence along said Road, North twenty nine degrees East,
    sixteen chains twenty five links to the Indian Line;
    then along said Line North forty three degrees
    forty five minutes West, twelve chains sixty five links
    to a heap of stones
  - 103 ... to Bruncks River to a White Oak Sapplin mark'd about thirty links South of a small Brook runing into said River, thence Southerly along said River as it runs to the place where this Lott first began containing Ninety two Acres three roods and Seventeen rods

p. 103 Lott Number Eleven

to the White plains

fifteen minutes West, nine chainsten links to a Maple stump, thence North sixteen degrees fifteen minutes East, five chains forty five links to the North west corner, thence South - Eighty four degrees fifteen minutes East, six chains Eighty nine links to a meer stone on the East side of the Road to the Whiteplains

... to a white oak tree at the head of Hutchinkons River, being the Northwest corner of New Rochell Claim

108 Lott Number Twelve

in the possession of John Barker on the West side of the Road --- across said Road to the Northwest corner of Land in the possession of the aforesaid Barker, thence along said Barker, Northerly Line

Lott Number Thirteen

115 -- to a chestnut tree standing on the West side of the Road, a little southerly from the House of John Barker

on the West side of Hutchinsons River

118 Lott Number Fourteen
Twenty one acres

Lott Number Fifteen

119 -- to a Stump standing by a 13 rook in Cornwall's Land

122 twenty one acres

Lott Number Sixteen

123 ... to the North North West Line run by Bancker

Lott Number Seventeen

of New Rochell Claim and at the North east corner of John Cornwall' Land

verignated in the survey as the North Division were unsold lands tying in Scarsdale and in Harrisons Purchase comprising 1905 acres 20 roods 179 rods.

The magnitude of the task required that more than 300 acres of the North Division be set apart for sale to defray expenses of the division and partition. Field 1300k

- - 59 Lott Number Eighteen
    --- set apart
    in possession of Coenradt Coon

also set apart Two small Pieces of Land lying at the head of the Township of Mamaroneck in the North Division now in the possession of William Barker

3 Roods and 2 rods

in the possession of Me farthing

of acre 32 rods

On August 16, 1774 Charles Webb turned over three copies of his Map and field 1300k.

17 August 1774 a Field 1300k and Map were filed in Westchester County.

Another copy was filed with the secretary of the Province. A third copy went to the owner and was filed 25 August 1774.

John Harris Cruger of his Majestys Councill was given Notice 4 October 1774 of the balloting set for 11 October 1774.

The announced balloting took place at eleven o'clock in the morning in the presence of John Harris Cruger and the Commissioners at the House of Robert Hull Inkeeper in the 13road Way in the City of New York.

A fourteen year old boy by name John Wallix wearing a blindfold drew Tickets - names from one box and from another box the number of the Lott that fell to that name.

Parcels in the North pivision were grouped, entered as 1-3-4-5-8-10-11-15 and 2-6-7-9-12-14-19. In the drawing the first group fell to Anne ve Lancey and the second group fell to the Heirs of Lewis Johnston.

The Journal of Proceedings signed by the Commissioners and by John Harris Cruger 11 October 1774 was filed in the Clerks Office 7 November 1774.

The documents whereby the land was divided, historic in their own right became doubly so by the turn of events that mark the end of the Colonial era.

Time and Chance reshape the future.

Sold - Parcel No. 13

Among lands singled out for sale by the Commissioners Parcel No. 1.3 revives memories long dormant.

That plot along with adjoining Parcel No. 12 belongs within the bounds of the Second Indian Deed.
The South limit established as the Scaredale-kastchester line at the time Caleb Heathcote "was lying out his purchase" is repeated in the deposition given by Henery Sowler dated 6 May 1731.

At 74 years of age Henry Fowler recalls
"that he went along with Coll. Heathcott
and showed him his bounds of the land
he had purchased of the Meathens
for himself and neighbours which was
from the Head of Hutchinsons 12 iver
a straight course to 13 runks is River
to a marked tree, which Coll. Heathcott
acknowledged to be his 13 ounds
of his Indian Purchase. ""

24 November 1774

Philip Pell Tacobus Bleecker William Sutton
to
Tohn Barker

Parcel No. 13 102 acres 2 roods 16 rods J. 615

The veed quotes bounds as distinguished in the field 13ook. Interspersed among chains and links are bits that enliven.

"(being now in his actual possession)"
"a white ash tree \_\_\_ at the south east corner"

" to a butternut sappling"

" to a heap of stones"

"northerly along said road"

"then southerly along said river"

M - 281

The peed further specifies

"TOGÉTHER with all and singular the woods underwoods trees timbers buildings feedings pastures meadows marshes swamps ways waters water courses rivers brooks rivulets runs and streams of water fishing fowling hawking and hunting

mines and minerals of all sorts whatsoever (except gold and silver mines) which now are or hereafter shall be standing growing lying being of to be found in or upon the said above described tract of land"

M - 281

# Trancis Secon

(ecor Road winding across abandoned fields evokes a timeless tribute. In imagination its roadside green is bordered with flax flowers blue and waving golden grain. Again, again in retrospect return one-time secor farms.

The segment of roadway within scarsdale bounds that swings off Palmer Avenue, crosses Mamaroneck Road and continues to the White Plains Line where it resumes its early name of Old Mamaroneck Road is linked to many a year of secon family history.

Sometime in the early days descendants of Ambroise Sicard the exile came into the Manor. Grandsons, Great Grandsons of the renowned French Huquenot who arrived in America in 1681 or thereabouts and Settled in New 18ochelle crossed the Line into Scarsdale.

Though vaque and uncertain references only hint of the advent of secons as tenants, as land owners they lest imprinted on scarsdale record the names Tames, Tames Tr., Francis, Caleb, Francis, Chauncey T., Chauncey T. Fr., Oliver, Isaac, John, Noah, Joshua.

13 olton writing of secons in his History of Westcheston says they occupied the farm known as the Hickories ~ charted as Parcel No. 5 on the 1774 Map.

Maner Secon, Aunior, declared "of the Manor of Scaredale" march 24, 1758 bought 45 acres in New Rockelle from Benjamin Palmer and his Wife Mary for £ 190.

A Deed given by 13 enjamin Cornell to Daniel Griffin in 1826 April 29 declares a 4 acre plot in Mamaroneck "part of a tract of land 13 enjamin Cornell purchased of James Secor who had a Deed from Abraham 13 anker formerly owned by William Griffin."

27 - 415

Francis Secon of Scansdale son of Tacques sicard and Marriane Ravaux grandson of Facques Sicard and Anne Ferrier is a great grandson of Ambroise Sicard 1631-1712, born in France at La Rochelle, died in New York at New Rochelle.

Tacques Sicard Marriano Ravaux Married 1724

Tames Sicar Temima Cole

Anne Secor

Francis Secor Sarah Horton

John Secord Martha Lanc Elizabeth

Olivan Secon Holener (Underhill)
Tompkins

Isaac secor Mary Godnoy

Toshua Secor Ann Purdy

£Lizabeth Secor 1°eter 13adeau

Marie Socor Sylvanus Godney

Zli secor Anna Godney

Francis Secon 18. Aug. 19. April 1732 1804 Sarah Horton 21 June 9 July

married 1822 1761

Sarah Secor

mary Ann secor

Hannah Secor

Elizabeth Secor

Tane secor

Caleb Secor Anna Tompkins

William Secor

James Secon Susanna Deborah Underhill

The New York Evening Post Aug. 10, 1812

Saturday morning, Scarsdale, N.Y. John Secon 79 yrs.

weekly Museum Aug. 15, 1812

Secon, John - died suddenly in the Jown of Scarsdale, westchester to in his 79th yr.

The name secon linked to Francis secon and his descendants unto five generations shape years of scarsdale history.

At the end of the Colonial era Francis secor bought his farm, Parcel No.6, from Executors of Dr. Lewis Johnston.

Record of the sale is noteworthy. Nearly all scandale veeds given in the name of 12r. Lewis Tohnston went unrecorded during wartine and reconstruction years.

The Indenture whereby Parcel No.6 comprising 125 acres 1 rood 22 rods was conveyed to francis Secon for £ 501 eleven shillings is signed by James Parker, John Smyth and Heathcote Johnston and witnessed by Benedict Corpenter and Jonathan G. Tompkins.

The bounds follow precisely the survey lines of Charles Webb, copied as set forth in the field 1300k.

The cale 1 May 1775 is confirmed on the testimony "sworm on the Holy Evangelist of Almighty God" to February 1776 by Tonathan G. Tompkins. Therewith John Thomas allowed the Deed be recorded. Yet the Deed was not officially entered on record until 13 October 1864 at 3:30 P.M. by Stephen G. Marshall, Register.

Contrariwise two mortgage weeds given by Francis Secor and his Wife Sarah in 1775 and 1793 and perforce recorded, read like historic pillars declaiming change.

Cter		3,1
	24 June 1775	13 may 1793
10	13 enjamin Griffen	to John Peter De Lancey Esquire
pd.	William Nacton	d formerly William Saxton
NE	James Secon	NE Moshua Secon
E	îli Angevine	to America possessed by
.5	Ferms Connell	s ferris Cornell John Angevine
w	Tochua Hatfield	w Joshua Hatfield
540	Tacob Coon	SW Jacob Coon
w	Foseph Purdy	W Jonathan Purdy
X .501	meg C - 130	2 400 Mig \$. 217

147

Schars de Notion En.

"stephen cornell, Day 1300k" opens with initial entry dated ninth of "5th Mo ye 1774". The handwritten volume in the Manuscript collection of "The New-York Historical Society" is a documentary treasure albeit a mundane day by day record that presents Scarsdale at the end of the Colonial era.

Reflected in this antique looking glass is William Griffen. He the first customer.

He purchased 4 Gallons of Molasses a) 2/6 for 10 shillings. Two days later he bought 1/2 Gallon of Rum a 4/6 for 2 shillings 3 pence.

The account of William Griffen lists forty-one shoppings with regular purchases of Molasses and Rum intermingled with a variety of miscellaneous items

						æ ş	10
2		13	of Chalk	a	3d		6
2	1/4	Hdr.	of Cambrick	w	5/	11	
-	(39.4)		skain of Thread				2
2			Wine Glasses	w	10	1	8
1			Gimblet				4
	1/4	16.	of Tea	a	4/6	1	2
2			Bushels of Salt	a	.3	6	
1		Dozu	Baken Dishes			.3	3
7		13	Nice			1	9
- 1			Bowl			1	9
2		02-	Nutmogs				9
1		02.	Indigo			1	
	1/2	1002.	Cream Plates			2	9
14		Lb.	Brown Sugar			9	
1			Cake of Chocolate			1	
1			Broom				9
	1/2	16.	Akpice	a	1/6		9
2		1b.	coffy	w	16	.3	

Purchases itemized, priced in the coin of the realm, combine to make an Inventory of stock carried. Arranged in  $A_-13_-C$  order the record includes

Alspice

13aken Diches - 13ees Wax - 13owl - 13rimstone - 13road Tape... 13room - 13rown Sugar - 13uckles - 13uckerans - 13uckwheat - 13uttons - 13utton Moles Calico - Cambrick - Chalk - chocolate - Coffy - Cream Plates Damascus - 12rilling Cloth

Felt Hat - Flax Garters - Gimblet - Gloves Handkerchief Indigo - Ink Powder

Knife - Knives and Forks
Linen - Loaf Sugar
Milk Pans - Molasses
Nails - Nottingham Muga - Nutmeq

Paper of Pins\_Peach Trees\_Pepper\_Pewter Pot\_Pipe\_
Powder\_Pudden Bason

Quire of Paper

Rice\_Bum

Salt\_Scyth\_Shoes\_Shott\_Skein of Thread\_
Smoothing Trons\_Snuff\_Spoons\_Stockings\_
Stock Lock\_Stone Jugar Dish\_Syder

Table Spoons\_Tea\_TeaCups\_Tea Pot\_Testament\_
Thread\_Tobacco\_Tooth Comb\_Tumbler Glasses

Whale 13 one - Wine - Wine Glasses - Wire

Rum leads all other sales 409 gallons Molasses rivals, a close second 376 1/2 gallons

The record covers a period of thirty months. Tabulation of sales shows a falling off of purchases, a decided retrenchment that reflects mounting anxiety of the times.

	1774	. 1775.	1776		1774	.177.5	1776
A				c		3900.70	
Angevine				Campbell			
£li	12	10	1	Tohn		1	
John	4	32	3	Carhart. Carhar	re.		
Tonathan		.5		, iames		3	
Lewis	6	17	24	Carpenter			
Lewis ir.				13 enedict		4	2
				paniel	10	18	.5
13				Tames		1	
13 arker				Thomas	1	10	3
William	8	24	5	cary			
William .ir.		2		Patrick	36	16	
				celly			
13illings				John		5	
paniel		1		Magdalene		,5	
				Martha		- 1	-
13 loomer				Clussha			
Tohn		1		Mary		- 1	
				Coles			
130nat.130natt				Ciohn	- 1	1	
Bonnet				Conecter			
îsaac		4	2	Mary		1	2
John		2		coon			
Peter				Tacob	4	9	
		,		Teremiah	19	10	12
13 owne				John	1		2/2-1
Willet	2			Patrick	1		
				Cornell			
13 uds				Abigail			2
wife			.5	ferris	11	10	
				Hannah			
Burling				John	18	39	10
Edward	3	.5	1	John Jr.		2	1
Tohn	1			Margaret			
				phebe		2	1
				Samuel			1
				samuel s.			1
				Sarah	70		
				Thomas	5	35	6
						4.5.	150

	774.	1775.	17.76		1664	.1 (65.	166
c				G			
crabb				Gedney			
Sionathan	3	2		Elijah Ex. of		1	
Crawford				Joshua		- 1	
Samuel	8	9	14	Sarah	7	2	
Crumpton							
ñohn	1	18	1	Gibb			
cudney				Tohn	3	9	2
Ezekiel	1						
				Grifen			
10				Steph		1	
peal				Griffen			
Anthony	11	1		13 enjamin	1	1	1
peroe				Tionathan	16	12	2
Levi		1		roceph		13	2
Downing		-		William		24	
Samuel	6	3		Cariffin			
Drake		-		Phebe			
Many							
William			3	H			
12unlap				Hadden			
Schoolmaster				aob			1
				Joseph	1		
F							
falconer. Falconier				Hagan			
falkoneer				Schoolmaster			
John	4	5		Haines		- 5	
flucides. fluides				Toseph Tr.			
John				Hains			
fowler				Alexander		- 1	
fiames	13	8	2	•			
, ieremiah	2	-	12	Hart			
Fusman	~			Joseph		1	
Ann				iosiah			
Tohn			1	Thomas			
Rusten				Hatfield			
Peter				Abraham		1	
F 676-7				Ann			3
				Toshua		40	

	1774.	1775.1	176		1774.	1775.1	776
*				L			
Haviland				hawrence			
Benjamin		2	1	charles	16	20	8
Tames	8			Lynch			
Tane		20		Gabriel		- 1	
Tohn	1	.3		Lyon			
roseph		1		Benjamin			1
Samuel		1	2	Gabriel			
				Mary			1
Height				Sylvanus	3	- 1	
Joshiah		10	3				
Toshua				M			
				Mc Farling			
Horton				Ann. Anne	- 1	5	1
Gilbert	.3	3	4	Tohn	3	9	3
Tames	6	1		John Wife	1		
Hosier				Peter	1		
Tohn	1			Merritt			
				John	2	1	1
Hunt				Robert		1	
Gilead	1			Morris			
1 <sup>2</sup> hebe				Robert		1	
Hurley				N			
Ann			4	Neary			
				Samuel			1
Hustes				Samuel Nelson Reuben 13.			
Tiames		2	2	Reuben 13.		1	
Peter	1			Robert			
A				P			
Tames				Palmer			
Robert	2			Nathan	2	6	
Tones				Parker			
Isaac	1			ñoseph	8		
				William	1		
K				Purdy			
Kniffen				Noseph	- 1	1	
Obadiah	1			Nathan			
				Samuel		1	
				•			

	1774	1.1775.	1776		1774	.1775	1776
12				sturdeson			
neddock				Kurdykan			
Tames	- 1			Marah		1	
170W				mary	2	2	
Charles	- 1						
Hannah		1		7			
Ruschen. Rushton				Todd. Tode			
Austen. Auston				Toteph	2	7	
John		.3		Tomking			
John Jir.	1			Stephen	6	12	
1ºerer	11	4		Tompking			
				Fonathan		1	
5				Tonathan q.	1	2	
Saxton				Stephen	14	36	23
John		1		Townsend			
William	8	12	1	13 erjamin			
schereman		6.55		Elizabeth		3	2
Schiereman				1ºhebe			2 2
Schureman							
Scureman				u			
Teremiah		10		Underhill			
William	26	21	8	13 enjamin	1	3	2
Lecor	-			,,			
Eli	5	4		v			
Elizabeth		1		V Vail Thomas			
francik		34		Thomas		.5	1
Sames		1	12			7	
Foshua		22		W			
Sha Shay		~~		Wetmore:Whetmo	ne.		
cate. Catharine		10		Whitmore			
Smith		, .		Timothy		3	2
Hannah			3	Williams		100	
John	9	9	4	Mary	1		
Sniffen		-	100	Wool			
13enjamin				Mathew		1	
William	- 1					- 7	
				Y			
(tevencon Susannah	2			Youngs			
, we arriver	2			Ciohn	30	11	-
				Comp	00		

```
The way 13 ook does not let bygones be bygones. Glimpse
                             1 Mo. 2152
William Barker
                                             1775
                          1002. Knives + Forks
                             1 Mo. 26th
Sarah Gedney
                                             1775
                                                      4.4
                       1 Gal. Of Rum
                  134
Lewis Angevine
                             1 Mo.
                                             1775
                        1/4 Glm of wine a) 6/
                                                       1 6
Elijah Gedneys Executors
                             2 Mo.
                                             1775
                          Gallons of Rum 4/6
                  to 10
                                                    2.5
                                    22 nd
Benjamin Underhill
                             5 Mo.
                                             1775
                          stone Pots
                                                       2
                          the of Shot
                       4
                  to
                                    22 nd
William Griffen
                             5 Mo.
                                             1775
                                                    8
                          Rum Hogshead
Moshua secon
                             ,5 Mo.
                                             1775
                        1/4 Gallon Molasses
                                                       1 .. 3
                  to
                        1/2 Quire of Paper
                  to
                             6 Mo. 23 rd
Conathan Griffen
                                             1775
                          Lb Brown Sugar
                                                      4
                          Gallon Molasses
                                                      2.6
                  10
                        1/2 120%. Cream Plates
                                                      3
                  to
                       1 Lb Chocholate
                  10
                  to
                                                      2
                        1/2 1202. Cream cups saucers
                  10
                       2 Large Pudding Basons
                  to
                       2 Small
                       2 13 lack Cups
                  to
                                                        6
                  10
                          pr Garters
                          sewing suk
                  to
                  to
                          yd. chest Linen
Ferris Cornell
                                    27th
                             6 Mo.
                                             1775
                          Scythe
                  10
                                                      7
Francis Secon
                             7 Ma.
                                             1775
                  to
                          16 coffy
                                                       1.6
                            7 Mo. 15th
Jonathan G. Tompking
                                             1775
                          Bushel Buckwheat
                                                       1.3
Levi Devoe
                             9 Mo.
                                             1775
                          13 ushels salt a 3/6
                  to
                                                      7
Thomas Cornell
                                   2924
                             9 Ma.
                                             1775
                  to
                          Felt Hatt
                                                      3.9
```

Of all who shopped at the Country Store none picks up the delayed significance that attaches to Samuel Crawford, Samuel Crawford the Patriot.

The entries of his account swing suddenly from items commonplace to conclude with weapons of defense.

## Samuel Crawford

5th Mo.	9th 1774		
to	1 lb. of Tea		6.0
	1 Gallon of Rum		4.6
Teh Mo.	4th 1774		
to	.5 1/ Gallons of Rum a	3/10	1.1.1
10	4th 1774 5% Gallons of Rum a 4 130wles		3.9
7th Mo.	1774		
10	a Cale Mass.		8.
10	2 pri 13 uckeli a	17	2.
8th Mo.	2nd 1774		
10	14 Glm of Rum a	н	6.
184	2nd 1774  11/4 Gln: of Rum  Benjamin Underhill		
8th Mo.	12th 1774		
10	1 Pr. of shoes		9.6
18,4	his Man + Son		
8th Mo.	22nd 1774		
to	10 lb. Nails a	5/9	8.4
10			2.
10	1 Persian Handkerchief		6.
12th Mo.	22 nd 1774		
	1 Gallon Molasses		2.6
10	1 fels Hatt		6.
	1 100		3.4

1 Mo. 16th 1775	
1 Mo. 16th 1775 to 1 lb. 13rimstone	.8
2 Mo. 27 1775	
2 Mo. 27th 1775 to 11/2 Gins of Molasses a) 2/6	3.4
4th Mo. 3rd 1775	
to 1 Pair of Gloves	3.
to 14 ward of calico	.5.
to 1, 1002" cups + sausers	1.6
to 1/2 1002" cups + sausers	1.
to 3 chut Handless a 1/2	3.6
to Whale 13 one	2.4
6th Mo. 20th 1775	
6 <sup>th</sup> Mo. 20 <sup>th</sup> 1775 to 1 Gln Rum	4.6
7th Mo. 7th 1775	
to 6 Us. Nails a 10	.5.
11th 1775	
to 1/2 Gallon, Rum a 4/4	6.6
14th 1775	
to .5 Gallons Rum a 4/4	1.
8 Ma. 215t 1775	
8 Mo. 215t 1775 10 1 Paper Pins	1.6
2 Mo. 16th 1775 to 1 Gallon Molasses	2.9

10th 1776 4 Mo. 1 Gallon Rum 7. 1<sup>5t</sup> 1776 6 Mo. 1 Earthen Dich 3 12 rates 1 Mug 1 130wle 10 1 02. Indigo Daughter 25th 1776 I Gun taken from me by him to Two others Samuel Crawford

The Day 1300k record kept so exactly by Stephen Cornell day after day stops abruptly with "11th of the 10th month 1776". The very writing of the date still registers the impact, shock, and realization that war Days were at hand.

" 4th " of July 1776

To peak of the Liberty Bell resounded the hoof beats that carried the Declaration of Independence from Philadelphia into Westchester County. When the Declaration was read at the opening session of the fourth Provincial Council meeting in white Plains (caredale was represented officially in the person of Jonathan Griffin Tompkins. As elected and duly sworn member he was seated with the certified Delegates for Westchester County.

The story of one on that 9th day of July in 1776 is the story of all. Unanimous and solemn was the vote that sanctioned the Resolves returned by the committee composed of John Jay, Yates, Hobart, Brasher and William Smith. The reply requested by John Hancock directed the Committee response

to approve and support the Declaration to publish the Document to the people to print 500 copies for distribution to authorize the New York delegates at Philadelphia to vote for "all such measures as they may deem conducive to the happiness and welfare of the United States of America"

"Mr. Tompkins" heard the immortal John Jay first use the words "the State of New York" on this memorable occasion.

for some undisclosed reason jonathan G. Tompkins is not named among the Delegates of Westchester present on july 10, 1776 when the style and title of "The Provincial Congress of the Colony of New York" was changed to "The Convention of the Representatives of the State of New York"

13ut "Mr. Tompkink" is listed in attendance the next day. Tonathan Griffin Tompkins of Scarsdale



Reading Declaration
of Independence
from Court House Steps
White Plains

That day as ordered by the President of the Council, General Nathaniel Woodhull, the Declaration was proclaimed "to the beat of drum" to the folk gathered at the Court House in White Plains.

The morning of Tuly 11, 1776 the Declaration and the Recolver were read to the populace by John Thomas from the court House steps.

Motion for ratification was seconded by Michael Varian and Samuel Crawford of Scarsdale.

Thereupon independence was acclaimed by the people assembled. Handbills printed by John Holt bearing the historic date were distributed.

The day climaxed with the afternoon session readying the dispatch for Philadelphia.

The reply informed John Hancock that his requested publication and distribution of the vecloration had been met that day. The message also declared the determination of New York to join with the other colonies.

The promise given ended with assurance couched in stirring words, words since so oft repeated "And for the support of this declaration with a firm reliance on the protection of Divine Providence, we mutually pledge to each other, our lives, our fortunes, and our sacred honour."

Journal of the Provincial council p.517 NYHS

These words spoke but for a numbered few in scarsdale. Courage, great courage was required, demanded of the patriots. Neighbors had publically declared determination "to continue stedlast in their allogicance."

"to continue stedfast in their allegiance to their gracious and merciful sovereign king, George the Third"

Loyalry was divided, strongly divided, unequally divided.

THURSDAY, Arait 26, 1775;

# NEW-YOR

Connecticut, Hudson's River,

# EEKLY

PRINTED at his OPEN and UNINFLUENCED PRESS, fronting HANOVER-SQUARE.

AZETTEER:

1 501 M. I.

ADVERTISER New-Jersey, and Quebec

nivington: New York Gazetteer or Weekly Advertiser

20 April 1775

Wheaten Loaf of the finest Flour, to weigh 1th.

Affine of BREAD, Flour at 161. per Cut.

Publified the 3d of April, 2775.

HIGH-WATER at NEW-York, this Week

Theriday, 25 min. after 1 Monday, 53 min. after 4
Friday, 11 min. after 2 Tuefday, 41 min. after 5
Sturday, 7 min. after 3
Wednet 37 min. after 6

Wheat, per Bufhel

PRICE CURRENT, in New-York.

Buffiel, 6s. 4d. Musicovado Sugar, 50 to 60s. | Fine 9.

15s. 6d. to 16s. od. Single refined do. 1s. 2d. | Indian 1s. 6d. | Molaffes, 2s. 2d. | Ellip of Rum, 3s. 4d. | Beef, per Barrel, 45s. od. | Do. at nd do., 2s. 6d. | Pork,

18. 2d. Indian Com, per Eufhel, 31. to 33. 6
23. 2d. Rills of Exchange, £. 168 to £. 170
4,52. 0d. Do. 2t Philadelphia, 155 to 15750 to 654. Do. 2t Bofton,

50 to 60s. Fine Salt, 3s. 6d. Coarfe do. 2s. od

161

JOURNAL; NEW-YORK

GENERAL

Containing the freshest ADVICES,

both FOREIGN and DOMESTIC.

C PRINTED AND PUBLISHED BY JOHN HOLT, NEAR THE COFFEE-HOUSE.

The New York Public Library The Kare 1300k Division

Among 312 subscribers in the county of westchester - Scardala Signars Francis secord John Gidney Levi 13evoe John M. Farthing William Griffin William saxon William Barker, Esq. 12eter M. Farthing Thomas Veal

William Barker, jun Benjamin Underhill iamer Angovine Elijah Tompkink

Not deterred by Loyalist opposition "friends of order and government" "opposed to Committees and all unlawful combinations" Deputies to the Provincial Congress met at White Plains 8 May 1775.

The First Provincial Congress convened at white Plains 22 May 1775 - 29 June 1775, Scarsdale was in attendance.

David Dan
Miles Oakley
Tolm G. Graham
Samuel Drake
Lewis Morris
Tionathan Platt
Michael Hays
Samuel crawford
Gilbert Thorn
Thomas Thomas
Tiames Newman

George Comb Micah Townsend Benoni Platt Frederic Van Cortlandt Tames Varian Samuel Havitand Benjamin Lyon Robert 13Loomer William Miller Toshua Ferris Gilbert 12rake

and Jonathan G. Tompking - Chairman

Herein is rooted the drama that links Scarsdale to historic events of 11 July 1776.

Withal scarsdale lying in the midst of Neutral Ground knew not quietude.

## Fighkill Resolves

August Victory for the British on Long Island.
September Victory for the Americans on Harlem Heights.

Days apace return October. General Howe landed Guards and Light Infantry from across the Sound onto Through Neck.

General Washington countered by starting units of his American Army from Kingsbridge on march to White Plains.

Representatives of the State of New York met at fishkill.

There on October 14, 1776, two days after Howe's landing, 13 Resolves were made.

Selected ~ ones that could and would effect searsdale ~ "Resolved, that a commissary be appointed immediately to repair to the County of Westchester to purchase all the Cattle sit for the use of the Army within that County and drive them down to the Army at Kings bridge as sast as they may be needed

Resolved, that if any Person shall refuse to part with his Cattle at a reasonable Price, that the commissary be directed to drive them down to the Army, and return to the Owner the Money for which they shall sell after deducting the contingent charges provided that so much shall be left as is absolutely necessary for the support of the families from whom the same shall be taken

Resolved, that all the Hides of the cattle so driven and killed be carefully preserved sent to some safe place on the north side of the Highlands, which being appraised by persons hereafter to be named for that purpose, they shall be paid by the State...

Resolved, that Mr. Stephen ward be Commissary and that he be allowed a reasonable Compensation for his Expence and trouble in the execution of the above Resolves

Resolved, that Gilbert Budd Horton, Alexander Hunt, James Varian and Joseph Youngs be appointed commissioners to cause to be removed all the Horses, sheep, cattle and Hogs from those parts of the County which lay upon the sound or Hudson's River, and which are anyways exposed to the enemy and to billet them out upon the farms that lay in the interior part of the County till the same can be otherwise disposed of and that a reasonable compensation be allowed them for their trouble

Resolved, that the farmers in the County of Westchester immediately threshout all their grain as the Straw will be absolutely necessary for the use of the Army and as those who do not comply with this Resolution will be in Danger of having their Straw taken for the use of the Army even the the same should not be threshed

Resolved, that the Commissary, or Commissioners hereby appointed, be empowered to appoint Agents under them, and to call upon any Officer commanding the Militia for such Detachments of the Men under his command as will be necessary to carry the same into execution

Revolved, that in case the Horses, Cattle, Sheep, Hogs or Hay in the county of Westchester, should be in danger of falling into the hands of the enemy his Excellency General Washington be and he is hereby empowered to remove, or if that should not be practicable to destroy the same "by of the Resolutions was cent to his Excellence."

Acopy of the Resolutions was sent to his Excellency General Washington and to the Commissary General requesting Assistance in carrying the plans into execution.

The 13 attle of White 12 tains

The landing of 13 ritish troops on Throggs Neck aroused dire perplexity.

Washington kept watch, waited to devise the true intent test he be ensuared, deceived by stratagem to conceal attack against Manhattan strongholds. When convinced that Howe's purpose was not a ruse but rather his plan to bring the war into Westchester County Washington started to move units of the American Army North along the West bank of the River Bronx.

Although Howe's actual landings were unopposed the advance was sharply challenged, delayed by skirmishes at outposts along the route.

While Colonel John Glover with his men from Marblehead and the commands of Colonel Read and Colonel Shephard fought from behind stone walls Washington's forces at White 12 lains were digging defense positions. The established battle line extended eastward to Horton's Pond. Fortified were the surrounding hills ~ Merritt, Hatfield, Purdy Chatterton and Miller.

On 22 October Washington arrived at White Plains.

Upon hearing that the right wing of Howe's Army was stationed at Mamaroneck he ordered surprise attack. Sent to march by night and accomplish the mission were Colonel Haslet with his Delaware Regiment and Major Green with part of the First and Third Virginia Regiments.

knowing naught of the approach the Queen's Rangers, a group of Loyalists under Colonel Rogers, encamped atop Heathcote Hill slept until alarmed by rifle shot. The "surprise" was foiled for the Guides were unaware picket lines had been moved and re-enforced.

sighting took place. Rogers aroused at his headquarters in the Schoolhouse nearby joined his men who were on the verge of retreat. Some say his confident shouts restored courage and enabled the men to repulse attack. Yet according to the battle count 25 dead were in one orchard alone. Considerable booty was secured. 36 were taken prisoners to White 12 lains among them John Angevine and James Angevine.

At four o'clock that very morning Heath and his regiment arrived at White Plains and ascended Chatterton Hill. From the hilltop they saw distant flashes of gunfire, witnessed unknowingly the skirmish on Heathcote Hill.

Loyalists reportedly watched the pagentry of armies moving to battle, but Patriots forced to seek safety fled before enemy advance.

The Royal Army moved from New Rochelle in two columns on October 24 and 25. When they reached scarsdale at the end of the two day march they halted.

"the Army encamped in a line which was parallel with the 13ronx river, and with the line of march on the opposite side of that little stream, on which General Lee, with his heavily laden columns was transporting the 13aggage and stores of the American Army to white 12ains—in many places the two were not more than a mile distant from each other, and in one place if not in others, the toiling Americans were directly within sight of their powerful enemy."

Volume 1 p. 435

Caleb Tompking years after in his Memoirs of the Revolution "The enemy commanded by Lord How advanced within about four miles of White 12 lains on Friday 25th October 1776 and encamped a little north of where John 13 arker then lived."

Mc Donald Papers p. 296 #1100

meanwhile Hessian soldiers who had landed on 12avenport Neck, about 8 000 in number camped on the 12almer farm.

An historical marker at weaver street and Cornell Avenue commemorates the command of General Wilhelm von Knyphausen "A Detachment of British Troops on Their Way to the Battle of White Plains Marched Along This Boad and Encamped Near This Spot October 27, 1776"

On the morn of 28 October when the Armies struck camp every road became a military highway. Detachments moved to the destined rendezvous, marched along Old Mamaroneck Road, up the 120st Road, and via Harts Corners.

As the force of Light Infantry comprising the right column and the chasseurs the left column advanced American pickets were "driven in".

upon loaving (caredale and reaching Harte Corners the 13ritish Army encountered New England troops. The contingent commanded by Major-General Spencer had been sent by Washington, ordered to delay advance of the enemy.

under the first musket fire the Hessians fell back, then rallied. The 13 ritish troops advanced, forced retreat.

frightened by Colonel 12all's cavalry in pursuit the defenders fled across the 13ronx 12iver to seek safety, safety among Greenburgh hills

mr. Dixon Ryan fox always referred to this skirmish as "the flight of the fleeing New Englander" because one of the terrified soldiers while running away lost his wig.

uncontested was the march along the remainder of the route taken by the forces of the king.

Upon arrival of the British Army at White Plains awaited attack against the main line of defense was stayed, stayed because of the threat posed against the British left flank by American forces entrenched upon Chatterton Hill.

Red Coate halted across the plains presented a dazzling spectacle.

"Its appearance was truly magnificent.

A bright autumnal sun shed its full lustre

on their polished arms; and the rich array of dress
and military equipage gave an imposing grandeur
to the scene, as they advanced, in all the pomp
and circumstances of War, to give us battle."

A Council was held in open field.

Hessian artillery began a ceaseless cannonade.

A Battalion of Herrians, designated the forlorn . hope, was picked to lead the attack.

four British Regiments under command of Brigadier general Leslie, the 5th 28th 25th 49th were wont to be follow up support.

Behind them came yet four Hessian Regiments and Chasseurs of Colonel Bonop - all under his command.

Arthur A. Merrill in his account of "The Battle of White Plains" states stationed to defend chatterton Hill and oppose attack

Col.	Col.	Col.	Col.	Gen.	Col.	cot.
13rooks	Graham	Smallwood	Marlet	McDougall	Ritzema	webb
	430	370	310	190	250	240
	1455.	p.d.	Del.	N.Y.	N.Y.	Conn,

A Map of the Backle by John Rosch plots the line up smallwood. Graham. Brooks. Haslet. McDougall. Ritzema. Webb

Against the defenders, the attacking force moved toward the 13 ronx.

The Hessian advance crossed at the river's deep, followed up Mill have and charged, led the charge. To their support on came others who crossed at "the ford" the water nearly "up to their cartridge boxes".

The 13ritish 28th and 35th started up the hill. As they climbed in line abreast smallwood's "maccaronies" and Ritzema's New York regiment went halfway down the hill and repulsed the attack.

A second assault followed - 13 ritish and Hessian while men climbed the East face of the hill 12 all's horsemen, 250 mounted 12 ragoons, stormed the hill from the South. The Cavalry charge completely overpowered ill-equipped militia and they fled in confusion.

Defeat of 13rooks left smallwood's flank exposed to full attack. Despite making strong resistance the Marylanders were forced to fall back.

Hastot and his men nicknamed "13 lue Hen's Chickens" fought determinedly. Then on finding themselves deserted and with the 5th and 49th advancing against them they, too, were forced to retire.

Captain Hull of Webb's regiment defended the route as the men retreated and moved off the hill. They lest in a great body as told in General Heath's words "neither running nor observing the best order". Across the 13 roux they sought the safety of American lines on Purdy Hill.

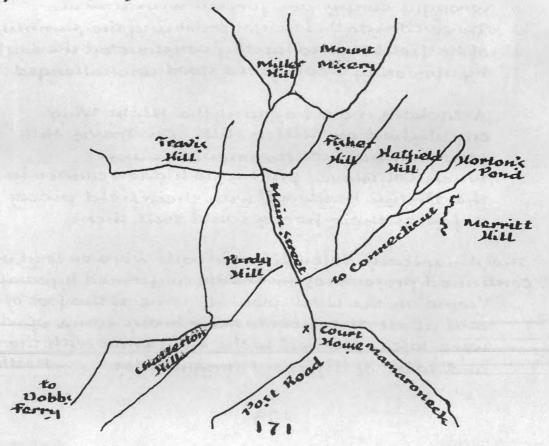
fifteen minutes the 13attle. Chatterton Hill ablaze fell to the enemy. Unopposed the victors climbed. Atopit they formed and dressed their lines. The day of battle done they made no pretext of pursuing the advantage won by victory wrested against the American right.

puring the Chatterton cannonade twenty Light 12ragoons rode off at full gallop brandishing their swords and leading a column under orders to test the strength of the American left.

General Heath commanding on Hatfield Hill watched, can them stop directly in front of his position, then leap a fence into a wheat field beyond at the foot of Merritt Hill. Therewith Lt. Fenno fired one shot with the only field piece possessed by col. Malcolm's regiment placed on Merritt Hill to guard against enfilade of Heath's left.

The shot aimed with unerring accuracy fell in the mickst of the group. One rider pitched from his horse. Taken by surprise, unaware the hill was defended, the band galloped off as swiftly as they had come. General Heath last saw them, only their caps visible, ride behind a little hill in the road.

The column led by the hight Horse came no further up the road, but wheeled to the left by platoons, and passed through a bar or gateway. They made return during the battle for chatterton Hill.



Tuecday

The day after Chatterton the 13 ritish Army camped. General Howe awaited re-enforcements.

October

Wodnorday Six new regiments arrived four from New York, 30 two from Mamaroneck. Attack was set for the 31st. October That night rain began.

Thursday Twenty hours of rain fell, stayed the battle.
31 Mud added to delay.
October

Washington ostensibly fortified his position. Actually beating retreat, he moved men and supplies into more impregnable hills at the North.

friday more rain.

At nine that morning the center line of defense November was charged. Only emptiness awaited taking abandoned redoubts left the night before.

Attack followed against the heft Wing.

Artillery fire poured upon the 13ritish by Heath wrought confusion, forced withdrawal.

Three cornstalk defenses crowning the summit of Hatfield Hill so hastily constructed the day before by uprooting a cornfield stood unchallenged.

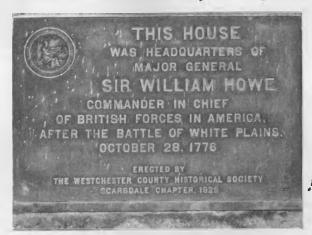
Attackers moved against the 18ight Wing established on Miller Hill. On Travis Hill four columns set threatening guns. When Col. Glover put his six hidden cannon in action the 13ritish made off with their field pieces as fast as their horses could pull them.

The Americans defending outposts were on constant alert. Continued presence of the enemy confirmed by campfires "some on the level ground, some at the foot of hills, and at all distances to their brows some of which were lofty, seemed to the eye to mix with the stars and to be of different magnitudes" - Heath

sentries quarding the night heard rumblings that resembled the sound of moving artillery. Ominous, lest they presage attack.

morning of November 4 quelled anxiety, assured respite. In the dark of night the British Army had left white Plains by the Dobbs ferry Boad to make return march to New York.

A roadside marker set at the corner of Mamaroneck and Garden Roads links the past and the present.



This House

was headquarters of

Major General

Sir William Howe

Commander in Chief

of 13 ritish forces in America

After the Battle of White Plains

October 28, 1776

Caleb Tompking years after told the story

"On Monday 28th they advanced to White Plains
and the battle took place. Gen. How during this time
had his headquarters at the house now owned
by Mrs. Osbry. They remained here 8 days
then decamped and marched down and
captured fort Washington below Kings Bridge."
Mc Donald Papers p. 296 #1100

Tis said that Sir William Howe lingered, enjoying the life of a Country Gentleman.

## Whether or no

Here he waited - waited for re-enforcements. Here he waited - waited while rain delayed. Here he made the decision to return to New York.

While Howe waited washington turned the 13 ritish victory of Chatterton's Hill. Upon retreat into the Hills of North Castle he planned and launched his New Tersey campaign.

The house at the hilltop, home of captain Jonathan Griffen, as Howe's headquarters added its share to final victory ~ Scarsdale's Shrine of Independence.



Samuel Crawford the Patriot

Towering evergreens stand as if in benediction about the Crawford - Morris House. 100leful their murmurs that seemingly turn to whispers which evoke memories of the past.

Over the Samuel Crawford homestead fell a pall of deep purple in early wartime years.

Never forgotten the tragedy whence the name of Samuel Crawford places first on the Scaredale Roll of Honor.

many a year afterward opposite the site of ward's House in Eastchester a marker was set in tribute. The plaque inscribed as an historic reminder is attached to an imposing boulder standing beside the 190st 120ad at Winterhill 120ad crossing.

The recount calls for bowed head and that accompanying moment of silence.

THIS TABLET MARKS THE SPOT WHERE CAPTAIN SAMUEL CRAWFORD

WAS KILLED

IN A SKIRMISH WITH THE BRITISH TROOPS

NOVEMBER 18, 1777

HE WAS A SOLDIER AND A STATESMAN

BEPUTY FROM WESTCHESTER COUNTY TO THE

PROVINCIAL CONGRESS

COMMITTEEMAN FROM SCARSBALE

SECONDED THE RESOLUTION TO MAKE NEW YORK

A STATE

ERECTED BY BRONX CHAPTER
DAUGHTERS OF THE AMERICAN REVOLUTION
NOVEMBER 22, 1913

The house to which samuel Crawford never returned is glimpsed between porch pillars at ground level nestled against the hillside.

The house to which John Crawford refers years after. Making deposition for Pension he declares he lived with his father Capt. Samuel Crawford in the town of Scarsdale but that in consequence of the 13 ritish incursions was compelled to move from his own possessions and lived after the death of his father in the town of 13 edford.

One hundred fifty years later 12r. Thomas T. Harris of Scarsdale portrayed the incident in reality of its setting.

"On November 18, 1777, Colonel 12 rake ordered Captain Crawford to proceed with his company to Ward's Tavern in East-chester, there to bring away a family of a mother and little children who were continually harassed by the 12e hancey marauders, sending with Crawford two army wagons to transport the household goods to Crawford's residence in Scarsdale. Crawford, obedient to orders, proceeded there on the night of the 18th, and, as has been graphically described by an eye-witness long after, he was killed in the skirmish that followed. He states that the body and that of other soldiers killed at that time was buried in the field next to this famous tavern."

"The Quarterly Bulletin of the Westchester County Historical Society"

p.93 Vol. 5 No. 4

Caleb Tompkins relates that Samuel Crawford was thrown into a wagon to be taken to Kings bridge and died on the way.

The story as told by the enemy appeared under the date 24 March 1777 in "The New York Gazette and the Weekly Mercury" the newspaper published by Hugh Gaines in the City of New York.

The excerpt tells

"On the night of Sunday the 16 th Instant, a wetachment of the Queen's Rangers, 2nd New-York Companies, with Twenty of the Hessian Troops, and a Subaltern, under the Command of Captain John 13 randen, and Archibald Campbell, were or dered out to attack a Party of the Rebels at De Lancey's Milk, but they having intelligence of the Movement of our Detachment, fled to the House of Stephen Ward, about nine Miles North from 1king's \_ 13 ridge, where the Party attacked them about nine o'Clock, at Night, killed between forty and fifty, and took Twenty-seven Prisoners, amongst whom were a major, a Captain, (wounded) and a forage Master. They brought off at the same Time, twenty-four Head of Cattle, and four Horses, Part of which they had robbed the friends of Government of that 12ay. Our hoss would have been very inconsiderable, had it not been for the Death of Captain Campbell, who, after the Villains had begged for Quarter, went into the House, and was immediately shot through the Heart. We had five Privates killed on the spot, and six wounded, one of whom is since dead.

At the same Time the Piquet, under the command of kieut. Dunlap, and Ensign Juel, marched
from fort Independence to the 13ridge at 13runx 18iver, where they attacked another 1'arty of the 12ebels,
and drove them off, proceeded to East-Chester; where
they took 8 1'risoners, amongst whom was Commissary Crawford, who died of his Wounds on the
Road to the City, 6 Teams, and 12 1'air of Oxen.
Not one of our 1'arty was hurt."

Whichover way the story the long count begins.

certain of the opening words of his Will had become outdated and historic. He had helped make them so. The date stirk surmise, queries whether the making was prompted

by warnings of the forthcoming struggle.

"In the name of God Amen I Samuel Crawford of the Manner of Scarsdale County of Westchester and Province of New York, Cooper, being in health and of sound mind and memory blessed be God do this thirteenth day of February in the year of our Lord one thousand seven hundred and seventy six make and publish this my last Will and Testament..."

The initial item contains the clue to an otherwise lost bit of scarsdale history that relates to Parcel No. 9.

"I order my Executors to sell that piece of land opposite Benedict Carpenter at private or publick Sale..."



Though the sale is unrecorded Parcel No. 9 next appears in record in ownership of Tompkins, Enoch Tompkins.

further orders and bequests combine to picture the Crawford farm and household.

" also to sell all my movable fistate except

two horses - four cows - six hogs - ten sheep 
necessary farming utensils - meat, grain + hay needed 
three feather beds - one cubboard 
linen and woolen furniture - six chairs - two tables

samuel Crawford gives & 25 to his Wife same and the use of the farm and buildings and movable Estate "so long as my Wife shall live or remain my Widow or untill my youngest son samuel shall arive at the age of fourteen either of which shall first happen"

With the sale of all Real and Personal Estate his Widow, if living, is to have one of the best beds and furniture and & 300 kept at interest

"as long as she shall remain my Widow and no longer".

He gives £ .50 apiece to his three sons - Elijah, John and Samuel and includes a child then unborn if a son. Joseph is that son.

All his Children "Elijah, John, Samuel, Easter, Mary, Rachel, 12heby and the one yet unborn" share equally the remainder of the Estate.

Should his Wife die before Samuel is fourteen years old each son is to be paid & 75 apiece and all the children share the remainder equally.

Thereafter he adds
"I make constitute and ordain my good friends,
Miles Oakley and Tonathan Griffin Tompkins,
Tane Crawford to be my Executors."

The signing was witnessed by Samuel Lyons, 13 enj " Lyon and Sarah Oakley - his mother in Law.

ine Will was declared belatedly by 13enjamin Lyon before 12ichard Hatfield 12 Tune 1783.

Final accounting and Administration granted unto Tionathan Ciriffen Tompkins 14 August 1783 was sealed and witnessed by Thomas Tredwell, Judge of the Probate Court at Rumbout in the County of Dutchess.

Will Arc 36 - 120

Among names inscribed on the 1774 Map as owners of land lying on the East side of the road from New York to the white plains appears Tohn Fisher. He continued to enlarge his holding, acquired farm lands bordering both sides of the highway. None, none of his Scarsdale purchases are entered in Land Records at White Plains. Location alone links the lands to history past.

That John Fisher secured the hundred acres on the West side of the road specified for sale by Elijah Gedney in his Will is confirmed by record. A photostat of the original copy of the Mortgage Deed in possession of John Guttag of New Rochelle was presented to The New-York Listorical Society by Richard Webber in 1934.

"Know all Men 134 these Presents, that I John Fisher of the Manor of 12 hilips burgh in the County of Westchester and province of New York Yeoman am held and firmly bound unto Carah Williams wife of Isaac Williams of the 13 orough of Westchester, late widow of Elijah Gedney of Scarsdale, deceased, and to samuel crawford of the aforesd scaredale, Executors to the Estate of the said Elijah Gedney. In the sum of One Hundred and Eighty pounds Current Money of New York to be paid to the said Sarah Williams and Samuel Crawford or to their certain Attorney Excs Admir or assigns to which paymt well and truly be made. by these Presents realed with my real dated the first - day of may in the year of our Lord One thousand seven Hundred and Seventy Six."

The Condition of the obligation required a payment of the sum of "Ninety 1'ounds" within a year.

The certificate of satisfaction reads:
"1recd this 22 way of August 1781 of M" Frohn Fisher
by the hand of M" Samuel Fisher the sum of
one Hundred and Nine pounds Four shillings and nine pence
in part on the within Bond by me"

Tonathan G. Tompkins Executor to the Estate of Sam! Crawford Deceased

for Keeps - Records under Guard

minutes from the JourNAL of the senate of the state of NEW. YORK confirm concern and effort to protect the heritage belonging to early days.

March 16, 1778

The memorial of Richard Hatfield, Esq. Clerk of the County of Westchester was read, setting forth,

"That from the exposed Situation of the said County, he apprehends, the Records are in some Danger of being destroyed by the Enemy:

That he has not, as he conceives, any Power or Right, by Virtue of his Office, to remove the Records out of the County in this State, or other Place, in his Opinion, be less dangerous to their Safety,"

and humbly submitting it to the Consideration of the Legislature,

"Whether it would not be adviseable, to authorize him to remove the 18ecords out of the County or that they would be pleased to advise some other Means, which they in their great Wisdom shall think will give safety and security to the 18ecords."

Ordered, That the said Memorial be referred to Mr. 12. Morris, and Mr. Yates, that they report their Opinion thereon, as also, on the most proper means for securing all the public Records throughout the State.

The Committee, to whom was referred the Momorial of Richard Hatfield, Esq; delivered in their Report, and, thereupon, Resolved,

"if the Honorable the House of Assembly concur herein,

of the several Counties in the same, be respectively authorized to put, or cause to be put, the Records and Papers belonging to their respective Offices into strong and tight Enclosures, sufficient to exclude Rain, and to keep, or cause them to be kept, and from Time to Time to be removed in the same respectively, to such Place and Places as they shall severally think most conducive to the Security of such Records and Papers respectively,

and that any magistrate in any County or District in this State, shall from Time to Time, on Application of the said Secretary, or either of the said County Clerks, or their respective Deputies, grant a Warrant or Warrants, to any Constable or Constables, to impress Teams, Osen, Horses, Carts, Carriages, and Drivers, for the Transportation of any such Records, as aforesaid;

and that the colonel, or commanding Officer of any Regiment of Militia in this State, shall, when from Time to Time required thereto by the said secretary and Clerks respectively, or their respective Deputies, furnish such Guards for the said Records and Papers respectively, as the said secretary and Clerks respectively, or their Deputies respectively, shall require;

and that the Senate will concur with the Honorable the House of Assembly in passing a Law, should the same be necessary to justify the carrying of the 12 esolution into Execution.

Ordered, That Mr. Ten 13 rocch carry a Copy of the said 12 esolution to the Honorable the House of Assembly."

March 23, 1718


A Message from the Honorable the House of Assembly by Mr. Crane and Mr. Snyder, was received, acquainting the Senate that the Assembly do concur with the Senate in the Resolution of the 23 d Instant, Authorizing the Secretary of State, and the Clerks of the several Counties to dispose of the Records and Papers in the Manner by the said Resolution directed.

March 25, 1778

#### Telltale Record

Now york 20 Hlay 1797 From the accounts in my Office it appears that there we large arrows of duit hout due from the Owners of the Manor of Scaridale. and as you hold last of the Land I have inclosed the account to you and request you will sent the voil of the owners and is that Moasures may be taken to pay the Money to the Treasurer of the State as som as populle your Griend Jamuel Jones Tri oc Trans 13540

# Homage Due "Mr. Tompking"



Tonathan Griffin Tompking 1736 1823 8 June May 22

member of New York Provincial Convention

Member of State Committee of Safety

Member, subsequently Chairman

Westchester County Committee

Member, convention of the Representatives

of the State of New York at Kingston

for drafting first State Constitution

at the framing of the first Constitution

of the State

20 April 1777

Member, Commission

for Detecting and Defeating Conspiracies

Assistant - State Agent at Large

Commissioner, Commissary and Forage

Auditor, Accounts of the Committee of Safety

Chairman, Committee

for the construction of the 12-ison at Amenia, 13utchess County for Detention of 12-isoners of War

commissioner

with Richard Hatfield and 12hilip 12ell, Junior to settle accounts of a 130ard of Commissioners, appointed 22 February 1777 to seize and sell the property of persons in Westchester who had gone over to the enemy

Adjutant, second Regiment, Westchester County Militia
commissioned 19 October 17 7.5
recommissioned 20 May 17 78
assigned Third Regiment, putchess County Militia

Studge, County of Westchester 1777-1793

First Judge, County of Westchestor 1793.1797

Member of Assembly
of the New York State Legislature 1780-1792

Fonathan Griffin Tompkins

8 June 22 May

1736 1823

28 April Sanah Hyatt

1743 1810

Married 27 October 1758

12 Nebe Reynolds

1778 married 30 April 1814

Cateb		vec.	1	.Tan. 1846	Beborah Yarian
					£ lizabeth 1? Davis
Joshua	4	April 1762		1762	
Élijah		3 una 1763		19ec.	Sarah 13arkar
Gabriel		71110 1763		1781	
Vorothy	21	Tune 1766		sept.	Tonathan Ward
ñohn .	8	Nov. 1767		1790 Jan. 1772	
Phabe		, Tuly 1769		Mar.	James Ward
rnoch	21	Aug.		1789 April 1843	mary 13arker
Daniel		, Tune 1774		ñune 1815	Hannah minthorns
George Washington	19	mar: 1777	8	Nov. 1860	Charity Purdy
Anna		vec.	21	Fab.	caleb Secor
Sarah	1.1	Aug. 1782	15	Dac.	13enjamin Oakley


The name fisher, John Fisher, early appears as owner of land within the Manor of Scarsdale. His name repeats on the 1774 Map inscribed on both sides of the highway. Thereafter he added to his holdings yet none of his purchases are entered in Land Records at White Plains. Location alone provides the link to past history.

That he acquired the hundred acres on the west side of Post Road specified for sale by Elijah Gedney in his will is confirmed. Photostats of original records in possession of Julius Guttag of New Rochelle were presented in 1934 to The New-York Historical Society by courtesy of Richard Webber.

"Know all Men 134 these Presents, that I John Fisher of the Manor of 12hilips burgh in the County of Westchester and province of New York Yeoman am held and firmly bound unto Sarah Williams wife of Icaac Williams of the Borough of Westchester, late widow of Elijah Gedney of Scaredale, deceased, and to Samuel Crawford of the aforesd Scarsdale, Executors to the Estate of the said Elijah Gedney. In the Sum of One Hundred and Eighty pounds Current Money of New York to be paid to the said Sarah Williams and Samuel Crawford or to their certain Attorney Exc. Adm. or assigns to which payout well and truly be made I do hereby bind myself, Heir, Exc + Adm! firmly by these Presents seated with my seal dated the first - day of May in the year of our Lord One thousand seven Hundred and seventy six."

The Condition of the Obligation required payment of "Ninety Pounds" within a year. The certificate of satisfaction reads "Recd this 22 Day of August 1781 of M. John Fisher by the hand of M. Samuel Fisher the Sum of one Hundred and Nine pounds four shillings and

nine pence in part on the within 13 and by me
Tonathan G. Tompking Executor
to the Estate of Samuel Crawford Deceased



cateb Tompking recounts in his Recollections tales told him by his father which fashion in brief a biography.

"... in the early settlement of westchester County three brothers emigrated to this County from England and purchased the whole or greater part of what is now the town of Eastchester.

from that time I know nothing of their descendants down to the father of Tonathan G. Tompkin who owned a very valuable farm at westchester bordering the Sound. 13 eing somewhat involved he exchanged farms with a brother of his who owned a farm in Scarsdale where Trames Varian and family resided previous to the Revolution and since to the present time.

He then removed to a home at the junction of the road (leading to Mamaroneck) with the post road to white Plains, where Fonathan G. Tompkins was born, and was named Foshua after his father, and where his father died.

When he was about four years old, Capt. Tonathan Griffen who lived nearby took a fancy to him and he was bound to him by indenture until he was 21 years old, to learn the farming business which indenture I have seen and read.

After he was 21 Capt. Ciriffen having no children of his own adopted him as his son and had him paptized by the name of Fronthan Griffen. From that time and for several years previous he had the sole management of the farm and all of Capt. Griffens business.

Shortly after his apprenticeship expired he married the daughter of Caleb Hyatt, a respectable farmer and a justice of the peace in the town of white Mains. They resided with Capt. Ciriffen until about three years before the Revolutionary war and until he had eight children born of which I was the oldest.

capt. Griffen conveyed to him one hundred acres of land without either buildings or orchard. He rented a house of Thomas vail for one year on the farm adjoining his own, where Daniel v Tompkins was born June 21st 1774 and which after Vails death he purchased, whereon I have resided for the last fifty years.

The house and barn on this one hundred acres (conveyed by Capt. Griffen) was built during the year my father resided in Vails house."

[Me 120 nald Papers Vol. 7 p. 269 # 1081



Homestead of Jonathan Griffin Tompkins

The Administration of the Estate of Thomas Vail, yeoman, Searsdale, N. Y. was granted to his Widow Sarah, Searsdale, N. Y. 22 February 1785.

N.Y.C. Liber 13 - 3.54

Resald of Heathcote Granted Lands

Francis Neilson to William Barker

9 Oct. 1733 £ 250 .50 acres 10 acres

presence Richard Cornell Gerardus Brake

> rohn Roads to William Barker

12 Fan. 1756 L 110 40 acres

presence Gilb<sup>t</sup> Bloomer Hannah Bloom<del>e</del>r

Tanuary ye 31<sup>st</sup> 17.56
"I Tohn Roads
Delivered possession
--- by turf and twig"
presence
Gilb 13 loomer
Daniel Barker

"All ye two parcels of land lying & being in ye mannour of Scarredale aforesd., but joining together one of which parcels I bought of Coll. Caleb Heathcote.... containing within ye above bounds fifty acres.

The other parcel which I bought of Tonathan Milk of Scarsedale aforesd., & is bounded as follows:

BEGINNING at a stake which is a bound of ye first mentioned parcel of land, then northwesterly ten rods, thence southwest one hundred & sixty rods to a stake & on ye north by said Milk tand, thence southeast ten rods to a wallout bush, thence from ye bush to the stake first mentioned containing ten acres.

G - 273 "Beginning at the Southeast corner at the Road by the land that william griffen lately bought of Elijah nelson and so to run westerly along said land till it comes to the land of Richard Cornell and to run by Said cornells land as the fence now standeth till it comes to the and I lately sold to william Griffen and so to run by said Griffens land till it comes to the road and so by said Road till it comes to the first mentioned corner to said william Griffens land being bounded Southerly by william Griffens land and westerly by Richard cornells land and northerly by land I lately sold william Griffen and easterly by the Road containing by Estimation forty acres be the same more or less together with the house 13 arm orchard meadow Jences pastures ways ---

Early Town Records of mamaroneck

192

The lineage of William Barker traces to Thomas who emigrated from Massachusetts to Long Island in 1684. He dwelt at Cow Neck from whence he removed to Through Neck in 1695.

William, son of Thomas and Catherine, born in 1709 identifies as

William 13arker of Mamaroneck blacksmith

William 13arker of Scarsdale blacksmith

William 13arker Senior of Scarsdale Farmer

When he wrote his Will 21 December 1780 he declared himself

when he wrote his Will 21 vecember 1780 he declared himself "being very sick and weak in body but of perfect mind and memory"

william Barker gives and bequeaths unto Tamer his dearly beloved wife "one bed and furniture, her riding ladle and her wareing apparel to her heir and assigns forever" Next he gives to Tamer

"all the eastermost part of my land from the rode that leads to the White Plains with my house and Barn with the use of my Negro wench (ib and the use of one Cow that is to say as long as she remains my Widdow?

He wills and desires the sale of all moveables by his frecutors. After debts are paid he gives

Son Samuel L 150 also the use of the farm excepting what is bequeathed to Tamer

son william £ 100

He further wills and desires that after Tamer's death or marriage "that all my estate both real and personal be sold"

Children & Son Thomas

Of % Son John

William Barker & Son William William Barker

and % Son Samuel married

Jane Fowler & equally divided Jamer Fowler

(1716-1763) 2 Sarah 10 September 1763

Wife of Tine Tomking

1 Peter Burnet, Six oldest daughters
Tane, Susanna, Mary, Frances, Sarah, Tamer

Sons Thomas and John Executors Wife Tamer Executrix

William 13arker died 1781-19 May Tamer died 1784
Will presented 28 April recorded 30 April NYC
1784 1784 36-531

"Cornwells " Griffin and W" Barkery Lands" twice inscribed on the 1774 Manor Map as sole owners of Scardale Lands locating North of mamaroneck township line.

Further, the Map designates a 20 acre Lot "Land of W" Barkers" and charts two adjoining parcels later acquired by him.

After four decades lands identified by the name of William Barker for half a century claim the name of 13 enjamin Cornell. The in between year, reveal only scattered hints that link the names 13 onker. Ward Secor.

"Tohn Barker

lamson Benson, Tunior

2 Tuly

"All that messuage, tenement or farm of land, situate lying and being in the Mannor of SCARSDALE 1787 I 100 60 acres BEGINNING at the southwest corner at a dogwood bush or heap of stones, where the said bush formerly stood, being the north east corner of Toreph Griffing land thence running easterly one hundred and sixty rods through a road exclusive of the road laid out four rods to a stake nine feet eastward of a red oak tree marked at the east corner of the lott, thence north west to the lands of William Griffin, thence westerly along Griffing land until it comes to the land now in the possession of John Mc farling, thence coutherly along said Me farlings land and the lands of Tioseph Griffin, to the first mentioned bounds, containing sixty acres be the same more or less."

13 June

vischarged 1833

Meg 10 - 45

Abraham Banker Joshua Purdy Jr.

5 Aug.

1797

"Abraham Banker and Hannah Banker ... of the Town of Scarsdale ... Carpenter ... mortgaged All that certain tract or parcel of land he the said Abraham Barker purchased of Edmund Ward situate in the Town of Mamaroneck." Meg + - 422

25 Kept.

Cancelled

Federal Census

Surrogate Court

White Plains

1800

Town of Scaridale Abraham Bonker

Edmund Ward

of (caredale

23 Feb.

1807

Adms 1807-32

Benjamin Cornell

Henry Actor

26 May

Scaradale

Mamaroneck

of New York "Beginning at the couthwest corner of said land by the lands of Nathaniel Brown and John Morrell thence running 1820 13000 63 acres southeasterly with said Morrell's land until it comes to the land of stephen Griffen 17. 1.2 thence with said Griffens land until it comes

> to mamaroneck line that divides the Town of Mamaroneck and Scaridale thence running northeasterly with said line one hundred and sixty rods

crossing the highway thence northeasterly to the lands of Nathaniel Brown thence southwesterly with said 13rown's land. crossing the highway to the place of beginning."

13 June

1833

Discharged

Meg 21. 205

Benjamin Cornell maniel Griffen

29 April 1826 \$ 150 4 acres Mamaroneck

Wife Permelia ... it being a part of a tract of land that 13 enjamin Cornell purchased of Fames secor who had a deed from Abraham Banker, formarly owned by William Griffin and there being no actual survey of that tract seperate from other lands."

27 - 415

Benjamin Cornell Wife Parmelia William H. Cornell Toteph W. Tompking

searchate

28 Dec. 1832 53711 63 acros Scandale 17-1. 2 mamaroneck 16. 1.23

" Beginning at a heap of stones at the north east corner by lands of the said 13 Enjamin Cornell and lands of Toseph Griffen running north forty seven degrees west with said Cornells land fifteen chains and ninety six links to a heap of stones by the lands of Nathaniel Brown thance north farty two degrees fifreen minutes out with the lands of said 13 rown kleven chains and fifty links to a heap of Stones to the lands of John Peter velancey thence south thirty nine degrees east with the lands of said welancey fifteen chains and ninety links to a heap of stones by said To seph Griffens land thence couth forty four degrees twenty minutes west with said Griffens land nine chains and forty links to the place of beginning.

--- agreeable to a survey made by Charles Webb in the month of June one thousand seven hundred and seventy four Surveyor for the commissioners who divided the patents of mamaroneck and sear sdate." Mtg 40 - 34

13 Tours

Discharged 1833

196

Your Meatings

As Supervisor of the Town from 1783 - 1794 Fronathan Griffen Tompkins laid his special touch on Scarsdale.

In response to an order issued in 1783 by Jacsa Hunt Sheriff of Wastchaster to Jonathan Griffin Jompkins, to Thomas Cornell and to Staphan Cornell charging them to supervise a meeting and choose town officers.

Scaredale's first Town Meeting was held. Bramatic the setting that emphasizes the impact of the event the house Sir William Howe had taken for his headquarters.

December 22, 1783

att the House of

Conathan Griffen

Near the usal Place of Holding said meetings

clerk Benjamin Cornell Jonathan G. Tompkins Supervisor Stephen Cornell ! Assessore Thomas Cornell 1 Irreal Harriott Constabla & Collector Ferris Cornell overseers of the Highway Samuel Fisher Ferris Cornell Pounder John Crompton 1 fence & Damage Viewers Thomas Cornell August the 20 1789 Benja Cornell Clk

The original record at Village Hall keeps that day in exact copy.

1783	178,3	8,4	8,5	8,6	8,7	8,8	89	90	91	4,2
Cionathan G. Tompkins										
Supervisor	*	+	*	*	*	*	*	*	*	*
Impector of said Meeting		*								
Commissioner Highways	-		*	*	*	*		*	*	*
Overseer of Highways						*				
Overseer of the Poor										*
13 enjamin Cornell										
Clerk	*	*	*	*	*	*	*	*	*	
Overseer of the Poor						*			*	
Overseer of Highways							*		-	
Stephen Cornell										
Assessor	*	*								
Thomas Cornell										
Assessor	*				*	*	*	*	*	*
Fence & Damage Viewer	*	*								
Pounder			*	*	*	*	*	*	*	*
Overseer of the Poor					*					
Icrael Herriott										
Constable & Collector	*	*					1			
Impector of said Meeting		*		1						
ferris Cornell										
Overseer of Highways	*				*		*			
1?ounder	*									
Assessor			*	*						
fonce & Damage Viewer			*	*					*	*
Overseer of the Poor				*						
Samuel fisher	- 1									
Overseer of Highways	*	*					70	-		
1ºounder		*								
fence & Damage Viewer									*	
Tohn Compton										
fence & pamage Viewer	*	*		1						
Assessor	1	*	1	1	1		1	1	1	1

17813 814 8,5 8,6 8,7 8,8 8,9 9,0 9,1 1784 Tohn Barker Inspector of said meeting Assessor Oversoer of the Poor Commissioner Highways William Griffen overseer of Highways Commissioner Highways 1785 Sands Raymant Jun! constable & collector Caleb Tompking Accessor Collector Overseer of the Poor Town Clerk Francis Secon Overseer of the Poor fence & Damage Viewer Mothua Secor Commissioner Highways Overseer of the Poor Sand Raymant Overseer of Highways Ealy Angevine Fence & Damage Viewer 1786 13 artholomew Griffen Overseer of the Poor overseer of Highways Pounder 1787 William Fisher Overseer of Highways Constable Overseer of the Poor Tolun Cornell Commissioner Highways Overseer of the Poor

1783 84 85 86 87 88 89 90 91 92 1788 No New Name 1789 Tonathan Carpenter Overseer of the Poor Overseer of Highways Bonjamin underhill Overceer of the Poor overseer of Highways Tionathan Varian Collector 1790 John Gedney Overseer of the Poor William Griffen Jun! Constable & Collector 1791 Caleb Angevine overseer of Highways 1792 William Popham Commissioner Highways Overseer of the Poor Elijah Cudney Constable & Collector Elijah Purdy Tun! fence & Damage Viewer

The	Town in 1790 count in the first consus	free white Mate 16 and Up	Inder 16	free white female	MI other free	Shaves
of the Unit	ed states	£ =	7	4 4	•	<b>~</b> .
	Griffin, 13artholomew	4	1	3	2	
	Townsend, John	1		1		
	Crompton, John	2	2	4	1	
	Cornel, Ferris	1	.3	2	4	
	Angevine, John	.3	4	.5		
	Angevine, Eli	.3	2	.5		
	second, sochua	.5	2	6		
	Second, Francis	4		7		1
	cornell, Thomas	2		4		6
	Cornell, Benjamin	2	4	8	1	
	Griffin, William	2		.5		10
	13 arker, Gilbert	2	2	2		1
	Me Farling, Peter	1	1	2		
	me farling, Tohn	1	2	3		
	Cornell, Tolu	2		14		1
	Lawrence, Charles	2	2	2		
	Lawrence, James	2	2	1		
	fisher, William	1	2	.3		
	fisher, Samuel	2		4		
	Roe, John	1	4	2		
	Townsend, Elizabeth	1		.3		
	Carpenter, Jonathan	.3	.3	2		
	cudnard, Elijah	2	1	.5		
	cudnard, Reuben	1	1	.3		
	13 arker, Tohn	2	2	.3	1	2
	Rich, Thomas	2	1	.3		
	Tioe (free)			.3		
	Adams, Tosse	2		1		
	Tompking, Tonathan G., Eggr.	4	1	,3	1	4
	Angevine, Tames	2	.3	6		
	Popham, William, Egr.	2	2	2		.3
	Underhill, Benjamin	4	2	7		
	Varian, Tames	5	1	2		

						101	MH	ال ا	10	ci	H	95					
overseen of the Road	8.8		v,					0					v.				4
Highway Maxters	81		81					61					19.5				6
Overceer of Highways	-		_					-					-				-
Ferrix Cornell	*				*	*	*						×				
Samuel Fisher	*	*															
William Griffen		*	*	*													
Sands Rayment			*	*													
William Fisher					*												
Tonathan G Tompkins						*											
13artholomy Griffen								×									
Tonathan Carpenter								*									
13 enjamin Underhill									*	*	*						
catch Angevine									*	*	*						
Elijah Cudney											*						
William Popham											. 5711	*					
John Cornell												*					
Tonathan Varian													*	96			
Francis Secor														*			
Zonathan Waring																	
13enjamin Cornell															*		
Enoch Tompkins																*	*
Commissioners of Highways																	
Tonathan G. Tompking			*	*	*	*	*	*	*	*							
William Griffen			*	*													
Noshua Secor			*	*							×						
John Cornell					*	*	*	*	*	*		*	*	*	*	*	*
John Barker					*	*	*	*	*	*							
William Popham										*				*	*		
13 enjamin Underhill											*	*	*	*	*	*	*
Elijah Purdy, junt											*	74	178	2			-
ferris Cornell											150	*	*				
Francis Secon																	

				~ ~
2811	45	0	5621	199
20	5	0611	5	2
_	-	-	-	-

Francis Lecor

Land () where cut End of 18th Century

Ve Lancey Tompkins Tompleins Townsend Tompking hriffen Fisher Fisher 4 riffen Fisher Tompkins Fisher Tompleins Varian Waring Popham Underhill Morris Ve Lancey Cudner Cudner 13 arker

The Commissioners filed their response to the request

of twelve freeholders asking alteration of a

"Highway formerly laid out from the Road that leads from White 12 lains to Mamaroneck which Highway 13 egan a Small vistance South of the House of 13 enjamin Cornell and so 12 uns South Westerly to the New 13 ochelle Line."

"We do therefore... alter the said Road 13eguning two chence and fourteen links South fron and appletree standing 134 the Road in the Corner of 13 enjamin Cornell Cowyard from thence fouth Westward to a Large Rock West of a small 13 rook from thence Southward to a 13 unch of Chestnuss from thence Westerly by the Land of William Griffen to Said Griffens Norwest Corner from thence 134 13 enjamin Cornelk Land as the sence Now Stands to the New Rochelle Line the said Road to Run on the North (ide of the 13 efore mentioned 13 ounds the whole Way and to be four Rock Wide Gwen under our Hands this twenty first 12 ay of May and in the year of our Lord one thousand Seven Hundred and Eighty Seven

> Nonathan C. Tompkink Nohn 13arker Nohn Cornell

"We have layed out or altered a Road leading from Bonjamin Cornell's House beginning at a Wild Cherry Tree at the corner of ferric Cornell's land by a Stone Wall on the east side of the Road and running Southerly to a Ledge of Rocks and running on the ledge of trocks to the South end of said ledge from thence a Straight line to run one Rod West of the Northwest Corner of 13eryamin Cornell's House; from thence running in foot east of a Small flat Rock nearly Oposite the well on the west side of said well, from thence to a large Stone lying by the edge of Benjamin Cornells stone wall about Two Rods east of a ledge of 12ocks lying in the bend of the Road, the Road from said flat Rock to the Stone last mentioned to bow a little to the west, and to be four Rods wide the whole way, and the whole of the 120ad from the first to the last mentioned bounds to be on the west side of said bounds Given under our hands the Twenty Seventh day of March 1793

> Tionathan G. Tompkink Tohn 13arker Tohn Cornell

## Crawford - morris Homestead

On the first day of May in 1784, cited as the ninth year of the Independence of the State of New York, Frontan G. Fomplins as Executor of Samuel Crawford deceased, executed a Deed of conveyence to Sands Raymond of Lower Salem.

The weed states the Crawford farm then in possession of Sands Raymond was sold for I 760 which included taking a purchase mortgage for I 660 on the premises.

The Indenture is significant as a partial substitute for the Deed never filed by Samuel Crawford. And it further confirms unrecorded sales of bound parcels.

The recital locates the Cooper's shop and bears witness to the occupation of Samuel Crawford in agreement with his own words declaring the same — a Cooper, not the miller of hearsay.

"13 aginning at the couthermost corner of Lewis Devos land, thence running along a road or highway leading from White 12 lains to New York thirty five rock thence running north eighty three degrees west to 13 runkses 12 iver, thence up the said river to the aforesaid lewis Devos land thence along the said Devos land to the first mentioned bounds.

Containing eighty eight acres one half and three rock which the said Samuel Crawford bought of Sames De Lancey, Esquire, as may more fully appear by a certain deed bearing date the sixth day of October in the year of our Lord 1766."

1.13. James de Lancey died 30. July 1760. Theretofore Deeds and Leaves of manor Lands were given by James de Lancey and wife and Lewis Johnston, jointly.

"And also another small piece adjoining on the southwest side of the before mentioned tractbutted and bounded as followeth, viz; BEGINNING at a stake a little south and east of a cooper Shop near the path that leads from the road to said crawfords house, thance south twenty degrees and one quarter west by the edge of a meadow in the possession of Tames Angevine four chains and fifty links to a stake by a ditch, thence about north seventy eight degrees westerly by land sold by the Executors of Lewis Johnston to Mikiah Cudney striking an apple tree under the hill and a small walnut in the hill twenty nine chains and seventy eight links to a stone set in the ground by lands conveyed so Edward 13 urling or the proprietors of the Middle Neck, thence north eleven degrees and y east by said land eighty one links to a heap of stones in the northeast corner of said land conveyed by the proprietors of the Middle Neck,

Portion
of
Parcel
No.12

meadow

west piece of

Parcel

Mikiah

Cudney

Parcel

No.12

No. 11

Containing within said bounds seven acres one hundred and thirty nine rods and one tenth of a rod, which said tract was purchased by samuel Crawford, deceased, of Hethaut Tohnston, the Honourable Tames 13 arker and John smith, Esquires of the last will and testament of Lewis Tohnston, Esqr., as may more fully appear by a certain deed by them given to the said samuel Crawford deceased bearing date the twentyeth day of Tune in the year of our Lord 1775 --- "

thence a direct line by the before mentioned tract

"... both tracts or pieces of land containing ninety six acres sixty two rods and one tenth of a rod"

caleb Tompkius and Elizabeth Conkling signed as witnesses.

14 - 134


of land to the first stake mentioned.

four years later . G. Tompking signed as witness to resale by Sands Raymond and his wife sarah.

The same day, 12 December 1788, as Judge Jonathan G. Tompkins, he took acknowledgment of the sale whereby Richard Morris of the City of New York acquired title to property "in his actual possession now being" for £500.

The 1200d given to the Honorable 12ichard Morrix Exquire and recorded by 12ichard Hatfield 20 12ecember 1788 repeats almost verbation bounds described in the 1200d to Sands 12aymond.

The day following purchase Richard Morris mortgaged the property to Tonathan G. Tompkins for & 290 which mortgage was satisfied 5 June 1797.



Nonathan Carpenter Returns

Numbered among folk who fled to excape persecution and depredation suffered within the Neutral Ground is Tonathan Carpenter. He sought refuge in Long Island from whence his father 13 enedict Carpenter, Quaker, had come to settle in Scarsdale.

Tonathan Carpenter married Either Coles 18 April 1782. She was the daughter of Toceph and Hannah (Cock) Coles of Musketa Cove, Long Island.

After Peace was declared Fonathan Carpenter returned to Scarsdale. He resumed his trade of 13 lacks mith.

Thus re-established was the Carpenter tie that dates to 1740.

Nonathan, fifth of the eleven children of 13 enedict, wrote concerning his ancestry:

"This book was given to my son 13 enedict by Elizabeth, the widow of my dear father 13 enedict Carpenter, who departed this life Tune 22, 1791, aged 74 yrs. & 15 days. The names of my ancestors as far back as I have information are as follows, my father 13 enedict, my grandfather William, my great grandfather Toseph, who came from 12 autuset, 12. I. and settled at Musketa Cove, L.I. The book from which this leaf was taken having been the property of my father 13 enedict Carpenter."

[signed]

Tionathan Carpenter

13 enedict Carpenter born 7 June 1717 at Musketa Cove died 22 June 1791 at New Milford, Connecticut.

### children of 13 enedict Carpenter

First	wife	Hannah Havilan	d married 1737
	Asa	1739	
	13enedict	1740	born in scarsdale
	13aniel	1742	

Second Wife Abigail Horton daughter of Joseph Toceph 16 Jan. 1747 Tonathan 7 Sept. 1749 Elijah 22 Jan. 1752 James 19 sept. 1754 Abel 12 fels. 17.57 Samuel 10 June 1759 Aloigail 2 Oct.

After the death of his Second Wife 22d. 12 mo. 1764 13 enedict Carpenter married again.

9 1sec.

Hannah

1761

1764

Third Wife Abigail Ferrix died 1d. 8 mo. 1775

Fourth Wife Elizabeth Wanzer hix Widow

After return Tonathan Carpenter bought 51 acres for £ 193 from Daniel Townsend and his Wife Mary. 17 April 1789 they conveyed

"All that certain mossuage and tract of land situate lying and being in the Township of scansbale 13 EGINNING at a plumb tree standing by the road that leads to New York and the corner of the widow Elizabeth Townsend's land now in possession being the south west corner of the premises to be hereby granted, from thence northerly through the house now standing on the premises to the rear or back part thereof, including the south east front room and the two north east back rooms (and all the courses untill it comes to 13 ronx 12 iver are adjoining the said Widow Townsends land now in her possession) from thence easterly to a plumb tree, from thence northwesterly to a heap of stones, from thence westerly to a white oak capling, from thence north easterly to a chestnut stump, from thence the same course to a stake with a heap Of stones about it, from thence north westerly to a white oak sappling, from thence the same course to a black oak stump with stones about it, from thence the same course to a heap of stones about one yard west of a rock, from thence the same course to a heap of stones upon the bank of said river, from thence northeasterly up said river to a white oak tree standing in the corner of the land now in possession of the said Tonathan carpenter (the present purchaser) from thence southeasterly by said Carpenters land a strait line to a stone standing by the aforesaid Road, from thence south westerly by said road to the first mentioned bounds or place of beginning Containing fifty one acres more or less."

16 - 204

The cale witnessed by 13artholomen Griffen and Joseph Colex, acknowledged 1 February 1790 before John G. Jompkins, was recorded 12 February 1790 by 12ichard Hatfield, Clerk.

On 5 November 1794, Tonathan Carpenter bought the Gedney farm than in his actual possession. For & 1 494 and 17 shillings he acquired 145% acres, neither more nor less from John Gedney and his wife Sarah. The land in the Town of SCARESDALE bounded

"13EGINNING at the northwest corner at a heap of stones by the land of Bartholomew Griffin from thence south four dogrees west twenty four chains and eighty two links with the land of 13 artholomew Griffin and land of Samuel fisher, to a white oak tree by the land of forms cornwall from thence north eighty degrees east eight chains and eighty four links with the land of ferris Cornwal from thonco south eighty five degrees east seventy four links from thence north seventy four degrees east oleven chains and seventy two links from thence south seventy five degrees east sixty four links from thence north seventy four degrees east three chains and fifty three links to the highway from thence couth ceventern degrees east fifty three links from thence a variety of courses forty three chains and twenty links (which when reduced to one course is north seventy three degrees east) with said ferris cornwal land (from the aforexaid white oak tree) to a heap of stones near a 13 lack oak tree by the land of Foshua Hatfield, from thence north twenty one degrees west twelve chains and seventy eight links with the land of said Toshua Hatfield and Azariah Horton, to the north end of a stone ditch from thence north twenty three degrees west eight chains and seventy links with Azariah Horton's land from thence north eighteen degrees west ten chains and seventythree links with Azariah Horton's land to a heap of stones by land of the aforesaid 13 artholomew Griffin from thence south seventy five degrees and half west four chains and thirty five links with said Chriffin's land to a heap of stones from thence south sisteen degrees east nine chains with said Griffin's land to a stone sence from thence south seventy five degrees west seventeen chains and sixty links with said Griffin's land to a heap of stones from thence south thirteen degrees east fifty eight links with said Griffin's land from thence south seventy two degrees west fourteen chains and eighty seven links

with said Griffin's land from thence seventy four degrees west two chains and twenty three links with said Griffin's land to the aforesaid highway from thence south seventy seven degrees west fifteen chains and eighty five links with said Griffin's land to the place of beginning."

The treed was sealed and delivered in the presence of John Carpenter and William Griffen.

John and Sarah Gedney acknowledged the deed of sale before Jonathan G. Tompkins, Lirst Judge of the court of Common Pleas, on the eighth day of November 1794.

The original record went unrecorded until 19 April 1862.

#### Levi Devoe to William Popham

in long remembrance the year William Popham came to Scarsdale wavered 1787, 1788, 1789.

That Scarsdale was his established home in 1790 is confirmed by the first Census count. Doubly confirmed for Levi Devoe is gone ~ he and his wife are listed residents of White Plains.

That William Popham built his mansion on land late belonging to Levi Devoe was undoubted although unconfirmed by recorded purchase deed.

Long after, chance presented the original conveyance. Kept by generations among Popham Family records, it fell to the custody of Stephen 13. fish of Ridgefield, Connecticut. He lent it to a friend in Scardale Tane Hackett, Village Historian, learned of an old Popham 10eed hanging in the hallway at 60 Old Orchard Lane. Scruting identified it as the missing record.

Alerted by the kindness of Mrs. 180bert S. Hackett and with privilege of Mr. and Mrs. Harold Michelson atranscript of the old Indenture was made. Made by curious happenstance exactly one hundred eighty five years later ~ year, month, day.

Therein that elusive bit of information ~ William Popham acquired title to eighty three acres then in his actual possession 6.7 une 1789 for £ 400.

The historic hand written record signed and sealed is now the property of he scarsdale Public Library given by the Stephen 13. Fish a Popham descendant.

The document is displayed at the entrance to the Starkweather History Alcove.

The Indenture signed by Levi Devoe and his Wife releasing Scarsdale land to William Popham takes on added meaning when read against earlier Devoe records.

17 May 1775 Levi Deveau and his Wife Anne signed a Mortgage Deed to Samson Benson Eir. of Harlem. They secured payment of & 260 with three parcels of land in the Manor of Scarsdale.

"The tract containing eighty one acres & fifty six rods abutted & bounded as follows: BEGINNING at a stone fence near a walnut tree standing in the line from thence to 13 runses 18 iver North fifty seven degrees west fifty one chains and thirty seven links to a spruce & red oak standing by the said 13 runses tiver and thence as the river runs till it comes to the land of the late Honorable Tames De Lancey Esqr., it being upon a straight line nineteen chains and thirty eight links thence south sixty five degrees east fifty two chains & fifty links to the road thence upon a straight line to the place of beginning leaving a road from 13 runses 18 iver to a walnut tree two rods wide.

AND ALSO that certain other tract \_\_\_ 13t GINNING at the road that leads from Eastchester to the white Plains at the North courner of John Fishers land that lies on the east side of the road that now is in the possession of John Wikey runing southeasterly by and with John Fishers land to 13 enjn Griffens land from thence northerly by & with said 13 enjamin Griffens land to the said John Fishers land to the aforesaid road from thence down the aforesaid road to the first mentioned bounds \_\_\_.

TOGETHER with sour acres & three quarters of an acre lying on the west side of the asd road bounded easterly by the road or highway: Northerly by Thomas Vails land westerly by the said John Fishers land & Southerly by the said John Fisher land the last above mentioned two tracts contain together sorty three acres & an half be the same more or less."

Mig C - 23


The Will of Daniel Devoodated 27 October 1773, presented 8 November 1773 and indorsed 18 April 1774 arouses wonder causes speculation.

"Item Whereax I have a Mortgage on lands that my son Levi 12evoo possesses I have cancelled the said Mortgage and I 120 hereby discharge and forever quit claim for myself my heirs Executors and Assigns him the said Levi 12evoo his heirs Executors and Administrators of the said Mortgage and I will and 13equeath unto him the said Levi 12evoo the sum of twenty shillings to be paid immediately after my decease."

WILL NYC 30 - 272

hand in Scarsdale? The record stands alone with none other to support or deny.

boom hald used, occupied, accepted, reputed, taken or known; as Wart, Parcel or Member thereof, or of any part thereof, Arid the Reversion and Reversions, Remainder and Kamainder, Rame, Rume, and Profes of all and angular ONN right, of a good, sure, perfect, absolute and indefessible Estate of whentance in fee simple, of and in all and singular the said Dromises abovementioned, with the Appurances, without any manner of Condition, Mort. the said Premise, and every fast and Fored hereof, with the Appurtmences, Artd Also all the Estate, Right. Title, Interpret and Title of Down Possession, Property Claim and Domund whatcoever, in Law Or Equily, of them the said Levi Toeve and Arm his Hife of, in, and to all and singular the said Promise, above mentioned, and of, in, and to covery part and Prome themsof with the Appurtmences, To Lave and to Hold all and gage, limitation of the or they, or other hater cause or Thing what cover, to ater, charge or determine the same. And diso but the said levi Devoe hath good right full power and sufficient authority in the Law, to great of Ground above mentioned, and of every fart and Parcel thereof, with the Appurtinances: And also that he bee said her Deine at the Time of the Sealing and Delinery of thee Presents is lastfully and rightfully existed, in his his and their having or lawfully claiming any Ridde, Right, Title or Interests of in, or to the said Pranies above in and thy these Presents released and confirmed, or any part thereof, by from, or under him or This Indenture made this — Sixth —— Day of June — in the Year of our Lord One thousand, seven hundred and Eighty Nine Between Levi Devoe of the County of West Craster and State of the William Paphan of the City of New York Esquire of the other park Witnessed that the said have breast, the Receipt whereof he the said Levi Devoe in hand well and frully paid at or before the sealing and delivery of these Presents, the Receipt whereof he the said Levi Devoe in hand well and frully paid at or before the sealing and delivery of these Presents, the Receipt whereof he the said Levi Bare and Fancel thareof doth acquit, release, extrements and forever discharge the said William Popham his Heavy and administratory. them, or dry of them, shall and will from "time to Time; and at all Times hereafter upon the reasonable request, and at the proper Cost and Charges in the Law, of the said William Popham his Hoix or Assigns and every of blace they wasted Levi Isavoe Alath granted, bargained, sold released and confirmed, and by these Prosecuts Both grant transports down, release and confirm who the said Levi Isavoe Alath Acres to the same more or lay, together with all Houses, Outshowing, Edillowing, Orchards, Garbery, Lands. Mander, Mander, Mander, Maters, Mat singular the said Ptece or Pares of Growth described these Presents released and confirmed, and every Part and Parest thereof; with the App untinance, unto the said William Bapham his Hear and Assigns, to the only Soid William Popham his Heirz and Assigns forever, according to the true Irabat and Meaning of these Presents: ArId further that the said havi trevoe and his Heirs, and all and every other parson and travens, and proper use and behoof of the said William Popham his Heirs and Assigns forever, and to no other Use Intent, or Purpose whatcoever. And the said her isobe for himself, his Heirs Esecutory and Administratory. in his actual Physession now being and to his Heir and Assigns forever. All that piece or pared of Ground Stands hung and being in the County of Westchester and State of Now York aforesaid, bouned as follows doth commons, promise grove to and with the said William Popham has being and Assigns, that he the said leave now in the true, having and rightful owner of all and singular the said Villiam Popham has being and Assigns, that he to said leaves now in the true, have lard rightful owner of all and singular the said Please or Parces make, do, seal, and, Execute, or cause or procure to be made, done, sealed and executed, all and every such further and other harful and requested for Things, they was and Thungs, they are and Thouse and Thouses and Theories, Convey and conveyances, Assurance and Assurances in the Law, whatevever for the further, and rance perfect Granting Conveying, Felegaing, Confirming and Assuring of all and singular the Premises. DOGINITY as a Locust Seption on the West side of the Hoad for New York to the White plants, being the boundary between the Remises havin described and the lead of James Varian and running on a strongle line with a burn Sauds of the River Brunks. Thence along the said Varian, to a red Oak and Spruce Tree standing on the Brunks. Thence along the said Profits, Commodities, Advantages, Enolumenth, and Hereditaments what coever, to the said piece or pared of Ground belonging, or in any wise appentanting, or which to + with the same now are, or of any "umar heretofore have make comey and confirm all and singular the said Ferning, above granted and released with the Appartments, unto the said Villiam Popham his heir, and Assigns, to the orth proper use and behoof of the a walant sapin, which stands near the middle of the force between the tead and the said stave; up to the road aforesaid, then along as the road news to the place of Baginning containing Cythey three + H River as it runs, Southerly to a Walnut Staddle being the Corner Boundary of the aforesaid Premises and the Form late of Sonds Raymond now of Wichard Morris Esquire, then running on a straight line with oforesaid, with the Appurturances, and every Bart and Parcal thereof, unto the said William Pophan his Heirs and Assigns, to the Orly proper Use and Behoof of the said William Pophan has Hear and Assigns forever, as aforegaid; as by the said William Poplam his Heirs or Assigns, or his or their Coursel learned in the law, shall be regionably advised devised and required . I'm Witness Whereof the Parties to these Presents have interchangeably set their Hands and Seals the Day and year first above written



Woopham

## Major William 120pham 1752 — 1847

The year 1787 is ascribed to the coming of William Popham to Scarsdale. He came a most distinguished citizen.

His Old World Irackground admittedly Norman French traces from 12 century.

130rn 19 October 1752 in County Cork he is a great grandson of Col. Tohn Popham who falling into disfavor by service to cromwell fied England and established his home in Ireland.

In 1761 When nine year, old William Popham came to the New World with his parents. On leaving their Bandon Estate William and Patience Millet Popham settled at Newark in the Colony of Belaware.

John + 12obert

Lineage of Major William Popham antedates the Popham (urname. Lands in Hampshire created as Manors of Popham, of farringdon and of Binsted held in the 12 Century by one Turstin, then in turn by his sons Richard Fitz Turstin and William Fitz Turstin became the inheritance of Agnes daughter of William.

ies daughter of William.
Robert
"Toan
dau. Robert Clark
Agnes
Noane la 13 lanche
widow fir John Trivet
dan. + sole heir
Sir Stophen of Kentisbury
Alexandria
dau. John Horsey
Hawsie
dau. John (or Robert) Brent
mal
vionys
dau. Sir Tohn Paulet
Cicelie
dau. John Hugon
,,,,,,,,,,,,,,,,,,,,,,,,,,,,,,,,,,,,,,,
Agnes
dau. William Edmondes

219

John Popham of Huntworth	Trabelle	
1536	dau. Thomas Knoell	-
Alexander + John + George	of Knowles	
+ marmaduke + Agnes + Katherine John, son of John and Isabel		
John, son of John and Isabel	le, is believed to identify	
as "Gentleman, Citizen and Haber	dasher of London" and	13
in later years as Tohn Popham of	The state of the s	12 [
John Popham		1 2
C. 1509 C. 1585		DA
margery + Thomas + Elizabeth + To	her	9 2
		23 (4)
Thomas Popham	Catherine Yeoford	A 0
John + Thomas + 7 Daughters		- 0
		E
John Popham	Agnes Barrington	12 3
1567 1609		3.
Thomas + Abraham + Anthony		0
Thomas + Abraham + Anthony + William		75
Т		in
Abraham Pankam	Eleanor Allen	5 5
Abraham Popham 1596	Tamin (Thomacine) Corber	0 7
		ME
2 mi., John + Alexander + William	, core	£ 5
+ Fames + 1 Daughter		12 1
3m. Abraham + John + 5 vaughte		5 3
John, son of Abraham and To		E
a Colonel of Horse rendered distin		7 %
in the Army of Cromwell. In 166		Ş
he settled in Ireland and establ	ichea nic jamily line	5
in County Cork.		1 0
Col. Tohn Popham	Anne	10
1627 1714		- '0
Ichabod + John + William + James		1 0
+ Abiqail + Mary		7 7
		1 3
Trames Popham of Michaels		~ 0
William + James + Elizabeth		ARIBALE
William Popham of Bandon	Patience	ייי
1720	dan Rev. William Mi	illet
William		
at age nine came to America	with his manner	
ar tigo mine cuine to anno tea	min parente	

At the opening of the Revolutionary War William Popham joined the American Army.

An oft repeated tale is told that in the Battle of Long Island he took captive the famous Captain Ragge and eighteen others. He secured his prisoners by cutting their suspenders and marched them into camp clutching their garments. For this 'the said he was "highly complimented by General Washington".

In application for Pension, 3 June 1828, he states "And I further declare that all my regimental papers with my commission as Captain dated in November 1776 together with all my baggage were lost at the 13attle of 13randywine."

His War Service briefed in his own words is reviewed in an application for increased Pension dated New York Feb. 24, 1842.

"In the month of January 1776 I received a commission as 2d Lieutenant in the Delaware Rogt Commanded by Col. John Hazlett. I continued in that Regiment of Lieutenant until the Month of November of the same year when I received the appointment of Captain in the Regiment Commanded by Col. Moses Hazon. In the year 1778 I was appointed Aide de camp and Major of 13 rigade to Brig. General Famer Clinton and continued to act as such until the Capture of Cornwallis in 1781. Ithen received the appointment of Aide de Camp and Deputy Inspector to Major General Baron Steuben and continued in service as 12 eputy Inspector until the Army was finally disbanded. That while acting as Aide de Camp I received the pay of a captain in the line and the additional pay of 24 dollars per month."

W Porhams

He. studied. Law. in. Albany ~ is the quick and ready explanation of Popham years between War's end and scarsdale.

Truth of the assertion is verified in The New York Directory

1787 William Popham Liq.

80 King street

1788 No Directory Printed

1789 William Popham attorney at haw 79 King

few, but special records break monotony of interim years.

On 13 May 1783 at Headquarters of 13 aron steuben in the Verplanck House near 12 eleskill an historic meeting was held, prompted by the proposal presented 10 May 1783 at New Windsor to form a society for commissioned Revolutionary Officiers.

13 aron steuben presided at revising and finalizing the original draft to organize and institute the Society of the Cincinnati.

Presented for sanction by a Committee to his Excellency General Washington by request his name became first to be inscribed to the roll. Washington further honored the new society created in the cantonments along the Hudson by Decoming and serving throughout his lifetime as President-General.

Signal honor relates to William Popham in years to come. A charter member, he died President of the New York state society and President - General of the National Society.

That William Popham maintained contact and combined limited Army service with Albany years is confirmed by letters written by him which belong to the New-York Historical Society. One in the collection dated Albany Octor 14th 1783 is of particular interest. Read with vantage of afteryears doubly significant.

October 19, 1783 William Popham and Mary Morris daughter of the Honorable Richard Morris eloped. Clues explain the prolonged controversy concerning Pension grant allotted to William Popham years later. Army records recognize only the rank of Captain. Circumstance and courtesy bestow the title of Major.

Albany Octor 14th 1783

wear 13arber,

I received your favor of the 28th Ult. and feel much obliged by the Attention you have paid me — It was in consequence of the Idea suggested in your Letter that I obtained the 13 arons Certificates of my past services — because I never was in fact considered as Aid to the 13 aron, having been only borrowed from Gen! Clinton for that Camp use as farly was prisoner—but Vierce assured me on producing those Certificates he would pay me ten 100 Ulars per Month as allowed by Congress for that Service.

As I am not hopefull of the particular time of my service as Inspector, and specified in the Certificates and do not know the forms, I have taken the Liberty to enclose you Orders on the several Principles, with room above to make out the Acct agreeable to the vates of the Certificates which I beg you to be so kind as to fill up agreeable to the established Mode — My subsistance as Captain I have drawn I believe untill July the I am not certain — W. Whitman's 1300ks will determine that. I have subjoined a Certificate of my not having drawn my public Jonage since my being in this vepartment and drawn all the Orders agreeable to the best Information I could get —

It was my intention to have seen you a few trays since when I was down— but I was informed you had gone to Westchester to inspect—and as I had no Cash and the Court drew near I was obliged to return.

I have cent you the returns of 12hode Island reqt. and shall wait your Orders for another time that way — I have imposed a task on you, but if You knew the State of my Purse, you would not be surprised at my Importunity — If you should be so fortunate as to draw any Cash for me, pray be so good as to send it up by some safe hand, as soon as possible — because I can have notes exchanged here without discount at least with small —

Your's incerely.
W Pophane

Maj" Barber

New York New York years begin.  1787 Notary Public 1789 Attorney Supreme Court Scardale Resident First Census 1790 Attorney Supreme Court Scardale Resident First Census 1791 Attorney Supreme Court Scardale Resident First Census 1792 Attorney Supreme Court Town Meeting 1792 Attorney Supreme Court Town Meeting attendance is hailed, acknowledged, dramatically entered in the Minutes with the innovation William Popham and Elijah Cudney appear " 3 April 1792 at the usual place of holding Town Meetings in said Town Caleb Tompkins Town Clark Sonathan G. Tompkins Supervisor  Sonathan G. Tompkins Sonathan G. Tompkins Solut 13arker Town Cornell William Popham William Popham William Popham Tionathan G. Tompkins Thijah Cudney Constable & Collector Town Racker Caleb Tompkins Thomas Cornell  13enjamin Underhill Cales Angerina  Ferric Cornell Tenjamin Underhill Cales Angerina  Ferric Cornell Tijah Purdy Sunt*  Pounder Caleb Tompkins Clik		ζ.	caridale		Scarsdo	ale	
1787 Notary Public 1789 Attorney Supreme Court 1790 Attorney Supreme Court 1791 Attorney Supreme Court 1791 Attorney Supreme Court 1792 Attorney Supreme Court 1794 Attorney Supreme Court 1795 Attorney Supreme Court 1795 Attorney Supreme Court 1796 Attorney Supreme Court 1797 Attorney Supreme Court 1797 Attorney Supreme Court 1798 Attorn		New York		New You	rk	years b	regin.
1789 Attorney Supreme Court Scaredale Searchale Resident First Census 1791 Attorney Supreme Court Scaredale Resident First Census 1792 Attorney Supreme Court Scaredale Resident First Census 1793 Attorney Supreme Court Scaredale Resident First Census 1794 Attorney Supreme Court Scaredale Resident First Court Medical Scaredale Resident First Court Medical Scaredale Resident First Court Medical Scaredale Resident First Town Medical				3			
Town Meeting  In the handwriting of his day his first Town Meeting attendance is hailed, acknowledged, dramatically entered in the Minutes with the innovation "William Popham and Elijah Cudney appear".  3 April 1792  at the usual place of holding Town Meetings in said Town caleb Tompkins Tomathan G. Tompkins Tonathan G. Tompkins Tonathan G. Tompkins Tohn Cornell William Popham Tonathan G. Tompkins  William Popham Tonathan G. Tompkins  Etijah Cudney Tompkins  Toinathan G. Tompkins  Tomathan G. Tompkins  Onstable & Collector  Tohn Barker Caleb Tompkins Thomas Cornell  Benjamin Underhill Caleb Angevine  Ferris Cornell Ferris Cornell Ferris Cornell  The section of Highways  Ferris Cornell  Sence & damage Tijah Purdy Tunt  Pounder	1787	Notary Publ	ie	7	-3		
Town Meeting  In the handwriting of his day his first Town Meeting attendance is hailed, acknowledged, dramatically entered in the Minutes with the innovation "William Popham and Elijah Cudney appear".  3 April 1792  at the usual place of holding Town Meetings in said Town caleb Tompkins Tomathan G. Tompkins Tonathan G. Tompkins Tonathan G. Tompkins Tohn Cornell William Popham Tonathan G. Tompkins  William Popham Tonathan G. Tompkins  Etijah Cudney Tompkins  Toinathan G. Tompkins  Tomathan G. Tompkins  Onstable & Collector  Tohn Barker Caleb Tompkins Thomas Cornell  Benjamin Underhill Caleb Angevine  Ferris Cornell Ferris Cornell Ferris Cornell  The section of Highways  Ferris Cornell  Sence & damage Tijah Purdy Tunt  Pounder	1789			t y	farm in sc	arsdale	
In the handwriting of his day his first Town Meeting attendance is hailed, acknowledged, dramatically entered in the minutes with the innovation "William Popham and Elijah Cudney appear".  3. April 1792 at the usual place of holding Town Meetings in said Town cateb Tompkins Tomathan G. Tompkins Tomathan G. Tompkins Tohn 13arker Tohn Cornell William Popham William Popham Tionathan G. Tompkins Tionathan G. Tompkins Tionathan G. Tompkins Tohn Cornell William Popham Tionathan G. Tompkins  Elijah Cudney Constable & Collector Tohn 13arker Caleb Tompkins Thomas Cornell  13enjamin Underhill Caleb Angevine  Ferris Cornell Find Purdy Tun"  Viewers  13artholomew Griffen  Pounder	1790				scarsdale 1	Resident Fir	t census
In the handwriting of his day his first Town Meeting attendance is hailed, acknowledged, dramatically entered in the Minutes with the innovation "William Popham and Elijah Cudney appear".  April 1792  at the usual place of holding Town Meetings in said Town caleb Tompkins Town Carek Tonathan G. Tompkins Tonathan G. Tompkins Tohn Barker Tohn Cornell William Popham Tionathan G. Tompkins  Elijah Cudney  Elijah Cudney  Constable & Collector  Tohn Barker Caleb Tompkins Thomas Cornell  Benjamin Underhill Caleb Angevina  Ferric Cornell  Serial Purdy Tunt  Pounder	1791						
is hailed, acknowledged, dramatically entered in the Minutes with the innovation "William Popham and Elijah Cudney appear".  3 April 1792 at the usual place of holding Town Meetings in said Town Caleb Tompkins Town clark Tonathan G. Tompkins Tonathan G. Tompkins Tohn Cornell William Popham William Popham Tionathan G. Tompkins  Elijah Cudney Constable & Collector Tohn Barker Caleb Tompkins Thomas Cornell  Benjamin Underhill Caleb Angevine  Ferric Cornell Elijah Vurdy Tunt  Jence & damage Viewers  Tartholomew Griffen  Pounder	1792	Attorney sup	reme Court	2	Town Meet	ing	
at the usual place of holding Town Meetings in said Town caleb Tompkins, Town clark Tonathan G. Tompkins, Supervisor  Tonathan G. Tompkins Tohn 13arker Tohn Cornell William Popham Tonathan G. Tompkins  Etijah Cudney Tohn 20 Tompkins  Etijah Cudney Tohn 13arker Caleb Tompkins Thomas Cornell  Thomas Cor	iş haib						
at the usual place of holding Town Meetings in said Town Caleb Tompkins Town Clark Tionathan G. Tompkins Tionathan G. Tompkins Tionathan G. Tompkins Tiohn 13arker Tohn Cornell William Popham Tionathan G. Tompkins  Elijah Cudney Tohn 13arker Caleb Tompkins Thomas Cornell  13enjamin Underhill Caleb Angevine  Ferris Cornell  Ferris Cor	with th	ne innovation	"William	Popham	and Elijah	Cudney app	eau* 77.
Town Meetings in said Town  caleb Tompkins  From Clark  From Compkins  From Compkins  From Compkins  From Cornell  William Popham  From Compkins  Frijah Cudney  Frijah Cudney  Frijah Cudney  Frijah Cudney  Frijah Compkins  Frijah Cudney  Frijah C		3 April 1792	2				
Caleb Tompking Town Clerk Tionathan G. Tompking Tionathan G. Tompking Tionathan G. Tompking Tiohn Barker Tohn Cornell William Popham William Popham Tionathan G. Tompking  Etijah Cudney Tohn Barker Caleb Tompking Thomas Cornell  Benjamin Underhill Caleb Angevina  Ferric Cornell  Ferric Cornell  Ferric Cornell  Tight Purdy Tunt  Jantholomew Griffen  Pounder		at the usual	place of h	olding			
Tonathan G. Tompking Tonathan G. Tompking Tohn 13arker Tohn Cornell William Popham William Popham Tonathan G. Tompking  Etijah Cudney Tohn 13arker Caleb Tompking Thomas Cornell  13enjamin Underhill Caleb Angevine  Ferric Cornell  Ferric Cornell  Tijah Purdy Tunt  13artholomew Griffen  Pounder				said Tor	VH		
Ferric Cornell  Service Control  Contro							
Tohn Cornell William Popham  William Popham  Tonathan G. Tompking  Elijah Cudney  Constable & Collector  Tohn Barker  Caleb Tompking  Thomas Cornell  Benjamin Underhill  Caleb Angevina  Ferric Cornell  Ferric Cornell  Fight Purdy Tunk  Pounder  Pounder		Tonathan G	. Tompkin	4	Supervicor	•	
Tohn Cornell William Popham  William Popham Tionathan G. Tompkins  Etijah Cudney Constable & Collector  Tiohn Barker Caleb Tompkins Thomas Cornell  Benjamin Underhill Calen Angevine  Ferris Cornell  Ferris Cornell  Jence & damage Tijah Purdy Tunk Viewers  Pounder		Conathan G	. Tompkin	<			
William Popham  William Popham  Tionathan G. Tompking  Thijah Cudney  Constable & Collector  Tohn Barker  Caleb Tompking  Thomas Cornell  Benjamin Underhill  Caleb Angevine  Ferric Cornell  Ferric Cornell  Ferric Cornell  Fijah Purdy Tunt  Pounder		John Barke	Je.		Comes of Hi	ahwaus	
William Popham Tonathan G. Tompking  Elijah Cudney  Constable & Collector  Tohn Barker  Caleb Tompking Thomas Cornell  Benjamin Underhill Caleb Angevine  Ferric Cornell  Ferric Cornell  Jence & damage Elijah Pundy Tunk  Viewers  Pounder		John Cornel	L		, , , , ,	51	
Tonathan q. Tompking  Etijah Cudney  Constable & Collector  Tohn 13arker  Caleb Tompking Thomas Cornell  13enjamin Underhill Caleb Angevine  Ferric Cornell  fence & damage  Etijah Purdy Tunk  Viewers  13artholomew Griffen  Pounder		William Popl	iam				
Tijah Cudney Constable & Collector  Tohn 13arker Caleb Tompkins Assessors Thomas Cornell  13enjamin Underhill Caleb Angevina  Ferris Cornell  Ferris Cornell  Tijah Purdy Tunt Pounder		William Pop	ham		Poor Mass	eri	
Tohn 13 arker  Caleb Tompking Assessors Thomas Cornell  13 enjamin Underhill Caleb Angevine  Ferric Cornell  Ferric Cornell  Sight Purdy Tunk  13 artholomew Griffen  Pounder		Tionathan G	. Tompkin	•	,,,,,,,,,,,,,,,,,,,,,,,,,,,,,,,,,,,,,,,		
Caleb Tompking Thomas Cornell  13 enjamin Underhill Caleb Angevine  Ferris Cornell  Sijah Purdy Tun  13 artholomew Griffen  Pounder		Eijah Cudn	વ્ય		Constable	E Collector	
Thomas Cornell  13 enjamin Underhill Calen Angevine  Ferris Cornell Sijah Purdy Funt  13 artholomew Griffen  Pounder							
Ferris Cornell sence & damage Lijah Purdy Funt Viewers  13artholomew Griffen pounder					Affectors		
13artholomew Griffen pounder		13enjamin 11 Calen Anges	nderhill ino		Overseers	of Highways	
13artholomew Griffen pounder		ferris Cornel	.1		sence & d	amage	
		Rijah Purdy	Tunn		View	vers	
		13artholome	v Griffen		pounder		
			,,	caleb		CLK	

William Popham missing 1793 William Popham Highway Master 1794 John cornell William Popham Overseers of the Poor 13artholomew Griffen William Popham 1795 Assessors Caleb Tompkins Thomas Cornell William Popham Overseers of the Poor Bartholomew Griffen Benjamin underhill 1796 Commissioners of Highway John cornell William Popham Bartholomew ciriffan Overscers of the Poor William Popham William Popham and Bartholomer Griffen as commissioners of the Poor sign an Indenture for a negro boy named primus. Anew Town Office John 13arker Commissioners of schools William Popham Caleb Tompkins Benjamin Underhill 1797 commissioners of Highway John Cornell William Popham 13 artholomen Griffon Overseers of the Voor William Popham Francis (ecor replaces William Popham 1798 as commissioner of Highway 12 aniel Merritt and Samuel Fisher

225

William Popham missing

are Overseers of the Poor

For fifteen year, next encuing the name of William Popham is affixed to but one Town Meeting record

"Special Town Meeting

26 April 1803

in the County of Westchester and state of New York Esquire, in pursuance of the directions contained in the ninth section of an Act of the Legislature of the state of New York Entitled an Act concerning slaves and servants passed the 8th day of April 1801 do hereby Certify to all whom it may concern that on Wednesday the 22d day of tecomber in the Year of our Lord 1802 a female child was born of sarah and teter slaves the property of the said William Popham, ... which said female child is called and known by the name of "Mary scofoild" and is to be 13 aptized by the name.

Given under my hand this 16th day of February 1803 W. Popham

I do Certify the above to be a true Copy of a Certificate delivered to me and entered of Record the 15th 12ay of March 1803

Caleb Tompking, Town Clerk "

Another record continues the story after a score of years.

", mary scofield

slave of William Popham under 4.5

25 April

Caleb Tompking

1822

R. M. Popham

12ecorded

25 April

1822

12. M. Popham "

Morris - Popham

The Wedding of Mary Morris and William Popham was work into a romantic tale of elopement wherein the marriage was said to have been solemnized in the presence of Washington and Army officers.

The antique chandelier in the dining room of the Popham Homestead was declared to be a gift from John Jay.

The say-so repeated again and again.

Records of the Reformed Butch Church of Albany, N. v. list among Marriages 1780-1789 the entry 4-1783 Oct. 19 William Papham (Popham) and Mary Morris "

1. Parton in his book " Life of Aaron Burn" relates

- of his new diquity as a householder was to give a temporary home to a friend who was in love, and had a prospect of marriage which it was necessary to conceal. That friend was the well-known major ropham, who was married at Colonel Burr's home"
- p. 658 "One of the first acts of hospitality

  13 upp ever performed was the entertainment

  of the late major and pres. 1° ophan at his house

  in Albany. "They were indeed, married in his house."

William Popham
19 Oct. 25 (ept.
1752 1847
Mary Morris
2 Aug. 28 Jan.
1763 1836
Married 19 October 1783

Gabriel Richard Popham	1 May	28 Aug
	1788	1838
Mary Lawrence Popham	11 NOV.	17 Feb.
	1784	1798
Sarah Élizabeth Popham	24 Aug.	5 Aug.
	1791	1882
William Sherbrooke Popham	9 May 1793	18 Tune
	1793	1885
John Popham	l Tan.	12 Sept.
	1 Tan. 1795	1837
Elizabeth Popham	25 10ec.	10 Oct.
	1797	1847
Twin Daughters	25 Mar.	25 Mar.
	25 Mar. 1798	26 Mar.
		1798
Mary Morrix Popham	11 Nov.	22 Apr.
		1802
Charles Wilker Popham	1799 13,Apr.	10 mar.
	1804	1847
Tulia Ludlow Popham	19 June	6 Tuly
	1806	1806

## Years Entangled

After a blackout of half a century the record of a long stretch of land lying along the East side of Post Road resumes, resumes with John Fisher. John Fisher of the Town of Greenburgh is in possession though when and from whom belongs to mystery.

1789 Indentures signed John N Fisher and John of Fisher mark mark mark mark mark mark related combine to establish location of 124 acros conveyed 22 April 1717 by Calab Heathcote.

Brief the review before the parcel fell claim to oblivion.

Caleb Heathcote

to

morer Taylor

22 April

1717 £ 124 124 acres 2.155

29 Sept.

1718 £ 140 124 acres \$ - 177

17 March

1721 £ 127 84 acres f. 348 Conathan Peasley

4 Dec.

1731 £ 245 84 acres # - 351

Bounds repeat quoted as described in the original Deed conched in terms of the Survey by Mr. A. Berrian.


1731 the record breaks.

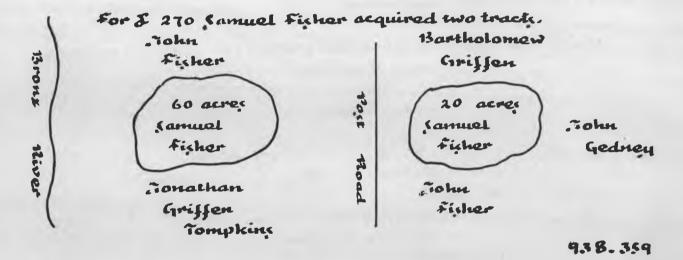
1789 the record begins anew.

Seventy-two years after caleb Heathcota signed the 1717 Deed denouement commences, continues piecemeal, concludes in 1817 acre for acre.

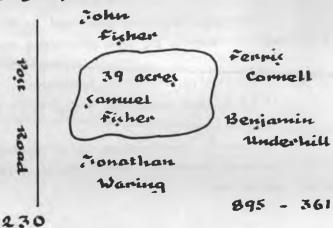
On 15 April 1789 told land in Scaredale to two of his sons William Fisher and Samuel Fisher.

For £ 135 William Fisher was granted 40 acres.





on 23 May 1792 famuel fisher bought 39 acres from his father John fisher for £ 270.



william fisher, yeoman, and his Wife Charity shortly after acquiring the forty acres from his Father mortgaged the same 25 July 1789 to Samuel 13enson, ir for & 40.

On 30 December 1791 William fisher took an I 86 purchase mortgage from jonathan Waring and Elizabeth his Wife.

In the interim between mortgages there is no change in bound names.

"13 EGINNING at the couthwest corner by the road and the land of 13 enjamin Underhill, from thence easterly by said Underhill's hand until it meets the other tract of said Underhill's land late the property of 13 enjamin Griffen, from thence northerly by said Underhill's land to the land of john fisher, the father of said William fisher, from thence westerly by said fishers land to the aforesaid road, from thence southerly by said road to the place of beginning, Containing forly acres."

Mig 13 - 509

Lijah Tompkins and Samuel Crawford witnessed cancellation of the mortgage by William Fisher 2 May 1793.

meanwhile (amuel fisher bought the adjoining 39 acres from John fisher 23 May 1792.

William fisher and his Wife Charity in 1792 declared of the 70wn of Greenburgh mortgage 12 acres in Scarsdale "lately purchased by William fisher of Samuel fisher and martha fisher his Wife."

Save for this record no mention elsewhere is made of this purchase which affixed to the 40 acres is conveyed unexplained by Fonathan Waring.

The mortgage need given 29 May to Susannah 12e Lancey of the Town of York is for £ 20. On 29 Tune she signed release to the 12 acres which the day before had been mortgaged to Thomas Carron of Scarsdale for £ 33.

The parcel

bounded on the west by the road or highway leading from white 1° lains to Kings bridge on the south by fonathan Waring and on the east by the land of 13 enjamin Underhill and ferris Cornell and to run a straight line from said Inderhill's and Cornell's lands to the before mentioned road being of equal distance from said Waring's line at each end so that it will include twelve aeres neither more nor less."

Mig = 68

The mortgage was paid off 13 Fannary Mig E - 87

when tonathan Waring acquired the 12 acres is not on record, but the plot is part and parcel of 52 acres conveyed by tonathan Waring and Elizabeth his Wife to 13 enjamin Maitland 1 May 1802.

A Carpenter by trade ionathan Waring used native trees to build the original long narrow house.

13enjamin Maitland added a new wing in 1815.



cabbages and Kings

need New York 26 April 1791 from nohn 1? 120 Lancey Esq. thirty three 120 unds ten Shillings in full for a 12 Lacton and Harness

Rich Harrison

2 33. 10. 0

This the horse drawn carriage in which John Peter toe Lancey rode into his future, a future bright with promise.

Thus began realization of his intention declared in a letter written in New York 18 Tanuary 1791 to his nephew Tack.

"I shall move to Mamaroneck the first of May next as I intend to build, and whenever I have finished my house I shall be able to offer you a bed ..."

13 ehind Nohn 12 eter De Lancey though scarcely forgotten lay a shattered career in the 13 ritish Army.

on his return to America in a letter dated 12hiladelphia 29 October 1790 he tells his nephew Tack Jurther details about the incident that forced him to quit the Old World after a twenty-four year stay and while still awaiting answer from the Ising.

"I arrived last thursday from Havre de Grace with your Aunt and little cousin Thomas James all in perfect health, and we intend going the latter part of this week to New York where I shall probably reside.

... since I wrote last to you I met mr. Chapman in London where I cane'd him very handsomely, he however instead of resenting it like a gentleman made his complaint to the adjutant general and I was ordered to be prosecuted

I therefore wished them a happy riddance of their lawkuit as I could not afford the expence of it and went to 13 russels in hopes of being employed by the Patriots but they would not make me a colonel, and I would not have them on any other terms

I therefore went to punkerque to look out for a ship for America, and when I heard a rumour of a spanish war I offered my services to sir George Yonge, but I found as I had mingled a little threat of going with the service of spain if they rejused, your father who heard of it begged for the sake of my family I would not go into any service against great 13 ritain

I am therefore come over here to farm cabbage planter and intend settling on an estate left me by my mother at scarsdale where your Aunt and I shall always be happy to see you."

iohn Peter De Lancey claimed his inheritance and put together his Estate securing title from other heirs.

Sușannah 13e Lancey	7 April 1791	£ 300	hot # 20 her share mamaroneck	.368
William Walton, Ar. 4 Others	6 May 1791	£ 320	Lok# 1+3 Mamaroneck	229-
Lewiz Johnston Ex. of	12 Aug. 1792		Lot # 2 South Winion Lot # 21 North Winicion	1532 35
Stephen 12e Lancey	23 Oct.	5 shillings	his share	71 _ 269
Anne Tones	22 May 1745	10 Shillings	her share	71 - 271
susannah 12e Lancey	15 12ec.	10 shillings	Land in Scaredale	159

family recount telk

"mr 13e Lancey (old the ground on which the City Hotel now stands and which was given him by his eldest Brother to purchase part of the farm at Mamaroneck called the Neck, the other part had been given him by his Mother + sister Susannah. All the family were remarkably fond of him."

The scale on which John Poter 12e Lancey farmed his estate is evidenced in various old handwritten records. Among his papers

is a Labor Agreement.

"Glasgow 14 February 1794. We hereby agree to serve capt De Lancey for One year in the Capacity of a Labourer upon the following terms—he agreeing to pay us seventy five Dollars per Annum + finding us in Boarding and Lodging Beggining our service upon Our Arrivall at New York: It being understood that our Passage Money boing six Guineas is to be deducted from our Years Wages.

13. Capt DeLanceys farm is about Thirty Miles from New York North America.

Tames Sandiland
Tames Harvie
Robert Forgusson
Tames Freeland, Tur
Tolu 13rown
Thomas Allan "

1)eeds of Sale show John Peter 1)e Lancey also operated his farm with Slave Labor.

rm wan slav	e Lawor.		
29 March 1793	Negro Girl Margaret or 19eq	<b>1</b> 30	Charity Purdy Jonathan Purdy Ex. of Joseph Purdy of White Plains
30 Tune 1795	Nogro 1304	£ 85	13enjamin 19ecker of Northfield 18ichmond County
7 Sept. 1796	Negro Man Simon	£100	Abraham Van Allen of Kinderhook Landing Columbia County
24 March 1797	Negro Slave 1°eterand his Mulatto Wife 13aby Sam	£180	Valentine Netter of New York City

A 1200d of Gift signed by John Peter 120 Lancey 15 April 1793 made the Slave Girl Margaret property of his Wife Elizabeth.

A tattered work sheet is the rough draft of an advertisement to reclaim a runaway slave. Simon or Sam, aged 30 years, ran away monday 19 April Deletions and corrections in the copy reveal intense agitation and determined effort to effect return and warn of prosecution of any who harbor the slave.

Sam was last seen "going toward the white plains" wearing "a blue cloth jacket and pantaloons, a new leather hat and a checked flannel shirt"

Thus runs the story of "Twenty dollars, easily obtain'd"

The pelancey Papers mingle mundane accounts and legal documents. Culled from the collection are examples of marked contrast.

W. John P. Se Laney

Jo Samuel Jones S.

Gret Engrifies Release from Stephen 21:10:0

gret Engrifiery De from Suramach 1:10:0

Gret Engrifiery De from Wortwellowet ali 1:10:0

gret Engrifiery Bond of Indomenty from Jame 0:12:0

April 29: 1791 cradit by Dask. — 3-0-0

April 29: the orbore Sum of these Sounds & twester

Millings of M. Dadancey 30 April 179 Samuel Jones

Mª Moner 13ill . Receipt 6:12:0

April 30th 1791

M. Somes B:14 Receipt 6:12:0

Yth May 1794 deed for Searsdale deed 5th Sept 1792

2 quit claims: ditto
& 12 0 0
11 0 9
:19:3

Although Ack of Attainder had been lifted and John Peter De Lancey had reclaimed Manor Lands he sought confirmation of Citizenship 12ights and 12rivileges.

The legal document regarding his case, a Personal Matter, is among "The 12e Lancey Papers" property of the Museum of the city of New York.

The decree given and signed by the Honorable Peter Tay Munro dispels all doubt.

As presented briefly in review

"John Peter De Lancey was born in the city of New York before the Revolutionary War. Previous to the Declaration of Independence he entered into the British Service in which he continued until the year One thousand seven hundred and eighty eight. At the declaration of Independence and at the peace of One thousand seven hundred and eighty three he resided in England. In One thousand seven hundred and ninety he returned to the State of New York, with the intention to reside here. He has resided here ever since. Previous to the War he acquired a freehold Estate exceeding one hundred Pounds in value within this State, which he has held ever since and holds

Query - Is he entitled to vote at Elections for Governor, Lioutenant Governor, Senators, Members of Assembly and Representatives for Congress?

Answer
"I have attentively considered this case.
The question is not a new one to my mind.

I am well aware that it may at first view very fairly occasion doubts and embarrasment to those who are not in the habit of examining Judicial questions and consequently cannot be presumed to be familiar and conversant with the principles upon which the question depends.

Asmr the Lancey is a freeholder to the value of One hundred Pounds, his right to vote depends only on the question whether he is a Citizen of the United States or a British subject.

134 the Declaration of Independence this State not only became severed from Great 13 ritain, but she became entitled to the service and allegiance of all persons born or holding property within it, whether they were then actually within the State, or without its Jurisdiction.


Consequently it did not depend upon the choice of the Individual Whether they would become citizens of this state or remain British Subjects. But in contemplation of Law the will of the majority bound the minority, and by the weclaration of Independence the Allegiance of each and every individual born or holding property here, (and therefore to be considered as a member of our (ociety) was transferred from the King of Great 13 ritain, to the people of this state, and such of thom as adhered to the enemies of this state, punishable, and some were actually punished for such, their adherance by the Confiscation or Attainder Act, which proceeded expressly on the principle that the persons thereby attainted had broken their allegiance to the state, though it was well known that some of them were in England on the fourth of July One thousand seven hundred and seventy six. And if it had depended upon the will of the Individuals they would doubtless then have chosen to have been considered as British subjects.

These principles are well known and are recognized in several acts of our Legislature. Thave mentioned them to evince the ground upon which my opinion rests. Thave formed it with deliberation and after due consideration of the subject.

Tam clearly and decidedly of opinion, that Mr. De Lancey is a Citizen of this State, and equally entitled with everyother Citizen to vote for Governor, Lieutenant Governor, Senators, Members of Assembly, Representatives in Congress and every other elective Offices.

New York 25th April 1800

17eter Jay Munro



John Peter Delancey

Receipted bilk that locate on a map of lower manhattan chart a walk in John Peter De Lancey footsteps. The trail winds amid skyscrapers. Not a trace remains save street names to give back the days when he frequented stores now listed only in old City Directories. Arranged in Jour order

1810	Frederick Garner Merchant Tailor	305	Vearl	Dutch Blue Coat with Gilt Buttons	•
1817	pavid Leavitt	135 /	Front	rea	24.98
1818	Sames and Bailey Merchants	25	South	ĩea	37.93
1794	Thomas Cadle	12 1	William	Chintz Lace Muslin	£15.10.7
1815	7.87. Garniss Brapers	99 1	William	Crape Gloves Leather Linnen 12ibbon	32.8.0
1794	Tohn Slidell	.56 1	13 roadway	candles moulds soap	1.10.0
1791	Richard Harrison Trunk & Harness Maker	1581	Fulton	Phaeton Harness	33 .10.0
1798	Michael Trappell	4.5 1	Vanderwater	Stockings 7 Pairs	1.4.6
1818	Lowis Hartman	423 1	Pearl	Butter 2 Firking	23.50

## Will of William Griffen

Quotations from the last Will and Testament of William Griffen dated 16 May 1790 and proved 18 April 1791 are testimonials

that substitute for unrecorded documents.

"... unto my loving wife Leah one Hundred Acres of Land Lying and being on the south part of the farm on which I reside beginning at the South West Corner at the land of John McFarling and running on the line between me and John 13 arker and as far as my said farm runs Easterly and then running Northerly on the Easterly part of my said farm as far as the Westerly line running thro my said farm parallel with the aforesaid Line will make the said one Hundred Acres and the House and all the buildings thereon. To have and to hold the same unto my said Wife for and during so long time as she shall remain my widow, she my said Wife permitting and suffering my four Daughters susannah, Hester, Sally and Betsy to dwell with her in the said House till they respectively receive their legacies

Item I give to my said Wife one third part of all the apples which may grow on the trees in my grafted Orchard on the East side of the 120ad until all my Daughters shall receive the Legacies herein after bequeathed to them

Item I give and devise to my son William all the rest of my Lands in scarsdale and lying to the North ward of the Land above devised to my said wife as aforesaid except the two fields lying and being in the West part of said Lands and on the road leading by Stephen Cornells

To have and to hold the same except as aforesaid unto my said son William his heirs and assigns forever he my said son permitting and suffering my said wife to take the one third part of the apples given to her as aforesaid

trem it is my Will and pleasure that in Case of the death or remarriage of my said wife, my said son William should have the said one hundred Acres and the house and all the 13uildings thereon given and bequeathed to my said wife aforesaid and I hereby in that case give and devise the same to my said son William

To have and to hold the same to my said son William his heirs and Assigns for ever he permitting my said four daughters respectively to dwell with him till they respectively receive their said legacies respectively

Item I give and device to my said son William my Salt Meadow on 124e Neck near 12aniel Haight's and a small piece of Salt Meadow in Mamoroneck To have and to hold the same and to my son William his heirs and assigns forever

Irem I give and bequeath to my said wife and to her heir, and assigns forever my riding horse and the side Saddle, six cows and Twenty Sheep

Item it is my will and pleasure that the said two fields above mentioned be sold by my Executors and I hereby authorize my said Executors and the survivors and survivor of them to sell the same and out of the monies arising therefrom I order them to pay my first debts and the residue of the said Monies I give and bequeath to my four tranglaters susannah, Hester, sally and 13 etcy to be equally divided between them

Frem I order and direct and hereby fully authorize my said Executors... to sell all my Lands and a piece of sale Moadow not before devised in Mamaroneck and the monies arising therefrom I give and bequeath in the following Manner to Wis Fifty pounds to my said wife one Hundred pounds to my Daughter Polly the Wife of Stephen Ward and the residue to my Daughters Susannah, Hester, Sally and 13ety to be equally divided between them

Then Egive and bequeath to my said wanghter volly and to her hoirs and Assigns for ever my silver Tankard

Then I give and bequeath all the household surniture of every kind and beds and bedding thereunto belonging to and amongst my said Wife and Daughters Susannah Hester and Sally and to their Heirs and Assigns sorever to be equally divided between them

Trem I further Order and direct that when the Monies shall be received on the several certificates I have against the public, the same shall be equally divided between my said Wife and my Daughters the said Polly Susannah Hester sally and Betsy to whom I give and bequeath the same

Item I order all the residue of my personal Estate of what kind or nature soever to be sold by my said Executors and the monies arising therefrom I give and bequeath to my four daughters susannah Hester Sally and 13 etsy to be equally divided between them

Item I do Will and order that the above mentioned real and personal Estate devised and bequeathed to my said wife as aforesaid be in full satisfaction and in 13ar in Lieu of her dower

and lastly I do hereby Nominate Constitute and appoint my said Wife Leah, my said son William and my son in Law Stephen Ward Executors

Will A - 233

The above was published and declared before Elijah Crawford, Gilbert 13arker and 12ichard Hatfield.

Philip Pell approved and allowed the entry of the Will presented by Elijah Crawford in the year 1791 designated "and of Independence the fifteenth".

## Corner Fields Kold

As directed by his Will the Executors of William Griffen sold land. Leah Griffen, William Griffen and Stephen Ward conveyed 37 34 acres to Hetty Griffen for £ 245 75h 6p on 9 February 1793.

"13eqining at the St corner of said premises by land of John Cornwel and William Griffen thence running northerly with the land of said Griffen till it comes to the land of 13enin Cornwell's which said distance is twenty eight chains forty four links thence westerly by said 13enin Cornwel's land thirteen chains eighty links to the road that leads from the White Plains to sar dale Friends Meeting house thence southerly along said road twenty chains ninely links to the land of John Cornwel aforesaid and from thence easterly along said Cornwel's land nineteen chains eighty eight links to the place of beginning."

13uildings and fences are mentioned. Susan Griffen and Richard Ward signed as Witnesses.

Richard Ward acknowledged the sale 5 October 1793 before Tionathan G. Tompkins. Leah Griffen acknowledged 24 12 ecember 1793. The 12 ead of sale was entered 19 August 1797 by Richard Hatfield, Clerk.

M - 131

134 the same recital William Griffen and Wife Hester of the City of New York on 2.5 October 1797 convey

"All that piece or parcel of land, situate, lying and being within the town of Scarsdale"

to Icaac Horton of the town of Scarsdale for £ 300.

William Griffen and Hetty Griffen signed in the presence of Tames Kent

moses 13arker Tsaac Cornell

The sale acknowledged 28 October 1797 was entered 20 Franciary 1798 by Isaac Sniffen, Clerk.

M - 166

mortgage Ridden Lands

At the end of Colonial 120ad lies the small burying ground where William Griffen reposes on his own acres among relatives and nearby neighbors. The sectuded setting emphasizes the simplicity of 18 Century years. Over crude field stones that mark early graves chiseled slabs, later set, tower.

Save for a few old records which include his last Will and Testament the story of William Griffen is told by others.

Vix dream for the future envisioned by bestowal of lands to his son collapsed, utterly collapsed. Before the end of the Century sales diminished his estate and mortgages held claim to remaining acres.

william Griffen Junior and his Wife Priscilla mortgaged land given him by his Father. The premises secured to susannah 12e Lancey of York 29 May 1792 are described

"13 EGINNING at the end of twenty rode, south of the northeast corner of said land and the southeast corner of the land of 13 enjamin Cornell, adjoining and laying on the west side of the road leading from White 12 lains to Mamaroneck, running northerly with said road to 13 enjamin Cornell's corner aforesaid thence westerly and northerly with the land of said Cornell to a road leading to the friend's Meeting House thence southerly with said road and otherwise as the said tract or parcel of land may run and to extend southerly so far unto the said tract or parcel of land, that a line setting off from the first mentioned bounds and running westerly or otherwise as the same may require to be run will include and contain eighty acres of land."

The mortgage for £ 200 was cancelled 20 suly 1795.

The 50 acres which William Griffen of Mamaroneck purchased from John Rhodes and Isaac Rhodes 9 May 1748 were also put under mortgage, mortgaged 21 August 1792 to Tonathan G. Tompkins.

The Deeds justaposed keynote stability and change alike within the half century.

Purchase Deed

"cetuate and lying in the manner of SCARSDEAL" "it being part of that one hundred accers which I bought of Caleb Heathcot "

"13 EGINNING at a Stake with stones about it, by the road, thence runing along said road nine chains to the corner of Richard Cornell land, thence runing round said Cornells land till it comes to the high way or road which leads to New Rachal, thence by said road untill it coms to a black oak tree marked, thence runing southerly as the sence now stands eleven chains to a stake with stones about it, thence easterly to a stake with stones about it at the road where it first began, containing within the above mentioned bounds fifty acers, neither more nor less."

G - 430

Mortgage Deed £ 150

"all that certain messuage ortenement piece or parcel of land situate, lying and being in the town of scarsdale"

"13 EGINNING at a stake with stones round it, by the road leading from White Plains to Mamaroneck and running up along said road nine chains to the corner of land now in the possession of 13 enjamin Cornell thance running round said Cornell's land until it comes to the road or highway that leads to New Kochelle, thence by and with said road leading to New Rochelle until it comes to a Black oak tree marked thence running coutheasterly to the stake with stones round it thence easterly to the stake with stones round it by the first mentioned road to the place of beginning. containing fifty acres be the same more or less."

Meg E - 103

A docket of Mortgages signed by William Griffen Sunior and his Wife Priscilla foreshadows ultimate downfall that hurked in the offing ~ complete surrender of Griffen title.

	susannah 10e Lancey of Town of York	X 200	80 acres	E_ 69	20 Auly 1795
	Jonathan G. Tompking of town of Scarsdale		50 acres	£_ 103	22 13 <i>0</i> c. 1794
23,Eeb. 1743	veter marcelis of Co. of Westchester	\$ 300	100 aeres	£. 195	14.77 uly 1795
	Andrew Me Gown of York Island	\$100	130 4 acres 4 rods		14,7uly 1745
2012ec. 1794	Anna Purdy Admry James Purdy	£ 153	130 4 aeres 4 rods	4 45	14.7aly 17 <b>9</b> 5
	13enjamin Griffen of Mamaroneck	£ 900	moiety 70 90 acres	257	
12 19ec. 1797	13enjamin Griffen,Esq of Town of Mamaronos		acrei 40 40 moiety	#_ .370	.3.71an. 1798
	cutor of Benjamin Griff rker Tunn and Gilbert G		ansferred	152	
	l Mortgage to cionathan			153	

Town meetings						
1793	179,3	7,4	9,5	9,6	9,7	9,8
Nohn 13 arker						
Supervisor	*	*	*	*	*	4
Commissioner Schook				*	*	*
Caleb Tompking						
Town Clerk	*	*	+	*	*	*
Assessor	*	*	*	*	*	*
Commissioner Schools					+	*
Tohn Gedney						
Assessor	*	*	*		1	
Thomas Cornell						
Accessor	*	*	*	*	*	*
13 enjamin Underhill						
commissioner Highways	*	*	*	4	*	*
Highway Maxter	*					
fence & Damage Viewer		4	*	*		
Noshua Secor						
Commissioner Highways	*					
Rijah Purdy Jung						
Commissioner Highways	*					
Overseer of the 1700r	*					
Fence & wamage Viewer	*					
Ferris Cornell						
Overseer of the 1200r	*					
fence & Damage Viewer	*			*		*
Commissioner Highways		*	*			
Highway Maxter			*			
Elijah Cudney						1912
Constable & Collector	*					
Caleb Angevina					-	
Highway Master	*					
Fenco & 12 amage Viewer		*	-	-01-		100
Accecon				*		
Commissioner Schook				*		
13 artholomew Griffen						
1ºounder	1	*	*	*	*	*
Overseer of the 1200r		*	*	*	*	
Fence & Damage Viewer	1		4	1	1	*

1794 John Cornell Commissioner Highways Highway Maxter William Popham Overseer of the Poor Highway Master Assessor Commissioner Highways Commissioner Schools 1795 Tionathan Varian Highway Master Overseer of the Road Mames fisher Constable & Collector 1796 Francis Secor Overseer of the Road Commissioner Highways 1797 sames secon Accessor Commissioner schook Jonathan Waring Overseer of the 120ad 13 enjamin Cornell Overseer of the 120ad William (muth Constable & Collector 1798 waniel merritt Overseer of the Poor samuel fisher Overceer of the Poor Monathan Carpenter Highway Master Enoch Tompking Highway Master 13 enjamin Townsend Constable & Collector

### Catch Tompkun

In 1795 Sonathan G. Tompkins and Sarah his Wife "for and in Consideration of Natural Love and affection" and "also for the better maintenance support livelihood and preferment of him the said Caleb Tompkins" signed a 19eed of gift.

Thereby they conveyed "All that certain messuage or tenement farm or tract of land situate lying and being in the Town of Scarsdale aforesaid and in the Town of Greenburgh in the County of Westchester."

That 12eed of 1795 Time 8 was not recorded until 13 12ecember 1877.

"13 eginning at a small locust tree standing by the road leading from White Plains to Kings 13 ridge and runs

- s westerly and southwesterly as the fence now stands
- e until it comes to the westermost of a pair of 13 arrs
- a thence westerly as the sence now stands
- r to a chestnut tree marked at the northeast corner
- s of a piece of woods thence westerly as the fence now stands
- d to a small White Oak tree marked
- a thence the same course as the sence stands
- 1 to a walnut tree marked standing in the edge of the meadow
- e thence westerly across the medow as the fence Stands to a stake and heap of stones thence continuing
- G the same course westerly a straight line across 13 rons River
- r to a small white oak bush or sapling marked standing
- e on the top of the hill near Trames Tompkins's land
- e thence the same course to a heap of stones
- n by James Tompkins's land thence Southerly a straight line
- b with said comes Tompkins's land to a heap of Stones
- 4 a little west of the Northwest corner
- r of 13enjamin Underhill's land thence down the hill
- g easterly a straight line with said Underhilk land
- h to a rock and stones on it by the edge of 13 ronx 12 iver

thence crossing the river and running northerly with the east bank of the same and with the land of James Varian to a large hemlock tree C at the northwest corner of said Varians land a thence easterly a straight line with said Varian's land as the fence now stands to a bunch of 120 gwood saplings on the top of a glade or ledge of rocks d at the northeast Corner of said Varian's ridge lot a so called thence the same Course a Straight line to the first mentioned road thence northerly e with said road to the locust tree the place of beginning.

Containing one hundred and ten acres be the same more or less within the before mentioned bounds. Together with all and singular Houses out houses barns Stables Gardens lands medows pastures feedings trees woods underwoods waters water courses profits advantages hereditaments appurtenances whatsoever to the said messuage or tenement farm or tract of land belonging."

943-168

The original Deeds whereby Caleb Tompkins added to his holdings both in Scarsdale and Greenburgh during the next «core year were all recorded 13 December 1877.

James Tompkins

+ wife Elizabeth of Greenburgh

caleb Tompking

of scarsdale

15 Nov.

1797 & 96 11 sh 12/2 ac.

943 - 151

Greenburgh

Jonathan G. Tompkins

of scaredale

Caleb Tompkins

of scarsdale

21 Tan.

1808 One Pollar 4 ac.

943-164

scarsdale

Monathan G. Tompkins

of (caridale

Caleb Tompking

of Scarsdale

19 April

\$ 250

16 ac. Scaredale 943 - 161

Jonathan G. Tompkins

of scarsdale

Caleb Tompking

of scarsdale

25 Feb.

1814 < 10 000 180 ac estimate

943-157

scarsdale + Greenburgh

Transient as are the chosen bounds that describe scarsdale plots

yet they link to both earlier and later records.

"Boginning at a Stake Standing by the road leading from White Plains to New York on the west side of said road and running westerly a Straight line to a small crooked apple tree standing in the hollow from thence nearly the same course a Straight line to the end of a Stone wall thence a little more Southerly by and with said wall to the said Caleb Tompkins's land to a point thence easterly by and with said Caleb Tompkins's land as his line runs to the aforesaid road thence Northerly by and with said road to the place of beginning Containing four acres more or less."

943-165

"13 eginning at a bunch of dogwood sprouts on the top of the rocks in the Northwest corner of said tract or piece of land and the northeast corner of sonathan and sames Varians land and adjoining the said Caleb Tompkins orchard thence running southerly a straight line to a large Chestnut tree as the sence now stands thence running southeasterly with said Varians land as the sence now stands a straight line to the road thence Northerly with the road to the lands of said Caleb Tompkins thence westerly with said Caleb Tompkins thence westerly with said Caleb Tompkins lands to the first mentioned bounds or place of beginning Containing sixteen acres be the same more or less."

943 - 162

The bounds of the hundred acres given Jonathan G. Tompking by Jonathan Griffen are included in the description of the homestead farm conveyed to Caleb Tompking in 1814 by his Father.

"13 equinning at the Northeast Corner by the road leading from White 12 lains to East chester and adjoining the lands of Samuel Fisher thence running westerly with the lands of said Fisher as the sence now stands to 13 roux River

thence Northerly with the east Bank of said River partly with the lands of said Samuel Fisher and partly by the lands of Tames Fisher until it comes opposite to Monmouth Harts line on the west side of said river thence Crossing said river and running by and with said Moumouth Harts land northwesterly as the sence now stands to the Northeast Corner thence Southwesterly and Southerly with said Monmouth Hart land as the sence now stands to lands of Caleb Tompkins thence easterly with said Caleb Tompkins's Land as the fence now stands until it comes to the before mentioned road thence Northerty with said road to the place of Beginning. Containing by Estimation One hundred and Eighty acres be the same more or less within the said bounds." 943- 157

# Nathaniel Brown of Nehemiah Brown

On 26 June 1795 William Griffen, Jr. and his Wife Priscilla of the Town of Scarsdale conveyed a certain part of the farm occupied formerly by William Griffen. For & 889 15 sh 9 pence they sold two separate parcels divided by Mamaroneck Road to Samuel Titus of the Township of Greenwich County of fairfield.

The tract on the Easterly side of the road "beginning at the couthermost corner of said land at a large stone and at the corner of Abraham Barker land adjoining said road and running North easterly with the land of said 13 arker in part and partly with land belonging to the family by the name of Delancey forty four chains and fifty nine links to a heap of stones thence northwesterly with said welanceys Land twelve chains and fifty nine links to a heap of stones and so other land of said Griffen thence southwesterly with said Griffens other land forty two chains and eighty links to a heap of stones and the Road aforesaid thence along the easterly side of said 120ad twelve chains and fifty nine links to the place of beginning within said bounds fifty four acres one 1200d + thirty nine 120dx

the other piece of land lays on the westerly side of said Road and is 13 ounded beginning by said Road directly opposite the first mentioned large stone and bounds of the first piece of land and at the corner of said Abraham 13 arkers land running along said 13 arkers lands twenty six chains and fifty links to the land of John Me Farlin as the fence now stands thence with said Mc Farlins land twelve Chains and fifty links Thence along said Mc Farlins land twelve Chains to a white Oak sapling marked to land this day sold to John Cornell thence north eighteen degrees East, along said Cornells land

five chains and seventy eight links to the north end of a stone wall thence north twelve and three quarter degrees west, nine chains and eighty six links to a white Oak stump standing on the west side of the brook and to other land of said Griffen thence easterly along said Criffens other land four chains and fifty three links to the west end of a stone wall thence sixteen chains and thirty links to the east end of said stone wall thence southerly three chains and fifty eight links to a stake and stones thence easterly ten chains and twenty two links to the 120ad aforesaid and to a stake and stones thence along the westerly side of said stoad fifteen chains and forty links to the place of beginning containing within said bounds seventy one acres two 1200ds, and twelve rods "284. 48

The Indenture specifies gardens, orchards, stable yards, backsides, ways, paths, passages, houses, out houses, cottages, hereditaments and appurtenances.

A final restriction in the 10ced is cited.

"Excepting and reserving at the same time
a square of land containing one quarter of an acre
for burying ground where William Griffen deceased
is interred for the purpose of Interring the deceased
hereafter of the family of said William Griffen deceased
and others and also a privilege of going to and from
the same through the lands hereby conveyed
to bury the dead and to fence and enclose the same
without any unnecessary waste in said land
being omitted."

13 ang. Griffen and Zinn Sniffen signed as witnesses.

William Griffen Junior and Priscilla Griffen acknowledged the sale the same day before Jonathan G. Tompkins first Judge of the Court of Common Pleas.

The need was recorded 6 October 1854.

The record whereby samuel Titus sold or transferred title is missing ~ the only broken link in the chain of ownership.

This waniel Merritt and his wife Rebecca who transfer the property by two separate Indentures dated respectively 7 wecomber 1795 and 9 April 1799.

In 1745 the Grantors described as residing in the Town of Harrison convey and release unto Nathaniel 13rown of the Town of North Castle

"--- that moiety or half part of all that certain messuage and farm of land being in the Town of Scarsdale which the road leading from the White Mains to Mamaroneck runs the land intended to be conveyed being in two piecos ..."

The consideration quoted is 2850 1554 9 pence.

283 - 550

130th Grantor and Grantee in 1799 locate in the Town of Scarsdale when Nathaniel 13rown is granted "All that moiety or undivided half part of a certain messuage..."

The recital of bounds in the Deeds given Nathaniel 13 rown follows with but slight change in phraseology but no change in meaning the Deed given to Samuel Titus by William Griffen Junior and his Wife Priscilla.

Bloomer's Co., 26 Feb., 1759 (New York Mil. Rec.). Then said to be 24 years old (he should have been 27). Bought 200 acres, Lot 4, part of Farm 76, 18 Sept., 1771. In 1772 Joseph Merritt-gave a deed to Roger Morris. He sold 200 acres at Rye to Ebenezer Boyd for £1200, 10 Feb., 1781, and sold him 204 acres in Fredericksburgh, Dutchess County, for £220, 15 Feb., 1781. Recorded Feb., 1784. Joseph Merritt of Capt. Brinkerhoff's Company, 2d Regiment of Dutchess County, had not signed the Association for Rebellion, 15 Aug., 1775. Made his Will 26 April, 1782. Proved 1 Nov., 1783 (New York, Lib. 36, p. 182). Left his wife Ruth the use of his estate for herself and minor children; to daughter Ann £60; residue to be divided among children Nehemiah, Daniel, Jotham, John and Lot. Executors, wife, Samuel Brown and Joseph Carpenter. His wife made her Will 18 Oct., 1809. Proved 22 May, 1822 (White Plains, Lib. T, p. 295). Children:

| Thildren | Thildren

farly School Days

The last bell has long since sounded at scarsdale's first school. Yet its echoes reverberate, intone a story.

in the record of that historic Town Meeting of 1783 held "att the House of Tonathan Griffen Near the usal Place of Holding Said meetings". In 1784 the opening entry reverses "att the Schoolhouse in said Manner Near Capt. Tonathan Griffens".

Honce year after year repeats "att the School house the usual place of holding town meetings". Records survive substantiate and verify rown history written within its walk.

In 1796 Commissioners of Schools are included among established Town Offices.

5 April 1796

Tohn Barker William Popham Caleb Angevine

4 April 1797

John Barker Caleb Tompkins James Secon

3 April 1798

John Barker
Caleb Tompking
James Secon

2 April 1799

Caleb Tompking Tames Secon Elijah Cudney

Noticeable by omission in records of early 1800 are failures to mention the place of holding Town Meetings. Whether neglect or circumstance or belief "it goes without saying" is but conjecture.

Vaque unto lacking the School Story of earliest years. When the School was moved down the steep hill to location along Post Road is no longer known. Yet long survived memory of its fate ~ told years after, reported as history that first School House burned and was rebuilt in 1809.


The minutes 1807 - 1818 resume with "at the School house the usual place of holding town meetings".

The school styled as the scarsdale Academy achieved prominence. Under quidance of 18er. George 12 onovan a graduate of Trinity College, Dublin, who came to scarsdale in 1802 the scope of the school curriculum was enlarged to include ancient languages. Varents in New York were induced to send children to board in the Town and attend the public School.

Once the scarsdale Academy

The sketch of the old building converted into a dwelling was made in 1892 by John Mc Nulty father of Hatty Dobbs.





Students attending Scarsdale Academy boarded at the home of Nev. George Donovan located near by.

### Tompking to Donovan

Forçaking not it yosterdays the old house next the roadside bows to the present as number 1209 Post Road. Antique, genuine and authentic the charm with which it glints each new day.

rumor persists that the oldest part, the half home section, was built at the turn of the century, 1799, built by George Washington Tompkins.

Tiune 20, 1800 George W. Tompking and Wife Charity of Scarsdale mortgaged 80 acres to Andrew Mc Gowan of the City of New York. The 10eed given records early history,

history soon to disappear.

"ALL that tract or parcel of land, situate in the town of searsdale at the northeast corner of James Fisher's land at the end of a stone ditch by the road leading from Kings Bridge, to White Plains, and runs northerly by and with said road seven chains and eighty four links to a stake with stones round it at the corner of Elizabeth Townsend's garden thence north fifty four and a half degrees west thirteen chains and thirty five links to a heap of stones thence north twenty three and an half degrees east thirteen chains and twenty three and one third links to a heap of stones thence north fifty four and an half degrees west twenty six chains and twenty nine links to a stake with stones round it near the bank of 13 roux river thence south westerly by and with said 12iver to a stake and stones by the land of said fisher thence south easterly a straight line by and with said fishers land to the place of beginning Containing eighty acres be the same more or less. " mig G - 181

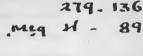
The mortgage for & 250 was proved 8 Time 1802 before Caleb Tompkins one of the Tudges of the Court of Common Pleas.

On St. 12 trick's 12 ay 1802 George Washington Tompkins and Wife Charity sold 100 acres and 28 rods for & 4,500 to George 12 onovan of White 12 lains lately come from Ireland. The sale included the plot of 80 acres and 10 acres adjoining in Scarsdale and 10 acres in Greenburgh.

George 12 onovan and Mary 12 onovan his Wife mortgaged the farm to 13 enjamin Maitland of Scaredale 4 May 1803 for \$4000. Word for word the Mortgage 12 oed repeate the bounds of the 80

acre parcel as described in the Deed of Sale.

"One piece loginning at the northeast corner of Tames Fishers land at the end of a stone ditch by the 120st Road leading to white 12 lains, then northerly with the said road seven chains and eighty four links to a stake and stones at the corner of Redict Townsends garden, thence north fifty four and a half degrees west thirteen chains and thirty five links to a heap of stones, thence north twenty three and a half degrees east thirteen chains and twenty three and one third links to a heap of stones, thence north fifty four and a half degree, west twenty six chains and twenty nine links to a stake with stones round it near the bank of 13 ronx 12 iver, thence coushwesterly by and with said River to a stake and stones by the land of said Fisher, thence south easterly a straight line by and with said Fishers land to the place of beginning. Containing eighty acres."





Ten acre parcel in Scarsdale

"One other piece beginning at the southeast corner of said Townsends old house and runs with the said house to the northeast corner of the same, thence along the foundation to the northeast corner of that part of said house lately pulled down, thence to a plumb tree standing in the stone wall, thence westerly with said Townsends land to a heap of stones, thence more westerly to a small high white oak stump, thence northwesterly with said Townsends land to a heap of stones and stake, thence by and with the land of Enoch Tompking as the fence now stands to the aforesaid road leading to white Plank, thence southerly by and with said road to the place of beginning. Containing ten acres be the same more or less."

" one other piece to the northeast corner of the same thence along the foundation to the northeast corner of that part of said house lately pulled down thence to a plumb tree standing in the stone wall thence westerly with said Townsends land to a heap of stones thence more westerly to a small white ash stump thence northwesterly with said Townsends land to a heap of stones and sticks thence by and with the land Of Enoch Tompkins as the fence now stands to the place of boginning. Containing sen acres be the same more or less." mig 11 - 89

279-136

"One other piece lying on the west side of 13 ronx 12 iver:
13 equating at the couthwest corner by the land
of Monmouth Hart and runs northerly as the fence
now stands to a heap of stones, thence south
fifty one degrees east seven chains and thirty four links
a straight line to 13 ronx 12 iver, thence southwardly
by and with said river thirteen chains and twenty three links
to a heap of stones by said Harts land, thence north
twenty seven degrees west by and with said Harts land
eleven chains to the place of beginning. Containing
ten acres and twenty eight rods, be the same more or less."

#### 13e It Remembered

A shimmering trail across manya year leads to "wayside" the beloved landmark that typifies scarsdale.

And the name "Wayside" comes back in echo V.a.r.i.a.n for the old farmhouse standing beside the Post Road was long the property of James Varian and his descendants ~ Varian for nearly a century.

Entry of the Varian name in Scardale annak breaks tradition identified neither to Scardale from Mamaroneck nor to Scardale from Eastchester with tension rising in the City James Varian left New York, sought Security in Scardale.

A Mortgage Deed only 27 April 1764 confirms Varian purchase of the farm late of Thomas Hadden

"BEGINNING at a certain stump standing by the road with a heap of stones about it a few rods to the southward of the house on the premises from thence running westerly with the land of vene Devou until it comes to a red oak tree by 13 runker 12 iver to a spruce staddle standing close to the said tree & from thence running northerly by and with the said River until it comes to a certain stake standing close to the edge of the bank of the said river with a heap of stones about it which is the bound mark between the said premises E the land of Thomas Vail from thence running easterly by & with the land of the said Thomas vail until it comes to the land of John Fisher & from thence running southwardly by and with the land of the said John fisher runing eastward by & with the land of the said Tohn Fisher until it comes to the road & from thence runing southward by 8 with the said road until it comes to the first mig A - 155 mentioned bounds "

names Varian and his Wife Deborah signed setting over the land within the recited bounds one hundred and fifty acres more or less in the manor of Scarsdale to David Marstersen, Marriner of the City of New York. The Mortgage Deed securing the loan of £ 400 was entered on record 8 nune 1764.

The forebears of Tames Varian trace to an old distinguished family usually said to be Huguenot from Holland.

His Father Isaac Varian listed in early City records of Old Slip Market came to America by 1720. He engaged in his trade a 13utcher and his name is declared in the market 13ook "the oldest now known in the profession".

## Isaac Varian

and

### Rlizabeth 12e Vouw

	married	12 August 1732
roseph	24 Feb.	
	1733	
, Tames	10 Tan.	11 10ec.
	1734	1800
Richard	25 Dec.	20 Dec.
	1736	1822
Michael	9 Dec.	
	1738	1825
Tsaac	8 10ec.	29 May
	1740	1800

Elizabeth 12e Vouw ~ Daughter of 12aniel 12e Voe and Margaret Colyer

## James Varian

10 Jan.

11 1000.

1734

1800

Deborah Dibble

12 April

1823

Married 25 February 1759

Elizabeth	5 Dec.	d. young
	1760	•••
Tonathan	13 Nov.	14 Feb.
	13 Nov. 1763	14 Feb. 1824
James	22 Nov.	26 10ec.
	22 Nov. 1765	26 10ec. 1841
Michael	31 Dec.	14 Aug.
	31 Dec.	14 Aug. 1816
Deborah	8 April	14 Aug.
	8 April 1770	14 Aug. 1816
Toceph	27 May	4 Sept.
	27 May 1773	4 Sept. 1828
Ichabod	26 Sept.	20 Sept.
	26 Sept. 1775	20 (sept.

Deborah Dibble

from Connecticut

, michael Varian

9 Dec.

1738

182

Cornelia Harren

1 Mar.

1741

married 27 february 1772

Tiacob Harren

Michael

Tames

Numbered one of three families supporting the Patriot cause the brothers Tames and Michael with zeal and ardor wrote the name Varian into Scarsdale history.

Michael Varian

remembered for courage in his role with Samuel Crawford Seconding ratification of the Westaration of Independence Tames Varian

honored for his role as Soldier followed in selected entries,

excerpt from official records

"A company of nineteen men assembled at the White Plains and constituted themselves a Company of Minutemen, electing James Varian to be their Captain"

"Captain James Varian was a member of the first County Committee appointed in May 1775"

"and First Lieutenant of the Scarsdale, White Plains and Brown Point Company"

"Captain Varian and his eighteen companions \_\_\_ regarded as one of the Companies of Minute-men of which Colonel Brake's Regiment was subsequently composed "

Commissary "appointed member of group to drive horses, cows, sheep and cattle to interior part of County"

The 13attle of White 17lains impending build up and advance of enemy forces forced the family to flee to Connecticut. Danger, depredation, ascault coupled with untoward circumstance coused them to remain throughout the conflict. Tames Varian corely stricken suffered paralysis. His broken health was attributed to exposures endured in army service.

At war's end the Varian family made return to scarsdale and occupied the abandoned farmstead.

sears of War ~

a sabre cut in the door, bullets lodged in shingles revive the legendary tale of repeated of the Cow and the 13ible hidden in the cellar to escape marauders when the house stood in the midst of the Neutral Ground preyto cowboy and Skinner.

The tale handed down in family love is retold a century later by William  $\Delta$ . Varian of Kingsbridge. As published in the New York

"Evening Post" of December 6, 1879

of westchester County, N.Y. the fortunate lot of which was to be preserved uninjured through the war of the Revolution by being buried in the cellar of their dwelling house, the old residence in the town of scarsdale, near the former Morris or Popham estate, still standing and occupied by a Varian this farm house escaped both the torch and the pillage, and the dark cellar at the dawn of peace true to its trust, delivered the venerable volume as good as over, to be the household companion of subsequent generations, whose names are registered therein.

This ancient English Bible is a large folio, with thick embossed lids, sitted originally to clasps, and bears the date 1715 on its title page, but not the name of the place where it was printed.

Strangely, too, the illustrative pictures of which there are several, are explained in the Dutch language."

The treasured Bible and the last Will and Testament of James Varian remain in testimony of his avowed, abiding faith.

With words conched in the customary pattern and style of the Time

"first of all I give and recomind my soul in the hands of Almighty God that gave it and my body I recommend to the Earth to be buried in decent Christian burial --- nothing doubting but at the General recurrection I shall receive the same again by the mighty 10 wer of God"

Next disposing of his worldly Estate with directives that follow "I give, demise and bequeath" he shapes years to come. "first I order that all my just debts be paid out of my personal Estate

After which I give unto my beloved wife treborah Varian the Equal half of my personal Estate ... and the one equal half of all my landed Estate so long as she remains my Widow after her marriage or Decease to go to my two sons ~ Tonathan Varian and James Varian Jun"

likewise I give unto the said Tonathan Varian and Tames Varian Tunt all the remainder of my estate real and personal Equally between them with the paying the Several Legacies herein after mentioned that is to say

unto my son Michael Varian

the sum of two Hundred pounds

unto my Daughter Deborah Tompkins

the cum of eventy five pound

to my son Toseph Varian

the sum of two Hundred pounds

to my Son Ichabod Varian

the cum of twenty five pounds

all which Legacies I order to be paid by my Executors within the Time of one year after my wifes Marriage or Decease

I constitute make and ordain for my Executors
... my Wife 1925 orah Varian and my two sons ...
Sonathan Varian and Sames Varian 32
Will C. 6

Tames Varian so long an invalid acknowledged himself to be of perfect mind and memory when he signed his Will 10 December 1797 in the presence of three subscribers Tonathan Waring, John Thomas and James Willis.

Tames Varian, patriarch, lived on into the new century, died 11 1recember 1800. Not until 26 June 1801 was the written Instrument he had signed presented to sam! Youngs for probate by his nearby neighbor Jonathan Waring.

### under the Quaker Regime

Quaker dominance that marks Scarsdale history of Manor Days continued throughout the 17 hundreds and hold sway within the new century until the schism in 1828.

Strict adherence to "testimony against war" marks the role of the Qualter during Revolutionary days. Thereby a counter tale belongs to war scarred years.

Original Records of Mamaroneck Preparative Meeting date from 6 day of 3 mo 1777 after liberty to record meetings was granted by Yearly meeting.

A Calendar framework structured the meetings month by month and the pattern usually repeated year following year.

1 Quaries

2 Clark

Z

4 Quaries

5 Treasurer School Trustees Poor

6 Oversaers

7 Queries

ġ

9 Elders

10 Queries

1

12 Care of meeting House Funerals Vital Records

Old historic hand written volumes in the Haviland Records Collection kept at Headquarters of the Religious Society of Friends, 15 Rutherford Place, New York City, return bygone times.

Selected entries from the Minutes present Scandale Quakars of yesterypar in their own words.

6 day 7521 OM E " why friends cannot take an Affirmation prescribed by the Convention of the state of New York" 4M6 1777 3 day Quary 17 - Aniwar " clear of Importing, Buying, selling or otherwise disposing of them so that they are kept in Slavery + we think some degree of moderation is used by those who have them " 10th mo 2 1777 Quary 17. Answer " we think we are Clear of Importing, buy, celling or otherwise disposing of them so they are kept in slavery but we fear that there is a Neglect with respect to the proper Instruction of them that are Young" 11th Mo 6th 1777 "Tohn Cornell + Ebenezer Haviland are appointed to Employ a Carpenter to make some alteration in the Winter Room of this Meeting House, and make it more comfortable against the knowing Winter 4 when the expence is known it to this meeting " 12th mo 4th 1777 " Fbenezer Haviland informs this Meeting that the expence of what was done to the meeting House is 4/ which was now Collected and Paid " 4th mo 2nd 1778 2 - Answer Query " Not altogether clear of sleeping and some care taken Clear of chewing to bacco as far as we know" mo Tth 1778 " No 13 usiness " 6th no 3d 1779 " No 13ucinece" 4 Mo 5th 1781 Query 6. Answer " some not so plain as could be desired and some Advice given "

their promises and paying their just debts "

"we believe friends are pretty carefull in performing

Query 18. Answer

3rd of 4th Mo 1783

"A manumission signed by John farris
setting free all the plagroes now in his possession
was now read, and he having sent a condemnation
for his not setting them free, before, and
also requesting that friends will pass his conduct
therein and receive him into membership again ..."

2 of 12 mo 1784

Query 9 - Answer

"it appears that some of our members have purchased Consiscented land, which comeing weightily under consideration, it appeared to be the united sence of this meety, that the purchaseing of lands under that situation is inconsistent with our restimony against the support of war, and such lands can be considered no loss than the spoils of war

26th 1st month 1785

"The Ground Belonging to this Meeting and West Chester Meeting is now laying open to the Street .... wirest said Lots of Land to be fenced in, and Appoint Stephan Cornell Foseph Griffen Fames Mott Fosiah Quinby and John Ferris to see that said work is done and take an Account of the Expance and Report"

9 of 10 Month 1790

"clear of Negroes as slaves as far as Appears,

Except one friend heretofore mentioned having some
in service that is not freed, which is under care,
also some Care taken to Instruct the Youth in School Learning"

"A bill of the Expence of fencing the burying ground at Mamaroneck was handed to this meeting which amounts to 2 14.12.00"

"Also an account of the Expance of Repairing the fence round the Lott belonging to this Meating house which amounts to & 4.4.6 and 12 obsert Mott is appointed to open Subscriptions for the same."

7th day of 7th month 1791

" clear of magraes as slaves and some care taken to instruct their Youth in school learning"

5th day of 1 month 1792

" No degrees held in clavery among us and some care is extended roward their youth in giving them (chool Learning"

25 th

"This meeting taking into Consideration the necessity of the botter accomidation on account of fiar, and thinks it right to have a stove and 13 enjamin Cornel and 13 artholomew Griffen are Appointed to that service and Report the Expence when Completed "

6th of 12, MO 1792

"13 prijamin Cornal and 13 artholomew Griffon now Report they have attended to their appointment and have Procuard a stove the Expance of the Stove and some repair at the meeting house Amount to I 9.6.6 and 13 enjamin Cornel and 13 artholmer Griffan are appointed to open a subscription to rais the Money for the stove and other 12epairs and pay to where due "

" Benjamin Cornall now Report the Money for the stove is raised and paid where directed and informs he has 1.5.5 in his hands belonging to this meeting, and friends taking into consideration the Usefulness of a Treasurer for this meeting, and appoints Stephen Cornell to that Service and Benjamin Cornell is desired to pay to the Treasuer the Money that is in his hands belonging to this Meeting "

thof 3 me 1793

" Benjamin Cornell reports the Money paid to the treasuer as desired"

7th of 4th ma 1793

A Request Subscribed by Samuel and Martha Fisher for the admission of their three children

Amy John and tether into mambarship being read is directed to the mo meeting"

6th of 12 mo 1793

"repairs to fence and gate & 12.17.1

5th of 11 Mo 1795

"Committee for building a Stable report that Service performed Expense 63.7.1 Toshua Fowler appointed to Collect the Wantage 5.7.1 + pay Committee"

6 of 7 mo 1797

Quany 10 - Answer

"Clear of being Concerned in Negroes as Staves
as far as appears and a Good dagree of Care prevails
to School Learn Children that are under our Care."

3rd of 12 Me 1799

"The Committee to Repair and alter manaroneck meeting house Reports they have attended to the appointment and made the plecessary alteration and there is yet 29.19.2 Wanting to pay for the Same Preparative Meetings proportion 19.19.10 to Stephan Cornell Giles Seaman Toshua Fowler to collect"

4 of 9 Moth 1800

This meeting is informed that Stephen Griffin proposes, Marriage with a friend belonging to Shapaques monthly meeting and Requests a few lines for that purpose which is directed to the monthly meeting"

12 mo 3d

"Appointed to attend funerals

Tames Carponter

Richard Burling

Tonathan Carponter

Tonah Quinby

Tonah Quinby

Samos Griffen Samuel Titus Sam<sup>L</sup>Carpenter Benjamin Havitand Tohn Griffon Tunk Samuel Wood Ebonezer Haviland Tohn Ferris

1 of 9 mo 1803

"This Meeting is informed in writing that The T. Cornell and Amy Fisher propose laying their intentions of marriage before the next monthly meeting which information is directed to the monthly meeting"

25th of 10 mo 1804

"Overcoare inform that papeath Valmer hath married one not a member by the assistance of an hirling Priest which information is directed to the monthly meeting"

```
3rd of 10th mo 1805
           " < 30. for making fires, care of meeting house
           and blinds to wast windows "
6 of 11.Mo
           " Samuel Licher proposes to send son Lesse
           to said Boarding School "
   of 5th ma 1807
           " report a 1200f will be needed and small 12epairs $100,
           William H. Cornell Jam! Schureman Noah Tomking
           to raise money "
           "Request from Noah Tomkins and wife for the admission
           of their Children in membership with us
           which is directed to the me meeting
The 4th Mo 1808
           " Honry Griffen requests membership"
           " Hanry Griffen
             Mary Cornell
           intention of marriage "
 of 1mo
           "George Willets hath marryed one not a member
           in Society which information is directed
           to the monthly Meeting "
4th of 4th mo 1811
           " requests by Willett Secon and John Cornell to join meeting"
           ". John Fisher appointed to collect for next Quarterly Meeting"
5th of 12th mo 1811
           " Care of house + grounds
                                         $ 22.
             house + stables
                                           15.
           Richard Carpenter
                                 Samuel Willitts
           to take subscriptions for
                                         $ 37.
6th of 8 mo
           "Expense of foncing our Burying ground at Mamaroneck
           raised + paid - is surplus
ad of 6 mo
           1813
            (1000. for Yearly meeting (18.60 mamaroneck quota
7th of 10th mo 1813
           "3.17.2 to Treasurer & 60 raised for 63.17.2 for building
           horse shed "
```

278

2nd of 12 mo 1813

"request of Isaac secon son of James secon for admission into membership"

2d of 6th MO 1814

"Bartholoman Ciriffen informed this meeting ne Expected to remove to the Nine partners and wished a few lines by way of Certificate for himself and wife directed to that meeting"

28 of Tth MO 1814

proposal of marriage Foseph Carpenter Margaret W. Cornell

10th MO 1814

proposal of marriage Isaac Secon Ann Willats

5th of 3d mo 1817

proposal of marriage Thomas T. Cornell Gulialma Wood

4th of 12th month 1817

"care of meeting house
31.17.3 includes a new Board fence along the Road apples in the yard sold 28 leaves 23.17.6
Tasse Fisher Toseph Carpenter to collect"

William H. Cornell John Schureman to have care of meeting house for ensuing year "3" of 12 Mo 1818

"care of meeting house 2250
Tasse Licher Baniel Griffen to collect

Tohn Schureman William H. Cornell

care of meeting and making fires for ensuing year "

[1th of 1<sup>st</sup> mo 1819

5 22.50 raised

2<sup>nd</sup> of 12 mo 1819

proposal of Marriage Samuel S. Cornell hannah Carponter

6th of 4 mo 1820 " Quarterly collection paid 13 anadiet Carpantar to collect for ensuing year" 6th of 7th "Purchase monthly meeting appoints Hanry Griffen + Richard Carpenter Overcook for the turning year " 27 of 7 mo 1820 "Samuel Cornell gone out in marriage with one not in membership " 6th of 9th mo 1821 Epistle from London 12 mo 1821 John Schureman William H. Cornell to care for meeting house + yard for ensuing year 5th of 9th mo 1822 Quota : 89 80 190. for Yearly Meeting ₹ 49.40 Purchase 24.70 Maman 24.70 West Chester

"This meeting Informed that Faceb Willetts has removed with his family within the varge of Cromolbow Monthly Meeting and requests our Certificate directed to that Monthly Meeting"

2 of 12 Mo 1824

care of house and yard & 16.12 and repairs \$ 40.

28th of 7 MO 1825

proposal of Marriage Daniel Griffen Anna Cornell

1st of 3 Mo 1827

"friends who were named to make some repairs to this house \_\_\_ on taking a view \_\_\_ the siding appeared so poor as to induce them to think it was necessary that new siding should be put on."

1st of 2 Mo 1828

"The committee appointed to procure a stove for this house have attended to their appointment and report the cost is \$49.19 to which the "reasurer is requested to pay"

1781	Canais Commell				
	rerric Cornell Richard Cornell				
	John Cornel				
	Edward Burling				
	Jamas Mott				
	Toku Alsop				
	George Embrae				
	Stephan Cornel		Tri	and,	
	Tames fowler		listed w	han	Greet
	Corial Hunt		the test		
1782	Total prose		Appo	inte	d
	Benjamin Cornell		to A	ttond	
	Toseph Griffin				
	iosiah Quinby		Monthly	Mes	mul;
	Banjamin Palmer		40.000		
	12 ichard 13 urling				
	Joseph Caustin				
1783					
	mocec Quinly				
	Camual Underhill				
1784					
	Richard Mott				
	Aaron Hunt				
	rames Quinby	1800		1810	
	John Farric		John Cornall		(ila: Cornall
1785	*		Noah Tompking	1811	
	Richard Hunt		Gilor reaman		Stephen Griffan
	Nohn Burling	1801			Elkanah Wood
	13enjamin Worth		William H. Cornell		Samuel Willetts
1786		1802		1812	
	Tonac Wood		Poter Boid		Willett Secon
	Elijah Ferris		Tochua Carhart		Caleb Wood
1787			Richard Underhill	1813	
1788		1803			Tirael Carpenter
1789			William Bakar	1814	
1790			John Schureman		Samuel Townsand
	Toteph Prior		Adam Mott	1816	40 -4
1791			famual Cornell		Hobert F. mott
	Samuel Fisher	1804	2.1 2.1	1817	w
	Thomas underhill		John Fisher		reise Fisher
	Bartholomew Griffen	1805	and and Marian	.0.10	Color Tompking
1707	James 1304d		Christopher Hubbs	1818	12 along the sission
. (4.,	duale Sudan	1806	William Cornell	1819	Robert Griffin
•	Hugh Fudge	1800	Thomas I. Cornell	1014	12 11 + 5 2011 604
1795	Tames Boidace		Oliver Ciriffin		Benedict carpenter
1643	Conathan Carneston	1807	Ditto Circlist Par		George Willets
	Tonathan Carpenter  Samuel Mott	1001	John Caman	1820	13 anial Griffen
	Tustus 120 molds		Wichard Carponter	1040	Foreph Carpenter
1796	Justus Baynolds	1808	roceros or our person	1822	, otepst car percis-
	Tothua fowler	. 555	Facob underhill	·OAZ	Elijah Tompkins
	James Wood		Zlisha Carpenter		
	Samuel Wood				Samual Griffen
1790	Tothua Fowler Tames Wood Samuel Wood		Nanry Griffan Hanry Griffan		Walter Cauler
	Samuel Titus	1809	and the children		Walter Fowler
1794		,	Banjamin Griffan	1823	Benjamin F. Burling
	Samuel Carpenter		Christopher Shields		Raniamire 12
			. C.Cop C. Specialis		Bonjamin Burling

Somedict Corpontor	Richard Carpontar	Manny the Hanne	Samuel Corportor	samual infus	Conachan Corpenter	Thomas underhill	Samuel Fisher	Benjamin Cornell	Farrix Cornall	traphan cornell	Tames Lowler	Tojeph Griffen	Richard Burling	"amax mott	George Embres	Ebenezer Haviland	Samuel Andorhill	ovenseers
		_												×	*	K	×	- 1780
											×	×	×	ж.	×			:
		-										-	*	-	_	-	*	1785
										×		×					×	:
								×	*			×						- 1790
			-	-	-	-	×	_	_	_			_	H	-			- 1795
						*												:
				××	××							-						1800
			_	_	_	-	-		-	-	-			_		-		1805
	_			*						_						_		1810
				*				×										:
			*	Ī			×			-					-			1815
x *	*	*		_		-			-	-		-	-		_			1820
	* * *	* * *																1825
	* * *	* * *					25	32										

### Guarded A-13-C

Quaker Home Quaker Meeting Quaker School all combine in Care extended to children.

School became, remained an abiding concern meeting after Meeting.

Quaker (chool as fostered and maintained offered quarded education. Based on accepted belief and attendant discipline it served to protect scholars from the world beyond their ken as well as to perpetuate the society of Friends.

Reality of yesterday fated to become today's lore returns as long kept in original record. Typical, periodic entries from Mamaroneck Preparative Meeting books present an abridged story of Quaker School Days.

The minutes quoted in chronological order elassify into distinct catergories.

As coded, the records admit variation of reading pattern to follow subject continuity.

children of former claves

tocal school schools

13 oarding school at 12 urchase

children in need

\*\*\*

Interplay emphasizes importance of School. Citations reflect insuresce of Purchase monthly meeting and direction of New York Yearly Meeting.

1 mo 155	Quary 17 Answer	×
1778	except a Defociancy with respect to those that are Young,	
	having the proper Instruction to fit them for Business?	
1 MO 624	Query 17 Answer "Clear Except Educating the youth	*
. (, )	which appears to be much neglected some advice given"	
1, Mo 4th 17 - (1781)	"the setting a school within the Compass of this Meet 9 appears to be not Convenient at present, it's therefore Refer'd to further consideration."	**
18t 6th mo	"The following minute was handed down from our monthly meeting viz	**
	The school Committee Report a school a school Continued at Purchase and on setting the Accounts of what has been Received and is due from those who sent to the school is short of paying the master what the Committee agreed to give him for the present year the preparative meetings are therefore Desired to Raise the sum of Lio + 11 pence the sum that is short as soon as may be agreeable to their Quotas and pay to the School Committee?	
6th 7th mo 1786	"The friends appointed to their the money for the other meeting Houses now in building and also for the school Committee "	××
7 <sup>th</sup> 9 <sup>th</sup> mo 1786	"The friends appointed to Raise the money for the school Committee for the two meets Houses now in 13 ulding Report the money for the school Committee Raised, the money for the two meets Houses not yet fully completed"	**
5th 1 5th 110 1786	Query 17 Answer "clear of Negroes as Maves and some Care taken to Instruct the youth in School Learning"	×
	the friends appointed to Raise the Money for the School Committee and the two meeting Houses now in Building Report the Money Raised as directed "	*X
Her Ist mo	Hiatus	
1787	axists	
qth 2nd mo	414	
1790	Record	
2 day 9th mo	entered from 12th of 8 mo monthly Meeting mamaronack	**
	and that A due consideration of the importance of A right Education for the rising Generation may claim the solid consideration of our Monthly Meetings and friends be incouraged to persevere with an abatingardour in A work so truly desirable as the institution of suitable schools for the Religious instruction of their of spring—	
	with reports on the diver matters as Express du the extracts seasonably to forward to the Yearly meeting"	

7th 9thmo

"The School Committee Report A School kept by a member of Society by the direction of this meeting"

××

6 day 10 mo

Query 17 Answer

"clear of Negroes as staves and some Care taken
to Instruct their Children in School Learning"

××

"We have received from the last monthly meeting a minute Recommending to our attention some proposals with a plan for the establishment of suitable schools

rentes shall be annually appointed by said Meeting, whose business it shall be to imploy teachers and make comfortable provision for their annual support, to continue or dismiss them, for misconduct, mability or other Weighty Considerations appearing to the said trustees

to keep the house which may be provided for the school, in good order and repair

to admit school settle and receive from time to time, the master of schooling, and discharge such of them as they may judge necessary for misbehavoir

to direct the branches of learning, + books to be read in said school

to make such rules for the assistance of the master, and observance of the scholars as may appear to them best adapted, to Answer the enck of the institution

to Apply the subscriptions and donations and income of the school for its support and maintinance and if these are insufficient for that purpose, to lay before the Meeting an Account of the sum wanted, and the particular occation and receive this meetings direction therein

and in general to establish such regulations, as they shall judge sobe for the good government and promotion of the school provided the same be not repugnant to this plan

The said Trustees are to visit the school at least once in two months examin the progress made by the children in their learning, and see that the Rules thereof and decorum are observed not less than four of them shall be sufficient to transact business, within their appointment, but regular attention of all is recommended

Bonjamin Cornell, Toseph Griffen, Camuel Ficher, Tame Mott, ferris Cornell, Staphen Cornell and Thomas Underhill, as Trustees for one year, are requested to attend trusts, and extend their care and Endeavour for the good of the School now under this meetings care agreeable to the foregoing plan

The preparative moeting (hall appoint A Treasurer who shall receive all monies appurtaining to the school, and shall paynone out of the stock but by order of the Trustees or of this meeting The trustees are to keep regular accounts of all their proceedings, receipts and payments, and the same with such regulations as they may establish, lay before this meeting yearly for their approbation?

7 <sup>th</sup> 11 <sup>th</sup> 110 1793	Viractions from the monthly meeting "that the School Committee assend to the Education of the 13lack Children under the care of friends and report"	*
3 of T <sup>th</sup> mo 1794	"On a Review of the Last appointment of trustees for the school under this meetings care, it appears the time of their appointment is Expired on attending thereto the Meeting concludes it Right that an appointment of Trustees for the Superintendance of any school that may be Established Within this meetings Limits is Nessesary and therefore appoints the following friends to the Service and they are desired Carefully to attend to the Subject and Endavour to have a School opened as soon as may be and Report in one year viz "homes tinderhill Jonathan Carpenter Hugh Judge sand Fisher Richard Mott Benjamin Cornell and Joseph Griffin	AE
3 of 9thmo 1795	"Our School Trustees are Continued to that Service until Seventh me Next With the Like Care and to give the Next preparative meeting a State of the School and amount"	**
1 of 10 Ma 1795	"the (chool trustees Now Inform us they have attended to their appointment of last year and that some of their Number attended the (chool once in Each month it being taught to their satisfaction and No unsettled account produced to this meeting as the school hath paid its Way staphen Cornell and Ferris Cornell being Named to ficin the school trustees."	××
70f 1 Mo 1796	We now Received from the Committee in the care of a Boarding (chool at him partners, Information that the School will probably soon be opened, and that in case 100 scholars are subscribed that the bills of admission for the first Year for Tuition, Boarding, working and mending will be £ 16 each (cholar———Thomas Underhill and Farris Cornell are desired to know the views of friends in the case, and Report the number of Children likely to be sent."	XXX
1796	"the friends in care of a boarding School are Not Ready to make a full Report"	***
3 of 3 mo 1796	" the friends in Care of the boarding School are again Continued"	***
7 05 4 1MO 1796	Quary 10 Answer  " clear of being Concerned in Negroes as slaves as far as appears and We believe friends are Careful in school hearning with children as are under their care."	×
	"One of the friends in Care of the boarding (chool at Nine partners Report their is Not any Children Like to Go from this meeting to that (chool of which the Clark is wirected to Notify the (chool Committee"	***
2 of 6 140	"The Clerk Now Informs this Meeting he wath answered his appointment Relative to the School Committee	***

7 of 7,000 1796	"the school tructees Report there is a school taught under their Care which hath been monthly attended by some of their Numberto Good satisfaction and the trustees are continued to that service"	**
1 of 8 mo	"children in the Proposed boarding School at Nine partners are to be admitted at Seven years old and the boys may Continue till fifteen and the girlstill fourteen years old"	FXX
2063 MO 1797	It Now appears that the boarding school at Nine partners Is open to 1? occive scholars and It being Nessesary according to the school plan that Certain Enspections be Made and to that service samuel wood 13 enjamin Cornell + Thomas Underhill are appointed"	
6054Mo	"Application to this meeting	***
1797	by Hugh Fudge on behalf of his Children	
	Phebe born 8 Mo 27 178.5	
	Ecthor born 10 ms 23 1786	
	by 12 ichard Mott for	
	Clearas without the Deporture within	
	by Thomas undarhill for	
	Tames born 9 mo 16 1797	
	by samuel wood for four of his Children Phabe borns 7 mo 20 1783	
	Phaba bom 7 Mo 20 1783	
	Phebe born 7 mo 20 1783  Sarah born 7 mo 3 1785  Silas born 5 mo 16 1787	
	Silax born 5 mo 16 1787	
	(annual 100m 3 ma 9 1789	
	for Cartificate placing them in school at Nine partners and the necessary care taken we don't find amy thing to hinder they being members of this meeting"	
1797 1797	Query 10 Answer  "Clear of being concerned in Negroes as Slaves as far as appears and a Good degree of Care prevails to School Learn Children under our care"	×
16 of 10 Mo	"the 13 oarding (chool at Nine Partners Raised the price of 13 oarding to wanty pounds per Annum"	XXX
7 of 1990	"The Committee of a Boarding School Nine partners  on Considering the Inconveniences found to attend Children going home at the discretion of their parents propose that their be two general Vacations In the year one in the spring  to Continue three Weeks the other in the fall to Continue two Weeks"	
	the deal house and all and all and all and	32.12
1798	"the trustees of our school Now Report their attendance to that appointment for the year past and that some of their Number have attend the school every Month save one and that It Hath been held to their satisfaction and also paid Its Way	××
	and that they have agreed With the Teacher for another year	
	and as their appointment is Now Expired This meating	
	Reappoints Said Committee as trustees for another year With Momas Underhill Released and Samuel Wood added "	

6 of 9,mo 1798	"Having taken into Consideration the proposition Refered to us Respecting Raising a fund for the purpose of Schooling poor friends Children at the Boarding School Nine partners we are united in proposing that as there are many of this Discription whose situation and Circumstance wanders it Nord difficult for them to Give their Children a Necessary and Suitable Education that it Would be Right to Give friends the opportunity of Extending their Liberality to Such we therefore propose that the yearly Meeting Recommend to the Quarters to direct Subscription opened for that purpose and that the money Raised on this Subscription be Considered a permanent fund and the Interest arising there from he particularly applied to the Schooling the Children alluded to"	***
7 <sup>8</sup> 652.mo 1799	"The school trustees proposes to this Meeting an addition to the fast End of the school house which is united with and appoints stephen Cornell Fosture Forisfon to take a subscription to Raise Money for that purpose and superintend the said addition and Report to this meeting when done "	XX
1799	tha friends appointed to take a subscription towards schooling poor friends Children at the Boarding School at Nine partners Report the Sum of £ 12 -6 Raised"	xxx
3 nd 0 1 1 2 1 10	" samuel Titus to take Necessary Care when applications for sending Children to Boarding School Aine partners"	×¥×
6 of 2 Mo 1800	"Application being made  by Benjamin Cornell for his son  note born 15 of 4 mo 1785  and for his daughter  nane born 25 of 4 mo 1787  And this meeting having taken the necessary Care  dont find any thing to hinder their being Recommended  for Schollars "	***
3 of 7.Mo	Query 10 Answer "We believe there is a good degree of care taken to instruct all Children under our Care in School learning to fit them for business, the more would be desirable."	*
1800 H of 4 Wo	" the Yearty meeting should issue its advice pressingly recommending that Parents who send their children there, be very careful to have their Cloathing becomingly plain both as to Coular and make, and of a Quality strong rather than fine "	***
5 of 2 Mo 1801	"The school Committee now reports there has been a school kept up nearly all the time kept to satisfaction and that there is no demand on the meeting on Account thereof"	××
3 <sup>d</sup> oj 6 ma	"the School has been kept up most of the time, and conducted orderly. And that it had paid its way and the Committee is Continued to that Service for the ensueing Year, with William H. Cornell aded "	**

5th of 7th " there is due for schooling friends children 15/6 1804 which our treasurer is directed to pay"  2nd 10th "found that the balances against the school have been 1806 considerably increased circumstances call for a more strict adherance to the directions of the Yearly Meeting	XXX
1806 considerably increased circumstances call for	XXX
which are that no child be admitted into the School without a minute and a quarter advance money, nor continued thereat unless payments are requiarly forwarded in advance	
6 of 11Ma "Application	XXX
1806 by amuel kither for son	
at said School"	
1806 for Children Proposed to Nine Partners Boarding School Samuel Most Giles Seaman Samuel Carpenter + 13enjamin Cornell are appointed to that Service "	RAR
1807 proposes going to boarding school	XXX
Clark to furnish coppy"	
1808 "It having been come time cince a report from the school Committee it was suggested to this meeting whether there would not be a properioty in a new one's being appointed which thing considered is agreed to	××
and the following friends are therefore appointed to that service and requested to report to this meeting at the expiration of one year Vix Tonathan Carpentar 13 anj" Cornell Tosha Fowler William H. Cornell "	
1809 at Boarding school Nine partners clark directed to send minute "	xxx
sthe 3 mo Quary & Answar	144
1812 "We believe the poor are not neglected,	xxx
nor those that are likely to need assistance	
their children and others placed under our care	
partake of school learning to fit them for business"	
1812 "The subject school having engaged the attention	**
of this meeting and the quarded education of our Youth	
being a verry interesting and important duty, subordinate meetings are requested to give careful attention	
to the subject, in order that schools may be promoted	
under their care It is also recommended to Criends to give careful attention	
to the choice of 1300ks for the use of schools "	
1812 of this meeting and resulted in the appointment	AX
of the following friends as trustees in order to promote	
caid School Benjamin Cornell Foshua Fowler William H. Cornell Folin Griffen Fisher Henry Griffen Fohn Schureman Silas Cornell and Giles Seaman "	

1. of 4th "13 on jamin Cornell requesting to be released from standing as a trustee to our school is accordingly released" 1813

XX

7th of 10th Excarpt of Yearly meeting 28th of 5 mo 1813 "friends are carnestly exhorted to avail them solves 1813 of every means in their power to give their Children tive benefit of a suitable Education --- "

XX

11\_\_\_ Children into the Boarding School it was unitedly contended to request the subordinate Meetings to open subscriptions for the purpose of raising a sum in addition to the present permanent fund of that Institution the interest of which is specifically applyed to the education of the children of friends in chortened Circumstances ---"

XXXX

3 dof 7thmo 1814

"The committee Nominated at the last Preparative meeting to consider the size of a house proposed to be built near the place for a school house Estimate the Cost and also to see if a piece of Ground can be procured suitable to build it on \_

report they have attended thereto, and propose that a house be built 20 feet by 18 feet 9 feet

costs Estimated at I 60

also that a piece of Ground can be had off the corner of Gilbert Griffani Land Just below our Gate for 85

this moeting unites and appoints momas I Cornell Toshua towler + William H Cornell to open Voluntary subscriptions and see if they can collect 68 & for that purpose "

XX

4 of 7 mo " This meeting is informed that one school has been kept, in the cumpas of this meeting, the year past " 1814

> "The friends appointed to open Vollentary Subscriptions to raise money for building a school house report that they have got subscribed \$ 17.3 50

this meeting therefore appoints Town Schureman William H. Cornell and Stephen Griffon to take conveyences for the land for the use of the school, on behalf of this meeting, in trust,

and also to superintand the building agreeably to the above dementioner "

1814

28 of 7thmo "This meeting taking into consideration the subject of schook, Concluded to appoint the following friends as trustees, to have the care and superintendance of our schools, and they are requested to pay strict attention and Indeavour to promote them in the best way they can for one year

> Samuel Lisher William H Cornell Hanry Griffan stt Tokhua Fowler Tohn (churan Richard Carpenter (ilax Cornell 17 Adam Mott John (churaman

1814 12 ichard Cornell (on of Thomas I Cornell at the Boarding School Nine partners.  This meeting leaves him at liberty to proceed accordingly he being in his Fleventh year."  2d of 3d mo  1815 13 in meeting is informed that our school house in Scarsdal has 13een moved a little North on to Benjamin Cornells land and that it becomes necessary that a conveyance be taken for the Land on which it now stands, this meeting appoints for the Land on which it now stands, this meeting appoints for take a conveyance for the Same, as the trustees on behalf of this meeting.  6th 4th 15 in the Schools have been kept under this meetings care the principal part of last year."	
at the Boarding School Nine partners. This meeting leaves him at liberish proceed accordingly he being in his Fleventh year."  2d of 13d mo 1815  "This meeting is informed that our school house in Scarsdal has 13een moved a little North on to Benjamin Cornells land and that it becomes necessary that a conveyance be taken for the Land on which it now stands, this meeting appoints folm (Chureman Stephen Griffen and William & Cornell to take a Conveyance for the Same, as the trustees on behalf of this meeting."  Gth 4th of the standard of this meeting.  Gth 4th of the principal part of last year."  5th 9th "This meeting appoints."	XX
has 13een moved a little North on to Benjamin Cornells land and that it becomes necessary that a conveyance be taken for the Land on which it now stands, this meeting appoints solm (chureman stephen Griffen and William & Cornell to take a conveyance for the same, as the trustees on behalf of this meeting?"  6th 4th "two schools have been kept under this meetings care the principal part of last year?"  5th 9th "This meeting appoints	
to take a conveyance for the same, as the trustees on behalf of this meeting?  6th 4th "two schools have been kept under this meetings care the principal part of last year?"  5th 9th "This meeting appoints	ege
6 of 4 th "two schools have been kept under this meetings care the principal part of last year "  5th of 9th "This meeting appoints "	
5th 9th "This meeting appoints "	
5th 19th "This meeting appoints 1816 Benjamin Cornell Giles (caman 4 William X. Cornell	KK
of a standing Committee to Inspect and prepare Minutes	KKK
for such Children as are about to be placed at the 13 oarding school Nine partners?	
9 of 8 "our (chool Tructees Report  1817 there has been two schools kept last year to good satisfaction and the time for which they were appointed being Expired  they are Continued to have the Care of the Schools and requested to report the fourth Month"	××
1817 Application being made this Meeting by momas I Cornell for the admission of his two children at the school	nek
Richard in his fourteenth and anna in her Lieventh year 134 inquiry nothing appears to obstruct, the Clerk is directed to transcribe a Copy of this minute sign It on the meetings behalf and forward it to the superintend of said school"	
1818  "Our school trustees report there has been one school kept the last year, and one other about half time, and has been taught in a maner that has been satisfactory, and agreeable to the recommendations of the yearly meeting"	**
1821 "Two schook have been kept under the care of this meeting the year past school trustees continued for one year"	u,sc
1822 under the care the most of the Year past "	××
3dof 4th "Our school trustees report that there has been two schools kept the most of the year past and within their Care thou are continued to their appointment for the ensuing year "	rt

7th of 4th o "ine school trustees report
1825 that two schools have been kept under their direction
the year past. They are continued to the service
for the ensuring year with Toseph Carpenter added."

6th of 10ths "A minute of advice from the yearly meeting on the subject of schools designed to stir up friends to renewed conserve

Yearly meeting in New York 23d of 5th Mo - 27th of the same

Amongst the subjects that have engaged the attention of the meeting, none have occupied a more prominent place, than that which relates to the quarded education of the children of Friends, as furnishing the most reasonable ground to hope that with Nivine blessing resting on pious, parental care a succession in the society will be continued bound to its testimonies and adorning our profession

--- much depends on the associations formed in very early life, a solicitude was impressively manifested that priends in all places may feel the importance of establishing shoots, to be taught by Friends, and under the particular care of preparative and monthly meetings

strong and affectionate desires have been jets
that kriends may not be induced by the prospect
of a small saving of expence to send thier off spring
to those schook, where in obtaining literary instruction
they are in various respects so exposed,
as that even a friend hope can scarcely be entertained,
that they will grow up in the love, and conformity to,
the procession of the society, either as it relates
to our doctrines and principle or to its peculiar views
in relation to plainness and simplicity of attire,
of language and manners

XX

It is requested that explicit reports be made in relation to schools "

1st of 12th mo "We have had at this meeting the company of part of the Committee appointed by the Quarterly meeting to visit it subordinate meetings in order to afford such advice and encouragement in relation to the subject of Schook, and the quarded Education of the children of Friends as may appear needful

And it is wished the remarks and counsel offerd may have their proper influence "

(the first of the Schools belonging to this maeting report 1826 that there has been one school kept during the year past, and one about three quarters of the year."

5th of 4th o "The trustage of the schook belonging to this meeting report 1827 that during the past year there have been two schools, taught by members, one of the schook composed mostly of friends children, the other the greater part are not the children of friends"

292

\*X

1828 that in the course of the past year, one of the schools has been kapt under the direction of the committee about 6 months, the other about 3 months, and that they are both supplied with teachers at present

The following are appointed to have the care of the schools belonging to this meeting the ensuing year viz

Richard Carpenter Benjim F Burling William X. Cornell "
Toseph Carpenter Henry Griffen Samuel S. Cornell"

Henceforth the story divides Orthodox - Hicksite.

School Trustees  13 enjamin Cornell						-				80%			-			15			2			4	
						31.				8.			81.			. 18			2			81.	
	*	×	××	,	* *						,							×	x				
Totable Griffen	*	*	× ×	,	× ×		× ×	1 ×	×														
Camual Ficher	*	*	* *		•										*	×							
James Mott	×				*																		
Ferris Cornell	*		× ×	,																			
Stephen Cornell	×		* ×	,	× ×		* *	*	×														
Thomas Underhill	*	×	* *																				
Jonathan Carpenter		*	× ×	,	•	*	× ×	*	*		,												
Hugh Fudge		*	* *	,	•																		
Richard Mott		*	* *	,																			
Samuel Titus				,	×																		
Samuel Wood				,	. ×		* *																
13 artholomey Griffe	18:				*																		
Samuel Matt					*																		
Tionas Wood					*			×	×														
Giles Seaman							* *	*	×														
Samuel Carpenter							× ×	×	*														
Wm H Cornall							,	×	×		,				*		×	×	*	* ,	1 ×	* >	*
Toshua fowler											*			*	× × :	×							
Henry Griffen														* ;	K N :	×	*	*	*	* *	*	* >	2 36
John Schureman														* ;	* * ;	×	×	*	×	* ,	. *	* >	*
Silac Cornell														*	* ×								
John Fisher														*						* 1	**	* *	2
Kichard Carpenter															* :	×	*	×	×				
Adam Mott															*								
Samuel Townsend																×							
(tophon Griffen																×							
Thomas I Cornell																*							
John Fish															3	×							
Noah Tompking																	*		*				
Peter Boyd																	×	-	~				
Samuel (Cornell																							_
BenjaminfBurling																					_	<u> </u>	
Thomas K Burling																					*	-	-
Totaph Carpenter																					×	*	
																						* *	*
Elijah Tompkins		300			-	1800	0.3		5081			010	-		818			820			,,,,	272	*

Flourishes and swashes

Records in handwriting of the day long hailed in remembrance for beauty of penmanship and exemplary copy bear names of note.

Signatures - some labored, some distinctive with flourishes and swashes remain.

Year, have likened them to inscribed cornerstones and autographed building blocks in the foundation of the Town of Scarsdale.

John Barker

John Barker

1793

Jan tholomewey riffen

1796

Proch Jomphins

1796

Proch Jomphins

1796

1796 Beng Gruffen
1796
James gebor Colleb Jompkins
1799

Signatures 1800 - 1810 John fornell 1801 crossed the century line. yames Jeeor broch Tompkins balek Tomptins earry over from the 1790 decade, repeat again and again among group signatures affixed to official records. The familiar hands reoccur along with new subscribers representing, belonging to established family lines. Sathand From Francis Pecor Stephen Barker Thomas Com ell James Barker 1803 John Gonnett 1801 Elijah Prawfond

Nathamiel Brown Old and New 1810 - 1820 I oshua Underhill Caleb Pompkins
Caleb Jecon
1816
Clijah Cudner
1816 Enoch Tompkins Jonathan Varian Joseph Hatfield frobornell Elijah Angevrne
1816

Davidangevine 1816

1817

John Bates
1820 Geod onovan 1814

1813

John Bates
1820

Jamuel Cornell David Palmer
1815

1820 John Morrell John Hart Shomas Cornella George Baxter 1814 Peter Ferry 1816 Of Topham James Davian 8 1815 John Lawrence 1820 Nooh tompkins AM Pophams

Tracings 1820 - 1830

Joshua Underhiel & Bligh Complains

Joshua Underhiel & 1836

Janac fornell farres Varian gorfield

1830

James Cabel Jecon John 1823

Samuel Cornell 1825

John Lawrence John Leftings

Photographic States of Sohn Leftings

1823

John Lawrence David Congevine John Lawence David Congevine

En och TompRins

Gideon Cog geshall Bette Herris John Disher

Selyoh Angevine Peter Ferris Jesse Lisher

William Hunt David Palmer Bengin Mairland

John Odell 1823

John Odell 1823

John Odell 1823

John Odell Ouchard Morkam Poham

John Savage

John Lawage

John Lawage

John Savage

John Savage

John Morgan Culbert Oakley baleb Tompkins baleb Morgan Gelbert Oakley

1829

Geof onovan Isaac Town send Sothanel Brown

1823

James H Guiond Samuel Tompkins

1830

298

1830 - 1840

Baleb Pomptins

1832

Joshva Underhill Jisaz

Saac fornell forothan g. Tomptins
1832

Francis Secon Cly ah Angevine
1838

1833

John Fisher
1838 John Fisher

James Narian Jefse Fisher James Hatheld

1834

John Bonnett

1833 Javel 1834

Gatty 9401ten

1832

Gamel Tompkins Javel 1834

George Hillets

1835

OBENELIT Javentor

Peter Jerris

Ruch & Hoody

1838

James McCabe

1838

Jeorge D. Farian & Anderhiele

1833

James McCabe

1833

1840

James Moranis

Jeorge D. Fredl

John Jernanis

Jernani John Ponnett Junt

John Ponnett Junt

1833

1840

1833

1840

1834

1834

1834

1834

1834

1834

1834

1834

1834

1834

1834

1834

1834

1834

1834


1834

1834

1831

The Federal Consus 1800			rect Vhit			nty		len hite,			dians	
TOWN OF SCARSDALE	and undo	10-16	16.26	26.4.5	dntsh	and unde	91-01	16.26	26-45	dnish	Others fr	slaves
Names of Heads of Families		"	111	10	2	:	**	***	14	*	VI	V11
John Bonnett		2	,	1		3						3
Reuben Cudney					1	1			6	1		
Elijah Cudney	2	1	1	1		2	2		1			
James Angevine	1		2		1	1	1	3		1		
Richard Morris		1	1		1					1		
William Popham	2	-		•		2						4
John Angevine	2						2					
13 enjamin Underhill			-		,		1	2			2	
Jonathan Waren	3			1		1		1			-	
Tonathan Varian			2	3				-			2	
Calob Tompking	1			1		3						1
Tonathan G. Tompking		1			1		1			1		4
Enoch tompking	2		-	1		2	2					1
George W. Tompking	1		1				1	1				1
Tonathan Carpenser	1	2			1	1			1		3	- 17
Ferrix Cornel		-	1		1			2		1		
James Seacord				1	1	3	1		1	1		
Francis Seacord				2	1			4				1
Thomas Cornell			2.		1			2				4
13 enjamin Cornell		2	1	1		2	1	~	2		2	
John Cornell		~	1	- 4	1	1	1	2			-	
13 artholomew Ward			1	1	330	1	-	-				5
Nathaniel 13rown				1		1			1			
Abraham 13 onker	4		2	1		3	1	1				
John Morrel			1	-		1100						
Samuel Fisher	1			1			1	1		-		
John Townsend				1					1	1		
Aaron, A fre Negro										1	6	
Charles Lawrence			-		1					1		
Tesse Addams	5	1			2	1			2	-		
George 12e Cay	,			1		1					3	
Andrew Purdy	2	1		1		1			1		-	
Grand Total	34.	13	. 22.	20.	18.	30.	20.	23.	19.	15.	20.	24

## Town Meetings 1799-1808



1749	1799 180001	02	0,3	04	9.5	06	10	0,8
Tionathan Carpenter				i				
Overcoer of Highways	+			1				
Pounder				- 1		*	*	*
Terrix Cornell				1				
sence & Damage Viewer	* *			1				
Commissioner slighways		*	*	1	*			
13artholomew Griffen				1				
sence & 10 amage viewer	*			1				
Poundai	*			1				
Lawis Angerine				1	1			
Constable & Collector	*			1				
Thijah Cudney				1				
Commissioner Schook	*			1				
Overwer of the Poor				1				
overseer of Roads			*	*				
Collector			*	7		*		
Commissioner Highways				*	*	*	*	*
1800				1				
Tamos Socor Tun?				1				
Association	* *			1				
1 <sup>2</sup> ounder	*	1		1				
Tonathan G. Tompkins				i				
Overseer of the Poor	1 1			1	1			
Andrew Purdy								
Kence & Damage Viewer	1 * *	*	*	*	*	*	1	
1801				1				
Bartholomew Ward				i	1			
Overseer of the Poor	1 1 1			-				
Nathaniel Brown				1				
overceer of Highways	1 1	1		1	1	1	1	1
Overcer of the Poor		-	-	-	-	-		

1802	1799 180001	02	03	04	0,5	0,6	0,1	08
Tonathan Varian				1			1	
Commissioner Highways		*	*	*	*	*	+	4
Overseer of Roads		1		1		*	*	
Fence & Warnage Viewer				1				*
James Narian				1	1	100		19
Overseer of 12 oads		*		1		-		
Collector		*		i				
Constable				*				
constable & collector				1			*	*
1803				1				
John Morrell				1				
constable			*	1				
1804				i				19
calelo secor			1	1				
Overseer of Woods				*	*	*	*	*
18 05				1				
Elijah Angevine				1				
" collector & Constable				1	*			
1806				i				
Thomas I. Cornell				1				
commissioner Highways		1		1		*	*	*
1807			1	1				
Toshua Underhill				1			1	
sence & wamage Viewer		1	1	i	1	1	*	A

Roadways 1801

With the new century the Minutes of the 7 April 1801

Town Mosting

contain two proposals signed by the commissioners

a road to run
from Capt " 12ekay's
out to the Post 12oad
leading to White Plains

"13 equining at the bend in the Road a little below the foot of the big Hill on the south side of said Road, and to run a straight line from a Maple tree standing near the sence about midway of said Hill on the south side of the Road till it strikes the Post Road about Lighteen feet north of a small walnut Tree and be four rock in width .. the line before mentioned to be the South side of said Road Given under our hands at Scarsdale this Sixth day of April 1801 John Cornell Francis Secor

an alteration in the post Road near the House of George W. Tompkins

"13 equining at a large stone in the Wall about Twelve feet Easterly of a bunch of 12ocks in said tompking's peach Orchard thence Southerly to a high Rock, thence to a small Locust tree, thence to the westermost point of a large Rock by the Stone Bridge near said Tompkins's House, thence straight with said Tompkins's Stone work in front of his House to 12 edict Townsends Garden Jence said 13 ounds to be the westermost side of said Road and to be four 12ods wide Given under our hands this sixth day of April 1801 John Cornell Francy Secon

Entered on the Records of Scarsdale this 31 st of August 1801

134 Caleb Tompkins Clerk "

Entered on Record this 31 st day of August 1801 Caleb Tompkins Clerk " Stophen 3 13enjamin 2 Richard'

Stephen Cornell 1749 - 1802 1.2 3.15

Stephen Cornell and Margaret Haviland 17.8.1775

William Haviland 130rcas Carpenter

Deborah Tohn Schurman

17iehard 1784-1798

mary

Stephen Hannah Titus

13onjamin Sarah Titus

Mary Henry Griffin

Abigail

Samuel S. Hannah Carpenter (stephen Cornell oldest (on of 13 enjamin and Abiqail (stevenson) Cornell and brother of 13 enjamin "Considering the Uncertainty of this life and being of sound Mind and memory"

made his Will 3 August 1801.

(samuel Mott presented it for probate 21 April 1802. A true copy was entered 13 (eptember 1802.

"I give and bequeath unto my beloved wife margaret Cornell all my moveable tetate except one half of all the Nyseries of Trees of what kind soever, I allow to belong to my son William, the other half to her the said Margaret

I also give her the tice of all my farm that is not other ways disposed of to bring up my children if she continues my widow so long if not then the other Executors to take it for that purpose

My Executors are hereby authorized to put my children to Trades if by them thought best

Stephen Cornell
Margaret Cornell
to
13enjamin Haviland
7 March
1785 & 700 200 acres

late of John Cornell
in Mannor of Scarsdale
and New Rochelle

N John Cornell
Joseph Griffin
Gilbert Griffen
W 12eter 13onett
Janiel 13onett
Mooting House Lot

Richard 7. cornell by Hannah 7. Widow of Stephen to

"excepting 60 acres to be taken

off the North end of the tract"

IMEQ C . 245

Margaret Cornell

26 June moiery 1815 \$ 750 30 acres 783 - 347

> 13enjamin cornell, Ar. Morchant of City of New York

Margaret cornell

26 June moiety

1815 5 750 30 acres

523 - 3

I do give unto my son William sixty Acres of Land on the south End my farm provided he pays one hundred and twenty Pounds to each of my Daughters
To Deborah

in twelve month after my decease To mary and Abigail each of them as they come of age

I do further give unto my sons stephen and 13 enjamin each thirty Acres of Land to be set of to thom by my Executors as they come to be of age

I further give the Remainder Part of my farm unto my con Samuel when he arrives of Age with his paying to each of my waughters

in one Year after he come in Juli Possession of the Farm

to Mary seventy Pounds in two Years and

to Abigail twenty Pounds in three Years

if he (Samuel) dies under age and leaves no Issue I order it divided amongst all the Survivors of my children or their Heirs --- my wife keeping her Thirds during her Widowhood

Margaret Cornell
to
Samuel S. Cornell
I May
1818 \$ 750 31 acres

I do hereby appoint my beloved Wife Margaret Cornell Executrix my son William H. Cornel and my 13 rother in Law 12 ichard 13 urling Executors 17

Will C . 107

The 30 acres of movety register

523 .

N John Cornell
Tohn Cornell
Samuel S. Cornell
Whighway from New Rochelle
to White 12 lains

Witnesses Samuel Mott Andrew Smith 1<sup>2</sup>hila Griffen

Entered Sept 13th 1802

Mikiah Cudwer and Heirs

The Family name of Cudner appears in Westchester record in the year 1721 July 26 when Richard Cudner bought ton acros "within ye Two mile bounds of Maraneck" of Josiah Quinby.

The name Miciah Cudney first appears under the date 1739 listed in the Richard Cornell Tun" Account 1300k 1737 - 1773.

The name Mikiah cudner last appears in his will made 8 March 1798, proved 23 April 1803.

Interim records establish his long scarsdale connection.

3 Aprill

"Mykiah Cudner of the Manor of Scarsdale" buys Sixty one acres of land in the New Patent of Eastchester or Long Reach from Fioshua ferris and Jonathan Ferris, 13lacksmiths, for £ 315 45h. 8 pence.

H . 509

13.7une 1759 "Mikiah Cudner of the Manor of Scarsdale" mortgages sixty one acres & a half to John Ward for L 200.

Mig A . 77

15 Feb. 1772 "Makiah Cudney of Scaredale buys Thirty acres & three quarter in Eastehoster adjoining his other land of William 13aker and his Wife Merream for £ 220.

yt . 511

The need given to Sands Raymond

by Jonathan G. Jompkins as Executor

of Samuel Crawford declares the South bound

of Crawford property is "by the land

sold by the Executors of Lowis Johnson

to Makiah Cudney"

16 - 134

"I Mikiah Cudner of the Town of East chester in the County of West chester and State of New York Farmer do make and ordain this my last Will and Testament in manner following Vix.

I will and direct that all my just dobts and sunoral Expenses be paid by my Executors hereinaster named as soon after my decease as may be convenient.

I give devise and bequeath unto my son Rouben Cudner and to his Heirs and Assigns forty acres of Land being a part of my farm situate in the Town of Scarsdale and County aforesaid and bounded as follows that is to say 13 equinning on the westward side of the Road leading from New York to White 17 lains by the Land of John 13 arker and running thence northerly along the said Road twelve Chains and twenty five Links to a fence, thence Westward along the said Fence so far as to leave forty acres of Land between the afore mentioned sides and a line drawn from the said fence south to the Land of Fiohn 13 ates thence along the said Land Eastward to the Land of the said John 13arker thence Eastward along the said Land to the place of 13 eginning. To have and to hold the said forty acres of Land to the said Reuben Cudner his Heirs and assigns forever.

Lake give devise and bequeath unto my son Elijah Cuchner and his Heirs and Assigns all that Tract or Parcel of Land being that part of my aforesaid farm in Scarsdale lying on the easterly side of the before mentioned Road. 13 ounded Westerly by the said Road. Northerly by Land occupied by Tames Anjevine Easterly by Land of John 13 onnett and Southerly by Land of the said Tohn 13 arker and also so much of the said Farm Lying on the westerly side of the Road as to make one hundred acres of Land in all on both sides of said Road

that on the westerly side of the Road bounded as follows: 13 eqining by the said 18 and at the Northeast Corner of the aforesaid forty acres devised as aforesaid to my son 18 euben and runing Northerly along the said 18 and to the Northeastern extremity of that part of my said farm bying on the westerly side of the Road thence westward along the Northern 18 oundary Line of that part of my said farm so far as that a line drawn from the said 18 oundary line south to the aforesaid forty Acres devised to my son 18 euben as a foresaid will make one hundred Acres of Land in all on both sides of the said 18 and described tracts of Land unto my said son klijah cudner and to his Meirs and Assigns forever

Take give device and bequeath unto my con 12 ichard Cudner and to his Heirs and Assigns all the rest residue and remainder of my said farm in Scarsdale aforesaid lying between the said Tracts of one hundred acres and forty acres devised as aforesaid to my sons 12 euben and Elijah the land of the said John 13 ates the 12 iver 13 runx and the land of 12 ichard Morris

and also the farm whereon I now reside containing by estimation about ninety two Acres and bounded as follows Easterly by the 120ad leading from New York to White 121ains, Northerly by Land now or late in possession of Samuel Tredwell westerly by the said River 12 runs and southerly by Land occupied by Toseph Lawrence To have and to hold the said last described farms or Tracts of Land with the apurtanances unto the said Richard Cudner his Heirs and Assigns forever.

Subject Nevertheless
to the payment of the following sums of money
to the following persons hereinaster bequeathed
to them that is to say

to my son Teremiah Twenty Pounds

to my son Exekiel one hundred and fifty pounds

to my con Icaiah Twenty pounds

to my son wavid ninety pounds

and to my 12 aughter Sarah one hundred pounds

all of which sums of money to be paid immediately after my decease

I give devise and bequeath unto my said son Richard all my moveable Estate (except household Furniture) and to his Heirs, Executors, Administrators or Assigns

I also give, devise and bequeath unto my said son Jeremiah and his Heirs Executors Administrators and Assigns to be paid by my said son Richard as aforesaid twenty Pounds.

Lake give device and bequeath unto my con Exekiel and to his Heirs, Executors and Administrators one hundred and fifty pounds to be paid in like manner as the Legacy last mentioned

Talso give devise and bequeath untomy son Isaiah and His Heirs Executors Administrators and Assigns Twenty Pounds to be paid in like manner

Talco give device and bequeath unromy con David and to his Heirs Executors and Administrators ninely Vounds to be paid in like maner

Take give device and bequeath untomy Daughter Sarah and her Heirs Executors and Administrators one hundred Pounds to be paid in like manner

And I also give devise and bequeath unto my said traughter all my Household furniture and the privilege of occupying two 1200ms in the dwelling House in which I now reside and her reasonable maintenance out of the Farm whereon I now reside devised as aforesaid to my son Richard during the time she remains solo and unmarried

And I also give and devise and bequeath unto my grandson 13 annajah Cudner twenty 12 ounds to be paid to him immediately after he is twenty one Years old by my said son 12 ichard

and in case
of failure of my said son Richard in the payment
of the Legacies mentioned before to be paid by him

I authoris and direct
my Executors hereinafter named and the Survivor of them
to sell dispose of and convey the said the sidue and
the mainder of my said farm situate in Scarsdale
devised to the said thickard as afore said
and also thirty Acres on the Southern side of the farm
whereon I now live or so much thereof
as may be sufficient therefor and out of the Money
arising from such sale to pay and satisfy the said Legacies
returning the overplus money (if any there may be)
after the payment of the said Legacies
to my said son thickard Cudner

and lastly I do nominate and appoint my said sons tijah Cudner and Richard Cudner Executors of this my last Will and Testament Hereby revoking and annuling all other Wills and declaring this to be my last Will and Testament

In Witness whereof I have hereunto set my hand and affixed my seal this eighth day of March in the year of our Lord one thousand seven hundred and ninety eight

signed sealed published and declared by the said Textator as and for his last Will and Textament In the presents of us who in his presence at his 18equest and in the presence of each other subscribed our names as Witnesses, the words "and bequeath above the sixth line from the bottom of the second page interlined

Totoph Lawrence 13enjamin <sup>17</sup>ell Tohn Underhill

Mikiah Gudner

Westchester County Ss. 13E it 12emembered that on this twenty third day of April in the year of our Lord one thousand eight hundred and three personally come and appeared before me Edward Thomas Surrogate of the said County of Westchester Tokeph Lawrence of the Town of Eastchester in the said county of Westchester who being duly sworn upon his Oath declared that he did see Mikiah Cudner sign and seal the preceding written Instrument (purporting to be the Will of the said Mikiah Cudner) bearing date the eighth day of March in the year of our Lord one thousand seven hundred and ninety eight and heard him publish and declare the same as and for his last Will and Testament that at the time thereof he the said mikiah Cudner was of sound disposing Mind and Memory to the best of the Knowledge and 13 elies of him the 13eponent and that 13enjamin Pell, Frohn underhill and this 1deponent severally subscribed the said will as Witnesses thereto in the Testators presence Edward Thomas

Westchester County
April 29th 1803

Received of Edward Thomax Surrogate of the County of Westchester the original will of Mikiah Cudner deceased which said Will I delivered to the said Surrogate and to carry into Execution which I have been qualified as one of the Executors named in the said Will "

18ich & Cudner

WILL C - 162

The farm in Scaredale which Mikiah Cudner bequeathed to his Sons Reuben, Elijah and Richard as entered by Charles Webb in the Field 1300k of the 1774 Survey is described as

"Lott Number Twelve in the aforexaid North Division ~ 13 egins at the aforexaid Maple (aplin standing on the West side of Hutchinson's River at the Southeasterly corner of Lott

number Eleven and from thence runs along the same North fifty eight degrees forty minutes West four chains twenty nine links North thirty eight degrees West six chains North forty one degrees West, three chains fifty links, North thirty four degrees forty five minutes West, thirteen chains seventy links; North thirty five degrees thirty minutes West, three chains thirteen links to a white oak tree; thence North thirty three degrees forty minutes West, one chain twenty Links; North twenty six degrees forty Minutes West, two chains fifty links; North thirty seven degrees West five

chains twelve links to the East side of the Boad to the Whiteplains; thence North seventy six degrees thirty minutes West, ninety links across said Boad, thence North seventy seven degrees fifteen minutes West, nine chains ten links to a Maple stump = Thence North sixteen degrees fifteen — minutes East five chains forly five links to the North west corner of said Lott Number Eleven — thence North — Eighty four degrees fifteen minutes West, forty eight chains ninety six links to a White oak tree at the North west corner standing on the East side of Brunchs

River, thance southerly along said 12 iver as it runs six chains forty four links to a heap of stones at the North west corner of Edward 13 urlings hand, then along said hand south forty four degrees twenty minutes East two chains; south forty two degrees forty five minutes East, four chains thirty soven links; south thirty six degrees twenty minutes East eight chains, south thirty three degrees East, one chain sixty four links; south thirty nine degrees fifteen minutes East, one chain fifty links; south thirty wo degrees

forty minutes East, one chain thirty nine links; South thirty three degrees thirty minutes East, four chains; South thirty three degrees thirty minutes East, four chains eighty two links, South — thirty four degrees fifteen minutes East, one chain thirty links, South forty degrees East, four chains twenty two links; South thirty four degrees thirty minutes East, six chains eighty five links; South thirty three degrees East, nine chains fifty five links; South thirty eight degrees fifteen minutes East five chains —

Eighty six links to a 13utternut saplin mark'd at the corner of Land in the possession of John 13arker on the West side of the 18oad; thence North forty three degrees thirty minutes East, two chains four links to a — heap of stones; thence south seventy two degrees forty minutes East three chains; south sixty two degrees — East one chain ninety two links to the 18oad leading to the White — plains thence along the West side of said 18oad; North twenty one degrees fifteen minutes East five

chains twenty links; North twenty nine degrees thirty minutes East, six chains sixty five links, thence South fifty eight degrees East, one chain across said Boad to the Northwest corner of Land in the possession of the aforesaid Barker, thence along said Barkers Land Northerly Line South fifty eight degrees fifteen minutes East, six chains; South fifty eight degrees thirty minutes East, soven chains twenty five links — South Sifty nine degrees fifteen

minutes fast, six chains, south fifty nine degrees fast fourteen chains, sixty three links to a bunch of Maple sprouts at the North east corner of Lott Number Trirteen on the West side of Hurchinson's River; thence Northerly along said River to the place where this Lott first begun — containing Two hundred and ten acres one rood and twenty two rods exclusive of the Road runing thro' the same "Pp. 106. 113

## Indentures of Apprenticeship

Among papers at Village Hall that comprise a collection of oldest records remaining are Indentures binding Minors as Apprentices to learn varied Trades.

"This indonture made the twenty third Day of September in the year of our Lord one thousand Eight hundred and three witnesseth that Enoch Tompkins and Nathaniel brown overseers of the poor of the town of Scarsdale Dy and whith the consent of Caleb Tompkins and Elijah Crawford Esquires two of the justices of the peace in and for the county of Westchester the said Caleb Tompkins residing in and the said Elijah Crawford near to the said Town of Scarsdale Have placed and bound a certain 1304 named John Cherry being one of the poor of and chargeable to the said town being now of the age of Eleven years eleven month and twom the town of the age of Eleven years eleven month and thought in the town of the town of the town of the town

to learn the said wade mistery or occupation of a blacksmith which he the said Isaac Carpenter now useth and with him as an apprentice to 12 well continue and serve from the Day of the Date here of unto the full end and term of eight years ten months and thirteen Days from thence next ensuing and fully to be complete and ended

During all which term of teight years ten months and thirteen Bays the said apprentice his said master well and faithfully shall se've his secrets keep his lawfull commands gladly Bo and obey hurt to his said master he shall not 100 nor wilfully suffer to bone by others but of the same to the utmost of his power shall forthwith give notice to his master

ne shall not at any time Depart or absent himself without his said master leave but in all things as a good and faithful apprentice shall and will wemean and behave himself towards his said master and all his During the said term

and the said master his said apprentice in the said trade mistery or occupation of a blacksmith which he now useth with all things thereunto belonging shall and will teach instruct or cause to be well and sufficiently taught and instructed after the best way and manner hear and shall and will also find and allow unto his said apprentice meat 10 rink Washing and lodging

And all other necessaries sit and convenient for such an apprentice puring the term aforesaid and shall also teach and instruct or cause to be well and sufficiently taught and instructed his said apprentice to Read and to write

and at the expiration of the aforecard term to give unto his said apprentice a suit of new clothes beside his every 12ay wearing apparel and a new hat of four wollars price when wible

In Witness whereof we have hereunto set our hands and seals the way and Year first above Writen ~

We do consent to the binding of John Cherry by the Overseers of the poor of Scarsdale to Isaac Carpenter as specified in the preceding Indenture ~

Nathaniel Brown Elij ah Grawfond instices of the peace Caleb Jompkins

Executed in the presence of John Clapp Isaac Carpenter

Three more Indentures closely written in fine hand duplicate the formal wording, complete the Cherry group.

23 September 1803 William Cherry aged seven is apprenticed to Ambrose Horton of New 12 ochelle "to learn the said Trade mistery or Occupation of a Cooper". At the end of fourteen years apprentices hip he is to receive "a suit of New Clothes beside his Every day wearing apparel and a new hat of four dollars price, and also a 13 ible"

The same day Mary Cherry aged four years three months and seven days is bound unto Ambrose Horton "to learn the Trade mistery or Occupation

of a good and sufficient House Keeper?

At the end of a term of Thirteen years Eight Months and twenty three days she is to be given

"a suit of Now cloths be side her Every day Cloths and a good new hat and also a 13ible".

The signing of both Indentures by Nathaniel 13rown, Enoch Tompkins and Ambrose Horton is subscribed by witnesses Toseph Cromwell and Tohn Clapp.

1 October 1803 Joseph Cherry aged sixteen years four days becomes an indentured servant to Joseph Cromwell of Karrison, 13 lack smith. After service as Apprentice for Four years Eleven months and twenty six days he is to have

"a suit of New spair day Cloths, beside his Every day Wearing apparel and a new hat of four 120llars price and a new 13ible".

The record was realed and delivered in the presence of Stephen 13 anker and Tames 13 arker.

Each and every Cherry Apprenticeship Indenture carries the official approval of Calob Tompkins and Elijah Crawford.

The Will of Francis Secor was presented by Peter Hatfield 12 June 1804 and returned to Caleb Secor "the only qualified Executor" 12 July 1804.

Francis secon gives his wife sarah two hundred and fifty dollars, the use of one Horse and his riding Chair, two Cows and all Household Furniture. At her death or remarriage he gives the Horse and Chair, Cows, and Household Furniture to his Vaughters - Sarah, Mary Ann, Hannah, Elizabeth and Jane to be divided equally and in case they can not agree on division the same is to be sold and the money equally divided.

In return for payment of specific Legacies he gives his son Caleb "all my messuage, Tenement and farm on which I now live together with all my stock and farming utensils of every kind with all my Vinegar and Cider Cask."

## Payment imposed for the inheritance includes

to son William	\$ 442.50
to son rames	492.50
to daughter Sarah	250.
to daughter Mary Ann	80.
to daughter Hannah	80.
to daughter Elizabeth	250.
to daughter Jane	250.

The Will closes

"All the Residue of my Estate of what kind soever I give and bequeath to my son Caleb."

Francis Secor names his Wife Sarah Executrix and his Sons Caleb, William and James Executors.

The Witnesses who signed on 4 February 1804 are Peter Hatsield and Caleb Tompkins, June.

Will # - 57

it confirmed by her own Will made 6 February 1816.

"I give and bequeath unto my five daughters sarah, Mary Ann, Hannah, Étizabeth and Jane all the estate of which I shall die seized, or possessed to be divided equally among my said daughters above mentioned share and share alike."

Will K - 17

Sarah Secor named her friends John 13 onnett and Exukiah Horton Executors. The signed in the presence of Samuel Deal, Thomas Theall and Jonathan P. Miller.

Samuel neal presented the Will for probate 27 July 1822.

Tames Secon and Wife Deborah

vuring the first decade of the 18 hundreds the name Secor attaches to four land parcels — parcels lost in mystery or entangled in complicated record.

No weeds of sale attest his acquisition, but Mortgage weeds given by sames secon and weborah his wife will an in between story.

The tract bordering the scarsdale\_ Mamaroneck line was mortgaged for 53125 to Abraham 13 oncker of the Town of Scarsdale 29 12 ocember 1804.

Review of former ownership in early setting presents
"ALL that certain messuage \_\_\_ partly in the town
of SCARSDALE, and partly in the town of Mamaroneck,
and containing three several pieces one of which
was purchased of Elijah Burdy, Junior

13 EGINNING at the southwest Corner of said land at a woodwood bush or heap of stones where the buch stood being the northwest corner of Toseph Griffen's land being twenty acres sold hun by the executors of William Barker deceased thence running eastwardly of a marked red oak tree at the east corner of said land thence northwesterly to the land formerly possessed by William Griffen, deceased thence westerly along the last mentioned land to the land late of John Me Farling deceased thence south along Mr. Farlings land and the land of Toroph Griffon to the first mentioned bounds containing by extimation sixty three acres be the same more or less as the sence now stands

from

Elijah Purdy, Junior of Edmund Ward, and is bounded,
13 EGINNING by a tree at the northeast Corner
by land belonging to the estate of John Griffen deceased
and the land of Joseph Griffen, thence south
forty one degrees west twenty one chains fifty five links
thence south thirty nine and an half degrees east
eleven chains forty eight links thence north
forty three degrees east twenty one chains sixteen links
thence north thirty seven and an half degrees west
twelve chains twenty links to the place of beginning.
Contaming twenty four acres and three roods

be the same more or less.

The third piece was purchased of the executors of John Griffen, deceased and is bounded 13EGINNING at the northwesterly corner at a blue oak tree being a bound mark for Toseph Griffen's land a part of the land hereby conveyed and this third piece of land and running northeasterly with Toseph Griffen's land in part partly by lands hereby conveyed as the fence now stands to a walnut tree thence northeasterly by Toseph Griffen's land to an elm sapling thance southwesterly by said Griffen's land to a walnut capling thence by land in possession of Esther Griffen to a basswood sapling thence southerly with said Esther Griffen's land to a stake and stones thence northwesterly by land hereby conveyed to the place of beginning Containing seventeen acres one rood two rods by survey neither more nor less." inia H - 391

The second and third parcels identify as the combined 42 acres mortgaged by Abraham 13 anker of the Town of scarsdale and his Wife Hannah 13 onker to Toshua Purdy, Tunr. for £ 120 16 shillings, 5 August 1799.

meg f - 422

from

Edmund Ward

from

Executory of John

Griffen

ine next Mortgage given by Tames Secor and Deborah Secor dates, 12 June 1805 and is held by Bartholomew Ward. For 5 3 750

"All that certain moiety or equal undivided half part of that farm of land and the moiety or equal half of all buildings, standing thereon which the sd., Tames secor has this day purchased of the said parties of the second part lying in the sd., Town of scardale and bounded as follows, viz:

13EGINNING at the northeast corner of that part lying west of the road (The farm being divided by a publick road leading from White 17lains to Mamaroneck) and the southeast corner of 13enjamin Cornells land running Westely, with sd., Cornells land to land belonging to Isaac Horton, thence southely by sd., Hortons land to John Cornells thence eastly. by sd., Cornells and Nathaniel 13rown's land to the before mentioned road, thence Northly, by sd., road to the place of beginning Containing by estimation seventy acres

THE OTHER PART Dounded as sollows, viz:

13EGINNING at the northwest corner

of the Pippin Orchard and south west corner

of 13enjamin Cornell's land and running Northwestly,

and northerly by sd., Cornells land to land belonging

to John Peter De Lancey, thence southly by sd.,

J. 12 De Lancey's land to land belonging

to Nathaniel 13 rown thence by sd., 13 rown's land

to the road before mentioned, thence northly.

with sd., road to the place of beginning. Containing

by estimation ninety acres of land be the same more or less."

Mig T.

13artholomew Ward assigned the Mortgage
to Kichard Ward 9 12ecember 1805.

January 1, 1806 James Secor and weborah his Wife sold, conveyed the moiety to Oliver Secor for \$ 5 000.

Liber 231 of 10eeds page 209 records sale in 1799, 10ecember 14, by the Executors of Eli Angevine to 13en jamin Underhill.

The bounds recited refer to sale the same day by the Executors, ionathan Angevine and Stephen Lockwood, of an adjoining parcel to Andrew Purdy. That transaction went unrecorded.

The mortgage weed given by Tamer Secon and Wife weborah, 1 April 1807, Substitutes for the missing record.

For \$ 4 401. 33 is signed to Ruth Ward of Eastchester "All that certain part of a farm conveyed by Andrew Purdy and his wife to the said Tames Secon being the eastermost part of a farm of land conveyed to the said Andrew Purdy by the executors of Eli Angevine deceased."

mig I - 331

The same land mortgaged 5 March 1810 along with an adjoining 61 acres to Christopher Stumbler of the City of New York for \$ 2500 identifies the 69 acres as premises conveyed by Andrew Purdy and Wife Phoebe to James Secon.

from

Andrew Purdy

The bounds rapeat, identical description. "13 EGINNING at the southwest corner of the land hereby to be conveyed adjoining the road loading to another road from the White Plains to Eastchester and running easterly and southerly by land in possession of the said Frames Secon untill it comes to a road leading from Mamaroneck to White 12 lains thence by and with the last mentioned road untill it comes to Caleb secons land thence with Calela secons land to land in possession of Elijah Angevine thouce with the land in possession of the said Angevine to the first mentioned road thence with the said road to the place of beginning Containing within the said bounds sixty nine acros and thirteen rods be the same more or less."

Mig I \_ 331 Mig L \_ 258

Tames secor and his Wife Deborah executed a Mortgage to wavid Lyon of the City of New York 3 October 1808.

For 3 2 500 they conveyed

"13 EGINNING at a road loading from Mamaroneck to a road leading from White Plains to Eastchester and at the south east corner of the said land hereby to be conveyed and running westwardly with land in possession of said secon, untill it comes to 13 enjamin Underhill's land thence northwardly with said underhill's land to land in possession of Elijah Angevine thence easterly with the possession land of Angevine untill it comes to the aforesaid road thence by and with said road to the place of beginning Containing within said bounds sixty one acres and three quarters & twenty eight rods be the same more or less."

Meg 1/ \_ 250

Mig L - 258

Thereafter Mortgage Libert saith naught.

13ut after a lapse the sixty one acres three quarters and twenty eight rody reappears. 2 January 1826 John Hatfield of Scaredale and Charity his Wife sell the same, the West part of Parcel No. 7, to Tames Hatfield of White Plains for \$ 2750. The exact bounds repeat with but one change "land in possession of said secon" to "along the land of Totham 13rooks". 1826, Tanuary, Toshua 13rooks owned that West portion of "The Hickories".

Miles shorbrooke in Documented Record

Lingering, vaque memory tales of Miles Sherbrooke "friend of the Pophams" verge on legendary.

When he came, forgotten.

Where he dwelt, somewhat uncertain.

13ut that this distinguished Gentleman "friend of the Pophams" lived out his last years and died in Scarsdale is undertiable.

Sherbrooke Road and Sherbrooke Park are a memorial to his one time presence.

1°opham genealogy abounds with testimonial of abiding friendship.

Allan M. 13utler in his story of Scarsdale in the "History of Westchester County, New York"
by 71. Thomas Scharf, 1886, recounts that Miles Sherbrooke lived in the house atop the hill that had been occupied after the war by Captain 10e May. He states

"After him came Mr. (herbrooke, an eccentric old gentleman, whose constant companion in the ancient house was a fine large dog, who accompanied him everywhere."

Vol. I - 679

Neither as Grantee nor Grantor is Miles Sherbrooke verified as owner of property in Scarsdale.

However, long a part of scarsdale thinking regardless when he came and where he lived miles shorbrooke holds a cherished place in the annals of scarsdale.

miles Sherbrooke died May 1, 1805.

New York city papers carried announcement of his death.

The New\_York Commercial Advertiser
Thursday Evening May 2, 1805
101810

"At scarsdale, Westchester County, yesterday morning, in the 71st year of his age MILES SHERBIROOKE, Esquate partner of the house of Perry Hayes & Sherbrook.

His friends are requested to attend the funeral at the house of Theophylact 13ache, Esq; No. 87 Water Street, this afternoon, at 50'clock; to move precisely at six."

Theophylact 13 ache and Andrew 13 ache were merchants, at 87 Water Street.

The New York Evening Post 1May 2, 1805

101 £10

"Yesterday morning at his seat at scarsdale, West\_Chester county, in the 71st year of his age, MILE's SHER13 Rooke, E'sq. a native of Woolverhampton, in Great 13 ritain, and, for many years a respectable merchant in this city. The members of St. Georges Society, to which he was particularly attached, and his friends and acquaintance in general are invited to attend his funeral this afternoon at 5 o'clock, from the house of Theophylaet 13 each Esq. in Water street."

weekly Museum

New-York Saturday May 4, 1805

"At scarsdale, Westchester county, on Wednesday morning, in the 71 stylear of his age MILES SHE 1218 ROOKE, Esq. late partner of the house of Perry, Hays & Sherbrooke."

At Scarsedale, Westchester county, on Wednesday morning, in the 71st year of his age, MILES SHERBROOKE, Esq. late partner of the house of Perry, Hays & Sherbrooke.

327

The Last Will and Testament of Miles therbrooke reads like an autobiography.

"In the Name of God Amen! I Miles Sherbrooke of the City of New York Merchant being of sound 4 disposing Mind Memory of Understanding do make this my Last Will and Testament in manner and form following

My Body I commit to the Earth to be buried in a Vault in Trinity Church Yard next to my Wife the Vault of my Friend Richard Morris whose solemn promise I have therefor and I am sure neither he nor his children will hesitate at performing it my Attachments to them justify me in this Expression.

My Soul I commit to the great Giver thereof hoping for a Resurrection to Life + Immortality through the Marits + Intersossion of my Blessed Redeemer who died to atome for the Sins of those who believed in him and sincerely repented of their offences.

As to my Worldly Estate I give and bequeath to my Friend Mary 1°opham the Wife of my Friend William 1°opham and the Daughter of my old friend 1%ichard Morris three of my 1°ieces of 1°tate and my Will is that the chuse and elect them out of the whole before any other 1°istribution ~

Item I give to my Godson William Sherbrooke Popham all my wearing Apparel, my Gold Watch, my Stock 13uckle, my Sleeve 13uttons + my Silver Shoe 13uckles

And my with 4 will is that such of my wearing apparel as his mother may not think worth his Acceptance, she will distribute amongst such servants as may be with me at my weath.

Item I Give + bequeath to William Popham one of my Executor, hereinafter Named the sum of fifty Pounds + to Charlotte Mowatt the Wife of John Mowatt Junior my other Executor hereinafter named the sum of fifty Pounds as a Compensation to my said Executors for their Trouble in executing this Will.

All the 12est 4 Residue of my Estate
both real and personal whatsoever the same may be.
I Give devise 4 bequeath to my friend James 12erry
of Wolverhampton in Staffordshire in England
to him his Heirs 4 Assigns forever but in Case
the said James 12erry should die before me then
4 in such Case only I Give, devise 4 bequeath
All the Rest 4 Residue of my Estate
both real 4 personal (heretofore devised to my Friend
James 12erry of Wolverhampton) To Thomas 12erry 4
James 12erry Sons of my Friend James 12erry
to their Heirs 4 Assigns for ever

Laxly I hereby nominate + appoint
William Popham of the County of Westchester Gentleman
+ fisher mowatt Junior of the City of New York
(who is well acquainted with my 1300ks + 13usiness)
Executors of this my Last Will + Testament
hereby revoking and annulling all former Will or Wills
by me heretofore made and declaring this only to be and
contain my Last Will + Testament.

In Witness whereof I have hereunto set my hand + seal this sixteenth day of April in the year of our Lord one thousand eight hundred and three.

miles Sherbrooke

Signed Sealed Published + declared by the said miles Sherbrooke as + for his last Will + Testament in our presence who + subscribed our Names as Witnesses thereto in his presence + at his Request John W. Kearney Peter Themble Charles Smith

A Petition preserved in a Calendar of Historical Documents of Albany, War of the Revolution

"To the Honorable the Convention or Committee of Safety of the State of New York

The Petition of Miles Sherbrooke of the City of New York Humbly Sheweth

That your petitioner on the tenth of february last, viewing his most critical situation on account of the approaching troubles removed hunself and his family from the city of New York to Long Island with a determination which his connections in Great 13 ritain, he humbly conceived will fully justify, not to take part in the least in the unhappy controversy subsisting between that Kingdom and the United States of North America. That nevertheless your Politioner not withstanding his aforesaid retreat, and the well known inoffensiveness of his character was upon some information which doubtless General Washington conceived to be well founded, apprehended by Hix Excellency's order on the seventh day of August as a person suspected to be unfriendly to the American cause, and was sent a prisoner to the State of Connecticut.

That your petitioner is a partner of the Commercial House of Perry, Hayer & Sherbrooke; that your Petitioners partners reside in England and are well known to have openly avowed and taken an active part in favor of the American cause. That your Petitioner humbly conceives he cannot be deemed inimical to that cause, if for no other considerations than those of interest should influence him to a similarity of opinion with his partners. That your Petitioner has received directions from his partners who have proved themselves friendly as above mentioned to America, how to demean himself in the present troubles, and hopes he always has exercised, and shall continue to exarcise so much prudence as strictly to conform wo them.

330

That your Petitioner has in every instance complied with all Convention and Committee orders, except in the single instance of not taking up arms, in which your Petitioner flatters himself he will by the more recital of his case, be fully exculpated and justified in the opinion of the Honorable Convention.

That the General Committee of the City and County of New York, conceived your Petitioners case to be singularly hard, and scarcely to be paralled, and your petitioner is well informed that one single person only in that body held him up in a suspicious point of light, which your petitioner is informed was the only occasion of his arrest. That the property of the Commercial house in America to which your petitioner belongs is great and therefore strongly attaches them to the American Interest. That all the Title Deeds, books and other papers belonging to that house so much attached to the American cause, as well as a number of papers concerning the estate of the late M" To ceph Haynes deceased, which affect the property of women who cannot take a part in the precent controvercy, have been buried under ground by your petitioner, on the South side of Long Island, and will probably soon perish in their present situation unless your petitioner can be admitted to go for their redemption. That besides this he hopes that his desire to provide for his wife and family will, considering the probable reasons to suppose him to be friendly to America, have some weight with the Honorable Convention.

Upon the whole he submits to their wisdom and Tenderness both his request to be permitted to repair to the City of New York and Long Island and the terms and conditions upon which he may be thus indulged. And your petitioner shall ever pray &c &c MILES SHERBROOKE FISHKILLS, Decr 6th 1776" WOLI - 545 + 546

The answer to the Petition of Miles Sherbrooke is found in the Correspondence of the Provincial Congress.

"Dutchess county, ss. I, miles sherbrooke
of the city of New York, merchant, and now
by leave of the Convention of the state of New-York
about to repair to said city, do swear
upon the Holy Evangelists of Almighty God,
that I will not give or convey any verbal or written
intelligence what soever in anywise
respecting the controversy now subsisting
botween Great Britain and the United States
of North America, to any person or persons what soever
until leave for that purpose by the Convention or
suture Legislature of this state unto me be given.
MILES SHERBROOKE

Sworn the 20th day of 10ecr. 1775, before me.

Abm. Ten Broeck, President."

"I, Miles Sherbrooke, do promise upon my parole of honour as a gentleman, that I will return from the city of New-York, to the town of middle rown in the State of Connecticut on or before the last day of May, 1777, unless otherwise ordered by the Convention or future Legislature of the State of New York and that I will there abide the further order of such Convention or Legislature; and that I will not in anywice aid, abet, advice or assist any person or persons acting under any authority derived from the King and Parliament of Great Britain, in any act, matter or thing whatcoever against the said State of New York, or the United States of America. MILES SHERBROOKE " Post-Revolutionary records interlock in jigsaw pattern that narrows and closely limits the brief interlude that links Miles Shorbrooke to Scarsdale.

actes sucrement to	ca xua.	1700
		1784
1786		Sharbrook, Milas
Miles Sherbrooke	1788 No.	corner of
not listed	No	1 <sup>2</sup> sarl Street
in	nincetory	and
New York Directory	Published	White hall
		1792
1787		Sherbrooke, reiles
sherbrook m.	1200 Conkrik	merchant
merchant		
	New York city	Great dock Streat
Little Bock Street	South Ward	
	sherbrook Mile	<u> </u>
	1.0.1.1.3	
1790		1792 - 1794
1791		Miles sherbrooke
		Vice-President
Sherbrook, Miles	1794	St. Georges Society
9 White hall street		المحدد دري برجان المارة المارة
y white man threet	1795	Milar
	1796 Sherbrook	
	1797 mercha	ML .
1793	1748	
Sherbrooke, Miles	1799 25 Pearl;	weet
merchant	1800	
	1801	
1 Great dock Street	1802	1803
		Miles Sherbrooke
		not listed
		in
		New York Directory
	1802	
	Captain	
	George De Hay	1805
	died 18 Oct.	Miles (horbrooke
	Scarsdale	Miles (horbrooke died 1 May
	•	

Scarsdale

Will of John Fuher

The Will of John Fisher of Greenburgh dated 1804
10 ecember 10 was presented in court by his son Nicholas Fisher
12 August 1805.

"I give to my son samuel and to his Heirs and assigns for ever thirty two acres of Land more or less lying in the Town of scars dale on the Fast side of the Road leading to New York after my Wife Mary's decease she being hereby authorised to possess the same as long as she lives or in other words to enjoy the 13 enefit of said Land during har Life, but said son samuel to pay her a reasonable and satisfactory compensation for the same while she lives, and after her said decease, said samuel is hereby ordered to pay my Executors the sum of one hundred pounds lawful money of said state at the Time of my said wife Mary's decease, and the like sum of one hundred pounds in or at the Expiration of one year thereafter "

Will E 135

for famuel, William, James and Nicholas each are to pay their mother 40 shillings every year.

Naughters

Sarah is the wife of Robert McCord

Mary is the wife of Tames Coles

fanny is the wife of Tames Griffen

Names of the sons-in-law of John Fisher appear in old Scaredale records.

John Fisher named Abraham Miller and his fons Samuel Fisher and James Fisher his Executors.

# Will of . Joseph Griffen

Toteph Griffen
17 June 3 Oct.

proved

Aoseph Griffen and Aane Cornell

Toceph

Stophon

Benjamin

120bert

Tolun

Samuel

Abigail

Elizabeth

Sarah

"I give will and bequeath to my son Noteph Griffen all that of one certain piece of woodland lying on the ridge so called begining at the end of the stone sence at the southward of the bars at the eastward and of the land that leads to my con Stephen Griffenshouse and running southwardly as the fence now stands to Benjamin Cornell woodland then running eastwardly joining the same to A walnut capling marked near the lane between the ridge lot and 13 arkers lot so called then northwardly to the first bounds estimated to be three acres be the same more or less with A privilege of A road eastwardly from the woodland to the lot called 13 arkers lot 10 13 enjamin Cornelle cleared land with team cattle or Carriages or otherwise as the nature of the case may require and to keep near the place that is now used for a road."

will - # - 267

Other bequests include

Toseph

a piece of salt meadow

Stephen

all the remainder part of the ridge lot so called and a piece of salt meadow

13 anjamin

the lot called the wood lot that lies east of the road that leads to White Plains and a piece of salt meadow

Robert

the lot called the Barker lot extimated to be twenty acres and the lot called Shaws lot extimated to be ten acres and a piece of salt meadow

All the remainder part of my land and building I give and bequeath in the following manner my beloved wife Tane Griffen shall have the use and proffits of the one equal third part

John

use and proffits of the one equal third part

Samuel

we and proffits of the one equal third part

but my son John Griffen shall occupy my son samuels part and support and maintain him for the use of the same

of my son samuel Griffen I give will and bequeath the said land and buildings unto my son John Griffen he paying just debts and

Abigail & 100 Élixabeth & 100

my will and desire is that my sister Phobe shall have the same privilege at and in my house during hernatural life as she has had heretofore

Will F - 267

iames secor supervisor Assessor Enoch Tompkins Town Clerk Overseer of the Voor Overseer of the Voor Overseer of the Voor Overseer of Noads Tonathan Varian Commissioner of Mighways Fence & Wamage Viewer Elijah Cudney Commissioner of Highways Assessor Catch secor Commissioner of Highways Overseer of the doads Thomas Cornell Assessor Nathaniel Brown Overseer of the Voor Assessor Thomas I. Cornell Overseer of the Voor Thomas I. Cornell Overseer of the Poor Tames Varian Constable & Collector Tonathan Carpenter Poundar  1810 13 enjamin Cornell Commissioner of Highways Overseer of Roads Lewis Angevine Overseer of Roads Lewis Angevine Constable & Collector	Town Meetings	0.200		
Euceror  Enoch Tompking Town Clark  Overseer of the Yoar  Overseer of the Yoar  Overseer of Wads  Tonathan Varian  Commissioner of Highways  Fence & Damage Viewer  Elijah Cudney  Commissioner of Highways  Assessor  Commissioner of Highways  Overseer of Hoads  Thomas Cornell  Assessor  Thomas Cornell  Overseer of the Yoor  Assessor  Thomas L. Cornell  Overseer of Noads  Tiothua Underhill  Fence & Damage Viewer  Overseer of the Poor  Tames Varian  Constable & Collector  Tionathan Carpenter  17ounder  1810  13enjamin Cornell  Commissioner of Highways  Overseer of Roads  Lewis Angevine  Overseer of Roads  Lewis Angevine	1809	18,04	10	110
Accessor Enoch Tompking Town Clark Overseer of the Yoar Overseer of the Yoar Overseer of the Yoar Overseer of the Yoar Tonathan Varian Commissioner of Highways Accessor Cateb Secon Commissioner of Highways Overseer of tloads Thomas Cornell Accessor Nachaniel Brown Overseer of the Yoar Accessor Thomas L. Cornell Overseer of the Yoar Accessor Thomas L. Cornell Overseer of the Poor Tames Varian Constable & Collector Tonathan Carpenter Tounder  1810 13enjamin Cornell Commissioner of Highways Overseer of toads Lowis Angevine Overseer of Noads Lowis Angevine Overseer of Noads		3	110	
Enoch Tompking Town Clark Overceer of the Yoor Overceer of the Yoor Overceer of the Yoor Overceer of the Your Tonathan Varian Commissioner of Nighways Fence & Damage Viewer Elijah Cudney Commissioner of Highways Assessor Commissioner of Highways Overceer of thoads Thomas Cornell Assessor Nathaniel Brown Overceer of the Yoor Assessor Thomas L. Cornell Overceer of the Yoor Thomas L. Cornell Overceer of the Poor Tames Varian Constable & Collector Tonathan Carpenter Tounder  1810 13 enjamin Cornell Commissioner of Highways Overceer of toads Lowis Angevine Overceer of Noads  1811 Elijah Angevine		*	*	*
Town Clerk Overceer of the Yoar Overceer of the Yoar Overceer of Moads Tonathan Varian Commissioner of Highways Assessor Cateb Secor Cateb Secor Commissioner of Highways Overceer of Moads Thomas Cornell Assessor Nathaniel Brown Overceer of the Yoor Assessor Thomas T. Cornell Overceer of Roads Toshua Underhill fence & Damage Viewer Overceer of the Yoor Tames Varian Constable E Collector Tonathan Carpenter Tounder  1810 13 enjamin Cornell Commissioner of Highways Overceer of Roads Lowis Angevine Overceer of Noads Lowis Angevine Overceer of Noads		*	*	
Overceer of the Yoar Overceer of Moads Tonathan Varian Commissioner of Mighways Fence & Damage Viewer  Elijah Cudney Commissioner of Highways Assessor Cateb Socor Commissioner of Highways Overceer of Noads Thomas Cornell Assessor Nathaniel Brown Overceer of the Yoor Assessor Thomas L. Cornell Overceer of Roads Tochua Underhill Fence & Damage Viewer Overseer of the Poor Tames Varian Constable & Collector Tonathan Carpenter Pounder  1810 13enjamin Cornell Commissioner of Highways Overceer of Roads Lowis Angevine Overseer of Noads  1811 Elijah Angevine	Enoch Tompkins			
Overceer of Noads Finathan Varian  Commissioner of Nighways Fence & Damage Viewer  Etijah Cudney Commissioner of Highways Assessor Commissioner of Highways Overceer of Noads Thomas Cornell Assessor Nathaniel Brown Overceer of the Voor Assessor Thomas I. Cornell Overceer of Noads Tiochua Underhill Fence & Damage Viewer Overseer of the Poor Fiames Varian Constable & Collector Fionathan Carpenter Pounder  1810 13 enjamin Cornell Commissioner of Highways Overceer of Roads Lewis Angevine Overceer of Noads Lewis Angevine Overceer of Noads		*	+	*
Commissioner of Highways Fence & Damage Viewer  Etijah Cudney Commissioner of Highways Assessor Cateb Secor Commissioner of Highways Overseer of Hoads Thomas Cornell Assessor Nathaniel Brown Overseer of the Voor Assessor Thomas I. Cornell Overseer of Roads Tiochua Underbill Fence & Damage Viewer Overseer of the Poor Tiochua Underbill Constable & Collector Tionathan Carpenter Pounder  1810 13 enjamin Cornell Commissioner of Highways Overseer of Roads Lowis Angevine Overseer of Roads	Overcear of the Your	*	*	*
Commissioner of Nighways fence & Damage Viewer  Etijah Cudney Commissioner of Highways Assessor Cateb Secon Commissioner of Highways Overseer of Noads Thomas Cornell Assessor Nathaniel Brown Overseer of the Voor Assessor Thomas I. Cornell Overseer of Noads Tiochua Underhill fence & Damage Viewer Overseer of the Poor Tiames Varian Constable & Collector Tionathan Carpenter Tounder  1810 13 enjamin Cornell Commissioner of Highways Overseer of Roads Lewis Angevine Overseer of Noads  1811 Etijah Angevine	Overseer of Roads	*	*	*
Fence & Damage Viewer  Etijah Cudney Commissioner of Highways Assessor Cateb Secor Commissioner of Highways Overseer of Hoads Thomas Cornell Assessor Nathaniel Brown Overseer of the Poor Assessor Thomas I. Cornell Overseer of Roads Tioshua Underhill Fence & Damage Viewer Overseer of the Poor Tames Varian Constable & Collector Tionathan Carpenter Tounder  1810 13 enjamin Cornell Commissioner of Highways Overseer of Roads Lewis Angevine Overseer of Hoads  1811 Etijah Angevine	Tonathan Varian			
Commissioner of Highways  Assessor  Cateb Secor  Commissioner of Highways  Overseer of Noads  Thomas Cornell  Assessor  Nathaniel Brown  Overseer of the Voor  Assessor  Thomas I. Cornell  Overseer of Roads  Tochua Underhill  Fence & Damage Viewer  Overseer of the Poor  Tames Varian  Constable & Collector  Tonathan Carpenter  Pounder  1810  18enjamin Cornell  Commissioner of Highways  Overseer of Roads  Lewis Angevine  Overseer of Roads  1811  Elijah Angevine	Commissioner of Highways	*	*	*
Commissioner of Highways Assessor Cateb Secor Commissioner of Highways Overseer of Acads Thomas Cornell Assessor Nathaniel Brown Overseer of the Voor Assessor Thomas I. Cornell Overseer of Roads Tichua Underhill Fence & Damage Viewer Overseer of the Voor Tames Varian Constable & Collector Tonathan Carpenter Pounder  1810 13enjamin Cornell Commissioner of Highways Overseer of Roads Lowis Angevine Overseer of Roads  1811 Elijah Angevine	fence & Wamage Viewer	*	+	*
Accessor  Cateb secon  Commissioner of Highways  Overseer of Noads  Thomas Cornell  Accessor  Nathaniel Brown  Overseer of the Voor  Accessor  Thomas I. Cornell  Overseer of Roads  Tochua Underhill  Fence & Damage Viewer  Overseer of the Poor  Tames Varian  Constable & Collector  Tonathan Carpenter  Pounder  1810  13 enjamin Cornell  Commissioner of Highways  Overseer of Roads  Lowis Angevine  Overseer of Noads  1811  Elijah Angevine	Thijah Cudney			
Accessor  Cateb secon  Commissioner of Highways  Overseer of Noads  Thomas Cornell  Accessor  Nathaniel Brown  Overseer of the Voor  Accessor  Thomas I. Cornell  Overseer of Roads  Tochua Underhill  Fence & Damage Viewer  Overseer of the Poor  Tames Varian  Constable & Collector  Tonathan Carpenter  Pounder  1810  13 enjamin Cornell  Commissioner of Highways  Overseer of Roads  Lowis Angevine  Overseer of Noads  1811  Elijah Angevine	Commissioner of Highways		*	*
Commissioner of Highways Overseer of Boads Thomas Cornell Assessor Nathaniel Brown Overseer of the Poor Assessor Thomas I. Cornell Overseer of Roads Toshua Underhill Fence & Damage Viewer Overseer of the Poor Tames Varian Constable & Collector Tonathan Carpenter Pounder 1810 13 enjamin Cornell Commissioner of Highways Overseer of Roads Lewis Angevine Overseer of Roads 1811 Elijah Angevine		*	1	*
Overseer of Hoads Thomas Cornell Assessor Nathaniel Brown Overseer of the Voor Assessor Thomas L. Cornell Overseer of Roads Tochua Underhill fence & Damage Viewer Overseer of the Voor Tames Varian Constable & Collector Tonathan Carpenter Pounder  1810 13 enjamin Cornell Commissioner of Highways Overseer of Roads Lowis Angevine Overseer of Roads  1811 Elijah Angevine	cateb secon			
Overseer of Hoads Thomas Cornell Assessor Nathaniel Brown Overseer of the Voor Assessor Thomas L. Cornell Overseer of Roads Tochua Underhill fence & Damage Viewer Overseer of the Voor Tames Varian Constable & Collector Tonathan Carpenter Pounder  1810 13 enjamin Cornell Commissioner of Highways Overseer of Roads Lowis Angevine Overseer of Roads  1811 Elijah Angevine	Commissioner of Highways	1		*
Thomas Cornell  Assessor  Nathaniel Brown  Overseer of the Voor  Assessor  Thomas I. Cornell  Overseer of Roads  Tochua Underhill  fence & Damage Viewer  Overseer of the Poor  Tames Varian  Constable & Collector  Tonathan Carpenter  Pounder  1810  13enjamin Cornell  Commissioner of Highways  Overseer of Roads  Lewis Angevine  Overseer of Roads  1811  Étijah Angevine			1	
Accessor Nathaniel Brown Overseer of the Voor Accessor Thomas I. Cornell Overseer of Roads Tochua Underhill Fence & Damage Viewer Overseer of the Poor Tames Varian Constable & Collector Tonathan Carpenter Pounder  1810 13 enjamin Cornell Commissioner of Highways Overseer of Roads Lewis Angevine Overseer of Roads  1811 Elijah Angevine			1	
Nathaniel Brown Overseer of the Voor Assessor Thomas I. Cornell Overseer of Roads Tochua Underhill fence & Damage Viewer Overseer of the Poor Tames Varian Constable & Collector Tonathan Carpenter Vounder  1810 13 enjamin Cornell Commissioner of Highways Overseer of Roads Lowis Angevine Overseer of Roads  1811 Elijah Angevine			1	1
Overcer of the Voor  Accessor Thomas I. Cornell Overcer of Roads Tochua Underhill Fence & Damage Viewer Overcer of the Poor Tames Varian Constable & Collector Tonathan Carpenter 120under 1810 13 enjamin Cornell Commissioner of Highways Overcer of Roads Lowis Angevine Overcer of Roads 1811 Elijah Angevine		1		
Accessor Thomas I. Cornell Overseer of Roads Tochua Underhill Fence & Damage Viewer Overseer of the Poor Tames Varian Constable & Collector Tonathan Carpenter 12 ounder  1810 13 enjamin Cornell Commissioner of Highways Overseer of Roads Lewis Angevine Overseer of Roads  1811 Elijah Angevine			1	
Thomas L. Cornell Overseer of Roads Toshua Underhill Fence & Damage Viewer Overseer of the Poor Tames Varian Constable & Collector Tonathan Carpenter Vounder  1810 13 enjamin Cornell Commissioner of Highways Overseer of Roads Lowis Angevine Overseer of Roads  1811 Elijah Angevine		1	T	1
Overceer of Roads Tochua Underhill  Fence & Damage Viewer Overceer of the Poor Tamex Varian Constable & Collector Tonathan Carpenter 12 ounder  1810 13 enjamin Cornell Commissioner of Highways Overceer of Roads Lowis Angevine Overceer of Roads  1811 Elijah Angevine	• • • •			T
Force & Damage Viewer Overseer of the Poor Fames Varian Constable & Collector Fonathan Carpenter 1° ounder  1810 1° enjamin Cornell Commissioner of Highways Overseer of Roads Lewis Angevine Overseer of Roads  1811 Rijah Angevine	•			
Fence & Damage Viewer  Overseer of the Poor  Tames Varian  Constable & Collector  Tonathan Carpenter  1°ounder  1810  1°enjamin Cornell  Commissioner of Highways  Overseer of Roads  Lowis Angevine  Overseer of Roads  1811  Rijah Angevine		Ì		
Overseer of the Poor Tames Varian Constable & Collector Tounder  1810 13 enjamin Cornell Commissioner of Highways Overseer of Roads Lowis Angevine Overseer of Roads  1811 Elijah Angevine		1	1	
Tames Varian Constable & Collector Tonathan Carpenter 120under  1810 13enjamin Cornell Commissioner of Highways Overseer of Roads Lowis Angevine Overseer of Roads  1811 Elijah Angevine		1	1	1
Constable & Collector Toundan Carpenter 120under  1810 13enjamin Cornell Commissioner of Highways Overseer of Roads Lowis Angevine Overseer of Roads  1811 Elijah Angevine				*
Tonathan Carpenter 120under  1810 13enjamin Cornell Commissioner of Highways Overseer of Roads Lewis Angevine Overseer of Roads  1811 Etijah Angevine				
1810 13 enjamin Cornell Commissioner of Highways Overseer of Roads Lewis Angevine Overseer of Roads 1811 Elijah Angevine		*		
1810 13enjamin Cornell Commissioner of Highways Overseer of Roads Lowis Angevine Overseer of Roads 1811 Etijah Angevine				
13 enjamin Cornell  Commissioner of Highways Overseer of Roads Lowis Angevine Overseer of Roads  1811 Elijah Angevine		1	1	*
Commissioner of Highways Overseer of Roads Lewis Angevine Overseer of Roads 1811 Etyah Angevine				
Overseer of Roads Lowis Angevine Overseer of Roads  1811 Rijah Angevine				
Lowix Angevine Overseer of Roads  1811 Rigan Angevine			*	
Overceer of Roads 1811 Rijah Angevine				*
Rijah Angevine				
Rijah Angevine			*	
Constable & Collector			1	
	Constable & Collector		1	*

centri												
1810	noter	<b>)</b> M	tale	ķ	2	ndon	Fen	rale	ę.	2	3	lawer
Town of Scarsdale	2					-				2	4	<b>V</b> •
Tohn 13onnet	1	2		4.5		100	100	26		45		44
Roulsen cudney		~										700
Elijah Cudney			2			3		1				
Tames Angevine		1	1			*		3				
Henry Ducenberry	1	1		1	-			,				
13 enjamin underhill		2		2								1
Tonathan Varian	1	1		-	1							2
13 enjamin Maitland	2	1		1		2			-			1
caleb Tompking	1	1			1	3	2		1			1
Tonathan Tompking					,			1				6
Samuel Fisher			2		1			,		1		2
Abraham Griffen											4	
George Dunaway			2		1		2			1		1
Enoch Tompking	2	2				2	1	,	1		1	1
Tames Varian	2				1	2					2	
Tonathan Carpenter		2	1				1	1			2	1
Ferrix Cornel		1	1					1	2	- 1		
Elijah Angevine	3		2	1		1				1		
Joseph Varian	2								1	1		
Tames Secon	2			1	1	2	2		1			
William Ward	2			1		2			1			
Thomas Cornel Tunn	1	1		1		2	1		1			
Thomas cornel	1		2		1		1	1		1		3
Tohn cornel				1		1		1				
13 enjamin Cornel	- 1	1	2			3		1	1			
Oliver Seacon				1			1	1	1		4	
Nathaniel 13 rown				,				1	1			
Alexander Baxiter		1			1					1		
John Cornel	2			1		2			1			
William Griffin	2	1	1	1		2	1	1	1			
Peter Hatfield	2							1	1			
Caleb Seacor					1	2	1	2		2		2
13 arnex Hatfield					1	1		1		1	1	5

#### John Morrell of Mamaroneck

The Estate of John Morrell of Mamaroneck included adjoining Scaredale holdings designated "The Banker Farm" 87 acres 3 roods 7 perches acquired in 1833 and "The Old Place" so called.

"The Old Place", the Macfarland farm, contained 43 acres and was acquired piece by piece.

20 acres purchased from Peter Mc Farland and Wije Anna 30 November 1796 for 2140

12 acres inherited

11 acres purchased from John McFarland and Wife Abigail
30 June 1810

The Will of John Macfarland of Scaredale gives background for events that follow.

"I give to my daughter rane morrell twelve acres of land

and the remainder part of my land such as I have not given to my son Peter by deed I give to my son John Macfarland

And I give unto my daughter Fane Morrell one Cow and all my howehold furniture

and unto my grandsons John Morrell and Nicholas Morrell all my sheep

I also give unto my daughter Margaret Crabb, iane Morrell and my grand daughter Phebe Morrell all the remainder part of my moveable Estate

I appoint my daughter jane Morrell,
my con john Macfarland and Benjamin Consell Executors"
Will G. 241

vated 27 of the fourth month 1796, the signing witnessed by Abiqail Cornell, Allice Cornell and Joshua Fowler the instrument was affirmed 7 March 1810.

John macfarland

22 April 1796 7 mar. 1810

proved

"I give unto my daughter Tane Morrell twelve acres of my land

and the remainder part of my land such as I have not given to my son Peter by deed I give unto my son iohn Macfarland "

Will G - 241

Nohn me farland 4. Abiqail his wife to Nohn morrell

30 june 1810 j 450 11 acres "Beginning at the northeasterly corner of said land at a stake by the lands of Benjamin Cornell and of Sane Morrell South ... along said Sane Morrells land to a stake by the land of Stephen Griffen ... to a heap of stones by the land of Robert Griffen, thence along land of Robert Griffen, thence along land of Bobert Griffen ... to the easterly end of a stone fence by the land of the aforesaid Benjamin Cornell, thence north forty seven degrees west along the land of said Benjamin Cornell ninety three links to the place of beginning."

192.335

#### Dehaneer - Cooper Wedding



New Year's 12 ay 1811 Susannah Augusta 12e Lancey and James Fenimore Cooper exchanged marriage vows at Heathcote Hall.

Felicitous that entered among "marriages Recorded at Butch Reformed Church, Manhasset, Long Island 1785 \_ 1878" are the nuptials of the great granddaughter of Caleb Heathcote.

Tames Fennimore Cooper Susan Augusta 12e Laney daughter of John P. Married Jan. 1, 1811

Newspaper announcement of the marriage appeared in the New-York weekly Museum January 12, 1811.
"Cooper, James, youngest son of the late Judge Cooper of Cooperstown mar. the 1st inst., at Mamaraneck, to miss Susan Augusta 12e Lancy, dan. of John 12. 12e Lancy of Mamaraneck."

The Coopers boarded the Stage for Cooperstown on their Wedding 12ay. 12redestined, their return.

## Popham - Bleecker Line

Leonard A. 13leecker
14 Oct. 9 Oct.
1786 1841
(arah Elizabeth Popham
24 Aug. 5 Aug.
1791 1882
Married 18 March 1811

	taadean	m. Pierre E.F. Macdonald	20 May
Mary Noel 13	neeckar	Mr. A DELAGE W. I. I. Manager I delage	
1.5 feb.	13 Wall		1834
1812	1890	m. Honry Moige ar.	5 Nov.
			1898
Wm. Popham	Bleecker	m. Maria Holmes Onderdon	k 15 June
< feb. 1814	4 Sept.		1845
1814	1900		
Frizabeth Por	pham 13leecker	m. Theodore f. Mallaby	19 May
27 May	15 feb.		1836
27 May 1816	1868		
Augustus 13 kg	recker	m. Alethea Hill Popham	27 May
7 Aug. 1818	4 Mar:		1851
1818	1904		
Anthony Lisps	enard 13leecker	m. Sarah 13ache 13leecker	112 my
17 feb.	14 Sept.		1849
1820	1875		
Tulia Morris	13leecker	m. wm. uxtick Onderdonk	5 Tune
funda, see say	12 Feb.		1845
15 June 1824	1451		
1824	10,00		

#### Scrap Paper Guarantees

An array of countless small papers, every one a duly signed oath of office, is in the collection of old records at Village Hall. Fading ink on each aging frugal scrap attests to determination, integrity and dedication that fashioned scarsdale foundation stones.

A random selection represents typical forms signed by Town meeting appointers vouching acceptance of an appointed post and filed to comply with requirement.

"I jiames secordo solemnly promise and swear that I will in all things to the best of my knowledge and obility faithfully and impartially execute and perform the trust reposed in me as supervisor of the Town of searchale in the county of Westchester and that I will not pass any account or any article thereof where with I shall think the said county is not justly chargeable, nor will I disallow any account or any article thereof wherewith I shall think the said county is justly chargeable wherewith I shall think the said county is justly chargeable worn and subscribed the fame of April 1811 before me Caleb Tompkins justice of the peace.

"I Tolm Cornell do Solemnly Sincerely and truly 10 ectare and affirm that I will in all things to the best of my knowledge and ability will faithfully and Impartially execute and perform the trust reposed in me as an Overseer of highways in the town of Scarsdale and County of Westchester Affirmed to the above this 10 th Day of April 1813

Tustice of the peace before me Richard Dowing

"I Enoch Tompking Town Clerk of the Town of Scarsdale in the County of westchester do solemnly and sincerely promise and swear that I will faithfully and honestly keep all the books records writing and papers by virtue of my said office of Town Clerk committed and which shall from time to time be committed unto me, and in all things to the best of my knowledge and understanding well and faithfully perform the duties of my said office of Town Clark -

Sworn and subscribed the 14th Enoch Tomphins 12 ay of April 1814 before me Caleb Tompkins

"I Nathaniel 13 rown do solemnly and sincerely promise and (wear that I will honestly and impartially assess the several persons and estates within the Town of searchale in the County of Westchester, and that in making such Assessments I will to the best of my knowledge and Judgment observe the directions of the several Laws of this State directing and requiring such Assessments to be made \_ Nath aniel Brown

Sworn and Subscribed the 18th 12 ay of April 1814 before me

Caleb Tompking

"Town of searsdak & We William Popham & George 120novan do solemnly and sincerely promise a swear that we will in all things to the best of our knowledge and Ability well + truly execute the trust reposed in us as Inspectors of common schools for the town of Scharsdale in the County of West Chester without favor or partiality Cry Poplomy

Geo. Donovano

Sworn and Subscribed this 14 day of Nov. 1814 13 efore me

Catels Tompking Tuxtice of the peace

"I caleb Tompking do Solomniyand succerely promise and swear that I will in all things to the best of my knowledge and ability well and truly execute the trust deposed in me as Commissioner of common schook for the rown of scarsdale in the County of Westchester without favor or partiality -

Sworn and Subscribed the 1th Day of April 1815 before me - 7. RV Qitt

Caleb Tomptans

"I Elijah Angevine do solemly and sincerely promise and Swear that I will in all things to the boxt of my knowledge understanding and ability well and - faithfully execute and perform the trust reposed in me as constable of the Town of Scaredale in the County of Westchester -

Sworn and Subscribed the Elizah Angevine 6th 12 ay of April 1816 before me

Caleb Tompkins first findge of the Court of common pleas for Westchester County -

do Solomnly and sincerely promise and Swear that I will in all things to the best of my knowledge and understanding well and faithfully execute the trust reposed in me as a Commissioner of highways for the Town of Scardale in the County of Westchester without Javor or partiality, and that I am a Citizon of the united states and that I am a freeholder and an actual resident of the Town of Scaredale in the County of Westchester —

Sworn and Subscribed the 15th Day of April 1816 before me

Caleb Jacor Chyah Pu onen Caleb Tompking Jonathan Varian

"I do solemnly and sincerely promise and (wear that I will in all things to the best of my knowledge and ability will faithfully and impartially execute and perform the trust reposed in me as a fence viewer of the Town of Scarsdale in the County of Westchester -

Sworn and Subscribed the Jose Mh Hatfield before we before me caleb Tompking Jashua Under hill

"I Samuel Cornell do Solemnly Sincerely and truly doctare and Affirm that I will in all things to the best of my knowledge and understanding, well and faithfully execute the trust reposed in me as a Commissioner of Highways in the Yown of Scarsdale in the County of West Chester, without favor or partiality. And that I am a Citizen of the United States and a freeholder and an Actual Resident of States and a freeholder and an actual 12 exident of the Town of Scarsdale Allimned and Subscribed

Affirmed and Subscribed before me the 18 day of April 1818 [ instice of

Peter Ferris | the Peace

"I Elijah Cudner do Solemnly and sincorely promise and swear that I will in all things to the best of my knowledge and understanding and ability well and faithfully execute and perform the trust reposed in me as an overseer of the poor of the Town of Scarsdale in the country of westchoster Chijah Culaner

April 20 1818

Subscribed and Sworn before me John 13ates Justice of the peace

312	1812	1,3	1,4	1,5	1,6	1,7	118	1,9 2	10 2
Inoch Tompking						17/1			THE
Supervisor	*	*	*	*	*	*	*	*	* ,
Town Clerk	1	*	*	*	*	*	*	*	* ,
Overseer of the Your	*	*	*	*	*	*	*	*	*
Jonathan Varian									
commissioner of Highway	5 +	*	1	*	*				,
Fence & Damage Viewer	*	*							1
Assessor			*	*					
Overseer of moads			1	*		*			
Caleb Secor			1						
commissioner of Highway		*	*	*					,
commissioner of schools	1		*	*	*	*	*	*	
commissioner of Roads			1			*	*	*	
Flijah Cudner				M.					
commissioner of Highway	4	1	1	*	*				*
Accesor					*	*	*	*	*
commissioner of Roads						+	*	*	
Overseer of the Poor			*	4	*	*	*	*	
Thomas Cornell								1	
Assessor	1	1	1	1					
Tames Varian									
Accessor	*	1	*	1	*	*			
Nathaniel 13rown								1	
Accessor	1	1	1	1	1	1	7	1	1
Mochua Underhill									
Overseer of the Poor	1								
fence & Bamage Viewer	*	1	*	1	*	1	*	1	
Accessor			1				*	1	1
overseer of Roads						1	*	*	
William Harriot	1								
Constable & Collector	*								
Tohn 13 onnett									
Overseer of Roads	*					1	1	1	
Noah Tompking									
overseer of Roads	*		*	*	*	*	*		
Jonathan Carpenter									

1813 William Popham Overseer of the Poor School Inspector 13 enjamin underhill Overceer of 120ads John Cornell Jun! Overseer of Roads commissioner of schook Richard Campenter Pounder commissioner of schools fence ? vamage Viewer Overseer of Roads John Fisher Commissioner of Schools School Impector 1814 Caleb Tompking Commissioner of schools Overgoer of Roads Overceen of the 1200r 1815 Richard M. Popham commissioner of schools overseer of moads Overseer of the Poor Accessor George 13 axter Constable Elijah Angevine Collector Constable & collector 1816 Absolom Cudner Overseer of moads

1817
Tokke Kikher
Overkeer of Roadk
George Donovan
Kehool Tukpector

1818
Samuel Cornell
Commissioner of Roads
Commissioner of Highways

1819
Tohn Lawrence
Constable & Collector

1820
1821

To Foshua

In 1812 on 5 March Benjamin Underhill and his Wife Elizabeth convey their scarsdale farm to their son Joshua for \$1 250.

"One of the said pieces begins at a white oak stump or where one formerly stood by the road leading from Eastchester to White 1° lains, thence running fouth eighteen and one quarter degrees east forty three chains and twenty links adjoining the land 1° enjamin Underhill purchased from sohn ferris thence south westerly with the land late of 1° enjamin Griffen, deceased, eight chains and one link to a heap of stones thence South eighty five degrees, ten minutes west forty nine chain and eighty links to a heap of stones by the before mentioned road thence north twenty seven degrees and one quarter and one eighth east with said road thirteen chain and six links to the first mentioned bounds or place of beginning. Containing forty two acres, one rood and thirteen rods

One other tract or parcel of land ... is described in a deed from Nohn ferris to the said Benjamin Underhill as follows: 13 Eginning at a white oak stump adjoining Samuel Crawford's corner, thence running south seventy eight and one quarter degrees east forty three chains and twenty seven links to Purchase line called or to the lands of 13 enjamin Griffen, thence north eight and a half dogrees, east eight chain and eighty six links to John Tishers band, thence north sixty two degrees, west thirty four chains and eighty five links to the road that leads from the White Plains to Kings 13 ridge, thence couth thirty nine and one quarter degrees west nine chains and eighty seven links thence south thirty six degrees, west six chains and sixty four links to the place of beginning. Containing fifty six acres and one quarter of an acre and eighteen rock of land."

225 - 418

Will of Fonathan Carpenter

Tonathan X Carpenter ~ thus Tonathan Carpenter offixed his signature to his Last Will and Testament & April 1812 in the presence of Samuel Carpenter, Rachel Baloys and John Fisher.

June 24, 1812 Rachel Baleys of Scarsdale affirmed the signing. The execution of the Will was granted, as requested, unto Noah Tompkins, William H. Cornell and Richard Carpenter.

"First I give to Esther my beloved wife
one 13ed 13edstead and 12entiful beding for the same
and a set of Courtains she to have her choice
of my beds and furniture and a horse saddle and bridle
she to have her Choice of my Horses
also to her, her heirs and assigns for ever.
Talso Give her the sum of ninety Dollars 12er Year to be vaid
to her Yearly as Longas she shall remain my widow
or a comfortable and sufficient support
for her self and horse during her widowhood
to be at her choice whether to receive it in money
or a support for herself and horse
which bequests shall be in Lieu of her right of Dower

Second I give unto My Daughter Hannah
my Deck and book case and Clock My Dineing and Tea Table
and all My silver Tea Spoons and I also Give her
two beds bedsteads Two sets of Courtains and beding
for 2 beds and I also Give unto my sd Daughter
the Sum of one Thousand Dollars in Cash
which together with the furniture above Given her
I give to her her heirs and assigns forever

Thirdly I order my Executors (hereafter named) to sell all my Estate real and Personal (Except that above given to my wife and vaughter Hannah) as soon after my vaccase as shall appear to them proper and beneficial to my salestate and Children "

Will E - 267

moneys arising from sale were allotted to pay just debts and funeral charges, secure legacies to his wife and daughter, then pay

unto my son rechard (1300 unto my son rechard 750 unto my son resemble 1050

Money remaining excepting the amount needed to provide clothing for 13 enedict for three years is to be "Equally divided between my four sons namely 13 ichard, Elisha, 13 enedict and 30 sept."

Should sale of the Estate be delayed Jonathan carpenter directs its use be shared equally by his sons Richard and Joseph who in turn should maintain his wife, daughter Hannah, and son 13enedict.

The sale, effected 1 may 1818, by the Executors reconved the dower of the widow. 13y virtue of power and authority given them Noah Tonyskur, William H. Cornell + Richard Carpenter confirmed unto Elijah Tompkins for \$10000. 13enedict Carpenter and Joseph Carpenter withessed the signing and sealing.

May 1, 1818 Elijah Tompking granted the same 145% acres, recerving the dower of the widow, to Richard & Benedict Carpenter for \$ 10000. William H. Cornell and Toseph Carpenter signed in witness.

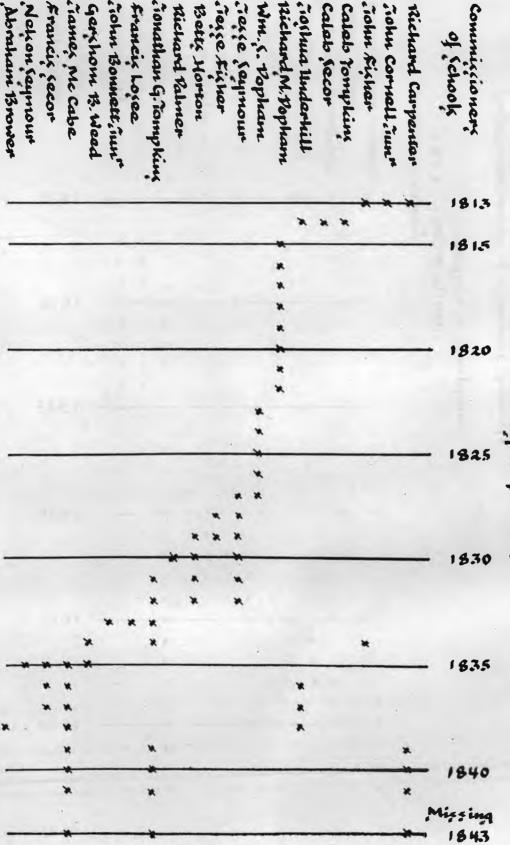
130th 12eeds duly acknowledged were recorded 7 April 1862.

12 of 1794 given Tonathan Carpenter by Tohn Gedney and wife farah save for change in names of owners of adjoining land.

พ	Bartholomew Griffen	George w.	Tompking
w	Samuel Fisher		her, deceased
SAE	forris Cornell	Thomas 7 c	
N	Noshua Hatfield	Tacob 13 on	
N	Azariah Horton	Azariah H	orton
w	13 artholomew Griffen	Toroph Ha	tfiold
12	13 artholomew Griffen	George W.	Tompkins
471	1 - 259 1794	1818	497-1+6

School Keeps

	4
The state	
The documented records bagin anow, present a shattore.	7
records	
bogin	
s bogin anow, present as	
present	
tasha ture.	
ttered	
banf .	
menta	
7,	



Banadict Carpontar	ciames willis	cionarhan G. compkins	Abraham 13 rower	Caleb Tompkins	Stophen Ward	Genchom 13. Weed	excefisher	Elijah somplans	Richa M. Popham	John Fisher	George Bonovan	William Pophain	Inspectors of schools
-	-	-	-	-	-	-	-	-	-	-	-	-	- 1815
											*	W.	
											*	×	
											*	×	
-	-	-	-	-		-	-	-	-	*	*	*	- 1820
										*	×	×	
										×	×	×	
										*	*	*	
											×	*	
-													- 1825
											*	×	
											*		
												*	
										-			- 1830
										×	×		10.00
							×	*		*			
						×		×		×			
					*	×				*			
_			_	*	*				_	*			- 1835
			×	×						*			
			×	×						×			
		*	*							×			
×	×									*			
×	*	_	-	-	-	-	_	_	-	*			- 1840
*	×									×			
×	*									×			
×	*									*			
										×			

1845

School Trustees
1833 Tohn Kisher
Tonethan G. Tompkins

Superintendent of common Schools
1848 John Fisher
1849 Orin A. Weed
1851 Richard Carpenter
1854 W. F. Tompkins
1856 William F. Tompkins

"To the Commissioners of common schools of the town of scarsdale we the trustees of school district number One in said town in conformity with the statute for the support of common schools do certify and report that the whole time any school has been kept in our district during the year ending on the date hereof and since the date of the last report for said district is ten months and that the term during said year and since last report such school has been kept by Teachers duly appointed and approved according to law.

That the amount of money received in our district from the Comunicationers of common schools during said year and since the date of last report excepting Library money is sixty six of last report and that the said sum has been applied to the payment of the compensation of Teachers employed in said district and qualified as the statute prescribes.

That the amount of hibrary money received in our district from the commissioners of common schook during said year and since the date of last report is sixteen 100 lars and sixty four cents and that the said sum has been applied to the purchase of a hibrary for the district. That the number of volumes belonging to the district hibrary and on hand on the last day of 10 ecember last is fifty.

That the number of Children taught in said district during said year and since last repport is forly nine and that the number of Children residing in our district at the last day of 12 ecomber last is seventy three and that the names of the parents or other persons with whom said children respectfully reside and the number residing with each are as follows

Tacob Carron	1
Joshua Underhill	2
Stephen Griffen	1
William Cornell	
12 avid Underhill	.3
Caleb Tompking	-
Jonathan G. Tompking	3
Frames Willis	1
Tames Mc Calse	4
Montal Seymour	2
Caleb Valentine	4
Moses Thomas	
Elijah Angevine	1
Sohn Campbell	1
Texte Fisher	3
Toseph Travis	1
Harvey Palmer	1
John Jarvic	1
13 enedict Carpenter	1
Thomas I. Cornell	2
Henry Tyler	1
Alfred Valentine	1
Daniel Mullon	•
James Hatfield	.3
John Angevine	2
George willets	2
Richard Kalmer	4
Simon Schmom	1
Samuel Cornell	2
Hiram 13enedict	.5
Thomas Ketchum	4
Elijah Tompkins	.5
Mohn 13rown	1
Roubon Brundige	,5
Tierre Hadden	4
	7.3

And we further report that our school has been visited by the inspectors of Common schools twice during the year preceding this report and that the sum paid for teachers wages over and above the publick moneys apportioned to said district during the same year amount to seventy two Dollars and eighty four cents."

Scarsdale Tanuary 1st 1840 Tonathan G. Tompkins } Tames Mc Cabe

The Report of the Trustees of School district No 1
of the Town of Scarsdale was filed 1 Tanuary 1840 by Caleb Tompkins,
Town Clerk.

solocted samples chosen from a sheaf of old hand written records filed with the Town Clerk relate to 1839 and are typical of others belonging to early years.

"I do accept the Office of Commissioner of Common schools of the Town of Scarsdale to which I was Elected at the last Annual Town Meeting in said Town."

vated April 6th 1839 and filed the same day

"I do accept the Office of Inspector of Common schools for the Town of Scarsdale to which I was Elected at the last Annual Town Meeting in said Town."

13 enedict Carpenter

April 6th 18.39

"I do accept the office of school Commissioner for the Town of scarsdale to which I was Elected at the Annual Town Meeting in said Town"

April 6 1839

Rich . Carpenter

The report for School District No.3 was filed the first day of January 1840 by Trustees Francis Losce and A.S. Underhill.

District No. 3 formed and organized in 1834 comprised part of the Town of Scarzdale, part of the Town of New Rochelle and part of the Town of Eastchester.

28 September 1839 Jonathan G. Jompkins and James Me Cabe, Trustees of Scarsdale District No.1, gave consent and signed the Resolve setting off to the Jown of Eastchester the following persons from the Jown of Scarsdale:

"Tames Griffin Jun!" the Most Northermost and his farm, Wavid Weed and his farm, Francis Losee and his farm, Calob Hyatt and his farm and John 13 onnett the most Southermost and his farm."

#### The Hecords

834		1840	
13 avid Weed	2	John Bonnett	2
Francis Losee	4	Caleb Hyatt	2
Elijah Purdy	0	Francis Losce	3
John 13 onnett	1	James Griffin	2

The one room school House, a frame structure with lost, measuring 20'x 24' is assigned a valuation of \$ 100. in the 1845 State Census. The enrollment of 35 averages attendance of 18.

Town Meeting \_ school House ties are undeclared

from 1818-1846. The last Resolve of the 1827 Meeting relates thereto

"That this meeting now adjourn to meet on the first Tuesday of April next at the House of James Varian."

1828 "at France Varianc"

1829 "at the House of Tames Varian Inn Keeper in said Town"

1830-1846 place of meeting not reported

1847 - 1848 "at the school - house"

1849-1857 "at the Fox Meadow School House"

1858-1863" at the School House"

### Popham 13 armyard

#### MERINO SHEEP

The subscriber has for sale a number of full blood Merino sheep, warranted of the genuine 13 reed, and superior quality. The flock is in high order, and may be viewed at any time on his farm at Scarsadale, Westchester County, 24 miles from New York. W. POPHAM

mercantile Advertiser - Tune 6, 1814 NYHS

Whoever may have been enticed to respond to the advertisement must have walked into this picture. The rural scene painted on a papier\_mache 12 Laque by an unknown artist is purported to be the 12 opnam 13 armyard located near 18 ectory Lane.



"The Popham Barnyard"

A map of Popham property surveyed by Richard Henwood in 1851 is in the History Alcove of the Scarsdale Public Library. It details the plan of "Locust Valley Farm", preserves its layout.

North of the House stood a Wash nouse.

A pond lay between the Poultry Yard and Cattle Yard.

A large Orchard was planted beyond.

South of the spacious lawn was an Ice House
near the Kitchen Garden.

A winding lane crossed fields beyond the Cow Yard
to Westward.

All these things and more vied for attention of the visitor. Chiefest among them the imposing mansion William Popham built for his bride Mary Morris. Its setting in a grove of Locust trees tent a dramatic touch. The house so impressive with great chimneys was elegant, truly elegant. The doorway with beautiful fanlight and with Palladian window above added special distinction.



"The Homestead"

amid Locust trees towering twice the height

of the house

Historic the land which

with six advertisements

w. Popham extended the privilege to trod.

5 April 1814

"It is Enacted by the unanimous Vote of the Inhabitants of this Town now met that no hope shall run in the Different highways in said Town Except ringed or snouted soas to prevent them from rooting or Damaging the said highways, and it shall be Lawfull for any Person Finding any hope not ringed or snouted in the Highways to drive them to Pound."

4 April 1826

"13e it enacted by this Town meeting That for the more effectually preventing damages done by Hogs in the High ways and otherwise, That two persons be appointed in this Town to take the necessary care one in the Eastern and one in the Western districts as the same are divided to work the High Ways, and that 13 enjamin Cornell be and is hareby appointed for the Eastern district and Joshua Underhill in the Western district, whose duty it shall be each in his own district, from his own Knowledge or any Complaint that may be made to hum to 12ing every and all Hogs or Hog Kind that shall appear (to) be three months old and that the persons so appointed is hereby empowered to detain all Hogs so taken until the sum of Twenty five cents for each and every such Hog or Hog kind to taken one half for his cervices and the other Half to be paid to the overycers of the Poor for the support of the Poor of said Town and the 70wn Clerk is hereby directed to give such notice by three advertisements set up in three different parts of said Town within three days after the passing of this act."

Wm. s. Popham T. Clerk

~ from Minutes of Town , Meetings



The names Griffen - fish separated by more than three score years endured, bastions to defend the historic old house standing on Mamaroneck Road from the clutches of forgetfulness.

The in between story but a shred, almost a legend, memory imprinted with tragedy lingered in the void.

One Captain De Kay, Captain George De Kay, was killed "by a fall from the dam while fishing".

The Will of Jonathan Griffen pierces the mystery of long lost years. Therein he gives his farm to his nephew 13 artholomew Griffen, son of his brother Obadiah. The Will drawn 10 13 ecember 1784, proved 8 May 1786, imposes heavy inheritance demands in return for the bequest.

On April 29, 1789 Bartholomen Griffen and Miriam his wife for & 400 mortgaged to Sampson Benson. Sunior the one hundred fifty acres bounded

"On the west by the road or highway that leads from White 12 ains to Kings bridge, on the north by lands of Tonathan G. Tompkins, on the east by the land late the property of Tacob Griffen, deceased, and the land of John Gedney and on the south by the land of the said John Gedney and John Fisher"

mig 10. 34

The weed given by Bartholomew Griffen to George We Kay is not on record. Ownership is otherwise established.

The Will of Captain George De Kay, Mariner, of the City of New York dated 14 April 1800 was proved 25 October 1802 in Westchester County Surrogate.

The tragic accident that befell is reported in the New York newspaper "Weekly Museum".

### SATURDAY, OCTOBER 23, 1802.

As Capt. GEORGE DEKAY, formerly of this city, and lately refiding in Scardale, Weftchefter County, was, on Monday, fishing on a mill dam, he was feized with a virtigo, and feil backwards from his feat. The fall fractured his skull, and terminated his existence. He was a person of the most unblemisted character, and his amiable qualities procured him universal esteem. His loss is deeply deplored by his connections,—a wife and several children with heart-felt poignancy, moura the sessions dispensation, and the tear of regret falls at the recollection of departed worth.

NY12L Rave Book Division

The prestige of George De Kay is Jurther evidenced in his stated choice of Executors ~

"... my brother William Howell of the City of New York Merchant 12 obert Morris of the County of Westchester Esquire, and wantel 12. Tompkins of the City of New York"

Administration of the Estate was granted October 26, 1802 to two requested Executors and 7 may 1803 Daniel D Tompkins was duly authorized to serve in conjunction with William Howell and Robert Morris.

George we kay bequeathed a legacy of < 2 500 to his wife catherine we kay from his versonal Estate and secured the Real Estate for his children.

An unusual phrase in the Will, twice repeated, "removal beyond Sea" pertains to his wife and seems perplexing until linked to family genealogy.

In 1791 George De 1644, son of George De 1644 and Suliana Gale and grandson of Thomas De 1644 and Christina Duncan married, married in Portugal in Lisbon. His bride Catherine Coleman was the daughter of Mr and Mrs. Sames Coleman of Ireland, County Cork who had been sent there to a convent.

Three of the 13e kay children were born in Lisbon ~ Tames Elsworth 1792, Fuliana 1793, and Elizabeth 1795 who died in infancy.

Regardless of Old World ties that possibility of return implied in the Will never occurred. The grave of catherine we kay (1776\_1806) in St. 12aul's Churchyard in New York remains as mute testimony.

At longth in the year 1814 appeal was made by the heirs, made in pursuance of An Act for the partition of lands passed 12 April 1813.

The Petition to the Supreme Court in the City of New York of Tames Elsworth De Kay, and Juliana De Kay and George Coleman De Kay by William Howell their Guardian is entered in the Minute 1300k at the Hall of Records.

In response to the appeal the Court appointed commissioners—william Popham, John Veter welancey and William Barker.
The Commissioners were ordered to make partition of the premises held in common and by the Court further ordered and directed to sell the lands at Public Auction giving thirty days notice of the time and place of sale by advertisement in one of the public newspapers printed in the City of New York.



The New-York Historical Society
Accordingly as advertised the farm was sold at auction
at the Tontine Coffee House in the City of New York on 12 Fuly 1814.

in common was struck off to George Washington Tompkins of Scarsdale for EIGHT THOUSAND AND ONE HUNDRED AND TWENTY NINE DOLLARS and FIFTY EIGHT CENTS.

reported as required the court approved proceedings and in the term of August authorized the sale as valid and directed the Commissioners or any two of them to execute a good and sufficient conveyance in law to the said purchaser.

The Deed therewith issued 23 August 1814 doubly identifies ~

first as the tract of land devised to 13 artholomew Griffen

by Tonathan Griffen by his last Will and Testament

secondly as the premises conveyed by Bartholomew Griffen and Miriam his wife to George 12e Kay by 12eed dated "the first day of may in the year of our Lord

one thousand eight hundred".

The total given includes an annexed map of a survey made sinne 1814 by 13 ridges of 12 oppleton, City Surveyors.

Volume 66 page 46

The 1814 12eed with exact and measured 120 unds contrasts sharply the brief description of 1789.

"13 Eq INNING at the southeast corner of a heap of stone by the land of Azariah Horton, and the northeast corner of Jonathan Carpenter's land and runs northwesterly with the White Plains line and the lands of said Horton and Richard Hatfield, to the lands of Enoch Tompkins to a stake at the end of a stone wall thence south fifty nine degrees west with said Tompking land eleven chains and fourteen links to a heap of stones thence continuing the same course twelve chains and four links to a birch sapling marked thence north thirty nine and a half degrees west four chains and twenty links to a wirch tree thence south thirty two and a half degrees west eight chains and sixty three links to a heap of stones thence north fifty five and an half dogrees west nine chains and eighty two links to a heap of stones by the road leading from white Plains to Kings 13 ridge thence southerly by and with the said road to the south buttment of the stone wall adjoining Samuel fisher's land thence easterly with said Fisher's land a straight line to a dogwood sapling standing near a white oak by the land of Tonathan Carpenter

then beginning again at the first mentioned heap of stones by the White Plains line and the land of Azariah Horton and the northeast corner of Jonathan Carpenter's land from thence south seventy five and a half degrees west with said carpontor's land four chains and thirty five links to a heap of stones at a corner by the woods thence south sisteen degrees east with said Carpenter's land nine chains to the east buttment of a stone wall at the southeast corner of the woods thence south seventy five degrees west with the said Carpenter's land seventeen chains and sixty links to a heap of stones thence south thirteen degrees east with said Carpenter's land fifty eight links thence south seventy two degrees west with said Carpenter's land fourteen chains and eighty seven links thence south seventy four degrees west with said corpenters land two chains and twenty three links to the road leading to mamaroneck

thence crossing said road and running south seventy seven degrees west with said Carpenter's land fifteen chains and eighty five links to a heap of stones at the northwest corner of said Carpenter's land thence south four degrees west a straight line to the before mentioned dogwood sapling at the corner of samuel Fisher's land containing within said bounds one hundred and thirty five acres be the same more or less ---."

for William Popham and John Veter 10e Lancey.

Vm. (1000en and Ezbon (1000en witnesped the signing for William 13arker.

29 September 1814 William Popham and John Veter De Lancey acknowledged the sale before Caleb Tompkins, First Judge of the Court of Common Pleas.

William 13arker acknowledged execution and delivery of the deed before Toketh Lynch, Marter in Chancery, October 1, 1814.

many and many a year later High Noon "120'clock M." marks the recording of this keystone 10eed by Rob. R. Oakley, Clerk in 1850 on April 2.

Acquisition by George Washington Tompkins brought no return of stabilized tenure. The first of May in the year 1815 George W. Tompkins and Wife, Charity, of White Plains sold, sold off quarres and 20 rods to Toseph Hatfield of the Town of Scarsdale. In the short interim bound names changed. The tract that lay on the East side of the road to Mamaroneck as the line runs northerly is bounded by lands of Tonathan Carpenter, deceased, to the White Plains line and lands of Azariah Horton and land late of Richard Hatfield, deceased, thence along land of Enoch Tompkins and George W. Tompkins to the road leading to Mamaroneck containing 91 ac. Mac. 32 rods. The small parcel across the road is bounded by land late of Tonathan Carpenter, deceased, lands of George W. Tompkins and the road - 2½ ac. 28 rods.

In 1821, May 20, George W. Tompkur and Wife, Charity, of White 12 lains mortgaged the remaining 43 acres to William Field and for \$750. The bounds William H. Cornell

North Enoch Tompkins
East Toceph Hatfield
South Tohn Fisher
to lands of
12 ichard + 13 enoch

Richard + 13 enedict Carpenter

West Enoch Tompkins

The said Mortgage was cancelled July 15, 1825.

Mig W - 22

Foxeph Hatfield and his Wife, Abigail, mortgaged their holding to Thomas Ferris for 5 400. On 26 March 1822 they lost the same by default. Foreelosure duly advertised for six months the premises were sold at public vendue. 3 Francary 1825 Thomas Ferris signed the 1200d to 130tts Horton who having made the highest bid acquired the 94 acres for 5528.

Then, 3 May 1828, 13etts Horton bought the remaining parcel of the Tionathan Griffen farm from George W. Tompkins and Charity his wife of White 12 ains for \$ 1 600. The name of George Willis replaces knoch Tompkins as bound and 13 etts Horton himself takes the place of Toseph Hatfield. Tohn Lisher, the Carpenters repeat, retain bound status. The tract is jurther identified as

" part of the farm formerly owned by George ve kay deceased and is divided into two pieces by the road leading from the white 12 lains road to Mamaroneck".

53. 383

13etts Horton and his Wije, Cornelia, of scarsdale gave sitle to the combined 91 ac. 1/4 ac. 32 rods and 2 ac. 1/4 ac. 28 rods to Elizabeth Osbrey of 13rooklyn. The parties of the first part sold the land they owned and occupied on 22 April 1833 for \$7000. Nearly every boundary name in the 1814 Deed given by the Commissioners to George Washington Tompkins is herein prefaced by land late of signing and sealing was in the presence of Thos. Osbrey and 3. W. Tompkins.

The Deed was recorded May 7, 1833 at 1/4 past 6 12 M.

50. 334

midcentury, the first of April 1850, Elizabeth Osbrey of the City of New York sold. For \$ 6 500 she signed away to Catherine 13. Fish of the City of New York the historic property.

The need of conveyance still describes the premises in terms of 1814 bounds then designates the same as lately owned by roseph Hatsield, by 13 off Horton.

All Doeds with slight adaptation by which the property of Fionathan Griffen, deceased, was sold and resold stem from a record in a Mortgage Doed given 1 October 1814 by George Washington Fompkins and his Wife Charity to William Howel, Guardian. The bounds recited therein are taken from the Doed given by Bartholomew Griffen to George De Kay in 1800. The Mortgage Doed reveals that the 1814 Doed signed by the Commissioners incorporates the habendum in exact word for word copy.

Samuel E. Lyon witnessed the signing that sealed and outdated the words "now owned by Mrs. Osbry" written by Caleb Tompkins in his memoirs.

Predged at Rick Of

Enoch Tompkins and his Wife Mary executed a series of Mortgages on farm land in Scarsdale and Greenburgh that register significant changeover throughout a quarter century.

30 April 1795

they mortgage 42 4 acres 3 rods in scarsdale

to Andrew Mc Gown for £ 150.

"BEGINNING at a heap of stones by the road loading from White Plains to New York, and running easterly to a sence on a ditch bank, thence with said fence to the most easterly post in said fence thence nearly the same course to two ash saplings and a heap of stones, thence to a basswood stump about three feet to the southward of a small butter sapling, thence southeasterly to a heap of stones on the east side of a small meadow, thence northeasterly to a heap of stones near a maple tree in the line between the Town of White Plain, and Scardale, thence northwesterly with the land of Richard Hatsield a straight line to a large black oak stump, thence to a dead elm tree by the first mentioned road and the southwest corner of said Hatfield's orchard, thonce Southerly with said 120ad to the first mentioned bounds or place of beginning." Miq + - 53

In witness

Isaac Barker

Daniel Mc Gown

Andrew Me Gown certified 8 May 1818 that the Mortgage was redeemed.

Provod 13 may 1818 before Caleb Tompking first sudge Recorded 15 may 1818 by Elijah Crawford, Clerk

7 May 1816

they mortgage 20 acres 3 roods 20 rods in Greenburgh to Tames 12 rake of Eastchester for < 300.

20 May 1816

they mortgage 42 acres in scaredale

to George Faile of Eastehester for 1600.

"13 EGINNING at a stone wall at the northeast corner of George Donovan peach orchard by the road leading from Zaxtchexter to White 12 Lainx, thence running westerly with said vonovans land as the sence now stands to the lands of 12 edict Townsend thence westerly with said Townsends Land as the fence now stands till it comes to 13 roux River; thence northerly by said river to a large white oak tree at the corner of the tenant farm in the possession of the said knoch Tompkins, thence easterly a straight line with said tenant farm to a stone set in the ground near a cherry tree by the aforexaid road leading to the White Mains thence southerly with said road to the place of beginning. Containing forty-two acres be the same more or less within said bounds."

Mtg Q - 226

The mortgaged land is the declared North bound in the Tompkins - Donovan Indenture of 1802.

The tenant farm is Parcel No. 10 on the Manor Map the so-called Bronx River or the Lancey Farm.

The mortgage is entered on record 21 may 1816 by Rijah Crawford, Clerk.

The certificate of Satisfaction is signed by George Faile and dated May 21, 1846.

8 May 1818

they mortgage 65 acres 19 rock in scarsdale

to Nicholas H. Stevens of the City of New York for & 2 500.

" lying on the east side of the road"

reading from white Plains to New York, on which said tract of land

the dwelling house is situated with other out building

"13 EGINNING at the aforesaid road near a spring in said road and at the northwest corner of the lands of George W. Tompkins, thence running easterly with said George W. Tompkins land across the meadow nine chains and eighty two links to a stone wall running northerly along the woods, thence northerly with the lands of the said George W. Tompkins as the fence now stands eight chains and sixty three links to a birch tree thence southeasterly with the lands of said George W. Tompkins and lands of Toseph Hatfield as the sence now stands sour chains and twenty links to Birch sapling thence northeasterly with the lands of said Toreph Hatfield, as the fence stands to the lands of Richard Hatfield, and to the line dividing the towns of scarsdale and White Plains, thence northwesterly with said line and the lands of said Richard Hatfield, as the fence now stands so a dead elm tree or where one lately stood by the aforesaid road and southwest corner of said Richard Hatsield's Orchard thence southerly with said road as the same runs to the place of beginning."

Mig & - 196

Acknowledged 13 May 1818 before Caleb Tompking
Entered 15 May 1818 at 70'clock A.M. by Eijah Crawford

vischarged 21 May 1846 by Certificate of Satisfaction executed by William Barker.

12 June 1821

Enoch Tompkins and his Wife Mary mortgage three pieces of land, two tracts in Scarsdale and the parcel in Greenburgh

to David Palmer and Stephen Barker for 5 621.

"THE FIRST situated in SCARSBALE is bounded northerly by land late of Richard Hatfield, deceased, easterly by lands of Toseph Hatfield and southerly by land of Toseph Hatfield and George W. Tompkins, easterly by said Tompkins again westerly by the highway containing fifty eight acres.

The second piece situated also in Scarsdale on the west side of said highway and bounded southerly by land of George Bonovan and James Fountain westerly by the River Bronx, northerly by the De Lancey farm & easterly by said highway containing forty four acres.

The third piece is situated in Greenburgh, and bounded southerly by land of said want westerly by land late of John Hart Junr., northerly by land of said James Tompkins easterly by the river 13 ronx containing twenty acres?

Acknowledged before Isaac 100ty, Commissioner

Entered by N. S. 13 ates, clerk 13 Time

Discharged May 21, 1846 by certificate of satisfaction executed by Exr. of 10.0.13 arker & 10.12 almer and recorded by Munson L. Lockwood, Clark.

ferris Cornell and Anne Cornell

ferris Cornell 1748 \_ 1816

9. 11 mo. 1773

Richard 1774 - 177-

"I give unto my beloved wife Sarah Cornell the use of one third part shereof my farm and buildings

Joseph 1776 - 1847

I give unto my son Thomas I. Cornell my farm and buildings rogether with all my moveable extate to him his heirs and assigns to enjoy with allowing my beloved wife the privilege above mentioned

Thomas I. 1779 - 1859 Amy Fisher

> 11.11. 1803 Gulielma Wood

1816 Samuel 13. 1782 - 1857

, martha 13 onnett before 11.8. 1820

I do order my son Thomas I. Cornell to pay a legacy of ten dollars to my son Samuel Cornell

and likewise a lagacy of thirty dollars to my niece Susan Morritt

Forrix Cornell and Hannah Quimby 13.. 10 mo. 1791 No Issue

and maintain my con Tokeph cornell with having the use of his property which in the hands Oftrustees James Mott John Glover and 13 enjamin cornell "

Will H . 85

Aerrix Cornell and Sara cock

15. 8 ma. 1810

No Ticue

Phabe Cornell, widow of Richard of flushing, names "Toreph, Thomas and Samuel Sons of my daughter Anne Cornell in her Will, 1786.

Anne Cornell ! Richard 4 Thomas ! Richard ? Thomas! Hannah Quimby. Quinby Sara Cock daughter of James and Phebe of Somers

#### William Sherbrooke 1ºopham

MARRIED

"Popham, William S. married Elixa C. Hill, daughter of William Hill" reads the announcement in "The Weekly Museum" of January 4, 1817.

The marriage of William Sherbrooke Popham and Eliza Carmer Hill on January 2 uniting the families set a desting that reshaped Scarsdale history.

In Scarsdale, out of Scarsdale, alternate beginning years.
Official listing places William Sherbrooke Popham in 1818 and 1819 engaged in Hardware business in New York and residing at 88 Liberty Street. After interrupted New York record he reappears in 1830 and continues into 1834 at 6th corner of Morcer.

Eliza Popham died 9 September 1834.
The family living at 1 Waverley Place numbered

William Hill Popham
Mary Morris Popham
Alethoa Hill Popham
Laura Sherbrooke Popham
Margaret Gertrude Popham
Wobert Clement Popham
Lewis Charles Popham

Gone Élizabeth Carmer (Hill) 1°0 phan daughter of William Hill and Alethea (Carmer) Hill, granddaughter of 1°cv. 1°c bert Hill and (arah (sewart his wife and granddaughter of Nicholas Gerretse and Alethea (1°s lanchard) Carmer.

memory lived on in family names repeated again and again in new generations.

In the years marked by Popham - Hill dominance much of Popham - story is Hill - story and vice versa.

#### Children

### of William Hill

#### and

### Alethoa Carmer

Şarah Ştew	art Hill	Sarah ssen	vart Hill 21 Feb. 1864 arried				
19 June	16 10ec.	15 Time	21 Feb.				
19 Fiune 1787	1789	1800	1864				
		шин	arried				
Nicholas C	armer Hill						
27 June	26 <ept.< td=""><td>Margaret</td><td>Getfield Hill</td></ept.<>	Margaret	Getfield Hill				
27 June 1789	1790	23 July	getfield Hill 31 July 1881 urried				
		1802	1881				
Alethea C	arm <b>or</b> Hill	unma	urried				
14 May 1791 unma	23 Sept.						
1791	1828	William (	tewart Hill				
шина	irried	1 Time	4 Feb. 1851 kçon				
		1804	1851				
Fianc O'No	eil Hill	sanc clar	rkson				
21 Feb.	25 Feb.						
1743	1882	Mary Hill 12 Feb. 23 0 1806					
William (	. Popham	12 feb.	23 Oct.				
		1806	1809				
12obert Wi	lliam Hill						
29 19ec.	12 April	120bert ca	rmer Hill				
120bert Wi 29 13ec. 1794	1796	20 Oct. 1809 Susan Cla	15 Tune				
		1809	1841				
Elizabeth	carmer Hill	susan cla	rkson				
23 Nov. 1796	9 Sept.						
1796	1834	Mary Kir	kpatrick Hill				
William S	. Popham	9 Tiune	kpatrick Hill 4 Feb. 1843				
		1910	1843				
William C	harler Hill	Charles W	carmer				
18 Sept.	29 Aug.						
1798	1799	Charles Me	megomery Hill				
		24 19ec.	7 July				
		1811	1874				
		Caroline G	. Hammeken				
		Marie Gre	enough Ayer				

```
William Sherbrooke Popham
              9 May
                                     18 June
                 1793
                                          1885
                 Elizabeth (Eliza) carmer Hill
             23 Nov.
                                9 Sept.
                 1796
                                          1834
                       Tanuary
         married 2
                                          1817
                 mane O'Neil Hill
             21 Feb.
                                    25 Feb.
                                          1882
                 1793
                          April
         married 11
                                         1837
                             m. Sarah Huldah Spencer
  William Hill Popham
                                                     10 Nov.
            27 June
                                                       1846
 1 Oct.
    1817
                 1880
                             m. Charles Whitehoad Carmer 15 19ec.
  Mary Morris Popham
 7 Oct.
                 20 Sept.
                                                       1847
                 1910
  nichard Morry Popham
                             unmarriod
                  22 Feb.
11 April
                   1843
  Alethra Hill Popham
                             m. Augustus 13 leecker
                                                     27 May
22 Feb.
           1 Time
                                                       1851
                             m. Lewis Canfield Platt
  Laura Sherbrooke Popham
                                                     10 May
           3 July
                                                       1853
11 May
                  1905
  margaret Gertrude Popham
                             m. Allan Sheppard Campbell
                                                     13 Jan.
28 March
            2 May
                                                       1857
                             m. Katherine Terrill Meig!
  Robert Clement Popham
                                                     22 Oct.
                29 March
11 Aug.
                                                       1861
                     1911
  Lewis Charles Popham
                             m. Annie Johnson Fleming
                                                      3 Tan.
               12 1000.
11 April
                                                       1855
  The old Popham family Bible states the Marriage 2 January 1817
was "by the 12t. nev. 13ishop Hohart of St. Paul's Church New York city".
```

## John Tompking and Rackel Knights

Nathaniel

margaret

Ruth

Edmund Edmund and Rebecca Hannah roceph Edmund *žuzabeth* John Elijah Manuah Obadiah

Tohu caleb Mary Roger

roceph peborah

susanna Mary

Trane

Stephen

Abraham Hyatt John Abraham and Mercy

Mannah and

> ~oshua Zochua and Sarah Thomas

Moses Sylvanus

Stephen 13. Abcalom

Llijah Ruth Nehemiah

Mannah

Toshua

Nathaniel

Elyah L.

roseph

Gilbert

Noah

Thomas and

Heddy

Abraham mary

idward

Hannah

Llizabeth

Zsace

Tohn

Nathaniel

Tames

Monathan Griffin Tompking and Sarah Hyatt

Caleb caleb and

Dorothy Deborah Varian

ioshua

Dorothy Elijah Varian Gabriel

Jonathan Griffin John

Phebe Ward

Enoch , annex Daniel

George Washington

Anna

Sarah

Mary

10eborah

Sarah

Angelina

Varian

William Oakley

Caleb and Elizabeth

> Edwin Adolphus

Katherine Ann

Calista

Lucinda 16.

Maria Amelia Dorothy and

ionathan Ward

Elijah and Sarah 13 arker

> Gabriel Stephen

Gilbert

Phebe Ward and

Odell

Hancy

Alexander Church

Elijah

Augustus

Phebe

mary Ann

, and

George Clinton

Sarah

Hannah

susan

Enoch and Mary 13 arker Daniel 10 and George Washington and Hannah Minthorne Sarah Church Arietta Charity Anna John Minthorn Purdy and Sarah Stark Caleb Secon roseph Griffin and 13erjamin Oakley 1) aniel 10 warmen Hannah Kulworth Caleb Deborah Hattie 13arker Francis Sarah Ann Sarah dun 13 en jamin Hannah Franklin Alathea Mangle Sarah Thomas me Gown Mifflin waniel Hyatt George Walnington kether Susan MacLaren William Mary Donovan John Ray Jonathan Clinton Griffin Either Carpenter Caleb Hyatt

13 ercha

in Barbara Church m. Sucannah irasis. Thomas Thomas Toseph in Susan Bond Gilbort m. Elizabeth Ward Mathaniel m. Susan Underhill Moah m. Melenor Underhill Moah	thiah L
and Barbara Church Noah Bishop Katurah Long Elijah Barbara Elijah Barbara Kusannah Susannah Susannah Thomas Mary	Elijah
Noah 13ichop anct 18achel Colei Elijah S. Hannah Colei Samuel Colei Noah	
žlijah s. and Beboral secor Noah s Žlijah Hanna	
Moah S. Mary S. Mary S. Mary S. Mary Land Sarah Jelen Maria Louisa	
Noah Noah Actenor Tuderhill Mangaret	

By Halves to Noah Tompkins

When Oliver Secor bought a half share of the farm once owned by William Griffen the land conveyed in 1806 was in the throes of change.

The interlude of shared ownership began 9 may 1796 when William Griffen and his Wife Priscilla sold a part share of the farm bequeathed to William Griffen by his Father.

13 enjamin Griffen of mamaroneck took title to property in his actual possession. For £ 900 he acquired "all that certain moiety or undivided half part of all the farm of land and buildings thereon ---"

M - 257

Soon after 13enjamin Griffen of Mamaroneck Son of 13enjamin and Exther (Gilchrist) Griffen and Grandson of 13enjamin and Mary (Distrow) Griffen died, died in 1799.

The Executors of his Estate sold the moiety to 13 artholomew ward. 13 artholomew ward and his Wije Elizabeth convey the moiety to Tames secor 12 Time 1805 for 55 000. That sale acknowledged 22 Time 1805 went unrecorded until 17 October 1885.

The 19eed given Tames (ecor declares the purchase by 13artholomen Ward from the Executors of 13enjamin Griffen namely his brother Gillsert Griffen and his brother-in-law William 13arker, Tunior.

1060- 240

for matching consideration, \$ 5 000, James Secor and Wije weborah of Scarsdale sold to Oliver Secor of North Castle.

1069-294

From 1 January 1806 but few the years that number ownership by Oliver Secon. His will dated 8 May 1812 was presented for probate by Nathaniel 13rown 23 June 1812.

Oliver Secon gives his Wife Helener a Horse and riding Chair and household furniture, two Good beds and bedding and the loost Room in Each house and two Cows and one third of the fast Estate

"During the time the Remains my widdow but it the should marry again then the is to give the Land and my tons Namely I taac and Noah to pay her feven Pounds Each Yearly as long as the lives."

Isaac is given a horse and saddle and Watch and Nine Hundred Pounds in money or Land.

Noah is given a horse and watch and two Cows and Thirty five acers of Land and Part of the Buildings and after the Mothers Decease to have the Other Thirty five acres what is on Divided with the Buildings with Paying one hundred Pounds for Isaac and his Sisters

and that Piece of woodland to be sold adjoining Carpenters Land this Land in Scarsdale after my 10ecease to be Priced and the Movables to be Priced

margaret Washburn,	wife of John Washburn	£ 40
Susannah Washburn,	wife of Texce Washburn	40
Daughter Sarah		150
12 aughter Anner		100
Traac		100

The Remainder of the Estate is to be divided trace drawing two chares to a sisters one ~ Sarah, Phebe, Anner, Maryan, Anna and 12eborah. James 1'ine is given f. 5 and Henry Washburn f. 5.

Calelo Tompking and Giles Simmons are named Executors.

witnessed by Nathaniel 13rown. Anna 13rown and mary Griffen the will so lately subscribed was presented for proving by Nathaniel 13rown.

Will 2 - 251

Administration of the estate of Oliver Secor effected in 1816 combines with the settlement of the moiety held by William Griffen to end the designation "undivided half part".

In 1797, December 12, William Griffen of the Town of Scaredale mortgaged his half of the To acres and 90 acres to Benjamin Griffen, Esq. of the Town of Mamaroneck for £ 450.

Hence over and over again beeds of mortgage, beeds of sale repeat the exact same bounds highlighted with moiety - Pippin Orchard - 13 enjamin Connell - John Cornell - road - John Peter De Lancey - Nathaniel 13 rown.

25 February 1799 the original Mortgage was assigned to Tonathan G. Tompkins by the Executors of Benjamin Griffen.

Mig 16 - 152

24 march 1814 the mortgage was assigned by Nonathan G. Tompkins to William H. Griffen.

Mtq 12. 609

nefault caused forfeiture.
William Griffen signed the premises to William H. Griffen

Mtg P - 609

Notice of Sale of the Mortgaged Lands was published in the Westchester and Putnam Gazette from 2 April 1814 to 8 October 1814.

Sold at Public Vendue at the Court House in White Plains
10 October 1814 Nohn Morrell, auctioneer, struck off the premises
10 Isaac Secor for 561.25 per acre he being the highest bidder.

Mig P . 611

1 Francary 1816
William H. Griffen, Assignee, conveys the moiety
to Isaac Secor for \$ 5 244.14.

1069. 298

5. Fanuary 1816

Trace Secon conveys the moiety
to William H. Griffen for 5.5.244.14.

1069. 302

William H. Griffen of Harrison conveys the moiety to ploat Tompkins of Scarsdale for 55 244.14.

1069- 305

Halinar Secor, widow of Oliver Secor, along with other Heirs sold the moiety lately owned by Oliver Secor, deceased, for 55500 to Noah Tompkins 20 February 1816.

79 acres 1 rood 39 rods N 13 enjamin Cornell E 12 oad _ White 12 lains to Mamaroneck Landing S John Cornell	91 acres 3 roods 5 rods N 13 enjamin Cornell E John 12 ter 13 e Lancey S Nathaniel 13 rown W 12 oad - Whise Plains
Nathaniel Brown W Kaac Horton, deceased Tohn Cornell	to Mamaroneck Landing

In both 171 acres 38 rods agreeable to a survey made by soremiah Mead.

Signed		Ackno	wledged
Henry Washbourn			1816
			1816
of New Castle			
13 enjamin Washbourn	9	April	1816
Margaret Washbourn	4	April	1816
of Mount Pleasant			
Cornelius Van Schoonhoven	10	April	1816
12 hebe Van Schoonhoven		April	1816
of Albany			
Heline + Secor mark	31	ман	1816
Trace Secon	9	April	1816
Ann Secor		April	1816
1seborah secor		April	1816
of scarsdale			
Tames Pine	15	Tune	1816
Sarah 1 <sup>2</sup> ine	31	May	1816
of county of orange			
			1060_ 310

Recorded 17 October 1885 at 1:25 P.M. by Roseph Miller, Register.

## Mystery Eludes Detection

On the last day of Tune 1817 a hundred years after Caleb Heathcote conveyed the 124 acres of broken record Samuel Fisher executed two related Deeds. Both Indentures confirm with finality unmistakable identity.

Monetheless, long attendant mystery lingered, survived yet another eight score suture years.

With 19eeds of Gift Samuel Fisher granted his Scaredale lands to his two Sons John Fisher and Jesse Fisher in consideration of "love, good will and affection".

"30th day of 6th month in the year 1817" contain missing pieces needed to complete the long unsolved puzzle. And the weeds become more memorable read against Quaker weath Records that keep the death date of samuel fisher "10th mo 2nd 1817 age 59.3.22".

To Fierre fisher and to his heirs and assigns forever a piece of land in Scarsdale on the west side of Post Road that leads from White Plains to New York

"All that certain piece or tract of land and premises whereon I now live, in the Town of scarsdale --
Beginning at the northeast corner of said tract of land adjoining the Post Road and adjoining land now in possession of Tames Lisher and running westwardly by and with said Lishers land until it comes to Bronz River, thence southwardly by said River until it comes to the land now of late belonging to Tonathan G. Tompkins, thence eastwardly by said Tompkins land, as the fence now stands to the Post Road aforesaid; thence northwardly by said Road to the place of beginning. Containing sixty acres of land by estimation, be the same more or less."

Also one other piece - -- on the east side of the Post 12 and "13EGINNING at the southwest corner --- at a stake and heap of stones and adjoining the land of Benjamin Maitland, running eastwardly by said Maitlands land, as the sence now stands, until it comes to a rail sence and stake E heap of stones which make the southeast corner of the hereby described land, thence northwardly by the said rail fence, until it comes to a stake and a heap of stones, which makes the northeast corner of said land thence by a rail fence westwardly as the fence now stands to a stake or heap of stones which make the northwest corner of the hereby described land, thence southwardly five rods as the fence now stands to a stake and heap of stones, thence westwardly to the Post Road aforesaid to a stake and heap of stones; thence Southwardly by the said Road two rods, thence eastwardly or a parallel line two rods wide to a ctake and heap of stones or until it comes in range with the first mentioned southerly line: thence southwardly by a rail fence to the place of beginning. Containing twelve and a half acres, of land, be the same more or less."

111 - 167

To John Fisher and to his heirs and assigns forever a piece of land in Scarsdale on the East side of Post Road that leads from the White Plains to New York

"13 eqinning at the northwest corner of the hereby described tract of land adjoining the Post Road and also adjoining the land now in possession of George Washington Tompking and running Southerly by said Carpenters land and land belonging to Thomas T. Cornell as the fence now stands to the land of Benjamin Maitland, thence westerly by said Maitlands land as the sence now stands to the land this day I have conveyed to my son iesse, to a rail fence and stake and stones, thence northwardly by said rail fence to a stake and heap of stones which form the northwest corner of the land conveyed to said resse, thence southerly by a rail sence and adjoining the land conveyed to said tesse five rode as the fence now stands, thence westwardly by the land conveyed to Terre to the Port road, thence northwardly by said road to the place of beginning.

Also one other piece of land lying in scarsdale and on the east side of the above said Post Road, adjoining at the south west corner of the hereby described land adjoining the Post road and the land of Benjamin Maitland and running eastwardly by said Maitlands land as the fence now stands to a rail fence to a stake and a heap of stones which is the south westwardly corner of the land this day conveyed to my son sesse, thence north wardly by said land conveyed to said sesse as the fence now stands to a stake and heap of stones, thence westwardly by the land conveyed to said sesse to the Post road, thence south ardly by said love road to the place of beginning.

Containing by extimation in the whole of the two above described peices or tracts of land object sixty seven acres and one quarter of an acre be the same more or less."

Thomas Cornell and Hannah Lynch 1.6.1779

<sup>19</sup>eser Margaret Gedney

> Mary Catherine (Snyder) Woodmancie

Sarah Sohn 13ates

Hexter Timothy Haviland

Samuel Ti.

Thomas Lynch Émeline Lawrence Thomas Cornell 1754\_1817

"in the ninth year of the Independence of the United States of America"
Thomas Cornell, oldest son of Peter, bought land which he and his brothers held in common bequeathed to them in 1767.

1?ichard Cornell £benezer Cornell Haviland Cornell

Thomas Cornell

2 April 1785 & 600 130 acres

N ciochua (ecor

E land in possession of John Angevine and Joshua secor

5 Benjamin Cornell ferrix Cornell

W New Rochelle Line

K - 296

In 1791 ferrix cornell for 5 shillings conveyed two pieces of land to his sons no seph. Thomas and samuel. The Deed declares he purchased the 102 acre parcel of Thomas Cornell.

N the Lancey possession of sochua secon

£ noad

White Plains to Mamaroneck

5 13 enjamin Cornell

W New Rochelle Line

The other parcel conveyed 11. 2.16 he, ferris, inherited from his father croseph cornell. 68-162

The Will of Thomas Cornell Irreals with tradition.

In keeping with the change in attitude toward Slavery
"I give my black Boy Primus free at the expiration of three years from the date of this will"

1 February 1815

His words usher in break away whereby lands long Cornell are no longer Cornell
"I fully impower and authorize my Executors to sell all my Estate both real and personal at private or public sale"

Will 13 - 380

Thomas Cornell Extr. of = Peter Cornell Tohn 13ates

to

Isaac secor

and
Anna secor

and
Deborah secor

of the Town of scarsdale

5 May 1817 \$ 4 000 443/4 acres

13 ounds are given in chains and links, but no bound names.

151 - 8

# John Popham , Son of William

Tohn Popham

1 Fan. 12 Sept.

1795 1837

Mary Thompson

12 Feb.

1798 1875

Married 14 April 1818

William 120ph	am	m. Leah Levy	
5 Feb.		′'	
1819	1862		
Louis Popher		m. Theodore 7.12ackwood	11 Suly
12 April			1837
1821	1839		
Richard Morris	Popham	m Arqui Rosanna Rich <b>e</b> r	24 Oct.
24 June	a Nov.		1850
1823	1866		
Tramer Thomps		m. Laura Harris	13 April
9 Fran.			1859
	1871		

The Will of 13 enjamin Underhill dated 22 July 1818 bequeaths one acre of woodland lying east of John 13 onnetts to his wife Elizabeth her heirs and assigns forever.

"also the one half part of my house and that part which she may choose for her use during her life, also the one equal half of my household furniture and two Cows such as she may choose, said furniture and cows to be finally here without limitation... and I order my son so shua to support both winter and Summer during her life.

I also order my son soshua to cut and cleare for my said wife sufficiently of firewood to her door and to deploy her with three bushels of wheat, twelve 13 whels of 12 ye, One hundred and fifty pounds of beef and one hundred and fifty pounds of 12 ork and twenty five dollars of money all of which said collected and early and every year during her life.

to my daughter Essama I give the other equal half of my howehold furniture to her and her heirs

further to my wife I give the benefit of one half of the garden and the one half of the Poultry"

The other part of his estate he orders to be sold. He specifies 400 to Effama, \$200 to Effama's heirs, \$100 to his grandson underhill Nelson and the residue to be divided among his sons John and David and his daughters Mary, Susannah and Effama.

13enjamin Underhill names as his Executors his son Toshua Underhill and Stephen Horton and John 13onett. He signed in the presence of 13arak Prior, Joseph Prior and Chally farrington the instrument which was presented for probate three months later ~ 19 October 1818.

WILL I - 164


	£	ree	Wh	ite,	Mal	eç .	free	2 WI	ite,	fem	ales	9		
1820 Cențuț Scarșdale	under 10	10-16	16-18	16-21	21 - 45	the and up	under 10	10 - 16	16-21	21-45	45 and up	Agricultur	commerce	wf4
Nathan H. Sewett	1				1		2			1		- 1		
Nathaniel Brown		1				1			,		-	2		
Nathaniel Barton	,						4	1		,	,			
Krophen Griffin	1	-		1				2	1			2		
Mosse underhill					-					-				
Rijah Tompkink		2		2	2							3		
13 enjamin cornell		•				,		2	1			2		12
Cornell Palmor	7								1		1	1		1
John Cornell	•						2					2		
Mary Palmer Trac recor										7				
Samuel Cornell				- 1	2						,	2		
Calob Tompking				,			•					*		
John Lawrence				~					7			7		
Richard C. Valmer	3	,					7							
Caleb Secor							• •	•						
Sarah Secor								~		7		*		
George Willis							3					•		
Nohn Hatfield	-	1				1						2		
Elijah Angevine								2.				-		
Tames Cooper					3		5	-				-		
Thomas I. Cornell	1	-	,	2	2									
Richard Carpenter				-	2							7		
Noseph Hatfield		2								77		2		
George 120ноган	12.00		1				4.5		,			-		
James Townsend							2		~		10			
William King					1		2					-		
Enoch Tompking	2	2				4			3			-		
13 enjamin Maitland	1	1	1	1		,	2.		-			2		
Cuff Fisher				-					15					
Josse Eicher					2		1	1			1	2		
Tonathan G. Tompking						2				1		1		

	Fn	20	Whil	e a	rale	u r	zre	z WI	ite.	Fen	ales	٤	6)	
1820	0	9	90	_	v.	3	0	9	_	W.	E	Ltu	2	
Census	der-	0.1	1 - 9	6.2	21-4.5	and	der	0 - 1	r - 9	1.1	4.5 and u	pricu	mm	15.5
(car, dale	77	~	•		C4	4.5	E E	~	-	तर	4.3	Ą,	3	Σ,
Tonathan Varian	2		,		3	1				2	1	2		
Tames Varian	3		1	1		1		-			1	2		
Toshua Underhill				1	1		1			2	-	2		
William Popham	2		-	.3	3	1	3		-	1	1	.3		
Sames Angevine					1	2			1			1		
Joseph Brown				1			2							
John Le Furge		1					2			1		1		
Elijah Cudner		100				1		2	2		-	•		
Henry wuxenberry				2			1		1					2
Tohn Bounett	1	1		1		1	1				2	3		187
William H. Cornell	2				1	2	1	-	2	1	-	2		
Thomas Smith	1				1	12		1		1				
John Cornell	2	2			1	2	1			-	2	2		

1822	187	12 2,3	2,4	2,5	2,6 2	7 2	8 21	9.3,0
Caleb Tompkurk								
Supervisor		*						
Commissioner of S	chook	* *	*	*	*	* 1		
Overseer of the Poo		*						
Overseer of Roads		*					. 1	
Richard M. Popham		11				2		
Town Clerk		* *	*		1			
Assessor		*					0.00	
Commissioner of so	hook	*						
Overseer of the Poo	le.	*			1			
Supervisor		1 *	*	*	*	* *		
Inspector of School	ç.				1	1	*	
Noshua Underhill		1	1	-	1 -	11.00	==	
Accessor		* *	*	*	*	* *	*	*
Fence & 12 amage Vi	2wer	* *	*	*	*	* *	*	
Overseer of the 1'00	1.		*	1	100	1 +	*	
Nathaniel 13rown				1 000				
Assessor		* *	*	4	*			
Overseer of the 100	*		19	*	*			
Supervisor		1000		-			*	*
Tonathan Varian				100				
commissioner of H	ighways	* *						
Accessor		1 *					99	
Samuel Cornell		1 1						
Commissioner of H	ighways	1 1	*	*	*	1	10	
Caleb Secon		1 1			110		-	
Commissioner of H		* *	+	*	*	*	*	
Commissioner of so	hook	† †	+	+	*			
Accessor		100		-	1	*	*	*
William Popham						1 1		
Inspector of School	Ç	* *	*	*	*	* *	*	
George Bonovan								
Inspector of School	•	* *	*	*	*	*		*
John Fisher		1						
Inspector of School		* *			1	* *	*	*
Overseer of the Poo	ge.	1 *	1	1	1	1	1	1

1822	182,2 213 24 25 26 27 28 29 30
Elijah Tompkins	
Overseer of noads	* * *
Overseer of the Poor	
Overseer of Highways	
Inspector of Schools	
Richard Carpenter	
Fence & Damage Viewer	* * * * *
Pounder	* * * * *
Overseer of the Poor	
Tolu Le Furge	
Constable & Collector	* *
1823	
Tames Varian	
Overseen of Roads	* *
Accecor	* *
Commissioner of Highway	5
1824	
Tierce Fisher	
Commissioner of Highway	
Commissioner of Schook	
Overseer of the Poor	
William S. Popham	
commissioner of Schools	+ + + + +
Town Clerk	
Assessor	
Overseer of Highways	
Elijah Angevine	
Constable & Collector	1   1   1   1   1
Constable	
1825	
Trace Second	
Commissioner of Highway	
John Bonnatt	
Overseer of Highways	
1826	
Samuel Tompkins	
Overseer of the Poor	
Commissioner of Highway	
Town Clark	1 1 1 1 1 1 1 1 1 1 1 1 1 1 1 1 1 1 1 1

1827	182,2 23 2,4 2,5 2,6 2,7 2,8 2,9 3,0
13ctts Horton	
commissioner of Highway	15
commissioner of schook	
Overseer of Highways	
Assessor	
resse seymour	
Commissioner of Schook	
Overseer of the Poor	
Pounder	
1828	
Richard Palmer	
Assessor	
Commissioner of Schook	
Elijah Cudner	
commissioner of Highway	s
fonco & Warnago Viewer	·
Overseen of Highways	
Tames Hatfield	
Commissioner of Highway	
Totaph Lawrence	
Constable & Collector	
1829	
Absolom Cudner	
Constable & Collector	
Thomas I. Cornell	
rence & Warnage Viewer	
1830	
Isaac Cornell	
Commissioner of Highway	15



"Angevine" at 13 eck and call

with lingering childhood memories Susan Fenimore Cooper reclaims "Angevine" in its hoyday. Its past is at ready summons with her Notes from "Pages and Pictures".

At the opening of the year 1820 Tames Cooper is earnestly engaged landscaping the grounds of the cottage newly built. As he plants with special consideration for beauty reverence forbids molesting graves lining a fence row. Marked with rough field stone set at head and foot the memorials lie undisturbed. Out of respect for that French family and high regard for the Huguenot colony of which they were part Cooper gives the name "Angevine" to his estate.

From the hilltop on which the cottage of "Angevine" stands encircling vistas enhance and charm ~ farms, wooded groves and a reach of sound its blue water often set with sail ships.

At the foot of the hill lives "uncle tohn H—" singled out for special mention. His small, comfortable cottage is unmistakable "its four walls each showing a different color to the sun ~ red, yellow, brown and white". He frequently comes to "Angevine" regales listeners with tales of "Godfrey's cave" and the "haunted wood". He often repeats incidents involving "continentals" "regulars" "rebels" and "rejugees".

Neighborhood traditions pale, fade in sunlight yet strangely abide hold curious sway in peaceful setting. Winding roadways lately trod by friend, by foe, remind. The daily trip to the nearest 1°ost Office at mamaroneck passes a thicket covering swampy ground. Nearby is the cave where some one had lain concealed until he could safely escape. And the roadway to the Huquenot church in New 1°ochelle goes around a hill nest a "haunted wood" where a "sharp skirmish" took place in Nevolutionary days. Many the local folk firmly believe, say "ever and anon at solemn midnight hours ghosts can be dimly seen gliding to and fro". Certain, convinced beyond all doubt they hear faint clashing of swords on stormy nights.

Frenings at "Ingerine" are spent in keeping with the times.

Often Cooper read to his family sharing the newest book from England,

arrived perhaps that very day and brought home alongwith sugar, tea

and a selected delicacy.

verchance a yeoman neighbor comes "to pass a cheerful hour

with the master of the house".

"All as they drank their glass of cider, picked over their hickory nuts, or pared their Newton pippin, had countless deeds of violence, more or less flagrant to relate, of Cow-boy and Skinner; all had some family tradition to repeat of hair breadth escapes; of daring feat, of harried fields, and houses burned."

Living among turking chadows that keep 12 avolutionary years so real one of frequent trips to 13 edford lends singular import.

"One summer's afternoon, while sitting on the broad piazza of the house, studge stay and Mr. Cooper were listening with respectful attention to the remarks of the venerable Governor stay, as he related different facts connected with the history of the Revolution. The conversation turned more particularly on the spirit of true patriotism, as shown by all classes of people, during the struggle.

Governor fiay then observed that there were men whose services at critical moments, in obtaining information for the use of the commander-in-chief had been of greatest importance and that repeatedly such service had been undertaken at imminent personal risks. He then proceeded to relate a remarkable incident of this nature with which he had been himself connected.

It was from this interesting conversation that the idea of the character of Harvey 13 irch was now drawn."

p.28 + p.29

Another day a strolling peddler, staff in hand, and pack at back stopped at "Angevine". The visit of this Yankee peddler decided the lot of Harvey 13 irch — "he was to be a spy, and a peddler"

The selscame years claim and time ill-sated whaling ventures of Cooper which link his name with Sag Harbor on Long Island.

134 olden annak cooper visited the famed port in 1819 arriving by Stage and Stopping at the Inn. There, Cooper along with the noted. Dering family and others sponsored a plan to finance whating voyages with "union shares".

In the year 1819 Cooper acquired a two\_thirds interest in the whale ship "Union" sent out in 1820 under the new plan. Its return from the whaling grounds without full cargo meant disaster.

Ended thus those periodic sojourns to sulfill longings for the sea. Had fate dealt otherwise, what a different turn his story. His lay Time at length made great, turned to grist for books years after on whating.

Long remembered these days, historic sag Harbor with pride recognizes " the world of sames fenimore cooper at the water front".

p. 8 "Built by the Whalers"

meanwhile Parcel No.5 "that certain farm commonly called the Hickories" was put under mortgage.

mortgage		Mortgagee		Entered		Liber
need	vaie	****	Amount		Discharge	1
۶-	25 June	Samuel	\$ 3 500.	25 June	16 Feb.	112-
268	25 June 1818	ionec	\$3 500.	1818	1884	194
u_	19 £eb.	William	÷ 1 189.20	22 Mar.	20 Oct.	11.
u- 98	1820	William Sholwell, Tr.		1820	1820	791
¥-	1 Mau	12obert	1 2 000.	14 Sopt.	21 1000.	201.
×-	1822	12obert Mc 13ermoll		1822	1901	171

On 1 May 1823 Tames Cooper and his Wife sold the East half of the Hickories to George Willis for \$3000. That part of Lot No.5 "which is situated on the eastern side of the highway leading from the Town of Mamaroneck to the old Post Road and which part agreed to be sold is situated on both sides of a road leading from the first mentioned highway to the Court House of White Plains, and contains by estimation eighty acres or thereabouts.

"subject to a certain mortgage by samuel sones deceased to secure payment of a certain bond now due of one thousand seventy nine dollars with interest --- and subject to a judgment in the supreme court of the state of New York in favor of Elbert H. sones Executor of samuel sones which said mortgage and judgment are to be satisfied by the said George Willis.

Toshua 13 rooks signed a quit claim release to George Willis 30 May 1823.

W - 366

Robert Me wermot likewise signed a quit claim to George Willis 30 May 1823.

W - 367

The half of Parcel No. 5 lying on the west side of the road was sold by John Townsend, Sheriff to Joshua Brooks. Under a writ of Fieri Facias Joshua Brooks, Plaintiff against James Cooper, acquired the premises for \$ 250. at public auction 24 December 1823.

The bounds

"BEGINNING at the road leading to Mamaroneck Landing, and Land of Samuel Cornell, running a westerly course by and with said Cornwell's land to the Land of Wavid Bennet, thence an easterly course by said Bennetts land to the Land of Joshua Underhill, thence an easterly course by and with said Underhill's land and Land of John Hatfield, to the road aforesaid thence a southerly course by and with said road to the place of beginning. Containing by estimation Seventy Acres."

z - 272





"The Spy a Tale of the Neutral Ground" by say-so was begun while Cooper occupied the cottage that long stood atop the hill which flanks and crowns Cooper Green.

The work completed at "Angevine" was published 17 September 1821 by Wileyand Halsted in the city of New York.

The book was hailed as the long awaited first American novel. Cooper was acclaimed both in the Old World and the New.



1984 - Marker relocated - at the Scarsdale Public Library

Kollowing publication of "The Spy" cooper resided in the City. He is listed by Longworth in the New York Directory

Tames Cooper 1822 - 23 189 Church

Tames Cooper 1823 - 24 3 13each

Tames Cooper 1824 - 25

Tames Cooper 1825 - 26 345 Greenwich

The years that seemingly broke the scarsdale tie conversely secured the bond.

In 1823 a Tripartite Indenture discloses, recites from an unrecorded Deed of bargain and sale dated 3 January 1818 regarding that part of Parcel No.8 known as "Angevine". Accordingly John peter De Lancey and his wife Elizabeth in consideration of natural love for Susan Augusta Cooper and in consideration of One Dollar paid by James Cooper conveyed the lands and premises in trust to Thomas James pe Lancey and Edward F. De Lancey.

130th named Trustocs died. Therewith the trust descended to Thomas Tames De Lancey infant son and hoir at law of the last trust survivor Thomas Tames De Lancey.

In consequence, John Peter 10e Lancey, James Cooper and Suxan Augusta Cooper, and Thomas James 10e Lancey by his mother many Jane 10e Lancey petition the Chancellor of the State of New York on 5 February 1823. They pray that the said infant, Thomas James 10e Lancey, be directed to convey all his estate and interest therein in the premises in Scardale to John Peter 10e Lancey. The Court so ordered.

In compliance with and pursuance of the Court order of 15 February the Tripartite Deed of February 21,1823 was signed. The Coopers voluntarily and of their own accord consented to make conveyance "proving to all who may be concerned that they wish not to profit by any error although they both solumenly declare they do not believe that any such error had been made."

Thus the premises reconveyed were returned

discharged of trusts in fee simple to Tolen Peter 12e Lancey.

W - 309

1826 notable in the Cooper chronology marks the year that cooper and his family begin a stay in Europe that extended over seven years.

1826 also dates a prolonged return to Scarsdale.

On 11 Tanuary 1826 John Peter 12e Lancey conveys "Angevine"

10 William Heathcote 12e Lancey in trust for Susan Augusta Cooper

and Tames Cooper.

conched in words of pathos and pride is the declaration of John 19eter the Lancey that he since the 1823 threed "hath had it in contemplation and hath intended to make and carry into full and complete effect the settlement now made."

Proof of sincertly and of integrity remains in his own words "to the end that evidence might remain upon the death of John Peter De Lancey that he had not applied to his own use or Denegit any of the rents, issues or profits or other proceeds of the said premises he the said John Peter De Lancey opened in his account book an account with the said William Heathcote De Lancey, as trustee of the said premises in which account he the said John Peter De Lancey hath entered all the receipts and expenditures since the day and year last aforesaid in relation to the said premises and intends to enter all his future receipts and expenditures in relation thereto while he shall continue the management"

Nine pages detail the trust. Told in brief ~ the proceeds, rents, is sues, etc. are to be paid yearly to susan Augusta Cennimore Cooper through the joint lifetimes of herself and husband, at her death to sames Cooper then to their children; or at Cooper's death signed over to susan Augusta Cooper. Always the right to sell is maintained or for susan Augusta to live there should she so choose.

William Heathcote we hancey assumed the trust 19 march 1828 and for near a quarter century managed "Angevine" under the Cooper banner.

#### 7ax Accoccment - 1822

The oldest Tax 12011 extant dated the fifteenth day of June 1822 for the Town of Scarsdale is at the Scarsdale Public Library.

			Value				llarş
					Real Herrona	1	Cente
			Estate	Ecrate	Extate		
	Angevine	Elijah	1260	192	1452	2	39
	Angevine	Lewis	4399	160	4.559	τ	54
	13 onnett	John	10596		10596	17	34
	13 arker	Benjamin G.		1000	1000	1	6.5
	13 rown	Nathaniel	6884	2 165	9049	14	82
	Cudner	Sarah	1976		1976	3	24
	Cudner	Elijah	6182		6 182	10	13
	Carpenter	Richa+ 13 enodict	8418		8418	13	78
	Cornell	Thomas I.	7382	543	7 925	12	97
	cooper	Tames	9684		9 684	15	8.5
	Cornell	13 enjamin	16 385		16385	26	81
	Cornell	Samuel	5700	2 202	7902	12	94
	Cornell	John	4 689		4 689	7	69
	cornell	William H.	6600		6600		31
×	Delancey	John P.	11 470		11970		59
	Disembury	Henry		168	168		28
	Donovan	George	4988		4988	8	17
	Fisher	Tohn	3593	292	3885		54
*	fisher	Tames	3392		3392		56
	Fisher	Tesse	4033		4033		61
	Fochay	Thomas	4140	316	4456		30
	Flood	Tohn		178	178		29
	Cornell	Isaac		2100	2100	.3	45
*	Griffen	noseph	7.5		7.5		13
	Griffen	Stephen	2475		2 475		6
	Hatfield	John	2.500	49.5	2 945		91
	Hatfield	Посерн	5 452		5 452		93
	Hadden	Horace	180		180		30
			, 50		, -		

	rolunda	John		49	49	9
×		Edward	125		125	21
	Maitland	13 enjamin	2 853	839	3692	6 2
×	Morrell	John	1562		1562	2 57
	Popham	William	19500		19500	32 32
	Popham	Richard M.	1000	65	1 065	1 75
	Palmer	cornell		208	208	35
	Palmer	Richard		142	142	24
	secor	Isaac	2895	1677	4572	149
		Caleb	5885		5885	963
		Sarah Widow		808	808	134
	•	Helenor Widow		1 000	1000	165
	Secor	Elizabeth		600	600	99
	Secor			600	600	99
	Secor			300	300	50
	Sacor	Deborah		300	300	50
		Elijah + Samuel	7980		7 980	13 6
	rompkuk	Rachel Widow		280	280	47
	Tompking	Hannah		1 000	1000	165
		Jonathan G.	3500	1 980	5 480	8 97
	Tompking	Calals	10 240		10 240	1676
		George W.	2 150		2 150	3 49
	Towncond	Tames	998		998	1 64
		Tonathan + Tames	7931	1 370	9301	15 27
	underhill	Toshua Exr.	2 700		2700	443
	underhill	•	5 000	950	5 950	1973
	willis		3 490	1012	4 502	737
*	Willix		5 000		5 000	8 2 6

Nathanuel Brown

Soshua Underhill

Mhe Jown of

RMOpham

Scaresdale

x Non-Resident

# Will of Fronathan Griffin Tompking

		kins, patriarch, made his Will
		He signed in the presence
		t Toseph W. Tompkins but 17 days Estate be sold. He bequeatly
Enoch		all my wearing apparel
Phebe	500	all property brought at marriage
		and property received
		from her Mother's Estate
		all homespun woolen and linen
Caleb	2 000	by reduction, 1000 on each of two
		.5 000 bonds held for farm purchased
		also interest in consequence
		of land having fallen in value
Monathan Griffin	50	,
Grandson	•	
children	1 000	to divide equally
of Elijah decid		share and share alike
Sarah		share and share alike manogany Tea Table
dan. of Enoch		<i>(1)</i>
Sarah	200	debt owed by Enoch
niece		0
waniel w	100	picture containing his likeness
Caleb Ward	600	
Grandson		
Nancy Secon	1 000	
Sarah Oakley	1 000	
George Washington	50	to purchase a clock
(caleb		
12aniel 12		
George w	1/6	of residue of estate
Namey secon	.6	, , , ,
Sarah Oakley	share	
Children of Enoch		inscrept to Enoch during ligetime
	an Machine	stay Townsking David to Townsking

He appoints sont George Washington Tompkins, vaniel 12 Tompkins, friend Isaac Hunt as chosen Executors. Proved 3 June 1823. 16-135

13 revity and diquity mark public announcement.

Tuesday May 27, 1823

101ED - At Scarsdale, in this county on Friday last,

the Hon Tonathan G. Tompkins, father of the

Vice-12 resident of the United States.

Westchester Herald - Weekly Paper - Mount - Pleasant

Friday May 30, 1823

10160 - At Scaredale, Westchester Co. on Thursday

morning last, in the 87th year of his age,

Tonathan G. Tompkins, Esq. father of his excellency

the vice president of the United States.

The New-York Evening Post

Caleb Tompkins

13orn in scarsdale

23 12 ecember 1759 8 June 1736

wied in scardale

1 January 1846 22 May 1823

Westchester County Militia

Second Regiment second Regiment

Adjutant 19 October 1775

County Militia 12utchess

Sixth Regiment Third Regiment

New York State militia

Captain

14 June 1786 \_ 15 March 1797

New York State Legislature

member 1804-1806 10elegate 1776

12 epresentative Member 1777

3 rd Congressional District

1.5 + 16 congresses Assembly 1780-1792

> pelegate 1801

Westchester County

Town of scarsdale

Supervisor 1798 - 1808 + 1822 Supervisor 1783-1794

court of Common 12 loas

Judge 1802-1807 indge 1778 - 1793 first Tudge

First Judge 8 June 1807 1793 - 1797

retired according to law Retired according to law

at 60

Law changed, life renuve Resumed the bench and presided until his death

```
Caleb Tompkins
                   13 19ec. I Tan.
                       1759 1846
                      Deborah Varian
                    8 April 14 Aug.
                                     1816
                        1770
                  married
Flixabeth Varian
                  15 bec.
                                12 Aug.
                                   1870
Nonathan Griffin
                  25 Oct.
                                 8 Aug
                                           Dorothy Smith Poterson
                                     1868 day of William Pererson
                      1796
                                           and Sarah Varian
                                 4 Sept.
                   2 Fan.
Mary
                                     1875
                      1799
Deborah
                                15 Oct.
                                          Richard Ebbets Peterson
                  24 (ian.
                                          son of William Veserson
                      1801
                                           and farah Varian
Tames
                  2R Nov.
                                 7 Fran
                       1803
Sarah
                                .s reb.
                  13 Man.
                                    1881
                      1806
Angelina
                  14 April
                                 9 July
                      1808
                                     1869
Varian
                  11 Nov.
                                           Sophia Kellog
                                18 Dec.
                                          dan of samuel Kellog
                      1810
                                           and Mary Watson
William Oakley
                  22 Feb.
                                14 Oct.
                                  1818
                      1815
                      Elizabeth P. Wavis
                   25 Sept. 11 Fan. 1786 185:
                               1852
                 married 1 January 1821
Katherine
                  10 Aug.
                                11 Jan.
                                   1858
                      1822
ward
                  25 Mar.
                      1826
```

## Will of Tonathan Varian

Not until 12 April 1823 at the demise of 13eborah (13ibble) Varian did the brother Tonathan and Tames come into their full inheritance. Never discarding widow's weeds she held claim throughout her lifetime to half the estate of Tames Varian deceased.

23 April 1823 Tonathan Varian of Scarsdale, farmer, in the presence of W. Dopham, Tohn Lefurgy and Lewis Angevine signed his Will.

Tionathan Varian requests his Executors to pay his wife 12 hebe Varian seventy dollars annually and he grants \$ 400 in lieu of dower.

12egarding real estate

"Whereas I hold astenant in common with my brother Tames Varian one equal undivided moiety or equal half part of the farm on which we now live and whereas divers propositions have been heretofore made by and between us respectively touching and concerning the purchase and sale of our respective interests of in & to the said undivided farm

This therefore my Will and desire that if my said 13 rother sames varian shall consent and agree to purchase and take my individual moiety or proportion of and in the said undivided farm and will covenant and agree to give her the sum of four thousand dollars lawful money of New York and secure the payment thereof by mortgage of the said farm to be paid to my Executors... as soon as my son samuel Varian shall have arrived at the age of twenty two years together with lawful interest for the same

but if my said Brother James Varian shall neglect or refuse to purchase my proportion of said undivided farm my will is that my Executors shall take necessary and legal steps to have the said farm equally divided according to law...<sup>77</sup>

WILL K - 232

"Share and share alike "disposes of the remainder of the estate which Tonathan Varian bequeaths to his four children ~ Samuel, Henry Astor, Susan and Andrew.

A schedule of household furniture belonging to Phebe Varian itemizes and includes

"One Bureau

two bedsteads with beding furniture and curtains belonging to the same one mahogany dining rable one do teatable six silver tea spoons six silver bery table spoons one pair brass mounted and Irons and shovel and tongs one pair cilver sugar tongs two tea pervour one carpet not made up one small spining wheel one set tea cups rea pot + sugar dish one change of linnen for two beds five of the best table cloths eight of the best napking fifty yards linnen cloth eight windsor chairs"

Nohn Lefurgy presented the Will of Nonathan Varian for probate 25 February 1824.

At the 12 ecember 1824 Term of Court of Common 12 leas a petition was presented for division of the premises by 12 hebe Varian and children Samuel, Henry Astor, Susan and Andrew Varian.

An Indonture was given 1°hebe Varian 19 August 1825 by Court appointed Commissioners namely 18ichard Carpenter, Joshua Underhill and Jesse Fisher.

26 - 57

The same day, 19 plugust 18 25, 12hebe Varian declared widow of Jonathan Narian signed title to James Varian, farmer, for \$ 6 300. The bounds as recited identify both the current and former owner.

"BEGINNING at the road leading to White Plains at the corner adjoining to the lands of William Popham late of Levi Devou and running with said Popham's land to the Bronx river and from thouse running northerly up said Bronx river to the lands of Caleb Tompkins late of Thomas Veal and from thence easterly with said Tompkins land to the lands late of John Fisher now of said Caleb Tompkins thence southerly by said Tompkins land and Basterly with said Tompkins land to the aforesaid road leading from White Plains to New York thence southerly along said road to the place of beginning. Containing ONE HUNDRED AND FIFTY ACRES be the same more or less."

26 - 61

The 12eed witnessed by Caleb Tompkins and R.M. Popham, acknowledged by 12hebe Varian the same day before Caleb Tompkins, was recorded 8 september 1825 by N. S. Bates.

A third 10eed dated 19 August 1825 relates to the premises a Mortgage 10eed. As security for \$ 2 960 sames Varian pledged his property to Richard M. Popham and John Fisher the Executors of Sonathan Varian.

Mig 26 - 359

# DANIEL D. TOMPKINS

GOVERNOR OF THE STATE OF NEW YORK 1807 1817 VICE PRESIDENT OF THE UNITED STATES 1817 1825

AND A RESIDENT OF STATEN ICLAND

AMONG MANY MERITORIOUS ACTS HE AIDED THE PASSAGE OF THE LAW ABOLISHING SLAVERY WITHIN THE STATE, ADDED TO THE FORTIFICATIONS AT THE NARROWS DURING THE WAR OF 1812, FOUNDED THE VILLAGE OF TOMPKINSVILLE; LAID OUT THE RICHMOND

Turnpike; gave the Land on which the Dutch Reformed Church was Bult and Established the first steamboat ferry from Staten Island

IN 1824 HE AND DR. VAN PELT ENTERTAINED GENERAL LAFAYETTE ON STATEN ICLAND

PRECTED BY

RICHMOND BOROUGH

GEORGE WASHINGTON BICENTENNIAL COMMISSION
JUNE 21, 1932

vaniel 12 Tompkins nover owned land in Scarsdale, but 100 sq. ft. of land once Tompkins were set apart for a memorial in his honor.



Near this spot was born June 21, 1774

waniel w Tompking

Governor of the State of New York 1807-1817 Vice-President of the United States 1817-1825

This Site Is Marked by
The Westchester county Historical Society
Through the Generosity of Charles Butler, Esq.
1927

to the Westchester County Historical Society expressly requires "that the premises hereby conveyed shall be used for the sole and exclusive purpose of erecting thereon a monument which shall at all times hereafter have attached thereto or have set in some part of its surface a tablet to the memory of waniel 12 Tompkins late Governor of the State of New York."

Regarding the site col. Raymond 7. Tompking briefs a letter written by his uncle William Peterson Tompking 1826-1919, son of 7.4. Tompking 1796-1868.

"When Jonathan G Tompkink 1736-1823, my great grandfather removed from the home of Captain Jonathan Griffen, there was no house in the vicinity that could be hired except an old log house on the farm of one Isaac Vaile. He moved into this house and there 12 aniel 12 was born in 1774.

After the war, the Vaile property was bought for my grandfather and on which he built and lived the most of his life. That is the place on which I was born on 17 August 1826 and on which I grew to manhood. I have both played and worked around the cavity which marked the site of the old log house and which was an apology for a cellar.

That is all as familiar to my mind as it was sixty years ago."

The family story as related in 1965 by col. Tompkins includes recount of an incident that occurred not later than 1912.

"from a position on the White Plains Post Road slightly North of the Daniel 12 Tompkins Marker my father designated a house to the West of the Post Road and at a higher elevation as the old house. It was my understanding that this old house had been the home of my father's grandfather T. G. Tompkins 1796\_1868, the eldest son of Judge Caleb Tompkins.

My father stated further that there had been an older house in back, to the West of the old house.

I distinctly remember that the old house as it faced Post Road had a break in its roof line. The left or south section was not as tall as the right section. I would say this house was around 100 to 150 yes. distant."

#### DANIEL 10 TOMPKINS A GREAT AMERICAN

SON OF A REVOLUTIONARY PATRIOT 130RN IN FOX MEADOWS (NOW SCARSDALE) N. Y.

TUNE 21, 1774

DIED IN TOMPKINSVILLE STATEN ISLAND N.Y.
TUNE 11, 1825

GOVERNOR OF NEW YORK STATE 1807 \_ 1817 VICE PRESIDENT OF THE UNITED STATES 1817 \_ 1825 MILITARY COMMANDER OF THE THIRD MILITARY DISTRICT OCTOBER 14, 1814 GOVERNOR TOMPKINS SUSTAINED THE CREDIT OF THE UNITED STATES GOVERNMENT WITH HIS PERSONAL FUNDS, AT A TIME WHEN THE 13ANKS OF NEW YORK REFUSED TO LOAN TO THE GOVERNMENT ON 175 NOTES, WITHOUT HIS ENDORSEMENT.

A GRADUATE OF COLUMBIA COLLEGE 1795.

A MEMBER OF THE STATE CONSTITUTIONAL CONVENTION 1821

PRESIDENT MADISON HANDED HIM THE PORTFOLIO OF SECRETARY OF STATE, WHICH HE REFUSED. FOUNDER OF THE NEW YORK STATE HISTORICAL SOCIETY AND CHANCELLOR OF THE UNIVERSITY OF NEW YORK.

DANIEL 10 TOMPKING HELD NOT ONLY THE OFFICE OF GOVERNOR OF THE STATE, 1841, WAS PAYMASTER QUARTERMASTER, COMMISSARY, AND GENERAL 1015TRIBUTING AGENT FOR THE STATE OF NEW YORK AND THE UNITED STATES

ERECTED BY
THE LINITED STATES DAUGHTERS OF 1812
OF THE STATE OF NEW YORK

NOVEM13ER 2, 1939

	ñoseph Gr	issen	
16			
	1773	1825	
	Philadelphi		1) aughter of
2			Abraham miller
	.Δ.μη. 1773	1852	Phobo Hawkhurst
			The 3 acre woodland lying in Scarsdale
			bequeathed by ioseph Griffen to his son
	iane		To seph likens to a Griffon trademark.
20	ruly.	25 May	Convoyed by Phila Griffen
	1796	1869	widow of Joseph
			+ Others
	12 aniel		Miram Benedict
4	April	16 Aug.	+ Wife Mane M.
	1798	1876	Charles Griffen
			12 hebe Griffon
	Charles		to Daniel Griffen
2	мач	28 Tuly	17 June 1826 along with 15 acres
	1800	1831	in Mamaroneck. The plot is described
			"13 EGINNING at the Southwest corner
	Abraham		thereof near a lane and adjoining land.
2	July	भ त्राप्य	of stephen Griffen to the land of said
	1802	1805	Daniel Griffen (the party of the second
			part to those presents) thence easterly
	1 <sup>1</sup> habe		by the northern bounds of the town
16	Feb.	15 Nov.	of MAMARONECK along the land
	1805	1892	of the said Baniel Griffin to the place
			of beginning. Containing three acres
	Elizabeth		of land be the same more or less.
22	rob.	20 Oct	TOGETHER with the lane or bar way
	1807	1807	leading from the last mentioned tract
			of land across the land of the said
	Sarah		Stophen Griffin and land of
	Aug.		13 enjamin Cornell to the highway
	1808		leading from White Plains
			to Mamaroneck."
			·

#### 12 obert & Joseph 5 John 4 John 3 John & Edward

Robert Griffen

Robert Griffen Giles Seaman 23 Sept. 1809 \$ 1 000 salt 34 acre
moadow
Mkg L - 167

On the first day of the fifth month in 1817 Stephen Griffen and his Wife Ferusha signed a Mortgage 12eed to William Underhill of North Hempstead, Queens County.

To secure receipt of so 1 000 they pledged that farm on the ridge bequeathed to stephen by his Father To seph.

	52 acres + 1/2 + 14 rods		22 acres 2 quarters 10 rocks
M	Moseph Cornell	M	John Monel
E	Tohn Mc Callon		13 enjamin cornell
5	mamaroneck bound	.5	mamaroneck bound
W	John Cornell	W	John Monel

"... excepting the small parcel from the first plot conveyed by Foseph Griffen deceased in his life time to his son Foseph Griffen "

meq 12 - 194

The 1826 Assessment Roll for the Town of scarsdale

The 1817 mortgage was never lifted during the lifetime of Stephen Griffen — the date of satisfaction 3 May 1851.

iano Griffin
6 iiune 25 may
1822 1824
proved

Bequests of Jane Griffin, widow of Joseph Griffen, are twofold ~ to her Grandchildren, to her Daughters.

regacies to her Grandchildren, minors, she directs be put at interest and paid severally upon their reaching lawful age.

The remainder of her estate is to be divided between her Daughters Abigail Miller and Elizabeth Miller.

#### Grandchildren

Children of Toseph	fiane 13avid Charles 1 <sup>3</sup> hebe Sarah	\$ 25 12.50 12.50 12.50 12.50
Son of Abigait Miller	ñoseph	2.5
Son of Staphan	пореры	25
Daughter of Elizabeth Miller	ane	25
Son of 13 enjamin	ñoseph	2.5

Tane Griffin nominates and appoints her brother Benjamin Cornell and her son Stephen Griffin, Executors. Witnesses

12ermelia Cornell 12orcas Cornell Mary F. Cornell

Will 16 . 267

#### Election Costs

An old expense record

Expenses of Election for 1826

Assessors

Nathaniel 13rown Toshua Underhill William S. Popham

3 days each at \$1.25 per diem \$11.25

Empectory of Election for 1826

Nathaniel Brown Toshua Underhill William S. Popham 12. M. Popham 3 days each at sper diem

\$ 12.00

Tax Accessment 1826

The oldest Assessment Roll for the Town of Scarsdale on file at the Village Hall is dated 14 June 1826.

		No. 0	Quality,	Value of Real	Personal	Value of R + P wollars
Angevino	Elijah	41	Q,	Exate 615	13.5	750 162
,,				<b>V</b> , <b>v</b>		(6,0)
Bonnett	Tohn	202	2	5050		5050 1088
13 arker	13 anj 4 G.				566	.566 129
13rown	Nathaniel	121	1	3630	3932	7.562 1629
cudner	Karah widow	60	3	1200		1200 258
Cudner	Elijah	160	2	4000		4000 862
Carpenter	R+Co	145	1	4350		4350 937
cornell	Thos. I.	150	2	3750		3750 808
cornell	Samuel	114	2	2850	274	3124 673
cornell	13 enjamin	311	2	7775		7775 1675
Cornall	wm H	204	2	5100		51001099
Cornell	John	92	2	2300		2300 496
Cornell	Trace				2000	2000 431
130 Lancey	Tino P	306	2	1650		7650 1655
Donovan	George	100	*	1.500		1500 323
Fisher	Sarah	8.5	2	2125		2125 458
ficher	Mary widow				250	250 054
Licher	Tohn	68	2	1700	149	1849 399
Eigher	Loite	72	1	2160		2160 465
Griffin	Stephen	67	2	1675		1675 361
Hatfield	Tames	60	2	1500		1500 323
Hatfield	John	97	3	1940	1278	3218 693
Horton	13 ett.	9.5	1	2850	318	3168 683

	Lawrence	Joseph	130	3	2600	162	2762 595
		Hecter, Widow	5	4	75		73 16
		13enju	52	- 1	1560	234	1794 384
×	Morrell		42	3	840		840 187
	Valmer	Richard				60	60 13
	Popham		202	2	5050		50501088
		R.M.			210	100	310 0067
	Popham		98	2	1960	55	2015 434
	_	Eficher Ext.				4625	4625 995
	Seymour	reise	1.10	2	2750		2750 592
	Secon	Isaac	45			2244	3594 7 68
		Helenor, Widow				1000	1000 215
	Secor					200	200 43
		Deborah				200	200 43
	•	Caleb	125	2	3125		3125 672
	Secor					600	600   29
	E+S.	Tompking	171	,	5130		5130 11 16
	Tompkins					300	300 64
	Tompking					1050	1050 226
	Tompking		144	2	3600		3600 376
×	tompking		40	2	1000		1000 215
		anothan G.				200	200 43
	Townsend		25	2	625		625   35
	Varian	Tames	150	2	3750		3750 8 0 8
		Phebe, Widow				390	390 84
	underhill		100	2	2500	430	2930 631
	Underhill	Mochua Exm	88	4	1320		1320 284
	willis		123	2	3 075		3075 663
	Willis	George	150	2	3750		3750 8 08
	De Lancey	ano 12	59	2	1475		1475 3 4 1
	13rooks		80		1600		1600 367
					111,065	20,752	131,817 28,457
		Nathaniel 13ro	wn 1				
		Toshua under	will (A	«ec	core	£il	led Nov. 25
		William S. Popl	iam (* '		•		1826

# The combined holdings of the Cornell Family total 871 acres, one-fifth of the Scarsdale area.

Thomas I.	150 acres	Forris	Toreph	Richard
Samuel	114 acres	forvix		Richard
	311 acres		18 enjamin	
William.H.	204 acres	Stephen	13 enjamin	Richard
ñohn	92 acres	Isaac	Toseph	Richard

### fisher Street / Fenimore Road

In 1827, October 11, Twelve Freeholders of the Town of Scarsdale met at the School House near the Dwelling of Tesse Fisher in response to a notice about laying out a new road.

The route proposed for a public road three Rods wide was to commence

"at the said Post Road and north of line of said Posses Eigher and running said line westerly as the sence stands till you come to a heap of stones on the wall marked thence a northwesterly course over the land late of Fiames Fisher deceased a straight line to a stake and stones by the edge of the low ground, thence westerly to a stake and stones on the east 13 and of 13 ronx River and line of the Town of Greenburg the said road to be on the northerly side of said boundaries."

Signed by

Thomas I. Cornell
Thomas I. Cornell
Tohn Bonnett
Nathaniel Brown
Isaac Secor
Benj. Maitland
Samuel Cornell
Botts Horton
Richard Palmer
Tames Hatfield
Tesse Soymour
Caleb Tompkins

Eleven subscribers were sworn or affirmed before Caleb Tompkins.

Caleb Tompkins was sworn and subscribed before 12. M. Popham.

Mohn Cornell and Alice Williams 12 November

1763

margaret 1765 - 1831 Trace Horton

William Anderson

Isaac 1767-1832 Sarah 13ennett

1769 d. young phebe

mary David Mann

Samuel Hackell

12hebe -1774

Sarah 1775-1843 Joseph Varian

Zlizabeth 1779 - 1863 Tiames Varian

John L. 1781-1849 Margery Williams

Hannah Anderson

John Cornell 1743 - 1827

The farm on Horse Ridge bequeathed to John Cornell by his father Toreph, he in turn devised to his son Isaac.

"... all my lands and rights to lands unto him his heirs and assigns forever provided he complies with this Will and also all my live stock and farming utencits of every kind and one bed and beding

he must pay all my just debte funeral charges and expenses os cettling my estate and the following legacies

it is not for want of love and affection that I do not give a legacy to my daughter Mary Hargil but considering the it to well provided for that she would not desire it out of my modert errate

I give unto my waughter Sarah Varian two hundred and fifty dollars to be under the care and charge of my Executors

I give unto my paughter Luzabeth Varian two hundred and fifty dollars

I give unto my (on John W. Cornwell five hundred dollars expressly for the payment of a debt he owes to him my (on Isaac Cornwell and if there should be a surplus after the payment of Isaac Cornwelk just demands then to pay such surplus to the said John W. Cornwell

I give unto my Grand Daughter Alice Cornwell one Bed and Bedding and Jurniture one hundred dollars when she arrives at the age of eighteen years old

I give unto my Grand Son
Frohn Cornwell two hundred and
fifty dollars when he arrives
to lawful age and the interest of it.
I leave with my Executors to apply
to the best of their judgement
until he arrives to lawfillment
for his schooling or otherwise
as they may think most beneficial?

John Cornwell of the Town of Scaredale named as appointed Executors "my kinsman 13 enjamin Cornwell, my Son Isaac Cornwell and my Son In Law James Varian".

The Will signed 4 May 1825 in the presence of Permelia Cornwell, 12hebe Griffen and John Cornwell was presented before Ebenezer White 6 December 1827 by 12ermelia Cornwell.

L . 185

Logacy Unclaimed

Lore betraying an ancient heritage from the days of Siwanoy dominion is found, twice told in Mortgage Libers.

In 1822 13 enjamin Cornell mortgaged the "Old Farm" so called.

Again in 1829 he mortgaged the same land.

130th 13eeds repeat identical bounds save that the "wild cherry tree" of 1822 by 1829 becomes "a wild cherry tree stump".

In matter of fact fashion appears the clue revealing

the location of the Indian site.

"The first piece of said land lies on the east side of the road leading from Mamaroneck to White Plains and begins at a wild cherry tree adjoining said road and the land of Samuel Cornell and runs an easterly course along said Cornell's land to the land of John 1? Delancey thence southwestwardly to a rock near an Indian burial ground and thence on the same course to a stone wall thence more westerly with said wall until it comes to the stone wall on the south side of the lane thence southerly with the pond lot until it comes to the aforesaid road thence northerly with said road until it comes to the said road thence with said lot until it comes to the said road thence with said lot until it comes to the said road thence with said lot until it comes to the said road then along said road to the place of beginning."

Mig 32-190

Tavern Days

In June 1828 James Varian was granted licence to keep an Inn or Javern by the Commissioners of Excise ~ namely 12. M. Popham, Jown Supervisor, and two Justices of the Peace Caleb Morgan and William G. Mead.

Likewise in 1829 the Commussioners of Excise granted licence. Nathaniel 13rown, Town Supervisor, signed along with Gilbert Oakley and Caleb Tompkins as Tustices of the Peace.

"Resolved that the said Commissioners have satisfactory evidence that Tames Varian of the Town of Scarsdale to whom licence is granted to keep an Inn or Tav<sup>n</sup> is of good Moral character and of sufficient abilities to keep an Inn or Tavern, and that he has Accommodations to entertain Travellers, and that an Inn or Tavern is absolutely necessary at the place where he resides or proposes to keep such Tavern, — for the Accommodation of Travellers as aforesaid witness our hands the 5th Day of May 1829."

Nathaniel Brown

Gilbert Gateley Commissioners

Caleb Pompking & Excise ~

The Resolve is filed along with the Oath
of the three Commissioners of Excise.
Nathaniel Brown sworn before Gilbert Oakley Tustice of the Peace
Gilbert Oakley sworn before Caleb Tompkins Tustice of the Peace
Caleb Tompkins Sworn before Gilbert Oakley Tustice of the Peace

KNOW ALL MEN BY THESE PRESENTS, That we
James Varian and Richard Talmer of the Standals
Janen of Seles Sale in The County of west whether -
are held and firmly bound unto the people of the State of New-York in the sum of one hundred and twenty-five dollars, to be paid to the said people, for which payment well and truly to be made, we bind ourselves, our and each of our heirs, executors, and administrators, jointly and severally, firmly by these presents. Sealed with our seals. Dated the 3 day of May one thousand eight hundred and hirty  Whereas the said dannes Naman intends keeping an inn or tavern at his Builling house in Seal tourns and wines to be drank
Now, THEREFORE, THE CONDITION OF THIS OBLIGATION IS SUCH, That if the said during the time he shall keep an inn or tavern, will not suffer it to be disorderly, or suffer any cock-fighting, gaming, or playing with cards, or dice, or keep any billiard table, or other gaming table, within the tavern so
by kept, or in any out-house, yard, or garden, belonging thereto, then this obligation to be void.
Sented and delivered in the presence of January Jahren Pulmen
We, the undersigned, forming a board of commissioners of excise for the town aforesaid.  Approve of the security to the above bond as sufficient for the purposes intended.  Sathaniel Brown Supervisor  Gilbert Calley  Fathund Solsma Zolustins
Faithund Solmu Lausturs

#### Cudner ~ Thrice Cudner

The Will of Mikiah Cudner witnessed and signed 8 March 1798 and proved 23 April 1803 belongs to decades when Scarsdale years are noticeably marked by change, changeover to next generation.

tre long the name of Cudner despite bid for continuance slipped into the Past, became remainleared history.

The fate that befell the large (caredale farm devised by Mikiah Cudner to sons Elijah, Reuben, Richard is detailed in Wilk, in Land Records - Deeds of sale and Deeds of Mortgage.

Richard Cudner of Eastchester sold a part of Parcel No. 12 to Elijah Cudner of Scarsdale. Phebe Angevine and Joshua Underhill witnessed the sale July 1, 1803 whereby Elijah Cudner for \$ 1061.56 acquired 38 acres 2 roods 35 perchas bounded

"Fastward by a lot of land given to the said flijah Cudnor by will being a part of the aforesaid farm, southward by land occupied by Reuban Cudner, also a part of the aforesaid farm and the land of stephan Bates, westward by the River Brunx and northward by the land of Richard Morris"

4 - 230

The farm bequeathed to Nouben Cudner who died 12.8.1813 came under specific directives of his Will dated December 7,1813 and proved 15 February 1814.

"I give and bequeath to my beloved wife (arah Cudner the use and benefit of all my real totate during the term of her remaining my widow.

"I also will and direct that immediately after the decease of my beloved wife or her marriage day my Executors make sale of all my real estate.

"at the decease of my daughter sane wife of Peter W. Bonnett I give and bequeath the Principal Sum arising from the Sale of my real estate which may be loaned out for the benefit of my said daughter sane or may lay in the hands of my Executors to the Heirs of my Said Daughter same"

Will 13 - 144

Rouben Cudner nominated John 13 onnett, 13 ishop Sherwood and 13 ishop Underhill as Esscutors.

mortgage cast darkened shadow on land flijah Cudner held by inheritance. I may 1821 flijah and his wife fether signed a Mortgage weed to James 13 arkor, Merchant of New York City. To secure payment of \$1000 they granted 55 acres 3 roods 7 perches and 46 acres 3 roods 25 perches the two parcels minutely described in chains and links.

Mig W - 23

On 14 June 1825 a second Mortgage given for \$ 575 to Philemon Halsted of 124e was secured by the same premises.

Meg 26 . 252

At length Mortgage liens and other indebtedness forced foreclosure. The Court authorized Sale and the Sheriff advertised the lands and premises.

16 June 1829 Elijah Cudner and wife Exther, daughter of Samuel Crawford, signed over the farm of 140 acres declared "in the occupancy of the said Elijah Cudner and Aloxalom Cudner". The 10 ced to Richard M. Popham of Scarsdale and to Allan Mae 10 and of White Plains signed in the presence of J. W. Tompkins and acknowledged before J. W. Tompkins and acknowledged before J. W. Tompkins

36.247

The Mortgages were assigned to G.W. Tompkins. Malsted on 15 April 1830 and 13 arker 26 April 1830.

mig 38-265+264

The Assignees, Richard M. Popham and Allan Mac Bonald, for the consideration of s 3000 executed a Beed of Sale to Foseph Warren Fompkins dated 1 May 1830.

39 - 361

Two years to the day, 1 may 1832, the 140 acres were again sold, resold by Troseph W. Tompking as two separate plots as divided by the 190st 120ad.

For \$2100 David Weed, late of Putnam County but now of scarsdale, bought the 55 acres on the East side of the road "bounded and described as follows on the north by land late of John D. De Lanceydoed., on the east by land of John Bonnett on the south by land of John Bonnett, & on the west by the aforesaid post road.

CONTAINING by estimation FIFTY FIVE DONES."

46 - 80

Francis Losee bought the tract on the west side of the road for \$ 1.500

bounded and described as follows on the north by land of Wm. Popham, and land late of John P. De Lancey, deed. on the west by Bronx river, on the south by land of the widow Sarah Cudner & land late of John Bates, deed. & on the east by the aforesaid post road --- containing by estimation 85 acres.

46 - 83


### Mamaronach Preparative Meeting 1828 Orthodox

Adults Richard Mott Samuel Carpenter Hanry Griffise Richard Carponter James Boyd Tirael Carpenter Elijah Tompkins Samuel S. Cornell Daniel Griffin Benedict Carpenter Irrael 1. Palmer Alsigail Mott Phila Griffin Margaret Cornell Rebecca Carpenter Halan Secor Mary Griffin Esther Carpenter Rachel Tompking Hannah 13. Mott Mary Dougarty Panielia Dougarty Lydia Dougerty Hellen 13oyd Ann (ecor 13eborah Secor Hannah Cornell Martha Palmer Anusa Griffin Phaba Griffin Karah Griffin Rackel 13aily Sarah Baites Hannah Flandreau Letitia Carpenter Hannah Tompkins Sarah 13 lades

Minor(
(tephen Griffin
Richard C. Cornell
Richard F. Mott
Edward Palmer
Maria Palmer
Caroline Palmer
Hannak Palmer
Robacca Jana Cornell
Elizabeth Cornell

# Mamaroneck Preparative Meeting 1828 Hicksite

Adults	Minors	
Adults Samual Tilus	minors Thomas H. Burling	16
Benjamin Cornell	William Cornell	9
William H. Comell	Charles Cornell	8
John Schureman	Henry Cornell	-5
13 enjamun f. 13 urling	Robert Cornall	3
Thomas H. Burling	John Griffan	16
rosaph Carpenter	13arnard M. Fowler	17
Samuel Willets	Jonathan Carpanter	1.5
Trace recor	Samuel Burling	2
Joseph Schureman	William Burling	.3
Richard Titus	John Willets	6
Robert Titus	Edward Willete	.5
Samuel Bowne	William Secor	6
Thomas I. Cornell	Mary & Cornell	71
Stephen Griffen	Mary Cornell	16
roseph Griffen	Lydia Titus	71
1ºhalsa Miller	Rebecca Titus	15
Mary Titue	Catharine H.13urling	14
Elizabeth Fowler	Mary F. 13 urling	10
Pamelia Cornell	Ann Louise Burling	12
Martha Schureman	Susan Matilda Burling	8
Tarucha Griffan	Rebecca I. Burling	6
Elizabeth Burling	Ann 13urling	11
Hannah Burling	Henrietta 13urling	6
Catharine Hosier	Eliza Ann Secor	11
Anna 13 humer	mary Cornell	10
Gulielma Cornell	12hebe Cornell	6
Margaret Carpenter	Deborah Secor	7
Hannah Willate	Exther Secon	3
Ann Secon	mary Schuroman	12
Ann Titus	Rether Carpenter	12
Elizabeth Titus	Hannah Griffen	17
Esther Titus	Fliza Willets	3
Mary Titus		
13 aborah Cornell		
Abigail Griffen		
Mary Palmer		
Sarah 13eal		
Keziak Darby	0.45	
•	437	



MAMARONECK'S OLD MEETING HOUSES

of 7 mo 1828
"mamaroneck preparative meeting held under the trees in the meeting house yard, in consequence of friends being deprived of the use of thier meeting house by those who have separated from us the 3d of 7th mo

And knowing from report that disaffected members of our meeting have put bocks upon the doors of the meeting house and keep them locked \_\_\_\_\_ Two friends were deputed to go on the meetings behalf \_\_\_\_ to make a short statement to them if it was agreeable

- The friends were desired to with draw while they deliberated whether to hear them or not.

After a short time they were informed they might communicate... again requested to withdraw and after some time were invited to hear the decision. Samuel Titus... on behalf of those assembled... concluded to say that they know no monthly meeting but that of which they were members...

3d of 7th mo 1828

Richard Carpenter the Clerk of this Meeting
being one among those who have sapperated them solves
from us we therefore Release him from being Clerk
to this meeting and Appoint William H. Cornell
to that service for one Year "

"friend; being still deprived of the use of thier meeting house the preparative meeting was again held under the trees in the meeting house yard "

"Friend's being still deprived of the use of thier meeting house the preparative meeting was held in a stable in the meeting houseyard."

10th of 9 mo 1828
12 we have meeting
"Friends of mamaroneck preparative meeting --and left at liberty to put up a suitable building
in the west end of the yard for their own "

"When those of our friends, who have sepperated them selves from our society, were about laying the foundation of a new meeting house in our meeting house yard, we made them the following 12ropposition.

We the subscriber members of the society of friends belonging to mamaroneck 1'reparative meeting being desirons of making an anicable and just settlement between themselves and those of our members that have withdrawn themselves from the aforesaid meeting 1'ropose and offer them, the following terms in order for settlement in relation to their claim or Interest in the meeting house and lott of land....

We will furnish tham with a piece of ground to the west of and adjoining the school house latt Containing one half as much ground as is now contained in said meeting house lott or if they preser it, as much land adjoining samuel scornells, and give them a good title to the same, and in relation to the meeting house and stables we agree to have them appraised — we do hereby agree to pay the one Equal half thereof ---

raleasing to us their Interest in said house and Land ... against any future claim or molestation ...

Signed the 19<sup>th</sup> day of 9<sup>th</sup> mo 1828 by the following friends

Samuel Titus
William M. Cornell
Thomas M. Burling
Thomas T. Cornell
(tephen Griffen
Isaac Secor
13 enjamin F. Burling
Toceph Carpenter
13 enjamin Cornell

2nd of 10th mo 1828
"It was imited in believing it best that a 13milding should be erected for a meeting house agreeably to the minute from the Monthly meeting, and Henry Griffen, Daniel Griffen, Elijah Tompkins Richard Carpenter and Samuel S. Cornell are appointed to superintend the building, and they are authorized to have on the meetings account such sum of money as may be necessary for the purpose"

4th of 12th mo 1828
"The new meeting house being now completed
the preparative meeting was hold in it, and
samuel S. Cornell 4 Benedict carpenter were appointed
to take the necessary care of the house and yard
for one year "

```
15t of 15t MO 1829
a loan of < 300 has been obtained"
15t of 10th MO 1829
proposal of marriage
 Elijah Tompking
 Belografi Secor
                                                       .5th of 11 Mo 1829
                 Richard Mott
                 Houry Griffan
                  Danial Griffon
                 Elijah Tonyskuns
                  Carmel C. Cornell
                 " Having for a considerable length of time neglected
                 the attendance of our meetings and united themselves
                 with those who sepperated from our society and having been waited upon on that account
                 manifestad no desire to be considered members --- "
                                                       3 d of 12 Mo 1829
                 Richard Carpentar
                 13 anodict Carpenter
                  "reported to have joined those who have separated
7th of 15t Ma 1830
Richard Carpenter
samuel s. Cornell
Hanry Griffan
"to prepare list of members of this meeting"
                                                       7th of 1st mo 1830
                 Query 5- Answer
                 dapartura from plainness apparent "
6th of 15t mo 1831
" Teice Lisher has for a long time entirely neglected
the attendance of our meetings and frequently attende the meetings of the Hicksites "
                                                       27th of 1st month 1831
                 "apples sold from the yard to the amount of 3 9.22"
15t of 9 MO 1831
$ 12.92 for Yearly meeting wantel Griffen to rake
                                                       27th of 10 Wo 1831
                  6.5. toward Indians
15t of 12th mo 1831
8.37 for apples
8.13 ballance due
                                                        1st of 12 Mo 1831
                 care of meeting home $ 16.50
                                                       26th of 1st mo 1832
                 care of meeting house 1 29.
6th of 9th mo 1832
Proposal of Marriage
 13 enedict Carponter
 12 habe Grissan
                 alteration in Coppy to the Books on Discipline
                                                       3rd of 1st mo 1833
                 use of burying ground $2.50
```

7th of 8 mo 1833 "The overceer informed this meeting that tassa Lisher has for considerable time Entiroly neglected the attendance of our meetings and being spoken with on the account manifested no wish to attend our meeting, or be counted a member, his case is directed to the monthly meeting " 5th of 12 mo 1833 \$ 5.30 for Indian Concern 2nd of 1st mo 1834 Query 1 - Answer " Not quite clear of cleeping" 3 nd of 4th MO 18,34 Query 5 - Answer "The poor are not neglected that we know of and we believe all children under our care are Instructed in school learning to fit them for business " 2"dof 10 "0 1834 6 6 for Indian concern 5th of 2"mo 1835 care of meeting house , 20. William H. Cornell and Gillsart Britt to have care 2nd of 4th mo 1835 Query 5 - Answer "The poor and those who are likely to require assistance, are cared for and relief afforded And thier children and all other under our care are instructed in school learning to fit thein for business." 3rd of 12th Mo 1835 care of meeting home & 18.00 Thijah Tompking to collect 6214 01 10 mo 1836 essay on slavery exhauting friends to combat the avil and abstain from the use of products produced by slave labour 27th of 10 mo 1836 6 10.25 for Indian concarn care of meeting house : 17.75 Daniel Griffen to collect 7th of 9 mo 1837 st of 158 mo 1837 4th of 1st mo 1838 "Our Kitaemad friend. Henry Griffen and his Wife mary Griffen --- by an unusual dispensation of Divine Providence, recently boan removed from us by death, with only a few interdening days between - And our number (mall before, in this solemn event, still more reduced - " 15t of 3 mo 1838 care of meatinghouse \$ 39. T of 11month 1839 48. for Indian concern

4th of 3d mo 1841 Samual S. Cornall appointed clerk 4 of 3 month 1841 care of house 132.31 Thomas Ketcham and Toseph Schureman to raise 01 9 mo 1841 "Indian report read to satisfaction" 7th of 4th mo 1842 Query 5 Answer · - - and all children under our care are instructed in school learning to fit them for business" 5th of 1st ma 1843 "the committee ... expended in purchacing stove and pipe ( 27.50" 25th of 1 mo 1844 care of meeting house \$44. 4th of 4th mo 1844 "The Overseers inform that William Cornell has so far deviated from the order of our society, acto accomplish his marriage by the assistance of a 1ºriest, with one not a member of our society. His case is referred to the monthly meeting" 6th of 3rd mo 1845 \$ 15.00 Making fires and sweeping 1 Cord Wood 6.00 sawing + splitting 1.00 22.00 er. by each for Wood 6.00 16.00 vavid Underhill + Samuel 130wne to raise 7th of 8th mo 1845 "no business" xth of 3rd, Mo 1846 Samuel S. Cornell proposed 4 appointed Clark 4th of 3 mo 1847 care of House fire + sweeping : 15.00 mason work + mending Wall 1.25 1 cord wood sawing + splitting 7.00 \$ 23.25 Thomas Noscham and Toseph Schureman to raise 2nd of 9th 140 1847 44.40 to Quarterly for Yearly mamaroneck quota (14.80 6th of 7 mo 1848 Query 1 - Answer " attandance --- many are deficient" 25th of 15th mo 1849

" no business "

1st of 3d mo 1849 "nobucinece "

5th of 4 mo 1849 Quaries and advices all read

School Trustees continued another year

5th of 9 me 1850 copies of advice from Yearly maeting of 12 mo 1850 Epicile from London read 5th of 5th mo 1853 rosaph schuraman william Burling are appointed to take deeds of trust from the surviving trustee for the school property belonging to this meeting 1 tt of 12th mo 1853 Samuel S. Cornell + Stephan C. Griffen to have care of house 7th of 9th mo 1854 \$ 27.75 for Yearly Meeting woah Tompking to raise 4th of 15 mo 1855 care of house + yard \$ . 37. Charles Griffon to raise 6 of 12 mo 1855 care of home 1 yard \$ 25.62 Noah Tompking to raise 7th of 2nd mo 1856 transurar accounts correct Totoph Chureman appointed in place of William H. Cornell 7th of 15t mo 1858 proposal of marriage Edmond Titus son of William + 12habe Titus tither G. Carpantor dan of 13 anodict + 13 habe Carpantar 10th mo 7th 1858 to raise & 20 towards repairing the meeting house Moseph Carpenter + William Burling to raise 10th mo 6th 1859 118.55 for repair of meeting house raised of 12 mo 1859 " received a revised copy of the Book of Discipline" 1st mo 3rd 1861 number of members balanging to this meeting 44 number of families 7 number parts of 9 9th mo 6th 1861 "att a Yearly meeting of friends held in the new meeting house on Rutherford Place New York from the 27th of 5th mo to the 30th \$ 10 000 request of last year 2500 desiciency one house 60 by 90 feet other house 60 by 70 feet eracted on Rutherford Place last year Moseph Schureman Toseph Corpenter David underhill to open subscriptions and pay to Want M Griffon

3 of 12 mo 1861
care of house \$ 20 necessary repairs \$ 15
conathan H. Carpentar to raise \$ 35

3rd of 4 mo 1862
The number of families 10
The whole No edults 32
The whole No children 9

4 of 9 mo 1862 66.16 for Educational purposes Charles Griffen to raise

3 of 9 mo 1863 155.50 for yearly Tonathan M. Carpenter to raise

1 of 10 mo 1863 Tonathan M. Carpentar reports & 55.50 raised

4th of 7th mo 1864

Quary 7. Answer "We believe that our testimony against war, in many instances, has not been as faithly borne as the discipline requires "

9th mo 15t 1864

"any member ... for the space of five years without in any way claiming their right of membership monthly meeting shall be at liberty to crase their names from the records of members?"

6 of 4 mo 1865

Query 7. Answer

"Triands are clear of complying with military regulations or paying any fine or tax in lieu thereof, except one instance of a friend paying \$ 150 to furnish a substitute."

6th mo 7th 1865
"Furchase Monthly Meeting has submitted to this meeting
for its approval a proposition to this meeting to discontinue
the Preparative and weekday meetings of mamaroneck
and attach the members to Purchase Preparative Meeting

After mature consideration this meeting acquiesces in their decision, the woman's meeting concurring therein

--- north Carpenter is appointed Representative to attend monthly meeting with the accounts "

2nd of 8th mo 1865

At Purchase Quarterly meeting

"Purchase Monthly Meeting has submitted to this meeting for its approval a proposition to discontinue the vreparative and weekday meetings of Mamaroneck, and attach the members to Purchase Preparative Meeting which the monthly meeting has decided to grant.

After mature consideration this meeting acquiesces in their decision, the womans meeting concurring therein

the clerks are directed to forward this information to Purchase monthly meeting "

	V	0	W	9	0	0	0	00	0	30	0	0	v	v.	•	u,	0	0	0	0	0	0	0	0	0	U
1830	9			"	4,	4	-,	•	-	40	4	1	10	8			14	4	*	4,	9	~	40	4	0	+
census	Ž												0	24												Ö
scarsdale	4					m	al	e,s						3				*	£į	M	L	£,	•			
William Popham										1								1				1				
William Fisher														,												
Charles Williams	2				1																					
Alexander Davis														1				1								
Tames Taylor					1									,	1			1								
Flijah Cudner										1																
Pheoby Varian		,						1							1											
John 13onnett					1				1								3				,			1		
Stephen Griffin				1				1										1			1					
William Cornwell			2	1													2									
Samuel Van Wart					1										1			1								
Benjamin G. Barker	1		1	i			,							1	,	1				,						
John Webb					1									3		1						,				
George 120novan	1									1				3		1		1	2			1				
Tames Townsend	2	1														,			1							
William Turner								1													1					
Texce fixher						2	1									1						1	1			
Jesse Seymore	1	1			2	1											1	1						1		
Richard Purdy				1	3																					
Caleb Tompking	2	1		2		1				1				,	1		1	2	2	1						
Charles Hart blank																										
Tesse Landirin blank																										
Trace Cornwell			1		1				1							1						1				
Totham Taylor		1	1			1								1					1							
Nathaniel 13rown			1						1							1		1				1				
Nathaniel 13arton		1		1			1								2	1			1							

THE STATE STATE OF THE COLORER PERSONS ALIEN

William Popham William Fisher charles Williams Alexander Davis Tames Taylor Elijah Cudner 12 hoolsy Varian John 130nnett Stephen Griffin William Cornwell Samuel Van Wart 13 enjamin G 13 arkor John Webb George Bonovan James Townsend William Turner Tesse Fisher riesse seymore Richard Purdy Caleb Tompking Charles Hart Tesse Landirin Isaac Cornwell Totham Taylor Nathaniel 13rown Nathaniel Barton

	dor s	0,	~	30	30	40	20	9	10	80	90	100	2101	ter s	0 -	5	20	30	40	.50	00	10	80	90	100	2+0
	3							ر ج					-	3								۰.				-
						M	A L											*	Ł,	M,	AL	E.	•			
Samuel Tompking Elijah Tompking	1			,		1									,				1 2			,				
Tames Van Wart		1			1														1							
Tames Miller																			1		1					
ñoshua Underhill					1		1								1		1			2						
13 enjamin Cornell								1				-					,					1				
David Cornwell		1				1								2	2				1							
Isaac secord			1				1							1				1						1		
Samuel Cornwell Gilbert Sutton		1					1							2						•						
Richard C. Palmer	.3	1	2	1			1							1	,	1	2			1						
George Willetts		2					1							2		1	2		1							
Edward Underhill																										
Caleb Second				1					1								1	2		2	1					
Moses Tommas																										
Tames Hatfield	1		1			1			1										1							
Elijah Angevine							1											1			1					
13 enjamin Flandroau				1										1				1								
Framer Mc Kabe								1									1			1						
Obident Richards					1									2				1								
Tames Billings	2					1									1				1							
Thomas I. Cornwell	1	1	1		1			2												1						
Richard Carpenter			1		1		1											1		1			1			
13est Horton					2									1	2	1	1		1							
13 enjamin Maisland										i							2					1				
Tiames Varian			1		2				1						1						1					

LAVES SEMALE THE COLORED PERSONS ALIEN

Samuel Tompkins Elijah Tompking Tames Van Wart James Miller Tochua Underhill Benjamin Cornell navid Cornwell Tsaac secord Samuel Cornwell Gilbert Sutton Richard C. Palmer George Willette Edward Underhill Caleb second Moses Tommas Tames Hatfield Elijah Angevine 13 enjamin Tames Mc Kabe Richards Obid Tames Billings Thomas I. Cornwell Richard Carpenter 13 ets Horton 13 en jamin Maitland Trames Varian

## 70wn Meetings 1831 - 1844

1831 1831 Richard Palmer	3 2 3	3 3 4	315	316.	3 12 3 18	3 94	104	14/2	4344
Supervisor		1 1	ı		1:				11
	1	11	1	1	1	1	1 1		1 7
Justice of the peace		1	1		1 :				
cateb Tompkins			1		1 :				
Town Clark	1	7 7	1	1	1:	1	1		
Inspector of schook			1	1	1	211			
Calab Secor									
Accessor	*	* *	*	1	* *	200			
Commissioner Highway	1	<b>*</b> *	*	*	1 :				0.00
Tothua Underhill					1				
Assessor	*	*	*	+	* *	*	1 1	1	1 1
Overseer of the Poor	1	* *	*	*	# 1	*	1 1	*	* *
Commissioner Schools				*	* *		i bea		4 4 3 3
overseer of Aloads					*		*		
13etts Horton		176							
Assessor	*				!				
Commissioner schools *	*								
George 13. Varian					!				
Constable & Collector	1	*							
Overcoor of Highways				*	1 :				
Supervisor					*				
Timtice of the peace							*		
Town clerk					1				* *
Path master									1
Jesse Seymour					1				
Overseer of the Poor					1				
Commissioner schools	1								
Camuel Tompking	1						70.00		
Overseer of the Poor									
					1				
Commerciana Midway									
Commissioner Highway	1				1			13.9	2
Sames Varian					1 3		- 21		
Commissioner Highway		1			1 *	1	1 100		
Overseer of Roads *	*				7 1				

1831	1831 3,2	3 3 3 4 3	3,53,63	7 3 8 3 9	14041	4 2 4 3 4 4
Tonathan G.Tompkins Commissioner Schoo						
school Trustee			1911	1 1	11	1
Inspector of Schook		1		1		
Overseer of Roads						
George Donovan					11	
Inspector of Schook	1			1		
John Licher						
Inspector of Schook	* *	* *	* * ;	* *	* *	* * *
School Trustee		*		!		
Commissioner Schoo	k	1 1				
Elijah Tompking				1 : 1		
Inspector of Schook	* *	*			12 12 12	
Overveer of Roads	*				* *	Le contrato de
Path master	1 1 1					*
Tesse fisher					- 4 /4 7	10 500 500
Yound Maxter	* *	1 1	*	100,6	12 12 12	Secretary Co.
Inspector of schools	1 1				10 10 10	13 FAN NO.
Accector Survive of the peace			1 1		1 1	1 1 1
Path master				1		*
1832						
Nathaniel 13rown						3 3 3 6 3
. Tustice of the peace	*	*			+	1 20 00
Commissioner Highw Elijah Purdy	वम			*		
Justice of the peace	*	1 *				
John Bonnett Jun!						
Justice of the peace	1 1	*	- 6			
Commissioner School	k	+		1000		10 may 10 mg
13 anedict Carpenter						Salah raja
Overseer of Roads	1 1	4 4				
Inspector of Schook					1 1	* *
Francis Locce						W C Z 1992 3
Assessor		*				
Commissioner (cho	ok	*				
Surtice of the peace	1			*	*	*
Town Clark				*		

1833 1831	3,2 3,3 3,4 3,5 3,6 3,7 3,8 3,9 4,0 4,1 4,2 4,3 4,4
ciames Hatfield	
Commissioner Highway	1 * * * * * * * * * * * * * * * * * * *
Overseer of the Poor	* * * * * * * * * * * * * * * * * * *
Overseer of Roads	
Pound marter	
Gerchom 13. Wood	
Inspector of Schools	*
Commissioner Schook	
James Varian Jun!	
instice of the peace	
Commissioner Highway	
Overseer of Roads	
1834	
Cabriel Tompking	
Assessor	
Justice of the peace	
pavid Weed	
Assessor	
Commissioner Highway	
Zijah Angevine	
Constable Ecollector	
Stephen Ward	
Inspector of Schools	
Helson Seymour	
overseer of Roads	
Commissioner Schools	
Suctice of the peace	
1835	
framer Mc Cabe	
Commissioner Highway	
Commissioner Schook	1
Timtice of the peace	
Francis Secon	
Commissioner Schook	
overseer of noads	
Assessor	
1°ath Master	
Inspector of Elections	1

1835 1831 3,2 3	3 3 4 3 5 3 6	3,7 3,8 3,9 4	04,1 4,2 4,34,4
William Purdy			
Overseer of Roads			
George Willets			
Overseer of Roads	*		
1836			
Abraham 13rower			of the second residence
Inspector of Schook  Commissioner Schook		* *	2 14 5 5 6 7 7 7
William W. Purdy			Sale Sale Sale Sale Sale Sale Sale Sale
instice of the peace		* *	
Pound Maxter			tankenine as li
1°ounder + Hoghoward		1 4	Maria Contract
Thomas Ketchum		1	ER STRUCT
Overseer of Highway	*		
1837			bar of lands
1		i	3924 3
1838			De 10 10 11 1
1839			
names Willis			
Commissioner Highway		1 1 1	1
Inspector of Schools		1 ! 1 1	
Surtice of the peace		1 7 7	1 1 1
12iehard Carpenter Commissioner Schook			4   4
1840			10 mg 10 mg 20 mg
Hiram Benedict			3.3 113 113 124
Constable & Collecton			1 1 1 1
Vath master			
1841			
1842		+ $+$ $+$ $+$	
George Wildey			
Commissioner Highway			
1843			
Tames Griffen			
Path master			*
1844			10 10 10 10 10
Orine D. Weed			15 84 10 80
Inspector of Elections		1 1 1 1	1 1 1

### A 13 C ( in Disamay

Hicksita Orthodox Minutes Minutes Sthof 2 mo "In consequence of some of our school Trustees having supperated them selves from our Meeting 1829 we therefore release said trustees from their appointment and appoint the following friends to that service for one year 13 enjamin & 13 wling William H. Cornell Thomas H Burling Toceph Carpenter John Schureman Samuel Willets 2ndol4th mo "The trustees of the schools belonging to this meeting not being prepared to report 1829 are continued untill next meeting to which they are directed to report It appears that this meeting has no school under its care taught agreeably to the directors of the Yearly meeting " 2nd of 4th mo " our school trustees inform one school has been kept under thour care 1829 the past year 7th of 5th mo " The trustage of the schools belonging to this meeting report, 1829 That one school has been kept during the past year, but that very few children that are members attend the school" "The other school house is in possession of those who have seconded from the society -The following friends are appointed trustees for the ancuing year viz Hanry Griffen Sam! S. Cornell Rich! Carventer" 15tof 4 mo " The school Trustees report 1830 that there has been a school kept during the year part in Friends School house raught by a member of society, but that no friends children attend the school" it of 4 the " one school has been kept for 9 months 1830 of the past year under the care of This meetings committee" 7th of 4th "This meeting has no school under its care taught agreeably to the recomendation 1831

of the Yearly meeting "

"The time being Expired for which our school Trustees were appointed the following friends are appointed to that service for one year

1832 MO

Thomas M. Burling Toseph Gilbert Britt Banjam

"ocaph Carpenter 13 anjamin 4". 13 urling"

"The School Trustees report "Sthold mo there has been a School kept during the year past, 1832 by a member of the Society "
but that the schollars are allmost exclusively not children of Friends"

18.33 that it has been necessary to procure a new store pipe for the upper school house the cost being \$1.75 which our Treasurer is directed to pay 17

"The school Trustage report,
18.33 that a school has been kept in one of the houses
belonging to this meeting, for the larger part
of the past year, taught by a member of society,
but that the schollars are almost exclusively
not members

The Trustees are continued in their appointment"

3d of 10 mo
1833 upon the subject of schools and
the quarded education of the children of friends,
was now read, and several of the
Quarterly meeting committee being present,
this interesting subject engaged
the close attention of the imacting ...."

Query 5 Ancwer
"The poor are not neglected that we know of and we believe all children under our Care are Instructed in school learning to fit them for business"

3<sup>d</sup> of 4<sub>Mo</sub>

1834 that one of the school houses belonging to this meeting, needed some repairs, the cost of which is estimated at \$10.00. It was concluded that Elijah Tompkins be appointed to raise that sum, and place in the hands of the Trustees."

"Our school Trustees report there has been a school held this last year under their care to good satisfaction

4th of 9 mo 1834

The Trustaes are continued to the care...

William H. Cornell 13 enjamin f. 13 urling
Gilbert 13 ritt Thomas H. 13 urling
Toseph Carpenter John Schureman
and Robert Haviland 17

2nd 4thmo "One school has been kept during the past year 1835 under the direction of the preparative Meeting and taught by a member of society"

7th of 5th "The Trustees of the school
1835 belonging to this meeting Reported
that one school had been kept
during the past year, under their direction,
that the school had been satisfactorily conducted,
and the number of schollars sufficient
for its support — though but a small proportion
of them are the children of Friends?

"The school trustees report that most of their number have attended to their appointment and that the school has been kept the vall year to good satisfaction"

Tthey ist

7th of 4th 10

"That school Trustees Report
That one school has been kept
during the past year under thier direction,
Taught by a mainber of society
the number of schollars have been sufficient
to defray the expense of the school
but very few of them are the children of Eriends

The Trustock are continued \_ \_ \_ Honry Griffon Samuel S. Cornell Richard Carpenter"

6th of 4th 100

"The school Trustees Report
that there has been one school kept
during the past year, taught by a member,
under their direction, so situated
that nearly all the children of Friends
have attended it
The school has been satisfactorily conducted,
and the number of schollers have been
sufficient to defray the expense
"A very small number of Friends children
have attended at a district school ———"
"The trustees of our School report

"The tructees of our school report that the most of their number have attended to their appointment and believe the school has been taught to good satisfaction the year past,

6 of 4th 1837

13 enjamin F. 13 urling
25 of eph carpenter
and Thomas Ketcham
are appointed trustees of our school
the ensuing year

"It is proposed to appoint a joint committee of men and women, friends to have the care of our school being united with

27th of 4th mo

Sarah W. Underhill Either Titus Hannah Burling Pamelia Britt and Margaret W. Carpenter to join " 4th of 1st mo " the death of Henry Griffen and mary Griffen his wife reported" 1838 5thof 4th mo "The Trustaes of the School Report that a School has been kept during the past year, 1838 with the exception of about two months raught by amember at which nearly all the children of Friends have attended Nichard Carpenter Klijah Tompkins and Samuel Scornell are appointed Trustees for the encuing year " 5th of 4th "There has been one school kapt under the care of this meeting the year past ... ... " 4th of 4th Query & Answer 1839 - - - the poor and their children and all others under our care are instructed in school learning to fit them for business "? "The Trustees of the School report that our school has been kept under their direction nerely the whole of the past year, Taught by a member of our lociety At which nerely all the children of friends have attended" 2" of 4 the "One School has been kept under the care of our preparative meeting nerely three months, 1840 so situated that nevely all the children of Friands could attend it, except which there not have been no school during the past year - There are 12 Children of an age suitable to attend school -Two of those have attended at a school a part of the time, not kept under the care of friends " 2 of 4 mo "One school has been kept under the care of the committee the year last - - - " 1840 1st of 4th mo " The school Trustees report, one school has been kept during the past year 1841 under their care at which 12 of the children of friends have attended. The improvement of the children has been satisfactory -But the Teacher is not a member of our society"
One school has been kept the past year 1st of 4th under the care of the preparative meeting" 1841

Quary 5 Answer
"No neglect respecting the poor
that we know of we believe all children
under our care are instructed
in school learning to fit them for business"

7thof 4tho

1842

"The trustees appointed to have the care of our school inform, that it has been kept to good satisfaction"

6th of 4th 100

"The school Trustees report, that one school has been kept nine mouths of the past year under their care Taught by a member of our society, nearly all of the children of friends of suitable age have attended it?"

"Our ichool has been kept under the care of the preparative meeting, the year past"

6th of 4th mo

4th of 4th mo

"There has been one school kept under the care of this meeting about ten months of the past year — but it was taught by a member only part of the time — there are 16 children of the age suitable to attend school — of these. Thave attended schools under the care of friends the greater part of the year — 2 have attended at NP Boarding school 4 month 2 have attended at a district school about four months, and four have not attended school, but they have received some litterary instruction at home"

"Our school has been kept under the care of this meeting about four months of the past year"

1844

2nd of 4this

1846

25th 014th 100

that one school trustees Report that one school has been kept about 10 months of the past year under their care, but it was taught by a member only a part of that time. The larger part of the children of friends have attended it.
The school Trustees are continued ...."

"The time having expired, for which the Trustees 25th of 4th were appointed to have the charge of our school: 1844 the following friends are appointed to that service for one year

William H. Cornell Thomas Ketcham
13enj t. 13urling Thomas Ketchaman "

"One school has been kept under the care 3rd 14th mo of the meeting the past year 17 1845

2ndoj4tho

"Thier had been one School kept during the past year under the care of the preparative meeting There are 12 Children of suitable age to attend School 6 have attended the preparative meeting school 1 has been at the boarding school 4 months There has been one family school for three months composed of three children "

they have paid some attention to their appointment; the school has been kept up during the past year.

Teleof Ftheo

"The School Trustees report that one School has been kept during the past year—Taught by a member of our Society which School has been Satisfactory The Trustees are continued for another Year"

3 d of 6 th

"The School Trustees Report
that one School has been kept up
most of the year past under the care of friends
we believe to good Satisfaction
and taught by a member
(ix children of friends in attendance
The Trustees are continued --- "

"The School house belonging to this meeting requiring come repairs pavid underhill and Toseph Carpenter are appointed to take the necessary charge of the same and report to this meeting"

1847

Thos who

"The friends appointed to make the necessary repairs to the school—house report they have attended to the same; and present a bill of the costs amounting to five  $\frac{42}{2}$  dollars which the Treasurer of this meeting is directed to pay"

28th 0 10th 0

6th of 4th

Query 5 Answer

There are no poor friends children within our limits
The children of others under our care received school learning to fit them for business?

cth of 4 th

"One school has been kept under the care of this meeting, the past year The Trustees of the school report it has been orderly conducted the past year They are continued for another year?"

1<sup>st</sup> of 3 mo

"The school house belonging to this meeting having been destroyed by fire, the following friends are appointed to open Voluntary subscriptions and ascertain what money can be raised, towards building another; and if a sufficient amount can be raised, they shall proceed to build a house in the same ground. Toseph Schureman Toseph Carpenter William H. Cornell Bavid Underhill Thomas Ketcham and Gilbert 13 ritt."

4thof4 mo

"The trustees of the school report it has been kept up during the past year, and orderly conducted. They are continued for another year"

3d of 4th mo

"The Trustees of the school report it has been kept up during the past year and orderly conducted. They are continued for another year "

1.st of 4 mo 18.52

"The trustees of the school report it has been kept during the past year and orderly conducted, they are continued another year"

"Foraph Schuraman Sthof 5th of 5th of

"friends appointed to take deeds of trust for the school property belonging to this moeting not being prepared to report their are continued"

2<sup>d</sup> of 6 mo

"The friends appointed in fifth month last to take deads of trust for the school property belonging to this meeting not being prapared to report their are continued another month"

7<sup>th</sup>of 7<sup>th</sup>no 1853

William M. Cornell
of the Youn of Scaredale
Tocoph Griffin

12th of 7th 1853

of said Town Tosaph Schureman William Burling

both of the Town of New Rochall "as Trustees appointed by the Preparitive meeting of Friends Fruquenting the Moeting House in Cearsdale, commonly called Mamaroneck meeting House, and to their successors in appointment for the purpose of keeping a School and Superintending the same for use and benefit of said Society

in consideration of the sum of ONE DOLLAR All that certain lot of land, situate, in the town of SCAKIDALE the same that was conveyed by 13 enjamin Cornell and Permelia, his wife, to John Schweman, Stephen Griffin and William H. Cornell, as trustees appointed by said meeting the two former being now deceased by deed bearing date the sixth day of the ninth month in the year of our lord one thousand eight hundred and sisteen.

13 E GINNING at the east side of a large rock by the road leading from mamaroneck Landing to the white Plaink and a little east of the road running from thence to New 18 ochell—
adjoining a lot of land sixteen feet by twenty feet neretofore conveyed by the said 13 enjamin Cornell to the aforesaid society running northeast from said lot sixteen feet from thence southwest twenty feet thence southwest sixteen feet and from thence twenty feet to the place of beginning for the sole and only proper use and benefit of the society of friends for the purpose of aducation and conducting a school agreeably to the mode of tuition forever for the only use of said society of friends as a school

235\_452

precence of Acknowledged + Recorded 13 July William Cornell before John F. Janking by 1853
Rob. 12. Oakley, Clk.

12th of 7th 1853

Wittiam H. Cornell

of the Town of scarydale

Toseph Griffen

of said Town

Toroph Schuroman

william 13 urling
of the 70wn of New Rochelle
"Trustees appointed by the 1 reparitive meeting
of Friends fruquenting the Meeting House in the 70wn
of Scarsdale, Commonly called Manaroneck meeting
house and their successors in appointment
for the purpose of a School and Superintending the same
for the use and benefit of said Society.

in consideration of the sum of ONE BOLLAR All that certain lot of land situate in the Town of NEW MOCHELL - the same that was conveyed by Gilbert Griffen and wife, and Richard Griffen, and wife, to John Schureman Stephen Griffen, and William N. Cornell, as trustees appointed by said Meeting the two former being deceased by dead bearing date the thirty first day third month one thousand eight hundred and fifteen

BEGINNING, at the corner of the road.
Leading from the Turnpike road to the town of white 12 lains, and the road
leading from Friends meeting house westerly towards the methodist meeting House running with said road westerly ten rods thence northerly seven rods thence assterly ten rods and from thence southerly with the aforesaid road leading from the Turnpike Boad to white 12 lains five rods to the place of beginning.

Containing one quarter and half an quarter acre of land in appointment forever for the only use of friends as a school lot.

IN WITHESS WHEREOF William H. Cornell the only surviving trustee of said meeting hath hereto sethic hand and seal the day and year first above written."

235 - 455

precance of Acknowledged 4 Recorded 13 July William Cornell before John F. Jonkins by 1853
Rob. H. Oakley, Clle.

"Paid for acknowleding tracording Ward for the School House Late"

1853 Treasurers \$ 3.00 1300k

"The friends appointed in fifth month last to take deeds of trust for the school property belonging to this meeting report they have attended to their appointment"

18th 19th

1854	hist of Subscribers to the	Education Fund		
1004				
	Richd Carpenter \$15	ciano Griffen		
	Elijah Tompkine 2	12 habe Carpenter		
	13 anadies Carpenter 4			
	s C Griffon 3	Rachel Tompking		
	Daniel Griffin		7.5	
	Think Tompkins 2!	4	.50	
	Noah Tompking 2	Martha Griffan	50	
	Wm L Ferris 5	marina Grijjan	25	
	Charles Griffen 5	77.	25	
	Michel Carpenter 50		.50	
	there can particular			
6 0 4 mo	There are six childre	n of an age suitable		
1854	to attend school	المصامع الما		
	one of those has attanc			
	sought by a friend par			
	Two have attended a 1			
	a part of the year and	one instruction at house	. 77	
	three have received		Hmonth	th
		the school report		0
		been kept under the c	ure 1854	
	of friends the p	in William M. Cornell and G	Hone Heitt	
	and annoised to	vesore longle following	dogre state	
	the cappointed in	uctoos for the following	Jerr	
5th of 4th	the There is no School und	ar the care of this meeting	10	
1855		of an age to attend schoo	97	
	"One school ha	been kept under the	care 5th 4th	S MACO
	of Iriendethe ye	ear past The trustees	1855	
	to the school are	continued for another	year"	
	"To cost for		1855	
	incuring Schoo	House "	\$3.00 Treasure	F C
			13 ook	
mil ate				
3 nd of 4 the	"There has been no sel	ool under the care		
1856	of this meeting			
	There are six children	of an age to attend schoo	L.T. and	
	"One school ha	been kept under the	care 3rd 4	1110
	of the preparativ	e meeting the part year	1856	
	io coph lehurenia	e Toseph Carpenter and C	ilbertzeit	
	are appointed to	ucteed to the school		
	for the encuein	quear"		
and of 4th mo	" There has been no Sch	rool under the care		
1857	of this meeting the pas			
	There are six children	of a suitable age		
	to attend school	, ,		
	two have attended fri	and boarding school		
	at 1 <sup>2</sup> urchase			
	one has attended a sel	rool taught by a friance	L	
	a part of the year			
	the other have atten	dad district schools		
	of a similar character	. 77	2.	
		school report	2nd of 41	mo
	it has been ke	i under the care of fri	2nds 1857	
	the past year "	77		

1 0 4 mo "There has been no school under the Care 1858 of this meeting the past year there are six children of a suitable age to attend (chool .\_\_" "One school has been kept under the care 4 mo 1st of friends the year past " 1858 "" There has been no school under the care 7 of 4 mo 18.59 of this meeting There are 6 children of a suitable age to attend school ---" 4th 7th "One school has been kept under the care of friends the past year " 1859 There has been no school kept under the care 5 01 4 MO 1860 of this meeting the past year there are Tchildren of suitable age to attend school ---"One school has been kapt under the care 4thmo 5th of a committee six months of the past year "? 1860 4 of 4 ma "There has not been any School under the Care 1861 of this meeting the past year There are six children of a suitable age to attend school One has attended friends Boarding School at 12 wchase a part of the year 5 have attended Bistrict Schools or schools of a similar character " 3 014 mo "There is no School under the Care of this meeting six children of a suitable age to attend school 1862 All 5 of which have attended mixed (chook a part of the year " "The following Communication was reca 3 of 9 mo 1863 from the Trustees of School District No 2 of Scaridale asking the possession of the school property belonging to the meeting (rephen C. Griffen and Jonathan & Carpenter are appointed to examine the title and act in conjunction with the Hickeites and leave or convey with haw and circumstances will permit and report to this meeting " 9th mo 3rd Application was made to this meeting by the inustact of (chool District No and 1863 to know upon what conditions this meeting will dispose of the school premises belonging to this meeting After considering the subject the meeting directs the Trustees of the property to leave the house to said vistrict if they will keep the same in repair "

10<sup>th</sup>mo 1<sup>st</sup> 1863

"On reconcidering the disposition of the school property belonging to this meeting the meeting authorizes the persons who hold the property in trust to leas or sell the same to school visinist No 2 in Scarsdale

this meeting authorized the friends holding the schools property in trust to hear or sell the same to school district No 2 in scarsdale on further consideration this meeting concludes to rescind that part which authorized said friends to sell said property "

7 of 4th There are in this meeting 5 children 1864 of a suitable age to attend school 4 have attended District or mixed schook one a family school
There is no school under the care of this meeting 77

6 of 4 mo "There are in this meeting six children
1865 of a suitable age to attend school of which
one has attended 12 novidence 13 oarding School
a part of the year
the others have attended District Schools
or Schools of a similar character
most of the year ""

5th 11th "There are 7 children between the age 1866 of 5 and 17 years to attend school 1 has attended school at 12 rovidence 4 have attended district (chook most of the year 2 have received instruction at home "


Held Himo "There are in this meeting 7 children
1867 of suitable age to attend school
2 have attended a friends 13 oarding school
at 12 rovidence
4 at District and
1 received instruction at home during the past year
no school under the care of this meeting "

2nd 4th "There are within the limit of this meeting 1868 T children of suitable age to attend school 1 has attended friend boarding school at Providence 2 have received instruction at home the past year There is no school under the care of this meeting"

1869 "There are within the limit of this meeting 1869 "There are within the limit of this meeting who have attended a district school the past year There is no school under the care of this meeting"

7th of 4th "There are 4 Children of suitable age 1870 to attend school who have attended a district school the past year"

Appointment of school frustees



Charles Wilkes Popham 13 April 10 March 1804 1847 Eliza Amelia Noctell 14 Feb. 1816 1837 Married 1 December 1831 Clarissa A. Wietrich Nestell 24 100c. 11 May 1810 1891 Married 27 February 1838

Mary Morris Popham 24 Sept. 9 Tran. 1833 18.35 Twink 14 Feb. 14 Fels. 1837 Amelia N. Popham m. James J. Redner 17 April 1.3 10ec. 1858 m. Alex Montgomery 1839 5 10 pc. 1873 Richard M. Popham m. Stella Bovee 26 Oct. 4 Oct. 3 May 1875 1843 1919 Clara N. Popham m. Trock M. Hidden 30 April 23 Sept. 1872 1847

Leaac Cornell and Sarah Bennett Isaac Cornell 1767 - 1832

David M. E

Charles

Mary

Susan A

Susamah

1saac Cornell died intestate. Uis widow Sarah and his heirs at law sold the farm.

14 march 1833 wavid underhill, son of 13 enjamin underhill, bought the 94 acres for \$5000.

North Tokeph carpenter Elijah Tompkins

East Nathaniel 13rown Tolm Morrell Stephen Griffin

South Samuel S. Cornell West Highway from

Friends Meeting House at Mamaroneck 1013enjamin Cornells

The Grantors Sarah Cornell

Widow of Isaac Cornell

Cateb 7. Ward

Cateb 7. Ward

Mary Ward

William Varian

Suxan A. Varian

Margaret Carpenter Ne

Timothy Colvin Sarah Ann Colvin David Cornell

Elizabeth Cornell

Charles Cornell
Abigail Cornell

New Rochalle

Hartford, Connecticut Scarsdale

Scarsdale

Benjamin 3 Benjamin 2 Richard

13 enjamin cornell 1761 - 1841 23.8 20 May

The sun rose may first in 1833 on land that had so long belonged to 13 enjamin Cornell. 13 esore it set all his lands had become the undisputed property of others.

The sad and tragic and swift end resulted from dwindling fortunes and repeated mortgages that eventually forced Benjamin Cornell and Permetia his Wife to sign over real and personal estate.

The need of Assignment given to Transary 1833 to William H. Cornell and Thomas H. Burling describes three parcels of land, inherited and acquired, and lists the personal inventory.

The Old Earm
94 acres 1 rood 6 rods

The New Farm 119 acres 1 rood 23 rock

The "13anker". Farm 97 acres

13enjamin Cornell and Alice Sutton 19 . 3. 1783

John Sarah Matthews

70110 1785 - 1805

Tane Daniel Arnold

Şilaş Şarah Mott

1<sup>2</sup>hebe Stephen Underhill

Thomas 1794-1797

Dorcas Toseph Arnold Stephen Griffin

13 enjamin Cornell and Pamelia Farrington 9.5.1804 Tuomas 70m 1807-1823

Mary F. Edward Field

13enjamin 1813 - 1814

#### The Old Farm

"That part on which the new dwelling house and buildings are situate (lies in the Town of scarsdale) and is bounded on the south by the road leading from Mamaroneck to White Plains, on the west by the road last mentioned and land of samuel Cornell land of Fraac Underhill and the Saxton woods and on the east by the Saxton Woods and land of Elijah and Samuel Tompkins.

## The New Farm

"Another piece of said real estate is bounded on the south by the road leading from mamaroneck Meeting House to White Plains, on the east by the road from Mamaroneck to White Plains, on the north by land of Samuel Cornell and on the west by the New Rochelle line,

"Another piece of said real estate is bounded on the north by the road leading from Mamaroneck Meeting House to White Plains, and the road from Mamaroneck meeting House to White Plains, on the west by land of Seremiah Horton and on the road from Mamaroneck meeting house to White Plains, and on the south by land of Samuel and Elijah Jompkins, coming to a point at the road from Mamaroneck aforesaid,

"the three pieces aforesaid are supposed to contain
Two hundred and fourteen acres of land be the same more or less.

"ALSO all these three certain pieces of land called the Banker farm situate part in the Town of scars dale and part in the Town of Mamaroneck in the said County said farms bounded on the north by land of Nath I Brown on the east by Saxton Woods on the south by land of John Morrell land of Stephon Griffin, and on the west by the aforesaid road from Mamaroneck to White Plains. Containing by estimation

Ninety seven acres of land be the same more or less."

48 - 66

William H. Cornell and Thomas H. Burling, Assigned and Trustees, gave three needs in the name of Benjamin Cornell and Permelia, his Wife, conveying lands relinquished by them 10 Fanuary 1873 that had become the claim of repeated Mortgages.

## Old Farm to William 13 Mead

1 May 1933 5 3 205 94.1.6 west Zast H N samuel Cornell Samuel Cornell M. W. Tompkins Thomas Ketcheum Road Mamaroneck Æ Thomas Ketchum to White Plains Thomas Ketchum . Wood from Friends Meeting house , maurice S. Griffen W Thomas Ketchum deceased Wood " excepting the School House Lot" 50 - 495

## -New Farm to Thomas Ketchum

	1 May		
	1833		119. 1. 23 East
'n	Elijah + Samuel Tompkus	١,	Samuel Cornell
£	rowhite Plains	Æ	Elijah 4 Samuel Tompkins Saxton Woods
	Scaredale Road	,5	Elijah + Samuel Tompkins
10	Teremial Horton	W	Road Samuel Cornell William 13. Mead

The "Bunker" Farm and Part of the Old Farm to

Foseph Warren Tompkins

1 racy

1833 4 4 152

103 acres

4.3.2

103 acres

N Nathaniel Brown "RESERVING out of

£ saxton Woods the above described premises

Stephen Griffen Vaniel Griffen

a gateway as now used from Stephen Griffens farm to the aforesaid road"

W Stephen Griffen Daniel Griffen John Morrell

4.3.2

N Samuel Cornell

£ Road

S William B. Mead

W William B. Mead

"TOGETHER with all and singular the tenements

hereditament, and appurtenances

thereunto belonging "

52.158

Sale and Resale date that May Day.

Toteph W. Tompkins conveyed that part of the "Banker" farm
that lies in Scarsdale, Blacres 3 roods I perches,
to John Morrell of Mamaroneck for < 3 504.12.

West

Nathaniel Brown

\* Road Mamaroneck to White Plains

Stephen Griffen Daniel Griffen

Stephen Griffen Daniel Griffen N Nathaniel Brown

Z Saxton Woods Nathaniel 13rown

S Scaredale Town Line Daniel Griffen

W Road Mamaroneck to White 1° lains

52.498

The same day, Toseph W. Tompking sold the Mamaroneck parcel of the "Banker" farm, 17 acres. I road. 18 perches, to Daniel Griffen for 5.545.88.

N John Morrell (tephen Griffen

now in the possession of Enoch Tompkins"

Tokeph Griffen, deceased "now in the possession of Enoch Tompkins"

w paniel Griffen

"Excepting out of the above described premises a gate way as now used from Stephen Griffens through said Banker farm."

50 - 192

Also on May first, for \$ 200. T. W. Tompkins sold the 4 acre plot belonging to the "Old farm" to William 13. Mead.

51 - 175

William 13. Mead sold 5 acres of woodland, part of the "Old Farm" along the road leading from the Friends Meeting House to Togeph Carpenter for \$ 575. On 1 May 1833.

50 - 500

27 June 1833 William 13. Mead and Wife Sophia. Sold 1/2 acres to Thomas Ketchum for 50.

51 - 244

The next day, June 28, Thomas Ketchum and Wije Mary Sold a triangular parcel at the end of a lane, 1/4 of an acre, for \$ 25. to William 13. Mead.

51 . 245

"Lott Number Three, in the aforesaid North Division, begins at a Chestnut tree standing on the West side of Mamaroneck River, at the North hast corner of William Griffens Land and from thence runs North sixty eight degrees thirty minutes west, fifteen chains twenty five links to a heap of stones; thance south forty four degrees twenty minutes West, seven chains, forty links to a heap of stones thence North thurty nine degrees west, twenty one chains nine links to a heap of stones in the Easterly line of William Griffens land, thence along said Line North forty two degrees fifteen minutes East, sisteen chains reventy five links to a Walnut tree mark'd at the North East corner of said Griffens Land, thence North forty seven degrees thirty minutes West, forty four chains seventy links to a heap of stones in the East Line of Cornwells Land; thence North three degrees fifteen minutes West, two chains cixty links to a heap of ctones; thence North thirty two degrees forty two minutes East, twenty two chains sixty three links to a heap of stones on a Rock at the South East corner of Land in the possession of Tames second. ~ Thence North Eighteen degrees thirty minutes East, eight chains fifty links to a Walnut tree mark'd at the south east corner of Francis second's possession; thence North thirty degrees thirty minutes East, sixteen chains eighty links to a red Oak tree at the North west corner on the North side of the West 13 ranch of Mamaroneck river thence Southerly along said Branch to the place where it falls into Mamaroneck River, thence along said river to the beginning of this Lott ~ containing three hundred and thirteen Acres."

"Lott Number Four also in the North Bivision begins at a heap of stones at the South east corner in the West Line of Land in the possession of William Saxton and from thence along the Cornwell's Land ..."

Field Book p 69.72

The future fate of Parcel Number Three on the 1774 Map was set by John Peter 12e Lancey in his last Will and Testament.

"I direct and empower my said Executors and the majority of them and the survivors of them at their or his discretion and whenever they or he shall think proper to sell at public or private sale together or in parcels my farm of land with the appurtenances at scarsdale called the saxton farm containing about three hundred and six acres be the same more or less for the best prices that may be reasonably had or obtained for the same in readymoney or at such credits as they or he shall see sit:

And I impower them and the majority of them and the survivor of them to execute to the purchaser or purchasers of the said farm of land or of any and of each and every part or parcel thereof good and sufficient deed or deeds conveying the same to such purchaser or purchasers in fee simple and I will that such purchaser or purchasers or his or her representatives shall not be held responsible for the due application of the purchase money by my said Executors or either of them.

I bequeath one equal fifth part of the net proceeds of the sale of my said saxon farm that may be remaining in the hands of my my Executors after payment of the legacy bequeathed to my daughter Amie Charlotte De Lancey to the said Peter Augustus say his Executors Administrators and assigns upon the trusts herein after declared respecting the same.

One other equal fifth part thereof to my son William Heathcote ve hancey

one other fifth part thereof to my daughter Etizabeth Caroline ve bancey

one other fifth part to my daughter Martha Arrabella De Lancey (the share of the latter to be paid to her Guardian for her use should she then still be a minor)

and the remaining one equal fifth part thereof I bequeath to my said Executors upon the trusts herein after declared touching the same.

that the said reter Augustus Tay his Executors. Administrators and assigns shall hold the aforesaid sum of Two thousand five hundred dollars and the said one fifth part of the net proceeds of the sale of my saxon Farm bequeathed to him as aforesaid."

Will L. 206

John 1°eter 10e Lancey combined the final fifth share with the bequest of a farm at North Salem to augment a trust fund for his daughter susan Augusta cooper.

william Heathcote 10e Lancey of 12hiladelphia acting as sole Executor, others having declined, carried out his Eather's request. The 10eed given by him dated August first 1832 as Executor of John 12eter 10e Lancey quotes at length from the Will proved 26 March 1828 establishing his right to sell. For \$10,000 he conveyed the entire piece or parcel of land to Silvanus Lyon, Monmouth Lyon and 13enjamin Florence.

The description of Lott Number Three does not repeat bounds from the 1774 Survey. The recital identifies the plot, then describes it in bounds current.

"All that certain tract of land commonly called the Saxton Woods Farm" of which the Said John Noter De Lancey died seized and possessed the greatest part thereof in the Town of Scarsdale, and the residue in the adjoining Town of Mamaroneck ... and is bounded as follows: Viz:

"On the east by a stream of water called 'The 13 ranch' and by Mamaroneck River on the south by lands of Taniel Griffen lands of 13 enjamin Cornell lands of Nathaniel 13 rown, lands of Elijah Tompkins and of Samuel Tompkins and other lands of the said 13 enjamin Cornell, and on the north by lands devised by the said Tohn Peter 12 Lancey in his said will to his daughter Martha A. De Lancey land of George Willis and land of Caleb Secor. Containing Three hundred and three acres and seventy two hundredths of an acre of land be the same more or less

(not intending to include in the above description a small piece of meadow now occupied by Hercules Wessels lying between the present channel of the aforesaid stream of water called the 13 ranch and the old channel of the said stream)"

Sealing and signing was witnessed by F. w. Tompkins.

William Heathcote we Lancey acknowledged the sale 4 August 1832 before J.W. Tompkins.

The Deed was entered on record 21 Tanuary 1833 by N. Bayles, Clark.

Silvanus Lyon Monmouth Lyon 13 enjamin Florence

William H. Purdy

1 may

\$ 1616.75 15.1.26

mamaroneck

N. Saxon Woods

£ - Mamaronock River

5 - John Morrell W. John Morrell

55 - 507

Silvanus Lyon Monmouth Lyon Benjamin Florence

Caleb Purdy

1 May

\$ 2839.75 77.1.25 scarsdale

N. Tonathan Purdy Caleb Secor

George Archer

t - Saxon woods

5 - 13rook - the 13ranch

W- Saxon Woods

52 - 353

monmouth Lyon + wife Althea

Edward G. Faile Thomas H. Faile

15 April

\$ 2734.27 1836

NW corner\_Thomas Ketchum lately Benjamin Cornell NE John Van Wart Lately Martha A. De Lancey

George Willis N Caleb Purdy James Wessels John Lawrence

71 - 301

Map 43 - 31

Tames Varian and Tames Hatfield, the elected Commissioners of Highways in 1833, filed an Instrument in writing describing a road laid out

of the highway immediately east of the house of Richard Palmer, on the line between the lands of said Palmer and Samuel Cornell, or near the same, eighteen links east of the south east Corner of said Cornells Tenant house, and eleven chains on the south of said Palmers & Cornells line to a stake, and from thence south sixty five degrees and thirty minutes west fourteen chains to a stake in Palmers land, thence south Sixty two degrees west sen chains to a stone in Cornells land near the Woods and from thence south seventy degrees west containing by estimation three Acres and twenty five Perches of land."

1834 April 1, disposition of \$34 money remaining that had been placed in the hands of Joshua Underhill was made

\* 2.50 to Richard Valmer Esq" Commissioner of Highways

1, to Richard Carpenter

10 verseers of roads to be by them expended

11 in working and repairing the new roads

12 Lying in each of the said districts "

Halsey Richards for the eastern district and Harvey Palmer for the western district are directed "to ring all hogs found in the roads of their respective districts not ringed or their noses cut in a manner sufficient to prevent their rooting up or injuring the roads

in their respective road districts and that they
the said Halsey and the said Harvey are hereby
authorized to demand of the owner or owners
of such hogs as they shall ring as aforesaid the sum
of fifty cents for each hog they shall respectively ring."

Among Resolutions of the 7 April 1835 Town Meeting are:

"Resolved that all road fences to be lawful fences shall not be less than five sect in height, and that the sour under rails of rail sences on said roads, shall not be more than sour inches from each other."

"Recolved that the road districts in this Town may be altered by the Commissioners, so as to encrease the number of districts; and to apportion the labour to be performed on each district as they may deem just and equitable."

At the next annual Town Meeting 5 April 1836
"It was voted unanimously that the sum
of five dollars now in the hands of Toshua Underhill,
be paid to William W. Purdy in part pay
for a road scraper procured by him
for the western road district, and that
the remaining Two dollars and fifty cents
that will remain due to said Purdy be assessed
and collected by the said George D. Varian
from the Inhabitants of said district
assessed to work on the highways, in proportion
to the number of days labour assessed to each."

William W. Purdy elected hop howard in 1837 was permitted to demand and recover Twenty five cents for each and every hop ringed by him. Further, it was declared lawful for William W. Purdy or any person residing in the Town of Scarsdale " to drive all hops to the public pound found rooting up the public highway."

12mly elected at the Town Meeting 2 April 1839 as Road masters

Francis Losse for the Western district rames Hatfield for the Eastern district

as Pound master Tames Hatfield as Hoghoward John Tarvis

Hiram Benedict presented an Application to the Commissioners of Highways to alter a road described as two rods in width through the land of Samuel Cornell and others.

"13 equining at the corner of said Cornells land adjoining the road leading from White Plains to Mamaroneck and running easterly through the said Cornells land keeping the track until it comes to the land of Hiram 13 enedicts, thence through the said 13 enedicts land sollowing the old track by the 13arn and House until it comes near the Butternut tree, thence along by the wall until it comes to the land of Facob Willetts, thence through the said willets land following the old track until it comes to land of Caleb and Tionathan Purdy thence through the said 12 urdys land keeping the old track until it comes to the 13 ridge the line between white Plains and Scarsdale by the branch river so called.

patod scarsdale

Hiram 13enedict Applicant

Two days later the Commissioners of Highways, bavid Weed and James Hatfield, certified the application to alter the old Highway.

"13egining at the Highway that leads from White 17lains to manaroneck near the House of George Wildey thence running easterly through the land of Samuel Cornell Hiram 13enedict Facob Willetts Fonathan Purdy Caleb 17urdy until it comes to the 13ridge on the line between Scarsdale and White 17lains."

In response the Commissioners met. After hearing "what might be said for and against the Altering and describing of said old road or Highways do adjudge and determine that said old road or highways has been used for the space of twenty years or more we do therefore declare the same."

In pursuance of the statute Law of the state of New York the Commissioners determined the old road to be a public Highway. Therefore they caused a survey and description to be made and filed.

The survey made and certified by Francis Losee, Surveyor, 19 tranuary 1842 describes the course of the old road in exact detail. Compass bearings and corresponding distances in chains and links follow its crooks and turns from stone to stone.

At the 1844 meeting it was voted that four dollars and forty-four cents be raised for repairing a bridge.

Will of John Bonnett fr.

John Bonnett (r. transferred ownership of his Estate by terms of his Will dated 23 August 1830 and proved

24 January 1834.

"I give and bequeath unto my son John 13 onnott all my farm Land & Tenements whereon I now live lying and being in the Town of Scarsdale which said farm I purchased of the Executors of John Barker, deceas'd ..." will 19 - 174

482

## Piecemeal Sales

Richard and Benedict Carpenter, sons of Jonathan Carpenter, bought that part of the farm annex Post Road formerly belonging to Jonathan Griffen. On 22 March 1834 they acquired the 44 acres from Betts Horton for \$2000. Betts Horton took title from George Washington Jompkins for \$1600 in 1828. The tract cut into two parcels by Mamaroneck Road is bounded

North
Richard Willix
East

13etts Horton
South

Land of Frohn Fisher and Land of Richard and 13enedict Carpenter West Road leading from White Plains to New York

13 enedict Carpenter and wife thebe sold 26 May 4ac. 3rods \$ 362. 60. Michard Carpenter, caleb Valentine 60of Greenburgh 78 1 % ac. \$ 112.50 Tacob Carron 11 Man. 1836 63. of scarsdale 417 22.1.22 (1399.21 Abraham Brower 28 April 72. of scarsdale 1837 377 Jacob Carron
of Scaredale 1 /2 ac. 1 75. 1 April 1850 186-65

Benediet Carpenter and Wife Phebe conveyed

Tackson Wright 18 Tan. 1/2 ac. \$1200. 763.

Of morrisania 1871 29



Yosteryears linger - genuine, arresting.

The Tacob Carron homestead old when designated
42 Tompkins Road
Jorsakes not its heritage.

The identification but confirms and emphasizes the early story. When built the house faced 1°0st 180ad, the old 1°0st 180ad. As 42 Tompkins it stands on a plot flanked by the old 1°0st 180ad and the altered highway.

The land belonging, once part of the farm of Jonathan Griffen, was bought by Jacob Carson in 1836 and 1850 from the Carpenter brother, Richard and Benedict.

The front door still answers to the pull of a knob rigged to a weighted rope and swings a small graceful bell that responds to ring a tinkling call.

The 19 and 20 centuries mingle.







the Living Room

Off the center Hall

and the Library.

Woodwork flat with the wall marks the oldest part of the house.

The original house had three rooms downstairs and two small rooms upstairs.





The door at the fouth entrance opens to the wining Room.

The mantel of the fireplace was restored by Frank Miller an artist who owned the house. Nine of the original Dutch tiles that ornament it remain across the top.

The 12utch door with glass top opens to the fireplace cupboard.

The Kitchen is in the leanto section.

Eight stone steps lead to the cellar.

The Cold Room of old was converted into a shed and two windows added.

The 13aru as shown on Maps of the Town stood near the improved Post Road.

Facob Carron and his Wife 12hebe sold the property in 1852 ~ March 18.

The sale, 1852, takes on added meaning when matched and considered against inscriptions copied 10, August 1910 by Francis F. Spies in the Cemetery at Hartsdale

Phobe, wife of Facob Carron d. 13 Sept. 1852 at 53 yrs. 10 nso. 27dx.

Daniel Carron d. 18 Sept. 1836 at 14 dx. son of Flacob and Phebe Carron

Tulie Ann Carson d. 21 March 1832 at 1 day day of Tacob and Phebe Carson

#### Sold to Caleb Hyatt

Nearly a quarter century after Reuben Cudner willed that his estate one day be sold, 13ishop shearwood as sole surviving Executor carried out the request.

march 24, 1836 the farm of Reuben Cudner, sold at public auction, was struck offer, 3000 the highest offer, to Caleb Hyatt of the Town of Harrison. The 12ced declares 62 acres bounded

"On the east by the highway leading from White 12 lains to New York, on the south by land of John 13 onnett and land late of John 13 ates, dec'd., and on the west and north by lands of francis Losee."

The need reserved
"to Elijah Purdy the occupant thereof the shoe shop
now standing near the dwelling on said premises."
65-401

of the 1000d. The record was filed 2 May 1836 at 5 P. M.

cateb Hyatt of the Town of Scarsdale added adjoining land, acquired that part of the farm west of Post Road lately owned by Elijah Cudner. September 13, 1841 he bought that parcel 49 acres 1 road 30 rods from Francis Losee and his Wife Sarah for \$ 2 204.68.

"BEGINNING at the northeasterly corner of Caleb Hyatt (the party of the second parts land) by a stone wall and running from thence along a stone wall north twenty degrees thirty minutes, east fifteen chains & twenty four links to a stake and heap of stones, by the wall on the line of the lands now or late of major William Popham, thence running Westerly along his line as the fence now stands to the Brone River thence along said river southerly to the lands of the heirs of John 13 ates deceased,

thence easterly and northerly along their lands and the lands of Caleb Hyatt the party of the second part as the sence now stands to the place of beginning."

Two provisos pertain:

"being the westerly part of the farm of land owned and occupied by the party of the first part, Crops thereon reserved to the parties of the first part."

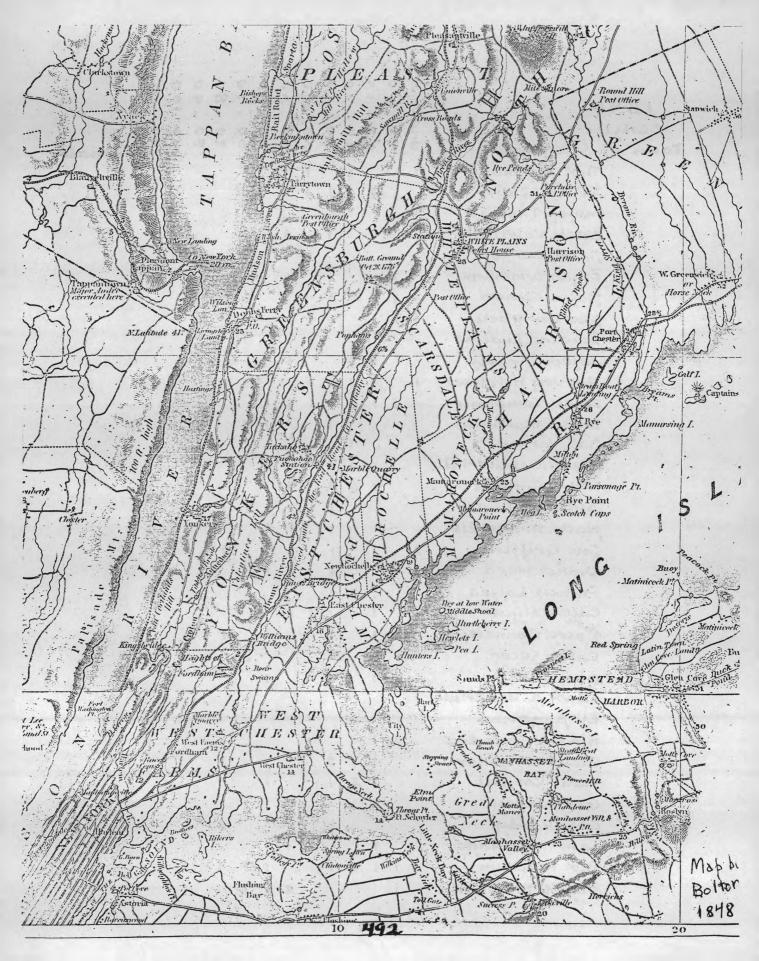
"the party of the second part is to grant the right of way to the Harlem Rail Road Company, without fee or demand."

94 - 429

On 16 November 1841 Caleb Hyatt and Wife Sarah granted the New York and Harlem Railroad Company a strip of land fifty feet wide containing one acre forty seven rods and forty four and one fourth feet.

```
1840
  census
Town of scarsdale
       Thos seymour
        Jas McCabe
        Moses Thomas
        caleb Valentine
        Tacob Carson
        Ziyah Angevine
        nocce Richer
        ino campbell
        Edward Ludlow
       Joseph Travis
       Harvey H. Palmer
        Caleb Tompkins
        13 enj. Maitland
       Jas Varian
       Toshua Underhill
       wm . S. Popham
       Andrew Taylor
       Nath. Underhill
       ano Griffin
       pavid weed
       Francis Lossee
       caleb Hyatt
       immer. 13 onnetts
       catelo secor
       Geo Williers
       Edwd A. Underhill
       Eli Angerine
       Hiram Benedict
       Richd C. Palmor
       Saml Cornell
       Geo Wildey
       Geo Purdy
       Sami 13 undage
       Thos Ketchum
       Elijah Tompking
```

1840 census Town of Scarsdale Tho! Seymour ias mecabe 3 moses Thomas Caleb Valentine Tracob Carson Flyah Angevine herse fisher ino Campbell Rdward Ludlow Toceph Travis Harvey H. Palmer Caleb Tompkins 13 enj. Maitland Tas Varian Joshua underhill wm S. Popham Andrew Taylor Nath. underhill ino Griffin David Weed Francis Lossee Caleb Hyatt Amrx. 13 onnetts Caleb Secon Geo Willitte Edwd A. Inderhill Eli Angevine Hiram Benedict Richd C. Palmer Samt Cornell Geo Wildey Geo Purdy Samt 13 undage Thos Ketchum Elijah Tompkin



# Railroad - Harlem Pivicion

Elisha Hyatt made the coming of the Railroad part of Hyatt Family tradition. That tradition had maintained a hundred years and more when recounted by Mrs. Caleb Hyatt to a group of school children visiting her historic home. The pictured its farmstead days when it belonged to land extending to Bronx Kiver. "Twas then she told that Elisha, her husband's uncle, when a young boy reced across the fields to watch the first train go through Scarsdale.

That Iron Horse was destined to transform Scardale. The magic of the rails made disappear however slowly the hitherto established life pattern. The artificial stead effected at length complete disappearance of farms and subsequent changeover of farm lands to house lots.

"inat strip of land fifty feet wide which carried scarsdale into a new future was acquired systematically in the early 1840's by the New York and Harlem Railroad Company.

"the Bridge and Abutments built and owned by us over the Harlem River from the end of Fourth Avenue to Morrisania."

Amounts paid for lands purchased between morrisania and White Plains save in a few instances are quoted as a consideration of One Dollar. Deeds usually follow verbation the same basic form altered only as required by each individual transaction.

The railroad bed along 13 ronx Kiver between the Eastchester and White Mains lines locates both in Scarsdale and Greenburgh its route crossing and recrossing the 13 ronx.

Calab Hyatt	16 Nov.	(caredale	from land of
of scaredale	1841	One acra	Veter Baiec
4 wife farak		47 rock 44 2 ft.	to
104-43			Wm. T. Popham
William H. Popham	10 Nov.	Scaredale	from land haratofore
of scarsdala	1841	57 aero	Peter Bates
+ wije Sarah		57 aera	to
283-99		100	William & Popham
William S. Popham	10 Nov.	(care dale	Canno land hadetalana
of (caridale	1841		from land heretofore William M. Popham
+ wife same	1071	4 0000	10
		two aeres	Gilbert underhill
283-106			different months - Mit-
Gilbert undarhill	sold 21	Greenburg	from land of
of Greenburg	1841	two acres	Popham + Thurston
4 Wife Elizabeth		3 100de 12 rock 10	10
104-40		100	Caleb Tompkins
Catab Tompking	16 Nov.	Graenburg	form land of
of Scaredala	1841	one acre	from land of Gilbert Underhill
	1691		Guberi unaemui
+ wife Elizabeth		groods 6 rods	Saco-le ~ Gravie
104-53		and 114 ft.	Tokoph T. Travic
roseph F. Travic	5 Oct.	Greenburg	Ralease certified
154 - 50	1847		Raleage certified in New York City
Edmund Ludlow	16 Nov.	Greenlourg	from land of noise
of scaredale	1841	TTrode 136% fe.	Joseph Travil
104 - 37			Aohn Hart
			7,000
Mohn Hart	17 Nov.	Greensurg	from land of
of Greenburg	1841	three acres	Edmund Ludlow
4 Wife 17 hebe		6 rods 15	to
104-33		700	Eloazer Hart
Eleazor Hart	15 Hav	Greenburg	from land of
of Greenburg	1841	one acre	John Hart
+ wife Nhoda	1041	11 rods 145/12.	10
104-30		430	iamei mecaba
101130			
Mames McCabe	16 NOV.	Greenburg	from land of
of Scarsdale	1841	3roods 27rods	žleazor Kart
+ wife many		24 /2 St.	40
104-20		**	William Willis
William Willis	24 Sept.	Greekburg	from land of
of New York City	1847	two acres	camac mecabe
twife Mangaret	1011		10
124 - 65		15 rods 17 rods	Bronx River and
124.00			William Willis
nd v 20 2 A 22 2			
Martha A. De Lancey	19 Mar.	(care date	from land of
of Geneva, N.Y.	1846	2 roods 5 rods 55	William Willis
104-62		, ,,00	10
			John Hart

Tompking - Secon

The "Weekly Muxeum" of February 1, 1806 announced " secor, Caleb. mar. on Tues. last, to Miss Anna Tompkins, both of White 12 lains."

## Caleb Secon

1763 1844 Anna Tompking 13 mec. 21 Feb. 1779 1852 Married 28 Flanuary 1806

caleb

Francis Sarah Ann Lyon

Hannah Toseph Hull Smith

Sarah

That Caleb Secon, son of francis and Sarah (Horton) Secon honored and administered his father's Will, paid the legacies therein bequeathed is apparent from his own Will dated 12 March 1842.

> cateb lecor gives his beloved Wife Anna "use, possession, control, and custody of goods and in 1900r property --- without any accountability to any one "

At her death the same is to be divided between his daughters.

"all my Farm of land on which I now reside situate in the Town of Scarsdale --- containing about one hundred and twenty five acres with all the buildings thereon and appurtenances thereunto belonging. Upon this express condition that my said Son Francis his heirs or assigns shall and do within one year after my decease yay to each of my daughters Sarah and Hannah the sum of one thousand Five hundred dollars the payment of which sum of Three thousand dollars thereby make a charge and lien on my said farm of land.

I also give to my said son francis all the Waggons carriages sleighs harness stock farming thensils and other out 1000r property on my farm which I may own at my death with all the Crops of every kind then growing on my said farm on which may then be gathered from my said farm and which had been raised thereon."

Will 27 - 364


Caleb Secor wills that if one of his daughters should die without lawful issue, then that share is to be divided between his other daughter and Son Francis.

He names his Wife Anna and son Francis Executors.

The Will of Caleb secor presented 19 June 1844 was proved 24 June 1844.

The Secon Homestead stood on the South side of Secon Road near Corall 120ad of Secon Farms.

vertroyed by fire, the photograph became an historic keepsake. It is lent by the late Mr. and Mrs. Chauncey Tompkins Secor of White Plains.



Anna

momorial scen and unseen remain from years that mark the one time presence of Nathaniel Brown.

for two score years and nine, 1795 - 1844, he resided in Scarsdale owner of one of the choicest of all farms.

After years of dedicated public service his record in Town meeting minutes reads with foreboding. Intermittent the entries. 1832, 1833 he served as Justice of the Peace. In 1838 he was elected with James Hatfield and James Varian Commissioner of Highways. Again and lastly he was named Justice of the Peace for 1841 and 1842.

Tune 5, 1840 Nathaniel Brown signed his Will in the presence of Elizabeth v. Tompkins, Elizabeth 1? Tompkins and Caleb Tompkins.

On Christmas Way 1844 Anna Brown, widow, made deposition in Surrogate Court recounting that she had taken the sealed envelope containing the Will from an old Frunk in which her husband kept valuable papers and had lately delivered it to her deceased husband's brother Nehemiah Brown of Rye.

Nehomiah 13 rown requested that the purported Will be accepted for probate 30 Fanuary 1845.

Caleb Tompkins and Elizabeth 1? Tompkins testified that they witnessed the signing.

Frederick 7. Coffin ordered the Will be recorded.

Therewith it was entered in Liber 28 of Wills page 176.

The proving is of singular interest.

The record opens with the declaration that a diligent search made to find certain kin "a sister by the half-blood" and "the children of a sister by the half-blood" had been unsuccessful. This search entailed the weekly printing for six weeks of an advertisement in the newspaper "Albany Argus"

29T6

THOS. S. CLARK, Surrogate.

29T6

THOS. S. CLARK, Surrogate.

Those one the housand eight hundred and forty-lour.

29T6

THOS. S. CLARK, Surrogate.

This people of the state of New York, by the grace of God, free and independent, to Anna Brown, widow of Nathaniel Brown deceased, Hannah Tyler, (a sister of the half-blood of the deceased, Hannah Tyler, (a sister of the half-blood of the deceased, whose place of residence is unknown and upon diligent inquiry cannot be ascertained, and several children, who are the children of Sarah Reynolds deceased, (another sister of the half-blood of the deceased, (another sister of the half-blood of the deceased, (another sister of the half-blood of the deceased, the names of which said children of the said Sarah Reynolds deceased, and places of cresidence is unknown, and upon diligent inquiry cannot be ascertained, send greeting.

Whereas Nehemiah Brown, of the town of Rye, has lately applied to our surrogate of the county of whereas Nehemiah Brown, of the town of Sarakale, deceased, in pursuance of the statute in such case made and provided: you and each of you are cited and required personally to be and appear before our said surrogate at his office in White Plains in the said county, on the solth day of January next, at one o'clock in the afternoon of that day, then and there to attend to the probate of said last will and testament.

In testimony whereof, we have caused the seal of office of our said surrogate of said county, of Westchester to be hereunto affixed. Witness of the county of Westchester to be hereunto affixed. Witness of the county of Westchester to be hereunto affixed. Witness of the county of Westchester to be hereunto affixed. Witness of the county of Westchester to be hereunto affixed. Witness of the county of Westchester to be hereunto affixed. Witness of the county of Westchester to be hereunto affixed. Witness of the county of Westchester to be hereunto affixed. Witness of the county of Westchester to be hereunto affixed. Witness of the county of

"I do give the use of all my real estate in the town of Scarsdale where I now reside to my beloved wife. Anna during her natural life and at her decease. I do give and devise the same to my brother Nehemiah 13 rown June and to his heirs and assigns forever. to Deborah Van Wart late Deborah Griffen six hundred dollars to Catherine Merritt niece of my said wife five hundred dollars to Anny Jewet wife of Nathan Jewet two hundred dollars to Andrew 13. Gale two hundred dollars to Andrew 13. Gale two hundred dollars to 13 enjamin Stater two hundred dollars

I do give and devise to my brother Nehemiah 13 rown's three children namely sanford Mary and Anna

one lot of land in the Town of Mamaroneck...number one hundred and one on the corner of Factory Errect cocalled and by the main road leading to Mamaroneck Landing

also Lot Number one hundred forty six --- bounded on the East by the aforesaid road to Mamaroneck Landing --- there being a Black Smith Shop on said lot

also a Lot and House now occupied by Joseph Lee together with the House and Lot now occupied by George 13axter --- I do hereby give the use and occupancy of the last mentioned House and Lot to the said Mary (Baxter) during her natural life

I do also give and bequeath to the said three children of my brother Nehemiah six hundred dollars to be divided equally between them

I do order my Exocutors -- to loan Five hundred dollars on 13 and secured by a Mortgage -- and the Interest accruing therein to be paid annually to the Trustees -- of the Methodist Episcopal Church in the Town of Mamaroneck --- for a term of twenty years

and at the end of that term I do bequeath the sum of five hundred dollars loaned as aforesaid to the Church and Congregation

I do give and bequeath to the Orogon Missionary methodist Society to the use of the Orogon Mission Two hundred and fifty dollars

I do give and bequeath to the hibesia methodist Mission two hundred and fifty dollars for the use of that Mission

All the residue of my personal Estate I give and bequeath to my said wife Anna to be at her disposal "

Then follows

"reserving out of my lands in scarsdale where I now reside a Burying Ground of the extent of twenty square rods for the interment of the relations of persons alroady intered there with a free and uninterupted passage to and from the said.
Burying Ground to the public High way leading to mamaroneck handing and my Executors are hereby directed to cause the said Burying Ground to be enclosed with a good and sufficient Stone Wall."

Nathaniel 13 rown appointed as Executors his brother Nehemials 13 rown Junior and Daniel Merritt of Kye and Elijah Tompkins of Scarsdale.

## Popham - Coal Merchank AND

1844-45 Popham, William U. coal 694 Broadway h. 122 Waverly pl. 1845 - 46 Popham, William U. coal 694 Broadway h. 122 Waverley pl. 1846-47 Popham, William H. 694 Broadway 4. 122 Waverley pl. coal 51 New Greenwich n. Perry h. 122 Waverley Pl. 1847.48 Popham, William H. Coal 199 Amos Broadway + Fourth 51 New 13 ox for orders at Tournal of Commerce office 199 Amos h. Amos c. Fourth 1848-49 Popham, William H. Coal 13 roadway + Fourth .51 New 13roadway + Fourth
199 Ances n. Amos c. Fourth 1849-50 Popham, William H. Coal 130x Journal of Commerce office 13roadway c. fourth 1850. 51 Popham, William H. Coal 13roadway c. Fourth 199 Amos h. 125 Fourth 13 ox for orders at Tournal of commerce

Thereafter William H. Popham is listed but is no longer designated coal.

William S. Popham returns to carry on the Coal business. In 1855-56 Lowis C. Popham is listed along with William S. Popham.

office

for William H. Popham are two related Scaredale records.

George 13. Varian and Famer Varian conveyed the old Tomking-Hadden property owned by Varian since late Colonial Times to Mark Spencer on 12 February 1851.

161 - 26

On 10 Time 1851, mark Spencer signed an Agreement with William Hill Popham his son in law relating to the Mill dam.

and consequently include the title to the entire bed of said River, and the use of the water thereoffer a distance to extensive with his ownership on both shores of said river.

AND WHEREAS the said party hereto of the second part has erected on that part of the said River belonging to him as aforesaid, a certain mill dam for hydraulic purposes and the present height of which is about twelve feet, and he or his grantees, lessees or assigns may hereafter wish to raise the height of or rebuild said dam or to creet other dams or works on said river, by which the waters thereof may be slowed or set back in such a manner as to overflow a portion of the said real estate so owned by the party of the first part, not now covered by the ordinary flow and course of the waters of said river "

for a stated consideration of \$10. William X. Popham was granted "the privilege of adding to the height of the dam now erected and owned by the \$aid party of the second part on the said river Bronx, to the extent of twelve feet, so as to make the same twenty four feet in height from the base thereof, or of building any other dam or dams, or other works for hydraulic purposes on any part of said river that he may now or hereafter own, provided that by so doing the surface or present ordinary water line of said river, along the line or shore of the land or real estate \$0 owned by the party of the first part, as the waters of said river now usually flow, is not extended more than six feet over said land or real estate."

1851.52 William H. BB Front h. Scaredale 1852.53 William H. BB Front h. Scaredale 1853-54 William K. BB Front h. Scaredale

manufacturers of sperm, land & whale oil 2 sperm & adamantine candles

1054.55	william H.	candles	88 Front	h,	Scaredale, N.Y.
1855-56	william H.	oili	88 Front	to.	scandale, N.Y.
			109 Washington		
1856-57	William H.	oile	109 Washington	h,	westchester
			88 Front		
1257.52	Wm. H.	oik	88 Front	H.	188 Wave Mey pl.
1858. 59	William H.	merchant	88 Front		118 wave ricy pl.
1859.60	William H.	oils	88 Front		118 Waverley Pl.
			109 Wash		110 //400//2,11
1860-61	wm. H.	oils	88 Front	la.	118 Waverley pl.
1861_62	Wm. H.	oils	88 Front		118 Waverley pl.
1862-63	wm. H.	oils	88 Front	li.	
1863-64	Wm. H.	oils	88 Front		
1964.65		Lard		Mo	1 19 Haverley pl.
12042 01.	Wm. H.	Men.ex	88 Front	10,	118 Waverley pl.
1885.56	Lewis C.	coal	696 Broadway	h.	scare date
			342 Fourth		
1856-57	Lewis c.	coals	199 Amos 690 Aroadway	se.	Scaridate
			ft. 10. 23		
1967.50	Lawie C.	coal	199 Amor 702 Broadway	se.	scaredate
			şc. 13. 23		
1858.59	Lowic c.	coal	199 Amos 702 Broadway	Se.	scaridate
			fe. w. 23		
1959.60	Lawie C.	coal	144 12, 10 702 13 roadway	la.	Scaredale
10. 1. 0.	,		229 Thompson	,	,,,,,,,,,,,,,,,,,,,,,,,,,,,,,,,,,,,,,,,
1060 61	Lewis C.	coals	25 n. Jenth av	la.	Scaredate
1860-61	Lewis C.	court	229 Thompson	•••	, configuration
			23 n. Tenth av.		
1861-62	Lewis C.	coals	945 Broadway	le.	Penna.
, ,			229 Thompson	,	
			23 n. Tensk av. 93 maiden Lane		
1862 - 63	Lewis C.	coals	23 n. Tenth av.	h.	(caridate
1863.64	Lewis C.	coali	945 13" way	Ba.	Searchale
		· ·	23 n. Tench av.	77,	"secol-kanana
1864 - 65	Lewis C.	coal	945 13° way		
1861.62	Robert C.	coal	119 Water	h.	westchester co.
1861.62	Nobert C.	coals	32 Pine	1.	Nextchester Co.
			945 131 way 23 n. fleventh av		
1867 - 64	Robert C.	coals	945 13 way	h.	pl. 2.
			32 Vine 23 n. Eleventh av.		
1864 - 65	nobert c.	coal	945 13° way	h.	Kearkhala
			32 Tine		•
		504	23 n. Eleventh		

fear of suncet ~ fear of sunrice

1775 -85 - 95 - 1805 - 15 - 25 - 35 - 45 and some yet lived who had faced intimately war-torn years of the Revolution.

To straggling survivore scattered around Westchester County went Dr. John M. Me Donald. Despite the handicap suffered when stricken with paralysis he journeyed about, garnered memories. Through his labors events long consigned to the past revived, returned vividly alive in recall. The random interviews include perforce accounts wherein scarsdale appears and reappears. Selected and arranged chronologically are incidents that portray reality of the wartime years.

John Williams

"The battle of Pelham commenced on the hill and ended down at Hutchinson's River at what we called thil Pell's bridge. I helped bury the dead."

p 116 p 168

Stephen Hall

"I was a small boy at the commencement of the war at Mamaroneck village. On Monday morning, 1776, on entering the School house I found Col. 12 ogers there, and our master told us there would be no school that day. Colonel Rogers was very rough looking, red eyed man, and occupied the School house as his quarters for some days afterwards. It stood on the west side of the 1°ost road, opposite to the road leading to my house and De Lancey's Neck. Rogers regiments (the Queen's Rangers) was 300 or 400 strong, well armed, but not in uniform, and, when night came, bivouacked around fires, in what used to be called Heathcote's heights or hill. Here they were surprised on monday or Tuesday (21st or 22nd) by an American party, and to have been three times as numerous that advanced across the fields

by way of the Quaker Meeting house.

A centinel was posted near the cross road to the Quaker meeting house a little north of the road and close to the low ground about 300 yards west of the Post road.

This centinel was killed by the Americans whose quides were good and well acquainted with the grounds

occupied by Rogers.

They attacked as I have always understood the main body and took one company prisoners. Rogers was said to have behaved well. He was asleep in the school house when the alarm was given and unmediately put himself at the head of his men and fired several times very heavily upon the assailants who retreated."

p 186 p 189 p 190

Francis Locor

"I have often heard my father doscribe the march of the British army on the day of the battle of White Plains. He stood, when he saw them, under the great tree in front of our house and they marched along the ridge which runs north near the white Plains road and near our residence. The troops he saw were, perhaps, the right column of the British army. As they marched down they drove before them an American force the advanced quard no doubt. The British were preceded by a strong body of pioneers who took the fences, and made bridges, Ec across brooks and over low grounds. They crossed the road on the west side of where it forks—that is, on the fox meadow prong, I think."

p 194

Prince Gedney

"I will be 90 years old on the 16th of December next and was born in Scarsdale. I came in possession of the Gedney family when an infant.

On the 28th of October 1776, I saw the advance of the 13ritish army to white Plains in two columns (the right column being composed of Scotch and Irish, and the left of Hessians) from the top of my master's house where John Gedney used to live.

The right column advanced by way of francis secons and Elijah Miller's marching along the fields south west of the road. The left column advanced near Lawyer Hatfields. Nothing separated them (that is the two columns) but the woods. The right column had several cannon and I observed one very long one in particular. Every now and then the cannoniers would stop, whoel about and fire at the Americans and then move on all again. The 13rons on that day was very high and much swollen in consequence of a freshet, and when the attacking column came to it, they either could not or would not cross until a bridge was built over it."

"Moses, the oldest son of Edmund Ward, Tonathan Rurdy and Tames Tompkins were quides at the battle of White Plains for the 13 ritish army."

#### Stephen Chatterton

"Michael Charterton who lived
from early in the last century until the close
of the Kevolutionary war at the foot of the hill
(Chatterton's) near the bridge was my father.
He was there during the battle of White Plains and
during the cannonade and firing, hid himself
in the cellar of the house. A party of the British advanced
from the south, an unexpected quarter and
took the Americans by surprise and decided the battle."

John Williams

"Ward's House was called 'Winter Hill'. When the British stormed it they came up secretly along the Bronx and through a cornfield. Were challenged by sentry whom they shot, and then advanced quickly and took the house."

"The house was afterwards burnt after it had been entered dismantled of doors windows roof to which they carted off, amounting to as many as fifty loads. This I saw."

p 119

Caleb Tompkunk

"Late in the fall + first part of the winter of 1776 Col. William Duer, Egbert Benson + Jonathan G. Tompking (all members of the committee of safety) were appointed to superintend the bringing off of all the stock forage + grain from the lower part of Westchester County, to prevent it falling into the hands of the enemy. Four Continental four home waggons with a number of ox teams were procured for that purpose. All the cattle and horse kind of all ages and sizes, also forage were brought to my father's farm. Jamuel Crawford (the Eather of Elijah Crawford) a stout, spirited man was conductor of the reams. Being down on a Sunday there was a good deal of skirmishing between Delevan's Hangers 4 the Tory resugees (Capt. Samuel Delevan who commanded a company of rangers was stationed at Judge Ward's house + went down every day to protect the teams ) mr. crawford called to see his sister + fell in the rear of the teams. The refugees came into the house the surrendered himself a prisoner. One of them asked him his name as soon as ne told it run him through with his bayonet. He was taken to kings bridge thrown into a waggon to be taken to New York + died by the way."

p 297 p 298

William 13arker

"Thad been cent on an errand on horseback to Captain John Tredwell and was returning home, being than about fourteen, when between my father's (Squire 13 onnets) and the next house couth (13 ates's) I mot a detachment of coldiers and was accosted by one of Colonel (imcoe's officers on the return of the party from the capture of General Thomas. This officer bade me dismount, threatening to cut my head off if I did not, and mounted the horse I had been riding himself. I followed on and enquired for the commanding Officer, and at length found Simcoe who after I had represented my case to him said: "Well, don't be afraid, my little man, you shall have your horse—march on with us for the present, and I'll send for him." Presently a soldier came along leading the horse which was given up to me. ——

13e fore I received my horse we had come near to Ward's House which had just then been burnt.
The roof and beams had fallen in and it was still burning."
P 158 P 159

william Griffen

"In 1779, the 13 ritish lay near the road where Nathaniel 13 rown afterwards lived, about two miles north of Mamaroneck village on the west side of the White 12 lains road.

The party that burnt 13ed ford went from near our house. (They started in the night and we did not hear of them or know of their excursion until their return) I think, but am not certain, they were the Queen's Rangers under Simcoe.

colonel Burr used to come to our house with Cornelius Oakley, who was his guide, or one of them

Lauxun --- Hix men took cider - three or four barrely from ux without paying - They brought a cart with them from white Plains and threatened to kill my father if he hindered them - and my father then went to the Plains and complained to the Duke who immediately sent an officer to us and paid liberally. The officer was angry because my father complained to the Duke. My father was a Neutral in politics and for that reason was suspected of being a tory.

my father invited the 10ukes officers, who paid us, to dinner — treated them to some 'cider 120yal; when they forgot their pique about his complaint to the 10uke, and got very merry.

I think some of the 12 ukes legion - Officers and men were 12 utch or German."

P 197 P 198

William Barker

"Kennicutt remained below until Arnold's Treason and then left West Chester and Went above.

He as well as Captain John Hunter, and Capt. Gilbert Dann, married a daughter of Colonel Samuel Drake.

Hunter and Kennicutt were each spies for both sides — false spies for the British and real for the Americans. Arnold knew all the spies, and when he went over, those of them within the British lines fled precipatately the moment they heard of his defection, and it was understood generally, they had a narrow escape.

Kennicutt was one taken up in scarsdale near my father's as a 13 ritish spy, by a party of sheldon's and carried above where he soon made his escape. He was at this supposed by every horseman to be a 13 ritish spy, and his capture and subsequent escape, were afterwards known to have been pre-concerted with the view of impressing the 12 oyalists and the public at large with the opinion that the American authorities considered him as strongly attached to the King and as being in the habit of rendering the tories important service.

After leaving west Chester in 1780, he lived a free life and it was said sometimes plundered. \_\_\_

When taken at scaredale Kennicutt was secured by a rope which he took with him to show his friends within the 13 ritish lines."

P 167 P 168

caleb Tompkins

In Luther minnicult who was acting as spy for the Americans, was on the neck at the time the with one Robert Simmons (who had been a Refugee Lieut, but had taken disquist the come back to the Americans) endeavoured to secrete these men. They built them up in a very wide stone wall near the water side, where they remained 2 or 3 days.

Kinnicutt 4 simmons layed sodge along the sides of the wall and fed them privately through holes in the wall. At length Ferris said there was a place at the upper end of the neck that was fordable at low tide.

Kinnicult + simmons then let them out of the wall + they went as privately as possible then, took off their clothes, bundled them up, put them on their heads forded the creek over to 12 than where they were obliged to conceal themselves 2 or three days before they entirely escaped."

p 240

#### William Barker

"Tohn and Isaac as well as their brother Cornelius (13 arker) were quides for the American and French armies. Isaac was the father of Mr. Stephen 13 arker.

Gilbert Vincent Tun! was the only smith in the shop at the time, and he doclined shoeing the horse on the ground that they were out of coal. This was considered an insufficient excuse, and some of the West Chester quides were along with the horsemen and knew that the father and Elijah were strong tories.

The whole of the American and French party therefore, considered that the want of coal was a more pretext to avoid doing a service to the upper party and they ended - vowed to compet the younger Vincent to do the work by force.

Resistance was offered - a scuffle ensued, and at length one of the dragoons drew a pistol and shot the young man dead.

when Elijah, who belonged to welancey's corps, heard of this, he vowed revenge, and having several nights waylaid the French scouting parties, he at length attacked one of Lauzon's patrols, and killed one of the captains of hussars at scarsdale.

Elijah Vincent was rather small, but a well built man and of uncommon courage. He returned from Nova scotia soon after the war, and lived in West Chester County for several years \_\_\_ he finally settled in Canada where he died."

p 224 p 225 p 226

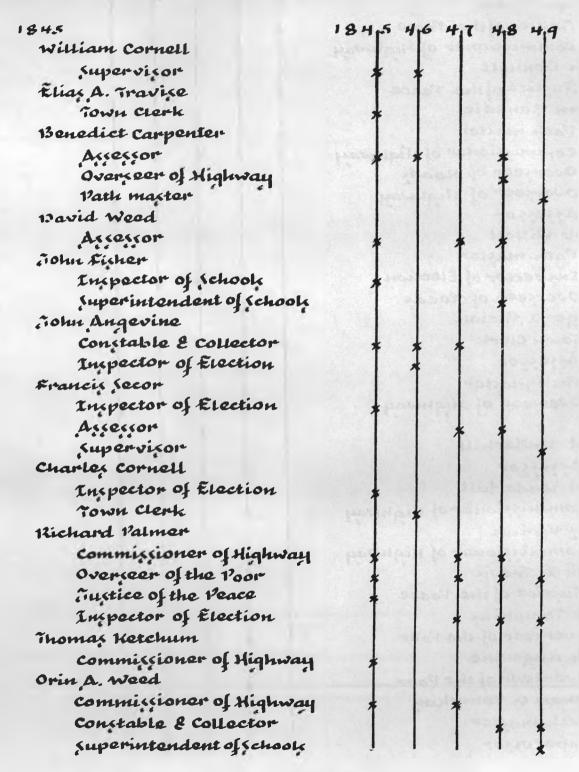
John Williams

"Gilbert Vincent was a black, mith and his shop was within a quarter of a mile of East Chester Church.

--- he told the truth when he said to the French horseman that he was out of coal ---

Elijah Vincent --- shot a French officer at scarsdale, dispoiling him of all his arms which he afterwards showed ma, and which I saw consisting of a sword, dagger, pistols, epaulettes, scarf, bolt, ac — all extremely elegant."

p 119 p 163 p 120



1845 184,5 4,6 4,7 4,8 4,9 Joshua Underhill Overseer of the Poor George Wildey Justice of the Peace Commissioner of Highway John Bonnett Justice of the Peace Hiram 13 enedict Path master commissioner of Highway Overseer of Roads overseer of Highway Assessor Jacob Willett Path master Inspector of Election overseer of Roads George 12. Varian Town Clark Assessor Path master Overseen of Highway 1846 David Underhill Accessor Edwin Underhill commissioner of Highway James Varian commissioner of Highway Joseph I. Travis Justice of the Peace Elijah Tompkins Overceer of the Poor Elijah Angevine Overseer of the 1'oor Tonathan G. Tompkink Path master Supervisor

1847	184,5	4,6	4,7	4,8	4.9
Henry Bederer					
Town Clerk			*		
Tosse fisher					
Commissioner of Highway			*		
Pound master				*	
120swell Mills					
Inspector of Election			*		
james McCabe	3,34				
Overseer of the Poor			*		
iacob Carcon					
Overseer of Roads			*		
Overseer of Highway				*	*
Edwin 7. underhill					
Overveer of Roads			*		
1848					
William Morrell					
Town Clerk				*	*
Richard Carpenter	0.0				
commissioner of Highway		48		*	*
James Griffen					
Overyeer of Highway				*	
1849					
No New Entries		1			1

The family

nonathan Griffin Tompking

25 Oct.

8 Aug. 1868

1796 18 Dorothy Smith Peterson

21 Nov.

27 Mar.

1795

1869

calelo	1825 _ 1910	Cornelia Laughlin	1831 - 1908
William Peterson	1826-1919	Mary Lenox	1830_1881
, iames	1828 - 1911	Unmarried	
13eborah Varian	1935 - 1923	unmarried	

Of the family col. Raymond T. Tompkins of Watertown, N.Y. writes

"I might mention that my grandfather caleb and his sister Deborah Varian taught school at scarsdale. Their brother of course was william 1?

My grandfather did not spend much time as a school teacher. He did have a track and raised horses in Mamaroneck.

Later he moved to New York City and had the Fifth Avenue stages, and then went into the trucking business. He was a recognized authority on horses. When the horse drawn trolley cars were proposed, it was arqued that they would never be a success for people would not venture out into the middle of the unpaved streets to use them. They would prefer the curb service of the stages.

my father Hiram Wichrow Tompkun born in Mamaroneck was named Wishrow after grandfather's close friend."

The original 10eeds whereby Caleb Tompkins after 1795 added to his holdings both in Scarsdale and Greenburgh during the next score years were all recorded 13 10ecember 1877.

Trames Tompkins

+ Wife Elizabeth

of Circonburgh

40

calab tompking

of scarsdale

15 Nov.

1797 2 96 1154 12ac. 12ac.

Greenburgh

Tonathan G. Tompkins

of scarsdate

10

Caleb Tompkink

of scarsdale

21 Tan.

1808 One 120Har Hac.

Scaredale

Monathan G. Tompking

of searsdale

10

Calob Tompking

of (caredale

19 April

1813 \$ 250 16 ac.

scam dale

Monathan G. Tompkins

of scarsdale

10

Caleb Tompkins

of (caridale

25 Feb.

1814 \$ 10 000

180 ac estimate

Scarsdale + Greenburgh

517

caleb Tompkins died intestate. For several years his heirs held his lands as tenants in common. The map of scarsdale in the 1851 Atlas of Westchester County tersely labels the lands "Heirs Tompkins".

Highway Commissioners

In 1846 the Western Road District was divided and thereafter termed the Northern and Southern Districts.

The division line was set

"at the gate of Toseph I. Travis south of his barn
and leading into his orchard opposit the house

of John Fisher and that Jonathan G. Tompkins and
John Fisher be set off in the upper or Northern District."

rne length of service for Highway Commissioners was extended.

In 1848

Uiram 13 enedict 1 year

12 avid Wood 3 years
13 enedict Carpenter 2 years
Francis Secor 1 year

At the Town meeting of 1850 it was resolved that the Town raise ten dollars for repairs of Bridges.

Manadick-1850 Carpantar Tramos it and Capa it and Capa -1858 Orrin A. Weed was appointed to replace Llijah Tompkins. 1856 Whan William Fish nold the post of round master it was "necolved that for the entiting year all horned cattle, Horses, sheep and Hoggs and Goese are sorbidden to be lest running at large on the Highway in the Town Sagod . of scarsdale under penalty of the Law."

520

William Hill Popham.

1 Oct. 27 June
1817 1880
Sarah Huldah Spencer
25 Sept.
1825 1889
Married 10 November 1846

20 July 16 Feb. 1893 ptark (pencer 1º opham m. Ella Josephine 13 rush 15 Oct. 18 Aug. 22 Oct. 1849 1920 Eliza Hill 1º opham unmarried 17 July 13 April 1851 1923 William Hill Popham m. Letitia Birdsall 22 Aug. 1853 1892 George Morris 1º opham unmarried 8 Nov. 10 Aug. 1959 Lewis C. 1º opham unmarried 18 June 19 May 1861 1887 Sarah H. 1º opham unmarried 18 June 19 May 1861 1887 Sarah H. 1º opham unmarried 18 June 19 May 1861 1887 Sarah H. 1º opham unmarried 18 June 19 May 1861 1887 James Lenos 1º opham unmarried 20 Dec. 11 Jan.	Harriet Spend	er Popham	m. Charles Edward Cros	well 8 April
Mark (pencer 1ºopham   m. Ella Tocephine 13 rush 15 Oct. 18 Aug. 22 Oct. 1849 1920   Riza Hill 1ºopham   unmarried   17 Tuly 13 April 1851 1923   m. Letitia Birdsall 22 Aug. 1853 1892   unmarried   1853 1892   unmarried   1854   unmarried   unmarried   1854   unmarried   unmarried   1856   unmarried   unmarried   1861 1887   farah H. 1ºopham   unmarried   unmarried   1865 1951   unmarried   1890   1865 1951   unmarried   1890   1865   1951   unmarried   1890   1865   1951   unmarried   unmarried   1890   1865   1951   unmarried   unmarried   unmarried   1890   1865   1951   unmarried   unmarried	20 July	16 Feb.	and the second second	
Mark (pencer Popham   m. Ella Tocephine Brush 15 Oct. 18 Aug. 22 Oct. 1849 1920   Riza Hill Popham   unmarried   17 Tuly 13 April 1851 1923   m. Letitia Birdsall 22 Aug. 1853 1892   unmarried   1853 1892   unmarried   1854   unmarried   1854   unmarried   unmarried   1856   unmarried   unmarried   1861 1887   unmarried   unmarried   1861 1887   unmarried   1865   unmarried   1865   unmarried   1890   1865   unmarried   1890   1865   unmarried   1890   unmarried   1890   unmarried   1890   unmarried   1890   unmarried   1890   unmarried   unmarried	1847	1893		
18 Aug. 1920  Tiza Hill Popham unmarried  17 July 13 April  1851 1923  William Hill Popham m. Letitia Birdsall 22 Aug.  10 March 10 bec. 1890  George Morris Popham unmarried  8 Nov. 10 Aug.  1859 1908  Lewis C. Popham unmarried  18 June 19 May  1861 1887  Sarah H. Popham m. George H. Purser  18 Jan. 31 Dec. 1865  Janes Lenox Popham unmarried  22 Dec. 11 Jan.	mark Spencer	· 1°opham	m. Ella Tosephine 13 m	ush 15 Oct.
1851 1923  William Kill Popham M. Letitia Birdsall 22 Aug.  10 march 10 bec. 1890  1853 1892  George Morrix Popham unmarried  8 Nov. 10 Aug. 1959 1908  Lewix C. Popham unmarried  18 June 19 May 1861 1887  Sarah H. Popham M. George H. Purser  18 Jan. 31 bec. 1865  1865 1951  Jamex Lenox Popham unmarried  22 bec. 11 Jan.				
1851 1923  William Kill Popham M. Letitia Birdsall 22 Aug.  10 march 10 bec. 1890  1853 1892  George Morrix Popham unmarried  8 Nov. 10 Aug. 1959 1908  Lewix C. Popham unmarried  18 June 19 May 1861 1887  Sarah H. Popham M. George H. Purser  18 Jan. 31 bec. 1865  1865 1951  Jamex Lenox Popham unmarried  22 bec. 11 Jan.	1849	1920		
1851 1923  William Kill Popham m. Letitia Birdsall 22 Aug.  10 march 10 bec. 1890  1853 1892  George Morris Popham unmarried  8 Nov. 10 Aug. 1859 1908  Lewis C. Popham unmarried  18 June 19 May 1861 1887  Sarah H. Popham m. George H. Purser  18 Jan. 31 bec. 1865  1865 1951  James Lenox Popham unmarried  22 bec. 11 Jan.	Ruza Hill Pop	ham	unmarried	
William Hill Popham  10 march 10 pec. 1853 1892  George Morrix Popham  8 Nov. 10 Aug. 1859 1908  Lewix C. Popham 18 June 19 May 1861 1861 1887  Sarah H. Popham 18 Jan. 1865 1951  Janek Lenox Popham 22 Dec. 11 Jan.	17 July	13 April		
William Hill Popham  10 March  10 Dec.  1853  1892  George Morrix Popham  8 Nov.  10 Aug.  1859  Lewix C. Popham  18 Time  18 May  1861  Sarah H. Popham  18 Tian.  31 Dec.  1865  1951  Tamex Lenox Popham  22 Dec.  11 Tian.	1851	1923		
1853 1892  George Morrix 1°opham unmarried  8 Nov. 10 Aug. 1859 1908  Lowix C. 1°opham unmarried  18 Finne 19 May 1861 1887  Sarah H. 1°opham m. George H. 1°meer 18 Fian. 31 Dec. 1890  1865 1951  Fiance Lonox 1°opham unmarried  22 Dec. 11 Fian.	William Hill Popham		m. Letitia Birdsall	22 Aug.
1853  George Morrix 1°opham  8 Nov.  10 Aug.  1859  Lewix C. 1°opham  14 May  1861  1887  Sarah H. 1°opham  18 Jian.  1865  1951  Jianex Lenox 1°opham  22 Dec.  11 Jian.				
George Morrix 1°opham ummarried  8 Nov. 10 Aug. 1859 1908 Lewix C. 1°opham ummarried  18 Tiune 19 May 1861 1887 Sarah H. 1°opham m. George H. Purser  18 Tian. 31 Dec. 1865 1951 Tiamex Lenox 1°opham ummarried  22 Dec. 11 Tian.	1853	1892		
8 Nov. 10 Aug.  1859 1908  Lewix C. Popham unmarried  18 Finne 19 May  1861 1887  Sarah H. Popham m. George H. Purser  18 Fian. 31 Dec. 1890  1865 1951  Fiamex Lenox Popham unmarried  22 Dec. 11 Fian.			unmarried	
18 June 14 May 1861 1887 Sarah H. Popham m. George H. Purser 18 Jan. 31 Dec. 1890 1865 1951 James Lenox Popham unmarried 22 Dec. 11 Jan.	8 Nov.	10 Aug.		
18 June 14 May 1861 1887 Sarah H. Popham m. George H. Purser 18 Jan. 31 Dec. 1890 1865 1951 James Lenox Popham unmarried 22 Dec. 11 Jan.	1859	1908		
18 June 14 May 1861 1887 Sarah H. Popham m. George H. Purser 18 Jan. 31 Dec. 1865 1951 James Lenox Popham unmarried 22 Dec. 11 Jan.	Lewis C. Popha	m	unmarried	
1861 1887 Sarah H. Popham m. George H. Purser  18 Jan. 31 19ec. 1890  1865 1951 James Lenox Popham unmarried  22 19ec. 11 Jan.				
Sarah H. Popham m. George H. Purser  18 Tan. 31 Dec. 1890  1865 1951  Tames Lenox Popham unmarried  22 Dec. 11 Tan.				
18 Tan. 31 19ec. 1890 1865 1951 Tames Lenox Popham unmarried 22 19ec. 11 Tan.			m. George H. Purser	
1865 1951 Tames Lenox Popham unmarried 22 Dec. 11 Tan.				1890
Tames Lenox Popham unmarried 22 Dec. 11 Tan.	1865			1 - 1 - 1 - 1 - 1 - 1
22 Dec. 11 Tan.			unmarried	
	1866	1941		

#### Incongruous ~ Powder Mill ~ Scarsdale!

Tragedy swooped down and remained. Ill-fated events of its stay center around one Ernst F. Haubold.

Despite sinister omens revealed by chiseled inscriptions on gravestones in the old burying ground on Hantsdale Avenue, warning went unheeded.

".C. Kogh, a native of Germany, was killed march 21, 1847 by explosion of the Powder Mill at Morinqville Westchester Co. N. 7."

"Menny Franz died April 30, 1847 in Consequence of Thy Way received by the Exploding of the Yowder Mill."

p 73 Hansen - Scaredale

On 23 April 1847 Haubold, himself a German, bought for 5 8 000 three tracts of land heretagore released in 1846 to Henry E. Moring

Tames Me Cabe and Wife	Figge Fisher and Wife	Eleazer Hart and Wife
37 acres	16 acres 31 sq. rd.	1/2 acres
Searedale and	scarsdale and	
Greenburgh	Greenburgh	Greenburgh
115 - 199	115 - 196	116 _ 522

Then 10 November 1847 Haubold added 2065 acres in Greenburgh which he bought of William Willis and Wife. The bounds extend

"to the centre of the old channel of the said Bronx River thence southerly by and with the centre of the said old channel --"

(oon thereafter, 5 January 1848, Haubold bought a small lot in Greenburgh from Peter I. Yerick and Wife.

One hundred feet of the plot, measuring 100'x 6'x 108'x 54',

lay along the highway leading from Harts Corner to Scarsdale.

428 - 5

Next from Tames Willis and Wife he bought 10 32 acres in Scarsdale for \$ 831.25 on 29 April 1848.

"13 equating at a point formed by the intersection of the centre line of the 13 ronx 12 iver with the southern line of land of Martha De Lancey---

--- to the centre line of 13 ronx River thence along said centre line to the place of beginning."
123-375

Shortly after, C.F. Vogel a native of Saxony
"wax killed by raking fire of his powder clothes
on the 29th Aug. 1848, aged 28 years."

p 73 p 74 Hansen - Scarsdale


Houbold made his last land purchase 29 December 1848—
another lot in Greenburgh 70'x 96'x 70'x 60' from Isaac, N. Barker
and wife. The small piece with highway frontage of 70 feet
ran 96 feet to the west bank of the Bronx River and adjoined
the Yerick Lot.

426 \_ 6

The weed given by Henry E. Moring for the Mc Cabe land and the weed given by William Willis to Ernst E. Hausold reserve land that had been conveyed to the New York and Harlem Rail Road Company.

The 1/2 acres of Hart land is bounded by the easterly line of the Rail Road.

suring its heyday the mill manufactured Powder for the Government reportedly said to have been used in the Mexican War. Also, 12 ynamite was supplied to the Railroad for blasting in construction work of the Hudson River 12 ivision.



Anthony F. Lazzara from Collection of Museum of the City of New York

### Troubles dire beset!

1 September 1849 Ernest F. Haulsold for \$ 500. conveyed to John W. mills of White 12 lains four separate parcels ~ 10 39 acres in Scar dale (James Willis) and in Greenburgh 2065 acres (William Willis) and the highway loss purchased of Yerick and Barker.

further, Haubold agreed to pay John W. Mills
on 1 September next 5.300. and every year hereafter for
"use of land covered or ponded by water
backed or damed upover the lands hereby conveyed
by the dams across the Brows river on the lands
and premises south of the lands and premises
hereby conveyed."

pertructive explosions destroyed the Magazine, the Cooperage and forced abandonment of the Powder Mill. The fate of its disappearance is but part of the prolonged inevitable finish.

```
James M. 13 ates
   Tames M. fuller
26 Oct.
   1849 5 8 300. 16 ac. 31 cq.rd.
                                         139- 61
   James M. fuller
   Ernest F. Haubold
 1 Jan.
   1850 (16000. 16 ac. 315q.rd.
                                         147-287
                    1/2 ac.
   Ernest F. Haubold
   Carl Liebschner
   1850 (13375. 16 ac. 31 sq. rd.
20 Dec.
                                         165-96
```

```
George F. Putnam
              Receiver of
             Emect F. Haubold
   Isaac F. Smith
14 Nov.
                     sale of
          5 1010 Agreement
                                        428. 1
   Hiram Paulding
   Albert G. Lee
   uq. 37 ac.
1856 : 8200 16 ac. 315q.14d. 343.414
 1 Aug.
                    1 % ac.
   Hiram Paulding
           Referee
   Albert G. Lee
                    10,39 ac.
1 Aug.
   1856 5 1 200
                                       345. 400
                    20 65 ac.
                     2 Lots
   Mary U. Ward
   Baniel Shepherd
                    Lots
25 Aug.
   1857 $ 600 AGH
                                       365 - 372
   Albert G. Lee
   waniel Shepherd
                    37 ac.
25 Aug.
   1857 5 13 000 16 ac. 31cq.nd. 365.378
                     1/2 ac.
                     10.39 ac.
                     20.65 ac.
                      2 Lots
```

526

Agreement

Mary G. Ward with

Ernest F. Haubold

6 June 1854

428

### The Agreement to promote beneficial sale cites

37 a	e. Şearşdale Greenburgh	Tames Mc Cabe and Wife to Henry E. Moring	2 may 1846 115 - 199
16 a.	rd. Greenburgh	rosse Fisher and Wife 10 Henry E. Moring	19 may 1846
1省。	c. Greenburgh	Eleazer Hart and Wife to Henry E. Moring	26 Oct. 1846 116 - 522
10/00 4	c. Scarsdale	Tames Willis and Wife to Ernest F. Haubold	29 April 1848 123 -375
Lot	Groenburgh	Peter I. Yerick and Wije to Ernest f. Haubold	5 71an. 1848 428_ 5
Lot	Greenburgh	Trace N.13arker and Wife to Ernert F. Haubold	29 10ec. 1848 428 - 6
20,00 0	c. Greenburgh	William Willis and Wife 10 F. F. Haubold	10 Nov. 1847 343 _ 422
96 41 au	e. Scarsdale the Bronx or	Nolm W. Milk 10 Mary G. Ward	5 Tune 1854 271 - 68
	De Lancey Farm		

kworn and deposed by John W. Mills 31 January 1860 before George 12 Nelson, Commissioner of Deeds City of New York. Record certified 3 February 1860 by Jino. Clancy, Clerk.

Acknowledged by mary G. Ward 21 Feb. 1860 before Israel Purdy.

Recorded 25 February 1860 by John J. Jenking, Registrar.

The weed given waniel shepherd emphasizes, establishes "mill" property.

> "13 ut this deed is intended to carry and convey all the water power dame right of overflow and appurtenances connected with situated upon or adjoining the property here conveyed or any part of it and such water power and right of overflow are hereby conveyed and assured to said shepherd his heirs and assigns forever. Together with all and singular the tenements hereditaments and appurtenances hereunto belonging."

Baniel Shepherd

and Wife Mary 12.

Abraham R. Lawrence

22 May

1858 5 30 000. Eight Lok

ABCDEFGH

388- 461

known as 1°owder mill 1°roperty

Abraham R. Lawrence

Exex. of

Sophia E. Sharpe and Husband

15 Feb.

1867 \$ 17 500. Right Lore

AIBCDEFGH and 13 roux River or 122 Lancey Farm

Sophia E. Sharpe

and Husband Charles H. Sharpe

Tohn Stricker Coles

of Augusta, Georgia

20 April

\$ 30 000. Powder Mill Loss 100 Lancey Farm

636\_318

# neath of Major Popham

Died.

This morning, Sept. 25th, after a short illness, Major WM.

POPHAM, aged 95 years.

His relatives and friends are invited to attend his funeral, from his late residence 122 Waverly place, to-morrow (Sunday) afternoon, at half past 5 o'clock. Funeral services at St Matthew's church.

### The Evening Post, September 25, 1847

DEATH OF MAJOR POPHAM.—This veteran officer, well known for his services in the war of our independence, died this morning, aged 95 years. He was, we believe, at the time of his death the oldest commissioned officer of the United States, and the President of the Society of the Cincinnati.

## The Evening Post, September 25, 1847

Honors to the Late Major W. H. Popham.—A communication was received from the Mayor, by the Board of Aldermen, last evening, announcing the decease of Mrjor W. H. Popham, who at the time of his death was the President of the Society of the Cincinnati, and the eldest surviving commissioned officer who fought in the revolutionary war, and suggesting that the Common Council take such measures in reference as they might see fit. Resolutions were accordingly offered and adopted, in favor of transmitting to the friends and family of the deceased a letter of sympathy, also in favor of displaying the city flags half mast to-morrow, from sunrise to sunset, in respect to his memory.

The Evening Post, September 18. 1847 Courtesy of The New York Historical Society, New York City

# New York State Society of the Cincinnati. GENERAL ORDER.

NEW YORK, Sept. 27th, 1847.

the Vice President to announce to the society the death of their venerable President, Maj WILLIAM POPHAM, at the advanced age of 95 years. Major Popham was also President General of the General Society of the Cincinnati of the United States.

He was a native of Ireland, and came to this country previous to our Revolution, and was at its commencement appointed a licutenant in the army, and at the batile of Long Island, with a detachment of troops under his command, captured and brought to headquarters in this city, a British guard with its commanding officer, and was highly complimented by General Washington on the occasion; he was afterwards appointed an aid-de camp to General James Clinton, and subsequently to Baron Steuben, by whom he was much beloved; he continued in the service till the end of the war, was a brave and accomplished officer, and a gentleman of considerable legal and literary acquirements. He held for a long time an important civil office connected with our courts of justice. He always sustained the character of the most exemplary punctuality in the execution of his official duties. In private life he was respected and beloved by all who knew him; his mental faculties were retained with great vigor until the last moment of his life, and died as a christian soldier, with the confident hope that his piety and faithfulness would entitle him to the reward in the life to come promised to those who continue faithful to the end.

"Sweet sleep the brave who sink to rest With all their country's honors blest."

The members of the Society are requested to wear the usual badge of mourning for thirty days. By order

Gen. ANTHONY LAMB, Vice President. ERWARD P. MARCHLIN, Secretary. 28

The Evening Post, September 28, 1847 Courtesy of The New York Historical Society, New York City

The late Major Pophum - The funeral of this venerable man took place on Sunday afternoon, in St. Matthew's Church, Christopher street, commencing at six o'clock. The attendance was very large, and as the deceased was the Presidest of the Cippingati Society, the members thereof. turned out in great numbers for the purpose of honoring the memory of the departed. The Rev. Jesse Pound officiar ted on the constion, and was assisted by Reverents Dra. Berrian, and Wainwright, Rev. Messrs J.M. Forbes, Meail and Balch. The pall bearers were Meers. S. B. Hoffman James Keut, Jno Noble, A. L. McDonald, Mark Spencer G.n. H. G. Stevens, Mr Edward M. Laight, and General A. Lamb.

After the usual ceremonies were performed, the remainsof the deceased were consigned to the vault of the Church, whence they will be subsequently removed to his family hurial place at White Plaine. The death of Major William Pupham commend on Samurday magning last, in the 95th year of h sage. He was di-tinguished for his intelligence and amiability, and universally respected and beloved by all who knew him. For forty years previous to his death, he led the H'e of a retired gentleman, and left behind him a handsome perty. He had a country seat at Wh te Plains, where he was in the table of spending much of his time, and it was only last week that he visited his country house, in the enjoyment of u -ual health. He was a patriotic man having served as an officer in the Revolution; and he died helding an flee which was ence held by Washington the Presidezey of the Society of the Clocionati. He was a good man and an accomplished gentlemen, of whom is might be said,—
"None, saw him, but to love him,

Charles Whitehead Carmer

7 June 9 March
1811 1883
Mary Morris Popham
1 Oct. 20 Sept.
1819 1910
Married 15 December 1847

William Popham Carmer 22 Dec. 27 Aug. 1848 1919 m. Eleanor 13. Parmelee 19 Oct. Henry C. Carmer 23 feb. 22 July 1882 1850 1929 Robert Hill Carmer 11 Oct. 2 Ock. 1861 m. William Ozgood Davis 15 Dec. Rlizabeth Willett Carmer 19 May 28 1) ec. 1892 1853 1925 Agnes Stewart Carmer ,3 12ec. 2 Sept. 1940 Arthur Morris Carmer 19 April 7 Aug. 1856 1864 Gertrude Campbell Carmer m. George Houston Brown 6 June 9 Jan. 14 Sept. 18 83 1859 1846

stephen Griffin 9 sept. 2013ec. 1847 1847

Notice
of the
probate of the Will
of
teephen Griffin

icensed by Troising Griffin

Forusha Griffin Folm C. Griffin Abigail Griffin Staphan Wright Amy T. Wright Thomas T. Griffin formerly
formerly
Amy 7.... Griffen
married out of
Friends Meeting
before 9 June 1828
disowned

society of Friends marriage Hecords Purchase

"I, Stephan Griffin of the town of scandale ... give and bequeath unto my wife Forusha Griffin and to my daughter Abigail Griffin and the ine of the room known by the name of oast room and also the bedroom known by the square hown by the name of the square bedroom also the closet known by the name of the antique and also the closet known by the name of the antique name of the cloth closet

I also give devise and bequeath unto mysaid wife incrusha Griffin and to my three children. Abigail isoseph and isolm C. Griffin the use of all the residue of my estate real and personal as long as they pay or cause to be paid the interest of the money I shall or may owe at my decease

that my said Executors soll or any part that my said Executors soll or any part of my roal and personal estate at their discretion at any time and either at public or private sale as they shall think bost notwithstanding my said devise to my said wife and three children

I direct my Executor, to pay over to my said widow one half thereof and the remaining half I give to my three children ""

Will 30-417

Stipulations if if if conclude directives cited in the remainder of the Will signed by Stephen Griffin

y, of the estate to Toseph

2, of the estate to John C.

if he survives his wife Deborah L. or

if he has a lawful child who attains age 21

only if John C. grants the privilege may Joseph "fetch a wife to reside in the Jamily"

signed a marriage contract 9 september 1848 whereby each secured their estate for heir by former marriage.

154- 28

Administration of the estate was kept within the family.
6 February 1851

Toteph Griffen

4 Wife Harriet

convey to

Tohn C. Griffen

37 acres

Nohn C. Griffen

4 Wife Deborah L.

convey to

Noseph Griffen

33 acres

N David Underhill

Tohn Morrell

Tohn Morrell

Daniel Griffen

Maniel Griffen

Tokeph Griffen

William H. Cornell Samuel S. Cornell

Salt Meadow

Parcel One

N Sohn Morrell

F Sohn Morrell

1 Daniel Griffen

W Soceph Griffen

Parcel Two

N John C. Griffen E Lane

S Daniel Griffen
Samuel F. Mott
John Morrell
William H. Cornell
William H. Cornell

Salt Meadow

13oth transactions were witnessed by Israel Purdy.
13oth Deeds were recorded 12 February 1851.

159 - 24

1.59 - 26

may first 1851

nounc. Griffen, weborah L., norusha and Abiqail mortgaged the 37 acres to Nathaniel Sniffen for 5 800.

Meg 106 - 334

May first 1851

nortgaged the 33 acres to Nathaniel Sniffen for \$ 400.

Mig 105. 311

may 24 1860

"Whereas Toseph, Terusha and Abiquil Griffin conveyed certain lands to Harriet Griffen to secure payment of the s 400" Richard H. W. Griffen set over two loss along "the Road leading from Friends Meeting House to the Road leading from White Plains to Mamaroneck" & 8 acres and 1 acre to Toseph Griffen.

436- 165

May 24 1860

Tokeph Griffen conveyed the 8 acre plot to John C. Griffen for \$ 800.

May 24 1860

Toreph Griffen conveyed the 1 acre plot to William Cornell for \$ 100.

second Marriage

marriage Contract

7 September 1848

of Toroph Griffen of Caradale and Harriet Dixon, Widow of Flijah P. Dixon of Mamaroneck

"WITHESSETH that WHEREAS the said parties being about to celebrate the laws of Matrimony, and being each possessed of property both real and personal and having each children the issue of former marriage do agree and covenant with each other as follows, viz:

inat the said roseph is not to claim have or maintain any control over or management of the property of the said Harriet owned and possessed by her or her said children, nor is he to own or possess himself of any part of her said property by virtue of the marriage contract or otherwise except in the following cases, to wit:

In case the said Marriet shall become infirm from sickness or other causes, during the lifetime of the said Toseph or shall have issue by him then the said Toseph is to have and possess such power and control over and become the owner of such part and portion of the said Marriet's estate & property as he would by law be entitled to by virtue of the marital rights

AND it is jurther agreed & covenanted that in case the said Harriet shall survive out live the said Foseph she is not to share in or become possessed of any part of the seperate and independent estate of the said Foseph.

And it is also agreed that each of the parties hereto shall be at liberty to dispose by will or otherwise of his or her separate and independent estate and property without the consent of the other or of his or her interference so far as their rights shall exist under and by virtue of the above covenants and agreements

AND it is further agreed and covenanted.
the agreements covenants and undertaking
herein made and entered into, shall extend to and
bind the respective hours? assigns of the said
coseph and Harriet

IN WITHERS WHEREOF WE have hereunto ret
our hands and reals the day and year above written
and prior to the rolemnization of the marriage contract
in the presence of
Richard Palmer
John C. Griffen

Larriet 1sixon

WESTCHESTER COUNTY, SS.

on the 12"day of February 1851

before me came John C. Griffen known to me
and being duly affirmed, says that he resides
in the Jown of scarsdale, in said County,
that he knows Joseph Griffen and Harriet Dixon
to be the individuals described in & who executed
the preceding instrument, and he saw them sign
the same, and heard them acknowledge
the execution thereof, and that he subscribed
his name as witness thereto.

Isaac Purdy, Sustice of the Peace

A true copy of the original instrument and acknowledgment thereof recorded february 12" 1851 at 60'clock P.M.

Robt. R. Oakley, Clerk

# sold to Hyatt

Other original Cudner owned acres which Caleb Hyatt bought of Francis Losee in 1841 next became Popham. For \$400 Caleb Hyatt and Sarah his wife sold 7 acres on 10 September 1849 to William H. Popham of the City of New York.

N land of William H. Popham

E land of New York and Hartem Rail Road

S land of Peter Bates

W Bronx River

138 455

The next year, 1850, on the first day of Time Caleb and Sarah Hyatt sold 20 acres 2 roods 35 perches for \$ 1657.50 to William H. Popham of the Town of Scarsdale.

N land of William H. Popham

£ lands of William H. Popham and Caleb Hyatt

( lands of Caleb Hyatt and Peter 13 ates

w lands of New York and Harton Rail Road and William H. Popham

149 - 46

of 1December 1850 for 12 200 Caleband Sarah Hyatt granted another piece of land, by estimate 20 acres, to William H. Popham of the City of New York.

"commencing at the northwesterly corner adjoining land late of Major William Popham and land of the said William K. Popham (lately conveyed to him by said Hyatt and wife) to other land of said Caleb Hyatt which was conveyed to him by Bishop (herwood, Executor &c., of Reuben Cudner deceased; thence easterly by and along said last mentioned land of said Hyatt ... as the fence now stands (being a stone wall) to land of Roswell Milk late of francis Losee; thence northerly by and along the land of said Roswell Milk to the said land late of major William Popham, thence westerly by and along the said land land ... to the place of beginning."

153 - 448

In 1855 Caleb Hyatt bought a neighboring farm in New Rochelle. The nearby 47 acres along Hutchinson River lies within Parcel 16, one of the disputed parcels, on the 1774 Map. He bought the farm for 5 5 500 from Minor H. Keith and Wife Emily. The 120ed, 1 September, identifies the tract as the same conveyed to the Grantors 8 Francary 1855 by Alsop H. Lockwood, Sheriff of the County."

caleb Hyatt died Tuly 28, 1864 aged 75 yrs. 2 mos. 2 da. according to his tombstone in the Churchyard of St. Tanies the Less.

The Fourth clause of his Will dated 30 April 1863 reads
"I give and devise to my said wife sarah Hyatt
the farm now owned by me, situated in the town
of scarsdale aforesaid for and during the term
of her natural life and from and after her decease
I give and devise my said farms to my sons
Oliver A. Hyatt and Risha Hyatt and to my daughter
sarah Hyatt to have and to hold the same
to them their heirs and assigns forever
as tenants in common share and share alike."
Will 48-97

To his children he specifically bequeathed his farm in New Rochelle adjoining lands of Lewis G. Morris containing about forty acres of land and also his house and lot in Greenburgh.

Calob Hyatt named his sons Oliver 1. Hyatt and Elisha Hyatt his Executors.

## , Midcentury Changeover

mideentury years mark and are marked with breakaway from the past

These the years weath laid a heavy hand.

Tiames Varian 1841 Dec. 26	caleb Tompking 1846 Fan. 1	Major William Popham 1847 (Cpt. 25
11ephen Griffin	. Tolm L. Cornell	william Maviland Cornell
1847 Dec. 20	1849 Mar. 21	1850 Feb. 28
.70hn Tisher 1850 Apr. 19	Tohn 13 onnett 1850 May 14	Tames fenimete Cooper
Phebe Carson	Nothua Underhill	varid weed
1852 Sept. 13	1852 Dec. 1	1853 Nov. 2
Anna 13 rown	Thomas Ketchum	Trade recor
1854 Oct. 2	1856 Nov. 10	1857 Fran. 16
Tames McCabe	Thomas T. Cornell	Richard Carpenter
1858 Teb. 26	1859 Apr. 16	1859 May 19

buying land heretofore possessed unto third and fourth generations. vescendants, names long familiar, conveyed holdings that had undergone but slight or gradual change to

Haubold 1847	Hill 1848	1950	1850	Carmer 1850	(pencer
Foulke	Monris	13utkr	Aktyne	13ruen	13urgess
1851	1853	1853	1853	1854	
12rake	Wright	lang	13arry	Morrell	Archer
1855	1857	1858	1858	1859	1859

Railroad CityWorker Gentleman farmer Household Help 1860 Census - /2 of the population of the Town numbers folk declared foreign born. Transition years, yet scattered fragments remain of the outdated past to mingle with the new while

Farmi become Kitates

	. 4		Value		loo
18.50	Age Sox		Keal		4
Census	4: 3. 3	Occupation	Estate	130m	¥.
Mohn Levinis	27 M W	haborer		America	
Mary	23 E W			America	
Mariah	3 & W			America	
then	2 F W			America	
Tohn Meay	19 m W	Laborer		Treland	
Tuomas Clark	27 M W	Laborer		Ireland	
Catherine	19 E W			Treland	
Tames Mecabe	61 M W	farmer s	8 000	Treland	
mary	51 E W			America	
Mary 11.	26 F W			America	
Tames 13.	23 M W			America	
Phobo A.	22 # W			America	
Ruon A.	21 E W			America	
Phebe Donovan	33 & W		1 200	America	
Thomas Ward	33 M 10	Laborer		Ireland	
Moun Buaty	12 M W			Ircland	
Catch Valentine	GI M W	Laborer		America	
martha	57 F W			America	
Edward	20 M W			America	
Henry	17 M W			America	
Sylvanis	8 m w			America	
William Cree	21 M W	Laborer		Treland	
marian	20 F W			America	
Houn M	11 .m w			America	
racob Willita	31 m w	Farmer	2 000	America	
Tames	62 M W			America	
Mary	35 4 W			America	
Ruza	33 F W			America	
Susan	19 F W			America	
michael Sholly	30 M W	Laborer		America	
Marthan Shelden	67 m w			America	
George Willitz	27 m 12	Farmer	6 000	Amorica	
Charlotte	21 F W			America	
Remost Hubold	41 M W	Powder Man		Germany	
Ernest Huabold	18 m w			Germany	
Francisca	13 'E W			Germany	
Huthur	11 m 10			Germany	
Hellona	8 2 W			Garnany	
trnoctona	3 & W			America	
Louise Berke	25 F W	Servant		Germany	
Charlott	18 & W	7-1		Germany	
Margret Wolf	22 E W				
Francis W. Honning		Teacher		Gormany	
Titulian H. Hanning	25 M W	· LUCTICI"		Germany	

Edward Campell	26	m 4	s sheet	300	America	
Kisannah		e n			America	
Rujah C. Wonnerberg		pe 11			America	
cames A. Campell	18	ns so	7 Wheel		Amarica	
ciosse fisher		ps h		10 000	America	
mary 13.	38	e w	,		America	
Thomas Atherton	36	PH 10	Laborer		Treland	
Patc. Bonovan	25	m n	1 Laborer		Treland	
Édwin kudlo		m w	Gentleman		America	
13. Lent	28	m 4	13 lack (mith	500	America	
Rebecca		e n	,		America	
George		M 13			America	
Tamer	20	m w	Butcher		America	
Moses Thomas	53	M 13	Laborer		America	
Hannah		£ 13			America	
Euch		£ 13			America	
Alonzo	12	M 13			America	
Floid		M 13			America	
Rugene		m 13			America	
					, violes acti.	
racob Carcon	42 1	m w	Cabinet	600	America	
Phebe	37				America	
.Toku	17 1	m w			America	
Amelia	12	e w			America	
Anthony	11 /	4 w			America	
wm. T.	4 7	m w			America	
Tokeph .T. Travick	56 1	u w	Farmer	2 000	America	
Charlotte	49 1			70 0 = 0	America	
Elias	26 1				America	
Susan Dika	23 4	- 12			America	
George 13 utcher	14 ,				America	
wm Vestine	43	n w			America	
Lawrence Dobbs	37 H	4 42	Macon	2 900	America	
Cathrine	37 H	ะพ	7.000.000	2 100	America	
Peter	12 1				America	×
Abraham	11 9	4 42			America	×
Gilbert		n w			America	-
Hannah		W			America	×
Rmma	4 6	= w			America	x
Sarah		W			America	~
Jotham G. Tompkins	54 m	n w	Farmer	8 000	America	
Doratha	35 4		720-17623	8 000		
Wm. 12.	23 n		Contractor		America	
13eborah	15 4		Carpenter		America	
Klizabeth 13.	56 4				America	
Amelia					America	
	42 4				America	
tdward	.5 11	1 W			America	
Paniel Valentine	36 n		Farmer	6000	America	
Nebecca	36 4	_			America	
Charles 13.	17 h	1 12			Amarica	
Thomas	7 "	1 10			America	
Mary Charp	11 6				America	
Mary Ann	71 6	W			America	

Toseph Varian	47 M W	Farmer	13 000	America
Tames	35 M W			Amarica
Elizabeth	70 E W			America
Elizabeth	26 F W			America
Tothan	61 M W			America
Mary Kurnes	10 F W	servant		treland
Trace Cromley	21 M W	Laborer		Ireland
				2, 000,000
Josiah Underhill	74 M W	farmer	7 000	America
Susan	67 F W		•	America
Thomas F. Hunt	28 M W	farmer		America
Hannah	26 E W			America
Toshua	2 M W			America
Nieholas	2 M W			America
Edward	15 M W	Laborer		America
Elicha Whaly	21 M W	Laborer		America
				LATRICIT
Wm (. Popham	54 M W	Farmer	13 000	America
Tana	53 F W		14.000	America
Alethaa	23 E W			Amarica
Louise	20 F W			America
Gertrude	19 & W			
Lowis	17 M W	crark		Amarica
13illo Tohnson	35 # 13	Sarvant		America
	19 F W			America
Alita Bran	13 F W	Servant		Ireland
Ann Andersen				America
John Allen	6 M W 45 7 W			America
Sarah Hill	42 F W			America
Margaret		C1 0 4 5		America
Francis Leburnali	36 M W	Clerquman		America
morris Culton	30 M W	Laborer		Ireland
comes moore	33 M W	Laborer		Treland
Tames follon	22 M W	Laborer		Ireland
~ amos Cristin	33 M W	farmer	10 000	Aurosta
Matilda	33 & W	700111001	,0 000	America
marietta	13 € W			America
	II & W			Amarica
Carah	4 F W			America
Ann R				America
George W		t trains		America
michal Coloman	21 M W	Laborer		Treland
an and distribution	66 44 43	Casacutas	4 500	A 2
12 avid Webb	66 M W	Carpentor	4 500	America
Hector	ss & w			America
Ann Rudman	11 F W			America
C W adal-h	76 94 40	Camadiator		Amenia
C. H. Webb	36 M W 32 F W	Carpenter		America
Adaline	10 & W			America
Cornelia				America
George	11 14 13			America
13 avid	4 14 13			America
ξi.	E M W			America
Ecter	1 F W			Amarica
Tames 13rown	30 m w	Carpenter		America
42 - coast maiss	96	£	44	
Roswell mill	35 M W	farmer	4 000	America
many	33 7 W	4 444 4 45		America
Folin Miller	17 M W	Laborer		America

Calab Hyat	61 M W	Farmer	6 000	America	
Sarah	43 F W			Amorica	
žikha	15 m W			America	×
Oliver	13 M W			Amarica	*
Sarah	6 F W			Amarica	
Isaac Burpe	30 m W	Laborer		America	
Tompking Odell	72 ju w	Laborer		America	
Rebecca H. Losy	14 F W			America	
				•	
huke Rily	33 M W	Laborer-		Ireland	
120sannah	33 7 W			Treland	
Tacols Valentine	44 m w	Laborer		America	
Kliza H.	41 ~ W	EDI) DI WI			
Hannah	14 & W			America	4
Matilda	9 F W			America	
, matica.	7 7 4			America	
Charles W. Carman	39 m W	merchant		America	
Mary 1?	30 F W			America	
Charles 1?	12 M W			America	*
Mary H.	7 F W			America	
Wm. 12	26M W			America	
Henry	m w			America	
Biddy Bond	41 £ W	servant		Treland	
Eliza Mc Murray	36 F W	servant		Treland	
Thomas Higgins	30 M W	Gardoner		Treland	
Alonzo Thomas	13 M 13			America	
How inadire	55 m w 65 & w	Gardener		Treland	
intang	65 F W			Treland	
Peter Nicles	37 M 13			America	
« iosephine	34 F 13			America	
Mary H.	13 F 13			America	
				•	
Wm H. Fich	39 M W	Farmer		America	
Catherine	36 F W			America	
George S.	4 M W			America	
William	2 M W			America	
John Sands	26 M 13 57 Z W			America	
Cath	57 F W		5000	America	
13 anodict Carpenter	60 mi	Karracon	11 500	Amari	
1 <sup>2</sup> hebe	59 m w 45 ≈ w	Farmer	11.500	America	
	IT F W			America	
Hester				America	
Charles	14 M W			America	5.
cohnathan	12 M W			America	×
Richard	9 M W			America	2
12 habe frame				America	x
13 enedict	3 M W	· · · · · · · · · · · · · · · · · · ·		America	
Richard	65 M W	farmer		America	
Lucy Allicton	18 7 17	cervant		Treland	
13 amard	24 im W	Laborer		Tretand	
Thomas cornell	70 M W	Laborer	12 000	America	
Mary H.	32 F W			America	
12heise	27 F W			America	
Henry	25 M W	Carpenter		America	
Polsert F.	23 M W	Carpenter		America	
Joseph Jompking	45 M W	Laborer		America	
الم سور بأورا ورالم المراد و		20000		america	

John Anjavine	46 M W	shoe maker	N 000	America
mary	41 F W			America
William	18 M W	Shoe maker Farmer		America
Elijah 13.	20 M W	Farmer		America
Emma	1 F W			America
Mary 13.	IFW			America
thich	66 M W	Shoe Maker		America
Elana	64 F W			America
William ir	11 M W			America
Famor Harfield	51 M W	Farmer	2000	America
				America
Edward fell	35 M W	Laborer		Treland
mary	28 F W			Ireland
Elen	9 F W			Treland
Cathrine	7 & W			Treland
120101	S M W			Ireland
Patrick	3 M W			
	30 M W			Treland
James Brown	23 F W			Ireland
μςΙσι	25 & W			Ireland
Tino Spacor	70 m w	Farming	9 000	America
Sarah	36 F W		,	America
Hannah	34 # W			America
Francis	32 m W			America
Chancy	7 m w			America
Ellen nurphy	28 7 W	Servant		Treland
Floid mornas	11 M 13	100000		America
Bant Rowland	30 ju w	Laborer		Treland
13the 140W Lance	30 10 11	MCD3 01 C4		ZI-COLFFIEL
Richard Valmor	66 M W	Farming	6 000	America
Susan	61 F W			America
Either	33 F W			America
Sarah	28 £ W			America
ciames	22 M W	Laborer		America
Susan	20 & W			America >
Burling	16 M W	Laborer		America
William	31 M W			America
	25 04 43			~
Baniel, Mullin	35 M W 34 F W			Treland
iane	34 1 W			America
Samuel Cornell	68 M W	farmer	5 000	America
Martha	62 F W	And the second second		America
Anthur	21 M W			America
Kliza	26 £ W			America
Hannah	24 F W			America
Rachel	21 # W			America
recense	A1 7- 11			and the second
George Wildey	49 M W	Farmer	6100	America
12habe S.	Z W			America
Samuel 13 rundrige	.30 M W	farmer	5000	America
vannier isrunarique	38 F W	P. Chr. P. LOCA	. 000	
Hester				America
Almira				America
Cucan				America
William				America
Camuel	1 M W			America
William Taimar	12 M W			America

John Casewell	49	M	10	weaver		America	
	41	2	12			America	
Abby		=				America	
wavid H.		M				America	x
Sarah A.		7	13			America	
cionn m.		M		Wheel		Amorica	*
2.00110 1.9.	- ' '	4					
Hannah Morris	56	£	13			America	
		F				America	
mary H							
12 avid Underhill	.52	m	w	Farmer		America	
Sarah W.		F				America	
Hannah	_	*				America	
Martha	23	~	W			America	
pavid 12.	16	M	1.7			America	N
Mary H.	12	*2	42			America	
Rachel		A				America	
George Ceaman		m				America	
kuher Underhill	a	2	w			America	
Ethia magranti	-	-	•			Limerica	-
William Haviland Cornell	73	<b>P1</b>	447	Farmer	12 000	America	
William Cornell		M	44	Farmer	12 000	America	
Wm 7. Cornell	44	M	4.2	A. Che-Ashera		America	
	-	4	4.5			(Blank)	
Elizabeth Roynolds	201	44	4.7			America	
Rdwin Cornell	3	M	4.3			Treland	
Mary Reynolds							
Pat Wigging		m				Treland	
Tames Kimmes	22	in	14			Ireland	
John Riley	RC A	m	4.3	Laborer		Ireland	
24 adapted	71	=	43	y-00/10/		Treland	
Margaret Rojannah		4				Ireland	*
		M				treland	×
ñонн mary	44	2	4.3				135
	7	*	4.7			Treland	2
Elizabeth	-5	*				Ireland	-
A Stationer Confession	71	***	1.3	farmer	7	Amarica	
William Griffin	66	,m	1.7	1.001 1.1000	3 000	America	
Abbejean '	37	M	A-2	farmer		America	
	371	*	4.3	4-Whites		America	
13eborah	21	-	•			america	
Margally & Allian	41	m	4.7			America	
roceph Griffen	H II	2	4.7			America	
Harriet "	11	~	w			America	
catherine Decker			13			America	×
rohn	12	.M	70			BATTOLITECAL	
201100 12011	33	m	14	farmer		America	
Cathrine	30		w	7 007 57007			
Anna		F				America	*
	72	4	4.3			America	-
Lavina		2				America America	
Phebe Tane	82	=			40.400		
Ann 13rown				Laborer	10 000	America	
Charles Baxtry	16	Jan.	W	haborer		America	

Elyah Tompking	57 m w	Farmer	America
Charles	24 M W	Laborer	Germany
waborah Tompking	56 E W		America
£liacO.	19 M W		America
Hannah	17 E W		America
Moale S.	IE M W		America
Rachal	13 F W		America
Hannah	53 F W		America
John Tockman	18 M W	Laborer	America
margret 130bbs	17 £ W	servant	Ireland
Trace Seacor	18 m w	Gentleman	, Omerica
Ann	61 'E W	•	America
Thomas Betcham	60 M W	Farmer 1000	o America
Mary	60 E W		America
w <sup>m</sup> morrell	36 M W		America
Sarah Ann	27 £ W		Amorica
Tames	6 m W		America x
Thomas	7 m w		America
Phebe Cutham	23 E W		America
Marquet Chear	20 £ W	servant	Ireland
michal	23 M W	Laborer	Ireland
Hiram 13 enedict	.53 ph 10	Farmer 300	Aanica
	54 E W	Farmer 300	
~iano	26 F W		America
Ann 12avid	21 14 12	Carpenter	America *
Phebe Jane	18 & W		America *
Charles 7.	16 M W	Laborer	America
Hirami K.	13 M W		America
Elyah Perry	86 M W	Gentleman	America
Robert Purdy	36 m 13	Laborar	America
Lana	3.5 £ 13		America
Sarah M.	5 4 13		America
wm.H.	3 M 13		America
Adaline	3.9 M 13 € 13		America
Lana Griffin	40 £ 13		America
Fames Willitts	46 M W		America
And many and the first	46 M W		America
Sarah	13 & W		America
John	12 pt W		America
Stabins	10 M W		America
hidia	H # W		America
Tuomax Clark	30 M W	Laborer	Ireland
10 cmis	26 M W	Laborer	Treland
Catherine	18 # W	Servant	Ireland
Mritha Palmer	30 M W		America
Ann	29 F W		America

Town meetings 1850 - 1863 Richard Palmer Presiding Inspector of Election Overveer of the Poor Justice of the Peace Roswell Milk Highway - Southern 13 enedict Carpenter Highway . Middle disessor Commissioner Highway Overseer of the Poor Hiram Benedict Highway - Eastern Commissioner Highway Highway - Southern Highway - Middle Justice of the Peace Presiding Accessor Path Master. Middle Impector of Election cames Mc Cabe Highway - Northern William Mornell Town Clerk Justice of the Peace Assessor James Griffen commissioner Highway Highway - Southern

	0 %		ν.		9 8 0	
	5.1	525354	5.6	5,7 5,8 5,4	6.	6,2 6,3
Orin A. Weed Constable & Collector						
Commissioner Highway Highway – Southern Assessor Constable Collector			* *	*   *	*	
Tacob Willets  Inspector of Election  Commissioner Highway	++	1++	+ +	+ + +	1	
Pound Marter			10	1		
Francis Secon						
Supervisor Assessor Inspector of Election		+ 1 1			11	11
Overseer of the Poor					1 1	
Tamer 13. Mc Cabe  Highway - Northern  Accessor	1	111	+ +			
Pound Marter					1	
Proxiding pavid Weed		111				1 *
Aijejjor Richard Carpenter	1					
Superintendent Schook Harvy 13 aker						
Highway - Southern William Cornell		1 1 1	1			
Supervisor William 1? Tonyskins		1				1
Town Clerk Superintendent Schools Path Master-Northern Constable & Collector						

	8.0	8	098	
John Angevine Assessor	515253	54 565	15859 6	62 63
Constable & Collector Tesse Fisher Commissioner Highway		* *		
William 1.Popham Highway - Touthern George Willets	*			
Assessor		*		
Commissioner Highway Assessor Highway Lastern		*   ]		
William Fish Pound Master		* *		
Charles Carpenter  Mighway ~ Middle  Assessor  Inspector of Election			*	
Pound Marter Highway-Lastern		*	*	
Commissioner Highway 12ath Master Southern			*	
Tonathan G. Tompking Inspector of Election Commissioner Highway			+ + + ]	
Caleb 1. Tompkins Constable & Collector John Carpenter		*	*	
Constable Lawrence Dobbs		*		
Vath Master Northern Overseer of the Poor			* * *	1
Pound master Assessor				1

	0 v.	r. r.	0 0 80
	1 511 512 513 514	1 5,6517 518519	6,1 6,2 6,3
Elias G. 10 rake			
Highway - Couthern		1   +	
Pound Master		1 1 1	1
Path master - Southern		1	*
James F. Valmer			
Town Clark		1   1 * *	1 1
Justice of the Peace			1 1 1 1
Path Marter - middle			
Preciding			1 1 1
John C. Griffen			
Path master - Eastern			
William H.Fish			
sustice of the Peace			TIII
presiding Inspector of Election			III
Honry Gandal			
Constable			
David Underhill			
Assessor			+
William H. 13oda			
Constable			4   4
Overseer of the Poor			
Benjamin Archer			
vath master - £astern			1 4 4 1
Pound master			1 * *
Commissioner Highway			
overseer of the Poor			1 1 1 1
Highway-Eastern			1 1 1
Augustus Hilliker			
Path master - Southern			1 1 1 1
Highway- Southern			1111
12ichard Taylor			
120 und Master			
Overseer of the Voor			
Tonathan H. Carpenter			
ĩown Clerk	11111	11111	1 7 7

	8.50		75 75			9
	1 5115	125 3	514 1	5 65	75 85 9	6 6 6 2 6 3
George A. Willets Inspector of election						
Totaph Leviness  Path Master - Northern						
Justice of the Peace						
Inspector of Election						1
1 <sup>n</sup> residing						
Richard H.W.Griffen Constable & Collector						
Peter M. 190bbs	11					
70wn clerk		11				
Howard Mc Grath						
Inspector of Election						1 1 1
sames 10. Mc Grath						
Justice of the Peace			11			

# William Haviland " Stephen 3 Benjamin 2 Richard"

William Maviland Cornell and

Doreas Carpenter

9.12 mo. 1802

Charles 1806 - 1806

Deborah Kenry M. Carpentar

mary closer

Stephen Rachel Tompkins

William Sarah Theall

Elizabeth Theall

William Haviland Cornell 1776 - 1850 10.15 2.25

I give unto my Son William Cornell my family 13ible all the remainder of my books and manuscripts I give to be equally divided among my four children Deborah, Mary, Stephen and William.

Tomy con William Cornell

I give and bequeath all my real and
landed estate of every description

I give to william all my moveable estate of every kind and description

he may sell and dispose
of as much of my ostate as to pay
all my just debts which I order him
to do

Talso order William to pay my daughter Deborah Carpenter wife of Henry m. Carpenter the sum of six hundred dollars

and to mary miller wife of Fracob miller the sum of four hundred dollars

the said legacies to be paid one year after my decease

my son stephen is had all Iexpected to give him."

will 2 -319

Over a quarter contury William Haviland Cornell usually signed William H. Cornell acquired his estate piece.

After the 1799 Deed wherein he is declared of New Rochalle all following Indentures identify him as of scarsdale.

William H. Cornell inherited, bought, sold in Scarsdale, in New Rochelle, Mamaroneck, Harrison and White 12 lains.

Scattered among 22 Grantee listings are Scaredale lands.

William Rogers

10 Cept.

† Others

20 /4 acres

in Mamaroneck

and scarsdale adjoining Meeting House Lot

525 393

Stephen Cornell

21 April

1802

60 aeres

on the South End of Farm

Will C - 157

Stephen Cornell

+ Wife Hannah

1812 \$ 1750 30 acres

by precise measure

525-302

Richard Burling

9 March

1825 10

finer - bobbs

John fisher encumbered with debts executed.

a Weed of Assignment 30 January 1850. Thereby he granted authority to Richard Carpenter of Scarsdale and to Waniel Griffen of Manuaroneck empowering them to sell his land, his since given him by his father in 1817.

141-437

Accordingly on 30 March 1850 the Assignees of John Fisher sold the property at Public Auction. In response to the highest bid \$2552, they gave a Beed of conveyance to John Hart of Greenburgh, Benedict Carpenter of Scardale and James S. Hatfield and Samuel E. Lyon of White Plains.

146 - 5

Therewith, the same day 13 enedict Carpenter and Others ~ Phobe his Wise, John Hart, James Hatfield, Samuel & Lyon and Catherine C. his Wife granted the premises to Lawrence 13 obbs of Greenburgh for \$2 905.

150-468

hawrence Dobbe then owned that part of the funt farm in Greenburgh that became the Morris, then Popham holding. Dobbe bought the same from Francis Losee in 1835. He sold 3 April 1850 to John James Leviness.

As resident Lawrence Bobbs links an historic heritage to scaredate. He is a descendant of Fereniah Bobbs early ferryman who plied a canoe back and forth across the Hudson for the Butch West India Company.

13efore 1626 the Indian name Weck-ques-geek was replaced with Dobbs Ferry.

In keeping with tradition the John Fisher House became the 190bbs House and the hill on which it stands 190bbs Hill.

The Mill machinery was run by steam. Wells were dup to furnish water needed. That mill operated for years by Lawrence Dobbs, then by his son-in-law 10. Lawrence Torrence is but a memory.

ine telltale Wells covered over when abandoned have disappeared - all, save one. Yet down the terrocod slope soft places in the lawn are believed to indicate old Well locations.



The Well once in the yard was enclosed by an addition to the house made by Toseph 12. Tooker.

It measures 20 feet down to the water which is 12 feet deep. A Well wheel lowers and lifts a wooden bucket to draw water used for plants.

The selfsame day that Hairs of Catab Tompkins
Sold the family farm, 1 April 1853, Calab's Grandson bought
a neighboring plot across the road. Lawrence Bobbs and
Wife Catharine G. conveyed the parcel of land off the North end
of their farm - 9 acres 1 road 20 perches for \$ 937.50 to William 1? Tompkins. William Petersen Tompkins

232 - 130



Strawberry Hill the Tompking Dwelling

William P. Tompking

Fionathan G. Fompkins

11 Aug. \$ 750.

1862 483 - 276

Fonathan G. Fompkins

4 Wife Borothy (.

William P. Fompkins

16 Dec. (1000.

1866 614 - 259

1879 February 3 Lawrence Dobbs and Catharine G. Dobbs signed over the property to their daughter Sarah E. Dobbs for 51 000. The bounds update

"Beginning at the North Westerly corner of the premises hereby intended to be conveyed at the Junction of the old White Plains and New York Post Road with land formerly owned by William Tompkins running thance Southerly along said Road until it comes to land of Mary fisher thence Easterly then Northerly than Easterly along said many fishers land until it comes to a corner in the fence thence foutherly along mary Fishers land and land of Harvey Dixon until it comes to land of George 13 ungess thence Easterly along the said Burgess land until it comes to land of Lewis G. Morris thence Northerly along land of said Morris and lands of Green Wright and Benedict Carpenter until it comes to the land formerly owned by the said William Tompkins thence Westerly by said Tompkins land to the place of beginning. Containing about forty three Acres of land be the same more or less recerving and excepting the highway lately laid out through said premises - --

959-371

Eventually (arah E. Dobbs (old off land 3.5 acres on November 20, 1890 for is 5000 were conveyed to George D. Clift of New York.

1219 - 173

Then as larah £. Torrence, formerly larah £. Dobbs, the sold the house with 10 acres of land to Toseph 13. Tooker on 25 September 1919. The consideration quoted, \$ 100.

On 23 march 1920 Sarah E. Torrence granted an additional one acre to Tokeph 12. Tooker for \$4000.

The Well House
16 Tompkins Road
stands secluded
in midst
of woodland setting
between
Old and New Post Roads





The large 13ann
built around 1890 recalls
the Gay Nineties
when Carriage travel was popular.



Upstairs - original 1750 door

Old timbers in the cellar date solid construction to 1750. Beams on which bark remains are side by side earefully fashioned logs.

Unusually wide floor boards laid over the large beams date 1790.

# tish Estate

îna farm for comany years property of Monathan Griffen after his demise courted oblivion.

while in the brief ownership of George Washington Tompking the estate was divided and sold, then complete ownership restored under 13etts. Horton, but the divide pattern set repeated anew.

mid 19 Century the key parcel became the property of Catharine 13. Fish \_ Catharine 13 edlow 13 eekman Fish, Widow of Abraham Koteltas Fish. For & 6.500 Elizabeth Osbrey on 1 April 1850 conveyed the historic house with 91 acres 1/4 acre 32 rods and 21/2 acres 28 rods.

During the next (core years members of the fish family gathered together segments of the other divided part.

Tames 12, me cabe devises under the last will and testament of thebe Donovan sold 22 acres 1 rood 22 perches lying along the East side of the highway to Catharine U. Fish. On 31 October 1860 Catherine Henrietta Sutton Fish, wife of William H. Fish son of C.13. F., was granted the plot for \$2,200. 447. 32

The same plot which Abraham 13 rower and his Wife Tane in 1842 conveyed to thebe Donovan for \$1,000. 1200. 348

Abraham 13 rower took title 25 April 1837 paying \$1399.21

for the parcel set off by Richard Carpenter and 13 enedict Carpenter and his wife thebe from the 44 acre tract purchased 2 march 1834 from 13 etts Horton.

William H. Fish added three separate, remaining pieces.

1 Feb. from Parius C. Valentine and Wise Ellen

1868 a small parcel \$ 150. 659-191

17 Sept. from Caleb Valentine

1868 134 acros 688-202

5 Oct. from Nancy E. Palmer

1869 230 acros \$564. 729-15

Catharine 13. Fish signed her Will 26 January 1870. Therein with the Third Clause

"I give device and bequeath to my Executors hereinafter named my farm situate in the town of scarsdale Westchester County and all the buildings and improvements thereon together with all the furniture, farming utensity implements of husbandry, horses, Cattle, live stock and other personal property in the buildings and upon and appertaining to the said farm at the time of my decease.

To have, hold and possess the said farm property and effects hereby devised to my said Executors and the survivor of them, upon trust nevertheless and to and for the uses and purposes that is to say to demise, lease and rent the said farm and premises for such term or term of years as they may deem best and to collect, recover and receive the rents, issues, income and profits thereof and apply the same from time to time as received to the use of my son William Henry Fish and Catharine Henrietta Fish his wife during their joint lives, and upon the death of either, to apply the same to the use of the survivor during his or her life,

and upon the death of the survivor, i give device and bequeath the aforesaid farm and all the personal property and effects above mentioned which may remain with such as may have been substituted therefor and the natural increase of the said live stock, to the children of my said son william Henry by his marriage with the said Catharine Henrietta to be divided equally between them share and share alike.

the survivor of them if they or he shall think best, --to suffer and permit my said son William Henry Fish
and Catharine Henrietta his Wife and the survivor of them
to occupy and possess and enjoy the same or any part
thereof with the buildings, survivor and property..."
Will 98.408

Fohn Bonnett Fir. died Intertate, died 14 May 1850.

21 May 1850 Claricca Bonnett widow and Mary Augusta Fohnson wife of Fohn D. Fohnson petitioned the Court

"as his only heir and next of kin "
to establish their right to his Estate.

The farm, Parcel No. 13, was conveyed to Harvey 13 aker late of the Town of New 12 ochelle. The heirs and administrator gave three separate 12 eeds.

Mary A. Tolmson special Guardian Lowis C. Platt 25 Nov. 102 acros 2 roods 1850 16 rods 160-107 Clarissa 13 ennett of New Rochelle 18 Feb. 102 acres 1851 \$1890.62 2 roods 16 rods 161 - 20 John 19. Johnson of New Rochalle 102 acres 18 Ccb. 1851 2 roods 16 rock 161 - 23

Inventory submitted by John 12. Johnson, administrator, of goods and chattels of John 13 onnett deceased as appraised by 12 etc. 13 ates of Eastchester and Caleb Hyatt of Scarsdale is a remnant of the past recalling Scarsdale under the plow in the mid 18 hundreds.

sample	e of the	original Inventory	
1 peace of weat Do	9	39 Fowls	1917
1 Mow of hay Do	8	O four and frigs	
a Cows	84	11.	
1 Ox cant		1 1 1 1 1	5
	15.	2 Guns	12
1 Flow	3	19 Chares	7/12
1 lot of manure	15		1 50
The Leve	20	1 lot of crockery wa	m 3
4 dans of take	50	30 yards of Carpet	7 50
	0	3 Tables	-
	8		1. 50
1 Single Spring way	agone 25	1 Clock	1.8.1
	- 5 cts -		-s etc-
4 Cows the half value	3250	1 hot of old iron	50
1 sow and pige vo vo	1.1	2 Ox yoakes	1 50
3½ cords of wood po po	7	1 tot of boards and plank	3
i peace of wry bo	10	1 work 13 ench	2
s peace of weat to	9	Grub hoe and 13eatle	2
1 Mow of hay 109	8	1 Lot of Spoak Stuff	3
3 Cows	6450	1 Weal 13orrow	4
1 Ox cart	15	l let 120ble Harnes	5
1 Plow	3	1 Doble waggone	30
1 lot of manure	15	. Goes	2 50
+ Horse	20	I hore rake	4
+ 12are-of-Oxert-	50	1 lot of window (hutters	2
2 Waggins	8	5 turkeys	250
1 Single Spring Waggone	2.5	39 Fowk	9 75
1 Corn Sheller	3	o -sou and pige	
1 lot of old Casks	1 50	2 fixing note	.5
1 Sled	4	2 Guns	1 2
19 Cider Casks	16.50	19 Chares	712
3 Ox Chains	3	pare of Stillyards	1.50
3 crowbary	2	1 sot of crockery ware	3
2 plows	50	30 yards of carpet	7.50
2 Saws	2	3 Tables	1 50
1 Lot of sither and cradles	4	1 Clock	8
1 chest of Carpenter took	.5		

For the first time since Parcel No. 13 was sold to John Barker in 1774 the plot is divided.

Harvey 13 aker

and Wife Clarissa M.

William S. Ackerman

241Dec.

1859 \$ 834 5.56 acres 500.447

Harvey Baker

and wife clarics a.m.

David Woods

6 Nov.

1863 \$ 20 000

113 acres

2 roods

7 perches excepting

5 56 acres

513 . 239

David Woods

Harvey voris

7 10ec.

113 acres

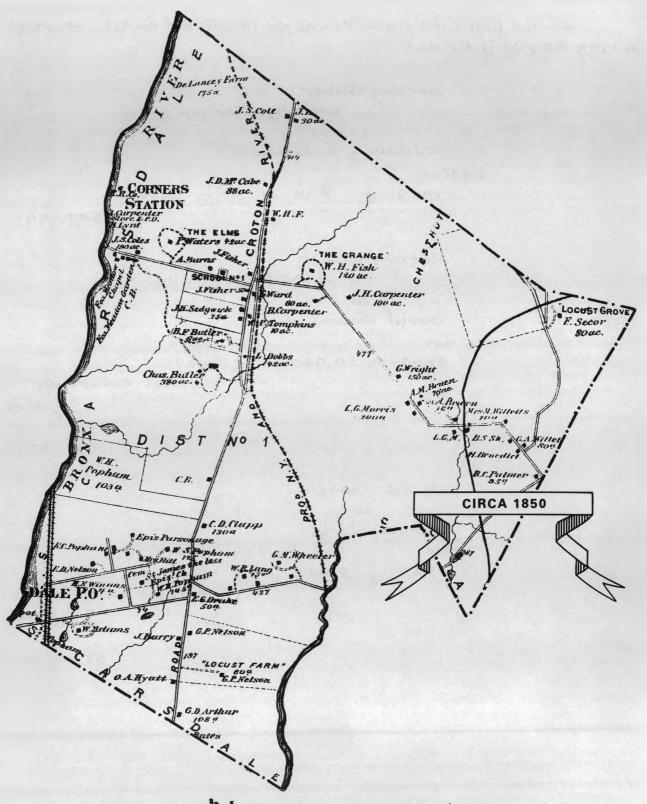
1863 \$ 8 000

2 roods

7 perches excepting

5.56 acres

571 - 61



, Map of Scarsdale

Assessment Roll

Con Course	01.6	can	talo se	51				
for Town					1 ~	1		
A		acres	, aan	Percon	d Total			tax
Angevine, John		7.	1880		1 880	7	09	
13 enedict, Hiram		65	2600		2 600	5	66	
13 aker, Harvey		118	6781		6 781	14	76	
13rown, Auna		126	8820	1400	10 220	22	26	
13 axter, James				2920	2 920	6	35	
13urpo, Isaac								50
Benedict, David M.								50
13 rundage, Samuel		90	3 1.50		3 150	6	88	50
Carpenter, Richard								
& 13 enodict		160	11400	4479	15 879	34	56	
Carpenter, Richard				4440	4 940	10	7.5	
Cornell, Arthur								50
Carpenter, Richard				3000	3 000	6	97	
carponter, 13 enedic				200	200	0	44	
Carpenter, 13 enedic				3060	3 060	0	66	
Carmer, Charles W.		.5	4000		4 000	8	70	
carpenter, loceph	NR	.5	300		300	0	65	
Carmer, Charles		Lot	1.500		1 500	3	26	
Cornell, Samuel		111	5550		5 550	12	08	
Cornell, Thomas I.		183	10065		10 06.5	21	90	
cornell, William H.		158	11060		11 060	24	97	
cornell, William				2000	2000	4	35	
Carron, Jacob		.3	300		300	0	6.5	
campbell, Edward			375		375	0	82	50
Campbell, John								50
Campbell, John		10	3.50		350	0	76	
Cromwell, Robert								50
Cornell, Henry								50
cree, William								50
Bonovan, Phelse		22	110	6500	7 270	1.5	83	
100bbs, Lawrence		63	2.520		2 520	.5	48	
13e Lancy, Martha	NR	92	2760		2 760	6	06	

failer, Edward G.						
	NR 220	4400		4 400	958	
Farrington, Frank 1?						
fisher, hesse	67	4020				
fisher, siesse	.54	2160		6 180	13 45	
Flammer, John A.	60	3300	258	3 558	774	
fisher, Sarah 13.	12	360		360	0 78	
Fish, Catherine	94	6580	571	7 151	15 56	
Griffen, James Fish, William H.	125	7500		7 500	16 32	50
Palmer, Richard	.35	1400		1 400	3 05	
Palmer, Nathan						50
Palmer, Richard	60	2100		2 100	4 57	
Popham, William S.	123	6765		6 765	14 72	100
Popham, William H.	162	8910		8 910	19.39	50
Purdy, John	NR 4	120		120	0 26	
Purdy, Caleb	NR 11	440		440	0 96	
Secon, Ann			2000	2 000	4 35	
secor, Isaac			6500	6500	14 15	
lecor, Francis	125	6250	1 326	7 586	16 51	
Griffen, Toseph					2.00	
and John	67	2680		2 680	5 83	
Griffen, John						50
Harlem R.R. Compa	190 HOUS	12000		12 000	26 11	
Hyatt, Caleb	60	3000	2828	5 828	1268	
Haubold, £.F.	86	19 000		10 000	2176	
Hunter, Thomas			530	530	1 15	50
Hatfield, Tames	9.5	5 225		5 225	11 37	
Kotchum, Inomas	119	8330		8 330	1813	
Ludlow, Edmund			1000	1 000	218	
Mc Cabe, Tames	88	5720	3698	9 418	20 50	
Lawrence, Jiames	22	170		770	1 68	

morrell, John							
kit. of	125	6875		6	875	14 96	
Farrix, Famer	68	4760			760	10 36	
morrell, William	45				600	1 31	
me Cabe, ñames 13.					344		50
Spencer, marks	167	10 020		10	020	21 81	
Tompking, Elijah	171	11 970		11	970	26 05	
Tompkins, Elijah							50
Tompking, Hannah			1 000		000	2 18	
Tompking, Rachel			1 000		000	2 18	
Tompking, Jonathan q.	144	7000		7	000	15 23	
Tompking, William	Lot	150			150	3.3	50
Travis, Topeph I.	71	3 905		.3	90.5	850	
underhill, David	96	4800		4	800	10 45	
underhill, Toshua	127	6985		6	985	15 20	
Underhill, Effama			1000	1	000	218	
Valentine, Edward							
Valentine, Caleb	4	200			200	44	
Ward, Margaret H.	64	3 840	1 230	5	070	1103	
weed, David	55	2 750		2	750	598	
Willette, Tacob	69	4 485		4	485	976	50
Willetts, George	80	5 200		5	200	11.32	
Willis, Tames	84	5785		5	785	12.59	
wildey, George	4.5	3600	728		328	9 42	
Willett, Mary	250		# 12 F		000	2 18	
Willett, Lliza					000	2 18	
Willott, Susan					000	2 18	

The story of the marriage of two cousing as recounted by Elizabeth Cushman for "The Scaredale Inquirer" recreates the first wedding

"It was on a May morning in 1851 that wedding music was heard in the church of st. Tiames the Less as the first bride walked to the altar. The hour had been set for the very beginning of the day, for Alethea Popham was too shy for a large reception and wished the quiet ceremony to be attended only by a few of her relatives given to early rising.
The sun was not far above the horizon when Alethea Popham became Alethea 13 leeker, wife of Leonard Augustus 13 leeker, vestryman and treasurer of the church that had been consecrated the month before."

#### Year, later

"On one of their trips to scarsdale they brought three little granddaughters with them to see the old houses and fields where they had spent their youth. Grandfather took the children walking and led them down the lane to the iron bridge where the fields now filled with houses spread out on either side.

He stood silently so long in a certain spot that the children questioned him and it was then that he told them that in the lane he had first asked young Alethea Popham to become his wife. He had brought them to see the very spot where his happiness began."

"Many of her relatives remember a sweat old lady who returned to visit Scarsdale."

The Scarsdale Inquirer July 22, 1929

Augustus Bleecker

Aug. 4 March

1818 1904

Alothea Hill Pophant

22 Feb. 1 Jian.

1824 1919

Married 27 May 1851

Sherbrooke Popham 13 weeker	m. Tmily Rollinson Okson	19 Jan.
23 Feb. 30 May	•	1882
1852 1919		
Pierre Macdonald 13 leecker	m. Abigail Armstrong Leas	12 Sept.
12 March 1854		1881
1854		
Alethoa 13loocker		
11 days 22 Feb.		
11 days 22 Feb. *		
Charles Popham Bleecker	m. Lucy Jane Lees	2 Jan.
30 March		1884
30 March 1856		
morris Popham Bleecker		
Morris Popham Bleecker 145.5mo. 16 May * 1859		
1859		
Lowis 13 ayard 13 leecker		
10 mo. 12 Tuly		
1861		
Leonard Augustus Bleecker	m. Florence Eleanor Deacon	13 Tan.
27 Fian. 2 March 1863 1950		1890
1863 1950		

<sup>\*</sup> burial dates - st. Tames the Less

### For a Thousand Years to Come



St. Tames the Less glorifies stones from the very land on which it stands.

The house of worship began as a dream come true.

A drawing of the first Church made by William Bailey Lang captures an ethereal charm.

(et on a knott above fields and meadows on land secured for a thousand years, paths and roads lead to its doors.

The first Church built in Scarsdale climaxed a hundred fifty years of Church history. Under the Act of 1693 Scarsdale was included in 18ye 12arish. Thus in Colonial years intermittent entries only in Church reports mention Scarsdale served by an itinerant clergyman.

(inqularly appropriate that the Deed given 29.7 une 1851 be for consecrated ground. That day William H. Popham leased to the Rectors, Church Wardens and Vestrymen of the Church of St. Tames the Less

"ALL that certain lot, piece or parcel of land

on which the church edifice of St. Fames the Loss is now erected commencing at a bound mark on the south fence of the Old scarsdale farm road, being the north easterly corner of a lot of land designated for a Cemetery and marked A on the annexed diagram running thence south fifteen degrees west six chains ten links along a line of pegs and east of the Church odifice as shown by a dotted line in diagram to a bound mark in the opposite fence at 13 thence along the south sence north seventy five degrees thirty minutes west five chains and sixty links to a point in diagram marked C thence north seventeen degrees thirty minutes oast six chains and eighty links fifty links east of and parallel to the western sence of said lot (as shown by a dotted line) to a point marked 10 on diagram thence south sixty seven degrees forty five minutes east jour chains and ninety two links along the south fence

the lot is bounded on all sides by lands of the said William H. 170 phann, and contains three acres one rood and twenty six perches as designated on a diagram hereto annexed surveyed by 12. Kenwood October 18.51

of the old scardale road aforecaid to the place

of commencement at A

and described premises with the appurtenances unto the said parties of the second part and their successors in office from the day of the date hereof, for and during the full end and term of one thousand years next ensuing and fully to be completed and ended

yielding and paying therefor unto the said party of the first part and his heirs, yearly and every year during the said term hereby granted the yearly rent or sum of ONE SILVER 121ME lawful money of the united States of America on the festival of St. 12hilip and St. James in each and every year.

provided Always Nevertheless that if the rent above reserved shall not be demanded by or paid to the said party of the first part or his heirs, on or before the feast of st. Andrew in every year after the same shall have become due that then the said parties of the second part shall forever thereafter be discharged from the payment of the same."

180 - 400

covenants to quarantee and maintain the validity of the lease require that service celebrated must be in accordance with the mode of worship of the Protestant Episcopal Church as the form is prescribed in the 1300k of Common Prayer or allowed by the canons of the Church;

and further that the parties of the second part will not let, underlet, assign, sell or convey the whole or any part of the premises.

The Lease given in the presence of Wm. 4.13ell is signed

wm. H. 1°opham

134 order of the Corporation of the
Church of (t. Tames the Lass, Scarsdale
Wm. H. Olssen, 12ector
Aug. 13leecker, Clerk

Acknowledged and Certified 21 February 1852

in the city of New York

Recorded

3 March 18.52

in White Plains

In 1882 on Palm Sunday, April 2, the first Church was almost completely destroyed by fire.

Only the west wall remained standing.

Amid the ruins were the window dressings fashioned of white marble from the ruckahoe quarry.




The Church was rebuilt.



Church Wardens
Oliver A. Hyatt
and
Alexander 13axter Crane

The old part of the Church became the nave when the crossing, transepts and chancel were added in 1925.



The Church of Saint Iames the Less Scarsdale, New York

A stroll among granite markers
set in the churchyard year after year
ends with somber reflection
coupled with gratitude.
Epitaphs remind of gifts
that transcend chisoled dates—
gifts of yesteryears that touch
Scarsdale.



st. Tames the Loss consecrated by the 12t. Rev. 13ishop William Heathcote De Lancey



Rev. William W. Oksen



The Rt. 12ev. Bishop De Lancey

1849

Parish organized, incorporated by the name and style 3 Sept. "of the Roctor, Churchwardens and Vestrymen of the Church of St. Frames the Less in the township of scarsdale "

> The furt Churchwardens William S. Popham

Mark Spencer

Charles W. Carmer William H. Popham Francis Mc Farlan Tioshua Underhill

The first Vestrymen Edmund Ludlow Samuel E. Lyon Augustus Bleecker Orrin Weed

1850

The first Rector

- Rev. James F. Le Baron 31 Jan.
- Cornerstone laid 29 June by the 12t. 12ev. W. 12. Whittingham, 13. 13.
  - 1851 Rev. William W. Olssen called April
- Church consecrated 28 June by the 18t. 18ev. 13ishop 12e Lancey assisted by the Rt. Rev. Bishop whittingham of maryland
- William H. Popham gave a thousand year Lease 29 June of the land
  - 1851-Churchwardens 1853 William S. Popham Charles W. Carmer
  - 1853 Rev. William W. Olgen formally installed as 12 cctor

, d	le lo	ng last flourished the early beginnings of	th	e Church			
for Sears	dal	e, The heritage					
16	93	ng last flourished the early beginnings of e. The heritage Scaredale in Rye Parish					
17		Scarsdale Quota	x	1.11.5			
17	12	Scardale Population		12			
17:	2 4	Rev. Robert Jenny "Tofficiate eight times per annun					
		at mamaroneck, for that place					
		and (cardale and fox , meadow)	77				
177	27	Scaredale Parochial Tax					
		Scaredale Parochial Tax revied on 30 persons	æ	5.3.			
174	+ 0	Scaredale Population		255			
171	+ 4	Mr. Wetmore					
		"I have a considerable congregation at the White Plains and Scarsdale,					
		about seven miles west of the parish church,					
		which take attend once in two mo					
176	3	Scarsdale Rector's Tax					
		and contribution to the poor	x	25.4.6			

Reverse ridden years that he the Popham Family are redeemed by Popham - Hill solidarity.

Mrg C - 23

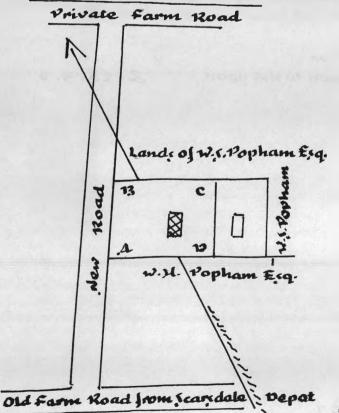
For three years title to the Homestead was held by Sarah S. Hill and Margaret G. Hill.

On 6 June 1851 William S. Popham bought back the farm which he and his Wife Jane signed over on 3 March 1848 for a consideration of \$ 2 000.

125 - 205

The same year his name is re-entered in the listings of New-York wirectory: waggett 1851/52
Popham, William S. coal. 13roadway c. fourth h. Scarsdale

It was during the Winter of 1852 according to tradition that "The Cottage" was built for the Hill sisters and occupied in April of that year.



Nextled in the Apple Orchard of the Popham Extate the little house of unusual charm with batten siding and windows set with diamond shape panes was regarded as a Summer home.

On the first of January 1854 William S. Popham and Wife Jane conveyed one acre of ground on which the house stood to Margaret G. Hill and Sarah S. Hill for \$200.

A Map Vol. 81 p. 45 is part of the 12eed.

320. 91

After the death of Sarah S. Hill, 21 February 1864, new 12 each were executed resting complete title in that acre of ground in Margaret G. Hill.

The signatures of the Grantors on that 2 December 1864 Endenture given by William S. Popham and Others present an updated Popham ... Hill Family Record.

Save Ponkow	Seansdalo	2 24444	10.65
Tana Popham	scarsdale	2 January	1865
M.M. Carmer	(caridale	2 January	1865
Gertrude M. Campbell	Scarsdale	2 Tanuary	1865
Mary H. Carmer	Scarzdale	2 January	1865
12.C. Popham	New Terrey	2 January	1865
Lowis C. Popham	(caredale	2 January	1865
Laura S. 1 <sup>9</sup> latt	(caredale	2 Tanuary	1865
Kate T. Popham	New rerycy	2 January	1865
Tanie C. Popham	Now York	2 January	1865
Alothoa 13. Merry	scarsdale	2 Fanuary	1865
mary C. Hill	Scarsdala	2 Tanuary	1865
Alethea C. Hill	Philadelphia	2 January	1865
12 obort (. Hill	New York	2 January	18 65
Charles 12. Carmer	New York	2 Fanuary	1865
Wm. S. Hill	Scarsdate	2 Fanuary	1865
Anne a. Popham	scarschale	2 Tanuary	1865
William Hill	Philadelphia	2 January	1865
Harriet M. Hill	Philadelphia	2 January	18 65
Alethea H. 13 leecker	New Jiercey	2 Tanuary	1865
Jacob C. Hill	Philadelphia	22 October	1873
Amanda M. Hill	Philadelphia	22 October	18 73
Charles M. Hill	Pottsville	20 April	1865
maria C1. Hill	Pottsville	20 April	1865
	*		

986.159

A september 1869 William H. 1'opham and his Wife sarah 1'opham for One wollar signed away "All the right title and interest ... in and to all the real estate whereof sarah s. Hill deceased clied seized".

986.164

130th 120eds were recorded 16 October 1880.

The Will which margaret G. Hill signed 24 August 1865 declares

"I give device and bequeath unto my well boloved God Child Mary Hill Carmer wife of Charles K. Floming all the Estate that I now own (both Real and personal) and of which I may die soized and possessed.

Should the said many die without leaving child or children i give devise and bequeath the same to her brother Charles 12. Carmer my well beloved nephew and dear sisters God-son."

Will 94 324

Lewis C. Popham and Charles 12. Carmer are the nominated constituted and appointed Executors.

margaret Getfield Hill born 23 Tuly 1802 died 31 July 1881. On depositions by Robert C. Popham of Fishkill 5 April 1882 and Robert S. Hill of Scarsdale 19 May 1882 witnesses to the signing the Will was admitted to probate, recorded 19 May 1882.

The Fleming family came to Scarsdale from New Tersey in 1867 accepting the invitation to live at "The Cottage" with Margaret G. Hill.

Four of the five Fleming Children were born in the house.

Charles Carmer Fleming

8 Mar. 1866

11 Jian. 1908

Eliza Arkinson Freming 24 feb. 1868 12 Aug. 1942

Grace Seton Fleming
6 Jan. 1872 4 Nov. 1951

Mary Montgomery Fleming
22 Sept. 1875 25 Oct. 1952
Married William W. Orr

Walter Storer Eleming
27 April 1881 6 April 1955

A treasured possession recalls that Anna McNeill Whistlar stayed at "The Cottage" for several years after sarah's death.

The heir loom is a small framed photograph of "An Arrangement in Gray and 13lack, No. 1" popularly known as "Whistler's Mother".

The photograph of the painting, one of three cent to friends, has Whistler's butterfly signature in the corner.

Among letters "tied in blue" is one that portrays Tames make the Whistler. Writing to Margaret G. Hill 3 November 1871 Mrs. Whistler tells her friend intimate details that relate to the painting.

One evening after preparing a large canvax whistler said, "mother, I want you to stand for me.

It is what I have long intended and desire to do, to take your portrait.

I stood bravely two or three days whonever he was in the mood for studying me, but realizing it to be too great an effort. So my dear, patient artist \_\_\_ concluded to paint me sitting perfectly at my ease.

At one or two difficult points I heard
--- 'No, I can't get it right, it is impossible
to do it as it ought to be done, perfectly.'

I silently lifted my heart, that it might be as the net cast down in the lake at the hord's will, as I observed him trying again, and oh, my grateful rejoicing in spirit as suddenly my dear son would exclaim, 'Oh mother, it is mastered, it is beautiful 'and he would kiss me for it.

Disappointments are often the Lord's means of blessing. If the youthful Maggie had not failed Temie as a model --- he would have had notime for my portrait."



The first-Hundred-Years of "The Cottage" as recalled by Walter Storer Flaming highlights the history recorded for Mr and Mrs. Harvey 12. Carter who bought the Hill-Frening property in 1952.

"The original house consisted down stairs of only two front rooms. The kitchen was in the cellar. The brick foundation for the kitchen stove is still there.

The upstairs was about the same as it is now. There were no bay windows except the small one in the east room upstairs.

The upstairs east room was used by Aunt margaret as her bedroom always. Long after her death we still called it Aunt Margaret's room.
The south dormer in that room was added by Aunt margaret in order to catch the breeze from the south which made the room exceedingly pleasant in summer.

-- the two north rooms were added --- in Aunt margaret's life time.

the also added the two down stairs bay windows. The one in the west room was added first and the large bay window in the east room was added, I think, by mrs. Whistler. A least it was built during the period she resided there with Aunt margaret.



"The Cottage" showing
13 ay Window in East 1200m
and Aunt Margaret's 1200m

If you will examine both of these windows closely you will notice that the diamond panes in the two middle windows in each case do not match the diamond panes of the original house \_\_\_

the diamonds are square in shape, while in all the other windows of the house the diamonds are elongated. 13ut they are not all of exactly the same shape, as it was hard work.

The death of Aunt Sarah left Aunt Margaret entirely alone. So she wrote jury. Whistler --- inviting her to come live with her.

mrk. Whistler gladly accepted --- lived at "The Cottage" for about three years 1864 - 1867.

Once more left entirely alone --- the wrote my mother and asked her to come live with her.

After my parents came --- my father added the long wing or extension justing out towards the north.

Half way down the passage way on the right was the new servants bedroom.

The new kitchen was a spacious room, with a sink and large coal stove. It was sunny and airy, with windows facing both east and west.

13eyond --- was the laundry --- Large round tubs were used, in the shape of a half barrel

A hand pump drew water from a --- cistern on the west side of the house. With --- the longestension the house now had a large watershed, which provided an abundant supply of water for washing and cooking.

A well, 60 feet deep, on the west side of the new kitchen --- yielded --- most delicious drinking water, colder than ice water.

my father and mother's golden wedding anniversary fell on Easter Day 1915 --- a large reception was held on Easter Monday April 5th --- all the four down stairs rooms were thrown wide open.
There was a very large attendance."



"The Cottage"
at 36 Church Lane
begins its second hundred years.

Dog Tax

A Resolution from the Minutes of the Town Meeting of 7 April 1835 marks the entry of Dogs in Scarsdale history. "Resolved that the Tax on dogs as Enacted by the Legislature of this State, be assessed and collected in this Town the ensuing year, and paid over as the law directs."

ist of the Sumber of Dogs in The Town of skarsdale made this Twenty Eighth Day of July one Thousand Eight Houndred and fifty one By the offsosors of said Jax Jown. Baker Harvey \$1.50 Benedict Heiram Baxter James . . 50 Brundage Samuel .. 50 Carmer Charles W. .. 50 Cornell William H .. 50 Dobs Lawrence .. 50 Fish Catherine B. .. 50 Flammer John A .. 51 Farington John .. 50 Hyatt-Caleb .. 50 Hawbott & F. .. 50 Parvis Lames 20 .. 50 Hetchum Thomas .. 50 Loudlow Edmond .. 50 Johnam William & 1.50 3 Tophum William Ho 0.50 Salmer Richard .. 50 Furdy Robert .. 50 Al Cabe James 2 1.00 Tompkins Jonathan & Underhill Joshua .. 50 Underhill David .. 50 Valentine balel " 50 Weed David .. 50 Willets George ,,50 Willis James Griffen John

587

.. 50

# Stone on Stone



The Olssen - 13 ennett House

In the words of Mrs. Harold H. 13 ennett the old house at 10 Elimborf 13 rive "Sparkles with diamonds" when sunlight falls on its building stones. Its date stone set high in the gable of the back wall is cut 1854.

Old? Old - until the startling reminder by Mrs. 13 that tree men believe the 13 lack Oak in the front yard to be the oldest in Westchester.

The house was built by Edward T. Olssen, brother of the second minister of the Church of st. James the Less. It stands on a parcel of ground conveyed to him 16 September 1851 for \$ 800, the Deed signed Wm. H. Popham and S. H. Popham. The Instrument reserved to William H. Popham, his hairs and assigns the right of way along the New Road thrown open to Public use and also "the right of first refusal" to purchase should Olssen wish to sell.

183- 379

183-382

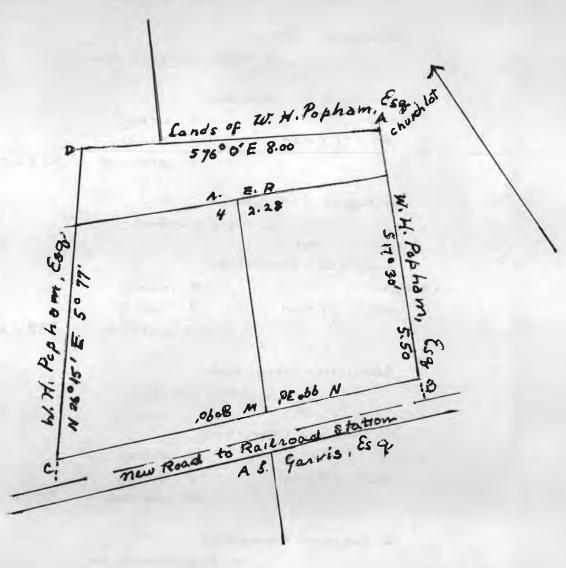
w. H. Popham

to

Edward J. Olssen

16 Sept.

1851



```
William H. Popham
               + wife larah H.
   Edward ... Oksen
16 Sept.
                    4 acres
    1851 ( 800
                    2 roods
                    28 perches 183 - 379
   Edward ... Olicen
              + wife Abiqail Ann
   William H. Popham
.s feb.
                    4 acres
                    2 roods
   1857 57 000
                    28 perches 352.110
   William H. Popham
              + Wife sarah H.
   Augustus Bleecker
                  4 acres
12 feb.
   1857 57000
                    2 roods
                    28 perches 352-116
   Augustus Bleecker
             + wise Alethea
   A. Shepard Campbell
   1857 7000
                    4 acres
 1 Oct.
                  2 roods
                    28 perches 371 - 88
   A. Thepard Campbell
               + Wife Gertrude, M.
   Alethea H. 13 Leecker
                Wife of Leonard Bleecker
12 Oct.
                     4 acres
   1857 One vollar 2 roods
                    28 perches 374. 230
```

```
Augustus Bleecker
               + Wife Alethea
    Allen S. Campbell
                       4 acres
10 wee.
    1858 57 000
                       2 roods
                      28 perches
                                     398 - 276
    Allen S. Campbell
               + Wife Gertrude.M.
    many 10. Netcon
                     4 acres
16 Fran.
    1864 4 200
                       2 roods
                      28 perches 516 - 349
    Mary 10. Nelson
               Executor of
               George 1? Nekon
    Mary W. Winank
                      4 acres
 1 Dec.
    1870 418000
                      2 roods
                      28 perches
                                    758 - 284
    Mary U. Winans
               + Muchand Horatio N.
    wavid G. Caywood
                      4 acres
26 Ecb.
    1878 (20 000
                       2 roods
                      28 perches 948-245
   Edgar Logan, Tr., Referee jor
               David G. Caywood
                Ellen M. Caywood
           10
   James E. Miller
26 Jan.
                      4 acres
    1880 6 350
                      2 roods
                      28 perches
                                  975 - 277
              591
```

```
James E. Miller
           4 Wife Many A.
   Francis C. Willet
11 Keb.
                      4 acres
    1882 18 000
                      2 roods
                     28 perchec
                                   1006 - 345
   Francis C. Willet
    Louise £. 13 ates
                      4 acres
5 Time
    1883 One Dollar
                     2 roods
                     28 perches 1027. 419
    Louise E. 13 ates
   Henry G. Autonrieth
                     4 acres
28 June
    1893 One Dollar
                     2 roods
                     28 perches
                                  1320 . 58
   Henry G. Autenrioth
            + Wije Anna
   William J. Roed
                    NW Autenrieth Road
16 Feb.
    1910 $ 100
                      £ Church Lanc
                      s Road from
                         Scaredale Station to
                         New York Post Hoad
                                   1902. 296
    William J. Reed
               + wife marion.A.
    Lester G. 13ruggemann
2 Nan.
    1913 $ 100 .885 acres
                                   2009 - 342
```

Letter G. Bruggemann + wife suzanna Henry F. Patterson 12 July 1920 : 100 .885 acres 2264- 90 Hanry F. Vatterson 4 Wife Linda G. Grosvenor farwell 25 April 1923 ( 10 .885 acres 2428. 97 Grosvenor Farwell + Wife Maud C. Susan Farwell 13 ennett 11 Nov. 1925 ( 1 .885 acres 1670-439 Suxan Farwell 13ennett Verey L. Smith 1 June 10 000 (q. ft.

1967 6 10 3 parcels 15 000 cq. ft. 11 000 sq.ft. 6709- 284

Percy L. Smith Opil L. Smith 1967 3



The stone walk of the house are eighteen inches thick.
The overall measure of the finished walk istwenty-four inches.
Inside, wooden shutters fold back against window, jambs of the deep set windows.

From the hall ceiling within reach from the top stair hand a fireman's hat and two leather buckets with insignia as decorative as its words are historic.

of the oldest fire fighting society in America organized march 6, 1789 in Portanouth, New Hampshire. The Society, still in existence, holds dinners twice a year.

134 regulation in each bucket is a large canvas bag intended for saving valuables. Stamped for identification these are marked

M.H. 13 enmote

F. F. S.

member this in the society is handed down as far as possible and belonging is considered a mark of distinction.





The globe styled shade of the hall lamp was made by Farris Hunt of Wethersfield, nephew of William Morris Hunt one of the foremost makers of stained glass in Vermont.

The original plan
of the house, two rooms
off either side of the central hall,
is confirmed by foundations
of fireplace chimneys
in the basement.

Two North rooms combine to enlarge the Living Room.



A Lowboy that belonged to General Artemus Ward an ancestor of mrs. 13 ennett is a cherished furnishing. Atop it in an oval container is Tea. Tea. still good that antedates the "13 oston Tea 12 arty" brought to the Colonies in 1770.



on porcelain was done by sturm in the city of Dresden in 1880. The sisters, Mrs. Bennett's Aunts, were studying in Europe with the eminent singing teacher hamperti. Boyal permission was required for the Court Artist to do the painting. The high, high gloss is achieved by siring each color nine times. The Dresden porcelain played a unique role.



In the Hall hang
two large portraits done in oil
great grandparents of Mrs. Bennett.
The often wondered if it were her
own great grandmother who died
in 18.53 in Ohio or her step relative.
A friend, Mrs. Charles Stowe,
an authority on antiques and
portraits, established family identity
by noting the similarity
in the contour of the faces
in both portraits.

#### macob Carson House

Jacob Carcon + Wife 1'habe Charles 13 odey (13 oda) 1% acres 18 Mar 311 - 96 Charles 13oda + wife Elizabeth 1/2 acres 8 Feb. 1865 \$2 500 556 - 224 Tamer 7.13oda + Husband William H. James H. Sedgwick 1 1/8 acres 28 Kept. 1866 52 850 1/2 acres 608. 448 Trames H. Sedgwick + wife Kitty 18 acres 20 May 1869 54 000 1/2 acres 717 - 196 Tamer 7. 13oda Harrey Carlock Stephan L. Ward 1 /g acres 28 Mar 1/2 acres 1893 One wollar 1307. 363

suphen L. Ward Nancy Carlock to Charles Butler welcome G. Hitchcock 31 mar. 3/4 acres 1307-442 1893 55500 Emily 0. Butler Executors Willard Parker Butler Franklin 13. Kirkbride 10 Rande Realty Corporation 10 April 1928 : 100 2845- 102 Rande Realty Corporation to T. Kandolph Macobs and Everett Jacobs 15 Nav. 1928 \$ 100 2900-322 I. Randolph Jacobs Everett Jacobs Me Lane Building Corporation 19 10ec. 1933 1 1. 3352 . 312 Mc Lane Building Corporation Frank Miller and Wife Louise miller 1/8 11 Fran-1/2 1934 6 100 3355 . 424

Frank Miller

+ Wife Louise

Willie K. Knighton

31 7ans.

1940 : 100

Willis S. Knighton

+ Wife I cabel 13.

Robert Hampton III

+ Wife

Harriet 13. Hampton

30 Sept

1959 \$ 10.

5955 - 239

Robert Hampton III

+ Wije Harriet 10.

John M. Williams

+ wife

Carol Ann Williams

20 June

1973 & 10.

7135 - 224

John M. Williams

+ Wife Carol Ann

... Michael Hammer

+ wife

Nora Hammer

17 ruly

1975 4 10.

7276-452

## Stephen 5 William Haviland 4 Stephen 313 enjamin 2 Richard

Stephen Cornell and

Rachel Tompking

17 August 1841

William Henry 1842 1<sup>2</sup>hilena 12, 13aker

Charles W. 1845 Mary Nevens Ireland

Samuel Tompkins 1847 - 1865

Albert 1849 - 1901
Anne varis

Stephen 1852 \_ 1853 Stephen Cornell 1815 - 1852

21.1 6.15

#### Lewis Gouverneur Morris

In the scaredale of legend Gouverneur Morris
"penman" of the Constitution ranks as the most famous ghost.

His abode by repute the old farm house out mamaroneck way
just beyond 13 rookby. Imposter he, though the role unsought
was thrust upon him.

Lowis Gouvernour Morris

namesake of both the Signer and the "penman"

L. G. Morris is the true and rightful owner of the house and
surrounding lands for near a half century.

His parent, Robert Morris and France, Ludlum daughter of trace of Gorhen, New York in the last decade of the 17 hundreds owned and lived in the house on Old Army Road now designated 221

Their youngest son however was not born in the pre-Revolutionary farm house on the Tuckahoe Road, but rather at Claverack, New York, Columbia County

19 August 1808

It was after the death of his Wife Emily Lorillard in 1850 that deep interest in agriculture lured the Grandson of Chief Justice, The Honorable Richard Morris to Scarzdale.

Angevine Hatfield Morris House













On the last day of March 1853 lewis G. Morris of West farms bought the farm in New Rochelle Sonnerly belonging to John Bonnett. for \$15000 he acquired the 150 acres 3 roods 7 poles from Isaac Adriance and Margaret E. his Wife of the City of New York.

The same day for \$ 10 000 Lewis G. Morris bought two adjoining parcels of land in Scaredale from Fames Hatfield and Esther F. his Wife.

Half a Century before the two plots comprised the West portion of Parcel No.7, the historic til Angevine farm, sold by his Executors Jonathan Angevine and Stephen Lockwood 14 December 1799 to Andrew Purdy and Benjamin Huderhill.

The Purdy purchase was acquired by James Secon in 1812. During Cooper's early "Angevine" years that West portion belonged to John Hatfield.

The 1853 Deed to L.G. Morris for 61 4 acres 28 rods quotes the recital of 2 Tanuary 1826 when Tames Hatfield bought the farm for \$2750 from John and Charity Katfield.

The 33 acre plot sold to 13enjamin Underhill for \$ 1030.25 was purchased 14 January 1827 by james Hatfield for \$ 660. from Joshua Underhill, Executor.

April first 1853 Lewis G. Morris bought part of a Cornell farm. Thomas I. Cornell divided his land West of the road equally 48 500 acres and sold each piece the self-same day for the exact same consideration \$3886.

April first 1857 Lewis G. Morris joined his lands along Mamaroneck Road by acquiring the West portion of Parcel No. 8 commonly called "The Elijah Angevine farm". The signatures of John Angevine and Mary his Wife granting M7 acres for \$7066.80 end a page of Scarsdale history. Lost the name of Angevine linked to Manor Days.

may 11, 1857 dates the purchase of an adjoining famn in New Rochelle - 92 acres 3 roods 10 perches for \$7 218.73 from Edwin T. Underhill and his Wife Margaret.

The combined holdings of Lewis Gouverneur Morris totaled 440 acres united under the name Herdsdale Farms.

No longer remain the race track nor the eight sided barn called round that long stood alandmark. Belies from abandoned days when the initial plan of Lewis G. Morris was to raise prize stock are but in memory.

13ut among records of the Local History and Genealogy Division of The New York 12ublic Library remains a brochure that presents the plan to divide and sell the land as country estates.

That booklet entitled "Description of Herdsdale Farms" includes a series of maps by 12. Henwood which show the tract as redivided for sale.

Vurchase	1lecord	maps of vivision of Tract		
Adriance	150.3.7	Camp Kidge	104/2	
Hatfield	61 3/4 33	Hurchinson River Ridge	64 /2	
Cornell	48 515	Reserved Ridge	71	
Angerine	47 112	neversed nidge	70 34	
underhill	92.3.10	Summit Ridge Sheldrake,Farm	59 62 4	

The tract, a ridge of table land, described is pictured "--- upon very elevated ground,

varying from three hundred to four hundred and fifty feet above tide water,

and embraces an extensive view of Long Island Sound, with glimpses of the 1°alisades on the North River. The land is smooth — comparatively free from rocks for Westchester County, of remarkably fine quality for various productions and plentifully watered by living springs and 13rooks, being the headwaters of Hutchinson 12iver and of sheldrake 13rook."

Sale 1944 set, announced - Thursday 26 May 1864 Two trains specified would permit quests to look over the estate and partake of a Noon time huncheon.

following the viewing and Public Auction within six weeks a half dozen plots were conveyed. The lands sold by Lewis G. Morris of Fordham all locate in New 18ochelle. Two of the 19eeds were to daughters of William 18ailey Lang - Mrs. Adams 18ailey and Mrs. George M. Wheeler:

maps of scarsdale throughout the remainder of the contury plot 195 acres along mamaroneck Road property of L.G. Morris.

Lewis G. Morris lived on the family Estate given him by his parents in love and affection February 12, 1828. He died there at Mt. Fordham 19 September 1900.

Across his scaredale lands runs Morris Lane a memorial made possible in keeping with a clause in his Will. 14 may 1903 Heirs and Executors conveyed to Highway Commissioners of the Town of Scaredale ~ Oliver A. Hyatt, Thomas Simpson, Hiram 16. 13 enadict and dedicated

"All that certain parcel piece or plot of land situated in the Township of Scarsdale --- forming part of the farm of Lewis G. Morris, deceased which is bounded and extends from the Easterly terminus of Heathcote Road upon the property of the Scarsdale Company through lands of Estate of Lewis G. Morris to the lands of william mercer, the said proposed highway to be fifty feet in width throughout extending twenty five feet on each side of the center line and marked by stone monument as shown on 'Map of Proposed Highway --- made by Oliver A. Hyatt, Surveyor, April 30, 1903 and filed in the Office of the Register of Westchester County at the same time as this Indenture."

1656. 30 Will Myc 640-252

"BEGINNING at a point formed by the intersection of the westerly side of the Road leading from Mamaroneck to White Plains with the northerty boundary line of the lands formerly of Hiram Benedict now William Mercer and running thence southwesterly and along said mercer's land to lands late of 12 wenberry. now of Edward C. Potter; thence northerly and along said Potter's land to a corner; thence westerly and along said Potter's land and lands formerly of wheeler, but now of Potter, to the southeast corner of land formerly of Alstyne; thence northerly and along lands formerly of Alstyne but now of the scardale Company and lands recently conveyed by Hermann H. Cammann as Executor of and Trustee under the last Will and Testament of Lowis G. Morris, deceased, and Fordham Morris, individually to frames G. Cannon; thence westerly along lands of Cannon to lands formerly of Alstyne or Burgess, but now of crane; and thence northerly along lands now or late of Alstyne, Burgess, or Crane to the northwest corner of the property hereby conveyed; thence easterly along lands formerly of Swift, more recently of Wright, and now of Hitchcock, to the westerly side of Mamaroneck Road; and thence along the westerly and southerly and westerly sides of said road as it winds and turns to the point or place of beginning. And also the right to the use of the right of way which passes through the lands formerly of Bailey, Wheeler and Adams and now of Potter and Atterbury which connects with the Green Lane at Alstyne's former corner which is bordered by the Ocago Orange Hedge, Excepting out of the described premises the new highway called Meathcote Road --- Together with all right title and interest --in the mamaroneck Road lying in front of said premises and up to the centre line thereof --- containing 190 acres more or less being the Hatfield, Angevine and Cornell Farms escept the lands sold to F. G. Cannon and the lands in Heathcote Road" 1761 - 63



Morris Lane
1912
a wide, tree shaded, dirt road

8 June 1906
Fordham morris and Wise Annie L. of manhattan, Heirs, sold to Francis D. Evans of Rye for \$ 125 000.
all the equal undivided one half part of 190 acres "being the Hatfield, Angevine and Cornell Farms".

1756. 489

8. Time 1906
The Executors and Trustee under the last Will of Lewis G. Morris sold to Francis 13. Evans of 184e for \$125 000.

all the equal undivided one half part of 190 acres

"being the Hatfield. Angevine and cornell farms".

1756. 492

Francis 13. Evans signed a purchase mortgage on the premises for \$170 000. to Executors of Lewis G. Morris - Fordham Morris and Hermann H. Cammann.

meg 1411 - 48

16. Tune 1906

Francis 13. Evans conveyed the premises subject to mortgage to Quaker Realty Company of which he was President.

1761 - 63 word for word repeat the bounds and description.

invisioned for the area was a Community Center to be developed around a stately Oak.

Vlang were thwarted whon the tree was struck by lightning and killed.

However out of disaster came inspiration that the fallen tree might stand again.

Its branches lopped off, warner Tufts carved a Quaker Man designed almost life-size by Walter K. Pleuthner, architect.

The Quaker, dressed in demure garb, stood watching, steeping silence, acknowledged Friend of all.



13ut born of a Storm, he was pawn of ill-fortune and destined to perish a victim of violence.

Claimed by Time he and his tree trunk shelter shattered to splinters and collapsed in August of 1947.

Yet the Quaker in his few short years became a scarsdale legend. Fordham Morry died in 1909.

His Will 20 February 1909 was proved 30 August 1909.

Fordham Morris bequeather 5 50 000 to his daughter

Emily Morris Gallatin and devises "all the residue and remainder of my estate both real and personal to my wife Annie L. Morris her heirs and assigns forever."

He names his daughter knily Morris Gallatin, Executrix and his son-in-law Rolax Horace Gallatin, Executor. Will Aye 877 - 114



Richard M. Lederer, Jr. The Round Barn remained a distinctive landmark.

## Calendar of Charles Butler

Charles Butler son of medad, grandson of Exekiel, great grandson of Sonathan, great great grandson of Sohn, in 1853 became Charles Butler of Fox Moadow.

The first purchase 1 April 1853 was the farm lately occupied by Caleb Tompkins. Charles Butler took title from William (. 1)e zeng and Wife Caroline C. of Geneva, New York.

that day the same had been conveyed by Tompkins Heirs to William Steuben De Zeng, father in law of Edward Floyd De Lancey, for \$ 14 600.

233 \_ 5

Charles 13utler gave 5 17 100 for the 146 acres tocated both in Scarsdale and in Greenburgh.

ine grant that links the past also foreshadows the future for the then declared scarsdale bound names were soon to become 13utler.

"...which farm of land is bounded on the east by the former Post 180ad, from Eastchester to White Plains on the south by the farm formerly of James Varian, now or late of Mark Spencer as far westerly as the 18 ronx 18 iver then westerly of said 18 iver on the southerly side of land of Gilbert Underhill, on the west by land late of William Faylor, now of one Haines and by land late of Monmouth Hart, deceased and on the north by land lately belonging to Wm. Faylor now deceased, and by lands of Joseph J. Fravis as the line and road fences around said farm now stand excepting thereout the strip of land fifty feet wide as conveyed by the said Caleb Fompkins to the New York and Harlem Railroad Company."

228- 432

Also the	Calels Tompk	unc			
5 7	4 Wi	fe			
on a in a har in a ha	ficice (eyinoi	er			
aip	1 April	178 acres			
t f k	1826 47 481	19 perches	27 . 178		
ath					
nnz	recce (eymor	ur.			
Farm		Wife Elizabeth			
	Henry More	3			
	a Nov.	135 aeres			
	1832 \$ 6504	2 roods			
Moury Moore.					
Henry Moore		Henry Moore	10		
Richard Moor		Abraham 13ro			
21 Feb.	50 1 31	# Cont	64 across		
1077 / 7 421 /	90 47.15	4 Sept.	2 made		
1833 (3 421.)	48-341	repativat aleidan mi	11 56 560		
		excepting of Cidar Mi			
Richard Moor		Abraham Brower			
	life inaugaret	† Wife Tane Edmund Ludlow			
Abraham 13ro	wer	A	/ // · ·		
30 Tune		1 April	64 acres		
1835 4 25	Cidermill	1 April 1839 (6 600	2 roods		
	3.288	0,11,00			
Richard Moor		Edmund Ludh			
	ife Margaret	10			
Hewlett Smith	1	margaret H. W			
10 April	49.1.31	17 June	64 acres		
1838 < 6 000	11.3.15	1850 55 000	2 roods		
' 8	30.504	14	19.170		
Hewlett Smith	1	margaret H. W	ard		
4 W	ije Hanrietta	to			
Touceph a. Trav	ris	Henry C. Sille	:k		
INOV.	59.1.31	15 Feb.	64 acres		
1838 6 000		1855 (11 000	2 roods		
	12.133		17-212		
Joseph J. Trav	is	Henry G. Siller	ek		
	ije charlotte	+ 10	ife Susan		
Charles 13utles		Charles 13 utles			
12 Nov.	59.1.31	1 April	19 4444		
1854 5 9 700		1856 \$ 5 280.7	4.7		
	3-261		8-443		
~~	6	10			

Charles 13utler

15 Kab. 13 13ec.

1802 1897

Eliza Abigail Ogden

29 June 2 feb.

1803 1878

married 10 October 1825

Abraham Ogden	8 Aug.	6 June
7-10	1832	1856
Arthur 13ronson	30 Oct.	14 Fels.
1.	1834	1845
Charles Sir.	5 Oct.	1 Time
	1836	1838
Émily Ogden	7 ટ્રાંમીમ	29 (Sapt.
	1840	1927
<b>к</b> иха Анна	28 Tune	23 Muly
	1843	1877

Abraham Oqdon

Eliza Abigail Ogden

Abigail wood

Ogden Line Abraham Tohn David Thomas David Tohn 18 March 1854 in keeping with an Agreement signed 14 January 1854 to be effective 1 April 1854 Charles Butler added that part of the Jonathan Griffin Tompkins farm owned by Joseph J. Travis (ince 1838.

The grant for \$ 9700

"Beginning by the road leading from White plains to New York at a stake and stones thence runing southerly by said road nine chains and seventeen links to Caleb Tompkins land thence running Westerly by said Tompkins land to Bronz River thence northerly by said river eleven chains and thirty five links thence south sixty and a quarter degrees east thirty nine chains and five links thence a straight line to the first mentioned bounds containing fifty nine acres one road and thirty one perches be the same more or less.

in the said County of Westchester is bounded as follows Beginning at a pile of stones at said Bronx River thence running southerly six Chains and twenty seven links to Caleb Tompkins land thence Westerly by said Tompkins land in part and in part by Win Taylors land till it comes to Monmouth Harts land thence running westerly by said Harts land nine chains thence tasterly a straight line to the first mentioned bounds Containing tleven Acres three roods and fifteen perches?

13 oth of which parcels of land
Contain Seventy three acres of land
be the same more or less
Excepting strip 50 feet wide to the NY and
Hartem Rail Road Company
263-261

1 December 1854

On the first day of December 1854 Charles Butler of the City of New York and Fliza A. his Wife executed a Deed to Tames Lanier and Others by name Richard Henry Winslow and Tames Winslow. For \$ 25,000 they signed

"All those two certain farms of land situate lying and being in the County of Westchester in the State of New York in the Townships of Scaredale and Greenburgh."

295.378

1 Fanuary 1856

"All those two certain farms or track of land"
Liber 228 page 432 and liber 263 page 261 for \$10
were conveyed by Fames F.D. Lanier and Wife Mary McClure,
Richard Henry Winslow and Wife Edith Fitch and.
Samuel Winslow and Wife Margaret L. to Charles Butler.
325. 41

1 April 1856 Charles Butler bought 26,00 acres for 13740 of Tesse Fisher-Wife "Beginning at the south east corner of said tract at the line sence between the lands of Henry G. Gilleck and said 13 utler and running thence north twenty two degrees east eleven chains and fifty three links by said fisher's land to the Highway leading to Harts Corners known as fisher street thence northwestwardly by said street twenty chains and thirty nine links to land of Lewis C. Platt thence by said Platts land southwestwardly six chains forty five links to a 13 utternut tree on the bank of the Bronx River thence to the centre of said River and by said center southwestwardly to land of John Hart, thence south eastwardly by land of said Hart and by land late of Henry G. Silleck, but, conveyed to said Butler by deed bearing even date with this instrument, twenty seven chains more or less to the place of 13 equating "

328-415

1 April 1856

Charles Butler bought a second portion of the Fonathan Griffin Fompkins farm. Henry G. Silleck and his Wife Susan sold two parcels one in Scarsdale and the other in Greenburgh for 5.5 280.75.

"13 equining at the south kast corner of said piece at a stake by land of Charles Butler and running thence with twenty two degrees east, ten chains by land of said lilleck to land of Tiesse fisher thence northwestwardly by land heretofore of the said Fesse Fisher but, conveyed to the Said Charles Butler by deed bearing even date with this instrument twenty five chains and seventy five links more or less to land of John Hart, at a corner near Bronx River thence southerly by and with the land of the said John Hart, as the sence now stands on the east side of the said Bronx River and by said River after leaving said fence eleven chains and thirty three links more or less to land of the said Charles 13 utles thence Southeasterly by said Butlers land to the place of 13 equining Containing twenty nine acres more or less

Also a piece of Woodland lying on the west side of said Bronx River --- which is bounded on the north and west by land of John Hart, as the sences now stand on the south by woodland of the said Charles Butler and on the east by the Bronx River asoresaid Containing after excepting the land owned by the New York and Harlem Rail Road Company Twelve acres and Sixty seven hundredths of an acre more or less 328-443

21 May 1856

Charles Butter bought a 2 acre plot being partly in the Town of Greenburgh for \$250. The Grandale land adjoined Butter land late of Tesse Fisher and the parcel across the river adjoined land conveyed to Butter by Henry G. Silleck.

The Grantor John Hart.

331.472

1 September 1857

for 1 10 000.

421- 31

1 September 1857

Charles Butler conveyed to Richard M. Winslow and James F. D. Lanier for (12 000 land in Scarsdale and Greenburgh

premises conveyed by resset fisher and wife premises conveyed by roseph

excepting to Mahlon Ogden lots and pieces in Greenburgh conveyed by De Zeng
370.194

1 September 1858

manton v. Ogden and wife of Chicago, Illinois for 10000 conveyed 130 acres known as Evergreen farm

421- 218

13.C. 903. 4.56

16 November 1859

For \$ 12 000 Richard H. Winclow and Wife Margaret fitch and Famer F. to. Lander and Wife Mary M. conveyed Travix and Figure land to Eliza A. Butter.

519 - 69

10 November 1863

Charles Butter bought a lot in Scaredale of Susan & Willats for & 1800. The acre parcel on the highway from Harts Corners, joined Butter land late of Fisse Fisher.

515 - 84

1 April 1864

Charles Butler acquired that part of the Varian farm that was the divided share that fell to Catherine T. Hall daughter of mark spencer and sister of Sarah H. Popham. He paid so ooo for 60 72 acres fronting Post 120ad.

324-285

I November 1866
Charles and Eliza A. 13 utler sold 3 acres between 13 utler land and land of James H. sedawick for s 9 000 to Ellen G. 13 utler, Wife of 13 enjamin F. 13 utler.

663.152

26 January 1878

Liza A. Butter and Husband Charles Butter

"in consideration of natural love and affection"

for One pottar granted, bargained and sold

"All the real estate with the buildings thereon

"All the real estate with the buildings thereon ... known as the for meadow farm comprising about four Hundred Acres more or less and lying on both sides of the 12 roux River"

Tmily 0. Butter

958-288

The weed is signed Eliza A × 13 weller mark

Charles Butter

Eliza A. Butter died one week later.

21 may 1881
Emily 0.13 utter conveyed the for meadow farm
"comprising about three hundred and fifty Acres --13 cinq the same premises conveyed --- to party of the first part
here10 --- 26 th Manuary 1878"

994 - 239

15 January 1872

Charles Butler bought two plots from franklin Crawford and Wige Henriette 2 acres and 10 acres near Rail Road property for \$ 1025.

15 January 1872

Charles Buller bought a Lot in Greenburgh at the New York and Harlem Railroad Depot for \$1400 from Franklin Crawford and Wife. 807. 71

5 Muly 1872

Charles 13 utler bought Lots 18 and 19, 10.11 acres, lying along the road from Harts Corners to Central Avenue for \$1061.55 from Charles 11.12 helps, Referee. 819.65

5 Tuly 1872

for 1370 from Charles N. 12 nelps, Referee. The parcel adjoined Naitroad Company property.

814-131

16 July 1872

Charles 13 unler bought Lot 16 in Scaredale and Greenburgh, 6 100 acres for \$768.26. The plot adjoined land belonging to the Railroad and was on the road from Harts Corners to central Avanue.

819.70

27 April 1874

Eliza A. Butter and Huxband Charles Butter conveyed 5 acres to Ellen G. Butter for \$ 500.
The purchase enhanced the setting for the mansion house built on the 3 acres sold in 1866. Scardale maps chart "maplehurst" on old "Travis" land Benjamin F. Butter 891-300 18 November 1875

Charles Butler conveyed 12 acres (Franklin Crawford)

1 acre (Susan F. Willets) 60 acres (Catherine T. Hall)

10 William 13. Crosby for \$ 14750.

903-419

18 November 1875

William 13. Crosby conveyed the 12 acres + 1 acre + 60 acres to Eliza A. 13 utler for \$ 14 750.

907-192

8 June 1889

Chartes Butler bought a Lot in Greenburgh located at the Martsdale Station for \$ 2.50. The plot, sold by Catherine M. Mosier and Musband Benjamin F. residing in California, was bounded

N. Richard Brundage

£. Bronx River

1 - Charles Butler, late of Bartholomew Lynt

W- New York and Harlem Rail Road Company

1173-119

3 November 1840

Quit Claim 11 Sames 1). Wright and Wise Minnie E.

1218 - 22

3 November 1890

Quit Claim (1 Maitland Wright and Wife Emma Isabelle

1218 - 26

5 November 1890

Charles Butler took title to 51 432 acres in White Plains for \$20000 from William Wright, Executor to Angelina Wright.

1218 - 19

14 march 1891

of the resce fisher farm, added the adjoining part belonging to the original farm.

for (11 000 Charles Carpenter as "sole surviving Executor

signed the veed of sale, granted that

"part of the farmerly owned and possessed by said fierce Fisher in his life time and at the time of his decease"

"on the North by the highway leading from the New York Post Road to Harts Corners on the fast by the New York Post Road, on the South by Land now owned by f.m. Grath and on the West by land

file No. 110-1873

"On the East by the Old White Plains Road on the South by the land of S.W. Cone on the West by land of Charles Butler and on the North by the road leading from Said old Post Road to the Hartsdale Depot"

1229. 40

8 June 1891

Charles 13utler purchased a nearby Lot for s 600 from Fackson Wright and Wife Sarah Ann.

"13 equining at a point on the westerly side of the new road leading from White Plains to Scardale adjoining south easterly corner of the school House lands running thence westerly along the southerly side of said Scarsdale School House lands one hundred and forty four feat more or less to the road leading from White Plains to Scardale thence running southerly along the westerly side of said old Post Road from White Plains to Scaredale one hundred and sixty eight feet more or less to land now or late of Gilbert Ward deceased thence running easterly along the northerly line of said land now or late of said Gilbert Ward deceased One hundred and ninety two feet more or less to the now road leading from White Plains to Scaredale one hundred and seventy feet more or less to the point and place of beginning "

1235-422

Thereafter joint purchases interminated as charles Butter and Welcome G. Mitchcock acquired, shared a Bronx River domain. Charles Butler Butler Grantor Butler-Hitchcock Lydia M. White 16 Oct. Widow of Robert White 1991 \$ 25 825 Lots Powder mill Property 1252 - 6 Lydiam. White Road Grant 1252 \_ 3 16 Nov. Welcome G. Hitchcock 1841 5 4 055 Lot 16 1250 - 50 2 Truly mark Spanear Popham 1892 Eliza H. Popham G. Morrix Popham ". Lewis Popham William H. Popham + Wife Lydia Popham : 40 000 107 60 ac. 1278 - 41 11 July Harry M. Brundage 1892 Guardian of Edward F. Brundage Carrie d. Brundage \$275 Lot-Gr 1277-124 11 July Carrie A. Brundage 1892 Widow of Robert F. Brundage Quit Claim Sum of \_ Lot- Gr 1277-126 Mary Ann Butler 24 10 ec. \$ 14 000 Gr 1892 1297- 386 Charles F. 13utler

620

Mary Ann Butter

24 Bec. 1892

Ellen G. Butler 1 mar. Widow 1843 \$ 20 125

1305-145

31 Mar. 1893

11 Sept.

1895

Stephen L. Ward Nancy Carlock \$ 5500 3 3 ac.

1307-442

42 Tompking Road Mary Wincott Rosa Byrne Anthony F. Byrne Catherine Byrne Margaret E. 13yrne : 3 313 6.616 ac.

1410. 43

Annie E. Morell + as Tx. of Frank A. Morell \$ 1500 Lot - Gr

1446.441

15 Nov. 1897

20 Tan.

1897

Westchester County Historical Society 100 54 ft. 1482-223

The last need executed by Charles Butler, 15 November 1897, relates to the historical connection that attaches to Vail. Tompkin land acquired by his first purchase, 1 April 1853.

"13equating at a point on the north west side of the Post Road reading from New York to White Plains distant ninety eight (98) feet from a monument set on the north westerly side of said Post Road and south west of the southerly intersection of the said road as the same now exists with the westerly line of the Old Post Road from New York to White Plains as the same ascends north ward what is known as Dobbs Hill and running thence southwesterly along the north westerly side of said Post Road ten (10) feet thence north westerly and perpendicular to said westerly line of said Post Road ten (10) feet thence north easterly and perpendicular to said westerly and perpendicular to said rost Road ten (10) feet thence north easterly and parallel to the westerly side of said Post Road ten (10) feet thence south easterly and perpendicular to said north west side of said Post Road ten (10) feet to the point and place of beginning

To have and to hold the above granted premises unto the said party of the second part and its successors forever subject however to and upon the express condition that the premises hereby conveyed shall be used for the sole and exclusive purpose of creating thereon a monument which shall at all times hereafter have attached thereto or have set in some part of its surface a tablet to the mamory of Daniel D Tompkins tate Governor of the state of New York

And the grantee doth hereby covenant that the said premises shall not be used for any other purpose and this grant is further conditioned that if no monument bearing such tablet shall be erected upon the said premises within one year from the date of this deed or at any time here after any monument erected upon the said premises shall cease to have attached thereto or have set in some part of its surface a tablet to the memory of the said Daniel 12 Tompkins then this grant shall become and be forfeited and all the right title and interest of the grantee in and to the said premises shall cease and determinate and the grantor his heirs and assigns may then in that case personally or by agent so enter the premises and the same again re-possess have and enjoy and every part thereof as fully and completely as if the grant aforesaid had not been made "

1492.223

The Deed signed in the presence of Willard Parker Butler is inscribed with the name Charles Butler affixed by Emily 0. Butler, Attorney in fact, by power granted 22 April 1891. The document awaited recording, entered 25 February 1898.

Charles Butler died within a month of the signing—13 vecember 1897.

Therewith the estate became the inheritance of Emily 0.13 utler. The second item of the Will of Charles Butler grants the same with 25 words that stand in sharp contrast to the gift of the 10 foot square plot.

"Laive, devise and bequeath all my real and personal property of every kind and description and wheresoever situated to my paughter timily Odden 13utler"

WILL NYC 356.336




The 13utler House

on

Hill Top

encircled by

13rewster Road, Hickory Lane
13utler and Olmsted Roads



for meadow Gardens



Poter and the Gardner



Miss Emily 0. 13utlar
Charles 13utlar, Esquire

Lowis Canfield Platt

18 March

1818

1893

Laura (herbrooke Pophan)

11 May

1825

Married 11 May

1853

Mary Cherbrooke Platt 12 April 24 May 1854 1927 Eliza Hill Platt m. William Pistor 1 June 14 NOV. 20 Tune 1848 1856 1933 13 enoni 17 latt m. Carrie Freeman 1.5 April 22 Aug. 23 July 1903 1927 William Popham Platt m. Sarah Stuart 12ean 1 Oct. 16 May 1890 1858 1926 Tiane O'Neill Platt d. young Alethea Hill Platt 31 bec. 24 May 1860 1432 Lowis Canfield Platt m. Fannie Armbruster 15 June 17 Sept. 22 Feb. 1892 1862 1913 Julia Ward Platt 23 May 23 Sept. 1864 1897 Theodora Platt 27 June 12 Sept. 1867 1948

## cudner - weed House

On the second day of November in 1853 Orrin A. Weed took title to the home farm.

Esther M. Weed of Eastchester, Widow of David Weed Late of Scarsdale and Gershom Bulkley Weed of Eastchester for \$1500 and \$1400 granted remised released and Quit claimed "the Eifty Nine and One half acres of Land". 13 ounded

N Anthony a. 13 Leecker

£ 13rook

& Harvey Baker

W Road - White Plains to New York

248. 331

248. 328

orrin A. Weed but over night owner.

The next day, 3 November 1853, he and his wife Adaline sold 40 acres 2 roods 18 perches to Algernon S. Jarvis of Scarsdale for 5 4873.50.

248 - 288

considerable reluctance by both parties seemingly accompanied the transaction for the same day Articles of Agreement were signed.

Orrin A. Weed and Algernon S. Farvix each gave first refusal right should the Other desire to sell either the 40.2.18 or the adjoining remaining piece 17.2.22. The penalty for default by either party was set at a thousand dollars.

248. 334

Orrin A. Weed never bought back the land he had conveyed, nor did Algernon S. Jarvis ever acquire the 17 acres. The 1862 Map of Scardale, 13eers Atlas, charts the 40 acres as "Locust Farm" G. 12. Nelson and the estate to the North O.A. Weed. Undivided the 40 acre plot long remained.

undivided the 40 acre plot remained time after time through changing ownership.

Algernon S. Tarvis of city of New York michael Goldsmidt 40 acres 30 Oct. 1862 \$10 000 2 roods 18 perches 481.237 michael Goldsmidth + Wife Sophia Kither Koon Wife of Valentine Koon 5 Nov. 40 acres 1863 \$ 500 2 roods 18 perches 516- 210 Michael Goldsmidt of city of New York mary 12. Nelson of scarsdale 15 Nov. 1864 Five Dollars 40/2 acres 556. 347 Paul 13. Amory + Wife V. Anna of flizabeth, New, Tersey Mary 1. Nekon of scarsdale 15 Nov. 40 acres 1864 5 8 000 2 roods 18 perches 559-460 Mary 10. Nelson Executor of

George 1? Nelson

270

Cordelia Nelson

12 Aug. 40 acres
1873 \$ 20 000 2 roods
18 perches 851

The old farm house close by the highway remained in Weed Family ownership through sour generations. Yet the land comprising its once large domain continued to be diminished bit by bit by each new owner.

In 1868 on the last day of April Orrin A. Weed and his wife Adaline sold 4% acres for s 900 to Thomas Nelson of Peckskill. The bounds

"13eginning at the Southwest Corner of said lot \_\_\_ where a stone wall recently built strikes the Estate of Mary 12. Nelson and which said Southwest Corner is distant about eight hundred feet Easterly from the Easterly side of the Post Road leading from White Mains to New York City, thence running Easterly along the stone wall between the said land hereby conveyed --- and land of the estate of mary 12. Nelson deceased to the Corner of an old stone wall between the said land hereby intended to be Conveyed and other land said estate of mary 12. Nelson deceased thence Northerly along said old stone wall to land now of John J. 12 rake thence westerly along said land now of said wrake to a stone wall recently built between the land hereby intended to be conveyed and other land of Orrin A. Weed."

672- 433

the 4/2 acres 14 April 1891 to Cordelia Nelson and Georgina Nelson — One dollar the consideration.

1600- 108

The year 1853 1877 1907 mark repeated sale within the family circle of the old Cudner House that became the Weed House in 1832.

In 1877 Orrin A. Weed of White Plains sold to travid A. Weed of Greenburgh on 12 January for \$ 1000. Adaline Weed wife of Orrin A. Weed of Greenburgh signed a Quit claim Deed to David A. Weed of Greenburgh for \$ 250 dated 16 April 1878.

13 oth Indontures recite identical bounds

"--- on the Northerly side by lands of John J. Drake
and others on the Easterly and Southerly sides
by land late of Mary 12. Nelson deceased and
on the westerly side by the old road leading
from White 12 lains to New York.

Containing fourteen Acres be the same more or less."

926 - 202

948 - 249

In 1905, march 6, bavid A. Weed and Wife Farah A. Fold a parcel of land North of the house to Helen C. 130stwick of the City of New York. 130 und names register bordering lands—Ouver A. Hyatt, 13edell, Hendrickson, E. M. Ford, Cordelia Nelson, C. W. Montgomory.

1700 - 474

A Deed of Correction given 18 March 1905 repeats the same bounds.

1701 - 275

On 29 Tanuary 1907 another 120ed was given to Helen C. 130stwick 124 heirs of Orrin A. Weed.

For "ONE DND MORE 120LLDRS" Eli 13. Weed and Others—
Georgiana G. Weed his Wife, Esthers. Sniffen, Arabella Tyler and Fannie Verplanck remise, release and quit claim all right, title and interest in and to the land in the Old White Plains 120ad in front of the premises deeded by the late 12avid A. Weed.

1791 - 205

David A. Weed made his Will February 24, 1896.

He named his Wife Sarah A. Wood, Chauncey 7. Secor and Oliver A. Hyatt his Executors.

The settlement was unduly long and protracted.

The Items direct that the estate be held in trust for his Wife throughout her lifetime

at the death of his Wife he bequeaths all the remaining estate to his daughter Minnie Almer Wiles if then living

if his daughter have a child or children, she is to inherit half the estate and the income from the other half davised to the child or children during her lifetime

if his daughter should die before his Wife, then her child or children inherit the estate

if there should be no child or children surviving, the estate, real and personal, is to be the inheritance of nieces and nephow—Fanny Weed, Addie Sniffen, Ida Tompkins and Harry Tompkins.

Will 151 - 190

The heirs at law of Orrin A. Weed conveyed title to Wilfred E. Wiles of Scarsdale, husband of Minnie A., 14 May 1907. The signatures offixed are Fannie E. Verplanck, Esther 13. Sniffen, Arabella C. Tyler, Eli 13. Weed and Georgiana G. Weed his Wife all of White Plains.

2065 - 303

The property was sold at auction by Court order "on the tenth day of september, one thousand nine hundred and seventeen, at the front door of the Court House, in the city of White Plains \_\_\_ the premises \_\_\_ were struck off to minnie A. Wiles for the sum of THIRTY THOUSAND DOLLARS."

21.55 - 172

Thereaster W. E. Wiles conveyed his right to Minnie his wife 7, November 1917.

Soon, soon the old house, older by nearly a century lost connection with the family of Weed.

Since sold 23 July 1920 by Minnie A Wiles it has sheltered various names, itself identified by its long history as the Cudner ~ Weed House.

## Griffen - Griffin Avenue

Hand written copies of the application of stephen C. Griffin and Others dated 2 hovember 1853 proposing to layout a road along the scarsdale-Mamaroneck bound were posted by stephen C. Griffin of Mamaroneck.

In response a group of 12 freeholders of Marnaroneck met with 12 freeholders of Scarsdale on 14 November 1853 "at the Dwelling House of John C. Griffen in the Jown of Scarsdale" to examine the proposed route.

The Highway

" commencing at the dividing line between the two Young near Daniel Griffing on the White Plains road from Mamaroneck and runing with said line between the two towns until it comes to the lands of William M. Cornell thence mining North Westerly until it intersects the New Rochelle near the Friends Meeting House, Said road runing through the improved lands of John morrell deceased (whose heirs agree to give the land) also through the lands of Tokeph. John C. Griffin and Daniel Griffin (who give the land and fence the same) also through lands of William H. Cornell (who gives the land and we we the laid Free Holders declare the said road necessary for the public travel and benefit "

Freeholders of Mamaroneck subscribed Certificate to lay out new road.

Benjamin Clark George H. Guion Isaac Hall 13enjamin Florence David R. 13rown Adam G. Coles

1853

Maam G. Cou

Stephen C. Griffin Sniffin Merritt John J. Marchall William Florence Joseph Haight Daniel P. Barker

631

Intered in "Early Town Records of Mamaroneck" are three (caredale Releases

Release of Claim of Warnages "Whereas application has been made to the Commissioners of Highways of the Towns of Scarsdale and Mamaroneck in the County of West Chester to lay out a Highway in said towns Three rods wide beginning at the White Plains road near Daniel Griffing and running South Westerly on or with the dividing line between said Towns through the improved lands of John Morrell dece Joseph Griffin John C. Griffin Baniel Griffin until it comes to the lands of William H. Cornell thence North Westerly until it intersects the New Rochelle road near the Friends Meeting house which improved highway wil pass through my improved lands. Now therefore in consideration of the laying out of the Said highway I do hereby release all claim to damages by reason thereof."

25 November

Tohn C. Griffin Debrah Griffen

similarly worded Releases

25 November 1853

Daniel Griffen Anna Griffen

25 November 1855 Tokeph Griffen

Scarsdale Records at Village Hall include

Order of the Commissioners of Highway
of Scarsdale and Mamaroneck for laying out
Griffen Avenue with a meter and bounds description
2 Necember

1853

Receipt (15. from John G. Jenking for Survey 2 December

1853

12 leteriei (2) iohn C. Griffen Deborah Griffen 25 November

(3) Daniel Griffen Anna Griffen

(1) Toseph Griffen 25 November

1855

Morrell, Purdy, Burtis

1854

Appraisal of Damages
6 October
1854

"The Cooper Place"

William Heathcote toe Lancey managed the trust assumed 19 March 1828 to the entire satisfaction of Suxan Augusta Cooper.

1 Tune 1850 the receipts totaled & 2 794.90, equaled exactly the amount expended.

On Tune 23 of 1850 William Heathcote De Lancey "completely occupied with his individual and official business" petitioned the Supreme Court of the State of New York for permission to resign as Trustee.

The request approved 10 July 1850 made possible a transfer.

At the Suggestion of Mrs. Susan Augusta Fennimore Cooper her son Paul Fennimore Cooper became Trustee 23 September 1850

for \$ 10000 be given by the Trustee.

The transfer was recorded 20 February 1854.

As Trustee, Paul Fennimore Cooper sold the property to susan Augusta Fennimore Cooper 1 February 1851. For the consideration of the sum of One 120Har part of Lot No.8

"13 ounded ... by land in possession of Thomas I. Cornell on the east by land of Caleb secor on the south by land of George Willix and on the west by the centre of the road leading from Mamaroneck to a certain Post Road which said Post Road leads to White Plains ... Containing according to a survey made by Robert Finlay fifty seven acres three roods and twenty three perches of land"

260. 382

The Deed was signed in the presence of the Cooper Children and in - laws.

> "A roue copy of the Original 12 and and acknowledgments thereof with Clerks certificates attached Recorded February 20, 1854 at 10 o'clock A.M. Rob. R. Oakley. Clark."

Tames fenimore Cooper born 15 september 1789 at 13urlington, New Terrey died 14 September 1851 at Cooperstown, New York.

Susan Augusta Cooper, his Widow, died suddenly at her home in the Village of Cooperstown, died instantly the morning of Tanuary 20, 1852.

The Cooper Children sold the Scarsdale inheritance.

Susan A. Fermimore Cooper of G

Menny Frederick Phinney
and
of New York
Caroline Martha
his Wife
Anne Charlotte Fennimore Cooper

of Genera

of Geneva

12 ichard Cooper

and of Cooperstown + New York

Maria Frances

his Wife

Paul F. Cooper

of Albany

to

Tames Humes

of the City of New York

lumes acquired "Ansovine" for 5 7 000

"ames Humes acquired "Angevine" for 5 7 000 6 Kebruary 1854 and signed a Mortgage to the Grantors for 5.5.500. 260. 384

mig 166- 131

The same day, 6 february 1854, Tames Humes and his Wife Tane for "One Isollar" conveyed "The Cooper Islace" to 12r. Alexander M. 13ruen. In keeping with records from 12e hancey-Cooper years the plot "of about sixty acres" is described in terms of 1774 and 1818.

Thus "Angevine" or "The Cooper Place" was committed to history.

Thereafter although identified by name of later owners a cooper designation persists like a badge of honor.

Caridale abounds in Cooper reminders.
These lingering associations tie with words uttered to a distinguished audience met in New York the evening of February 25, 1852 for "The Cooper Testimonial".
Thereat Daviel Webster asks "Gone?" then eloquently assures his listeners to the contrary. William Cullen Bryant repeatedly confirms this assurance in his address of tribute.

Gone? Not in Scardale.



Not so the person who stands in reverence at cooper Green before the great boulder with the tablet to "The Spy".


Not to the resident who lives along Cooper Road or along Reimer supposedly near a secret cave of Cooper love.

Not to the Villager whose daily round is down Fenimore or out mamaroneck past "Angevine" with its historic marker and by "the Hickories" close beyond.

Not to the student who frequents Cooper Hall or wanders the length of Leather Stocking Lane.

Not to the member of the Harvey Birch Chapter NSDA12.

Not to the reader of Cooper novels noted for portrayal of "good morals" "good taste" and "patriotism" tales whereby Cooper gives life to land and sea of another age.



## Lands relinquished by Heir of Fisher Morrell, Senior, of Mamaroneck

	Franklin 7. Morrell		William Pu	ndu.	۳
	Wite Gleanen	to		181	
0	Vije Eleanor to	Nohn Morrell		- "	
II.			- 10 sec.		W.
•	Fisher Morrell  23 June 80  1852 \$ 3 000 80		1956	80 a.m	•
"	23 June 80	as	1856 \$ 1	. 80 a 5	
		as		45 6 4	
	74.5	w ,	Constitute MA	421.	
	Zal . minut		Franklin M. Purdy		<b>17.</b>
89	John morrell		Special Guardian 10		20
, i	10				,
302	William Morrell		John morre		V.
IC	3 May		6 Fan.	80 a M	14
	छिड्ड १ मरमर भर	a	1851 5 2	400 80 a 5	
				H3 a K	
	John morrett				
-	to		Robert N. Morrell		
	Tane Purdy		Emma Morrell		
do	Baniel morrell		Special Gu	Cerousing	
1.	3 May		to		911
	1853 5 4 400 83	a X	John Morr	<b>ા</b>	رز ا
				80 a.M	1
_	Phebe Tompking		1857 4 1	700 20 a 6	H.
7	40			43 a K	
4	John, morrell				
4	23 Mau		. Tohn Morrell		7
	1854 \$ 1. 12	45	10		1
	*		paniel Grissin		-
	William Morrell		6 fels.		H
	Wije Sarah A	m	1857 55	000 874 5	
	10 avid < 18 whis		•		
	Wife Annie		William , Mc	mell	
	mary mornell		wi	je jarah Ann	7
	widow of Micholax		to		176
*	Paniel Morrell		tohu Morr	ell	0.6
-	to		1 April		7
21-15	John Morrell		1859 } 4	300 43 a K	_
7	and the second s	am	•		
	1856 16000 80				
		4 6			
		6	38		

## Before Emancipation Proclamation

Harriet Lattin of Williamsburgh, Kings County, New York, bought "One Acre in Scardale". 1853, December 16, for \$ 125. James Lawrence of White Plains and his Wife Ophelia conveyed

"Beginning on the south side of the Road leading from scarsdale to Daniel Griffens Grist Mill by land of Henry C. Field thence running North 26 degrees east four chains and ninety links to a stake thence North 64 to thence North 26 w s chains and 46 links to the 120ad aforesaid thence by the said Road to the place of beginning."

255 - 270

the name of Harriet Latten establishes again and again repeated in records of an adjoining acre of land also sold by Tames Lawrence and Wife in 1854. That weed mentions the recent sale and declares land of Harriet Latten a bound.

Frames Lawrence

+ Wife Ophelia

10

Samuel E. Williams Hannah L. Williams Mary E. Williams

all of New Rochelle

3 Tuly

1854 \$ 145. One acre

"Beginning at the North West corner of the Lot... on the Road running kast through saxons Woods thence running easterly along said Road B rods to a stake along other land of said, Tames Lawrence and about 4 rods more or less to a stake in the ground thence running W in a straight line along other lands of the said Lawrence to a NE corner of a lot recently sold to Harriet Latten thence northerly along the lands of the said Harriet Latten to the Road of oresaid + the place of beginning."

277 - 214

Subsequent sale and resale repeat the description.

Robert Purdy "of Scarsdale" listed in the 1850 Count acquired title to a small landed estate long since property of his descendants and kin. 10 September 1856 for \$ 270. George A. Willets of Scarsdale and Wife Charlotte H. granted

"All that certain piece or parcel of land situated lying and being in the Town of Scarsdale in the County of West chester on the southeasterly side of the road leading from Scarsdale through Saxtons Woods to North Street 13 ounded and described as follows vix easterly by the lands late of George faile decisionatherly by lands of Hiram Benedict and north westerly by the road first above mentioned Containing about five acres of land be the same more or less

Together with all and singular the tenements hereditaments and appurtenances There unto belonging or in anywise appertaining --- "

389 - 451

The Deed signed in the presence of Richard Palmer, acknowledged before him 30 September 1856, was recorded 28 July 1858.

Valuation assigned the Weal Estate in the 1860 centus is \$ 1000.

In marked contrast Robert Purdy, Harriet Latten.
The Purdy family enumerated in each succeeding scardale Census,
the name of Harriet Latten is first entered in 1880.

Interim Doods conveying that bound acre reiterate Latten ownership.

Samuel E. Williams Hannah L. Williams + Wife finetta H. many k. Williams of New Rochelle of New Rochelle mary E. Williams Robert Mc Cready of New Rochesta of scarsdale 15 Fran 15 Dec. 1862 < 145. /2 acre 1867 5575. One acre 621 - 137 501 - 48

640

22 December 1880 Harriet Latten of Scaredale executed a 120d with Exther E. Johnson a daughter of Robert Purdy and wife of meredith Johnson. In the presence of Chauncey J. Secon she conveyed the one acre described in original bounds. The weed reserved to Harriet Latten the right and privilege

"to live upon occupy possess and enjoy the proceeds and profits of the premises for and during her natural life"

and further declared

"these presents are executed on the express Condition that the party of the second part will comfortably and decently support and maintain the said party of the first part upon said above described premises for and during her natural life "

The veed acknowledged by Harriet Latten on the day of sale was recorded vecember 23, 1880.

The Map of Scaredale, No. 20, in the 1901 Atlas of Westchester County by George W. and Walter S. Bromley charts Rob! Purdy Estate, G. McCredy, Harriet Latten along Saxon Woods Road.

Imprint

Fronting Mamaroneck Highway in secluded setting just beyond Colonial Road Stands a most distinguished Heritage Home.

Old time residents remember the mansion as the marks. House or more exactly as the marks. Lefurgy House. Added mention of some old windows of blown glass betrays such recent albeit nearly forgotten identification which ignores the dignity of years.

Mistorically the house belongs to Griffen - 13rown years, William Griffen - Nathaniel 13rown.

A list of free holders residing in the Town of Scarsdale at the end of the 18 Century closes with the name Nathaniel 13rown.

Nathaniel, son of Nehrmiah 13rown of 12ye, and brother of Nehrmiah 13rown Junior of 12ye, is said by Scharf to trace American ancestry to 12eter 13rown whose name is inscribed on the Pilgrim Monument at Plymouth.

Scharf-History of Westehester County

Anna Brown, Wife of Nathaniel, is the daughter of Toseph and Ruth (Sniffen) Merritt

Nathaniel and Anna 13rown both lived out their lives on one of the choicest farms along Mamaroneck 12oad, close to the Scarsdale - Mamaroneck Line.

Buring years of Anna Brown's widowhood, 1844-1854, assessed valuation of the Brown farm nearly doubled.

1845 - 1850 \\$ 5670 Tax - not given 1851 - 1853 8820 \\$ 30.75 1854 - 1859 9000 41.04 134 terms of her mother's Will, 1822, her share reverted to marritt heirs "should Ann wife of Nathaniel 13rown die without children".

will 2 - 295

Anna 13 rown signed her Will 30 April 1846, signed in the presence of Elijah Tompking of Scarzdale, John 13. Griffin, Scarzdale and George 13 axter, Mamaroneck.

Therein the named and appointed as Executors vaniel Merritt, John Merritt and James 13 axter.

Anna 13 rown bequeathed to her brother Lott Merritt & 500.

The bestowed legacies of 200 each to morritts

Baniel Erra John Maney Reboeca Carah Eliza

Harriot maria Hester Lavina

(he gave (100 each to Sarah Flizabeth Slater Anna Merritt Baxter Charles Baxter

(he granted < 50 each to 13eborah Ann 13axter Mary 13axter daughter of George 13axter mary Van Wart

"I do give and bequeath to Tame, 13 axter fix hundred dollars

and I do give and bequeath Catharine 13axter the Wife of Framer 13axter the remainder of my money after all the within mentioned Legateer are paid together with all my household furniture of every description and also all my Cows, Oxen, Horses and every other personal property belonging to me."

Will 35 \_ 508

2 October 1854 signing was affirmed before L.C. 12 latt by Elijah Tompkins and by George 13 axter. 13 oth declared John 13. Griffin then of Scarzdale, was now a resident of California.

Immediate the settlement.

Nehemiah 13rown and Abby Jane his Wife sold
"All that certain messuage and farm of land
situate lying and being in the Jown of Scardale"
which at the death of Anna 13rown became theirs
in accordance with the Will of Nathaniel 13rown.

of payment of \$ 12 000 repeats, quotes 18 Century records.

The premises identify as the same conveyed by Daniel Merritt to Nathaniel Brown in two Deeds

7 120comber 1795 for £ 800

9 June 1799 for & 900

October 5, 1854

The bounds recited are taken from 1799

"-- which said farm is divided by a 120ad leading from mamaroneck to White 12 lains into two separate pieces

one of the said pieces lays on and adjoining the easterly side of said Road and

13 ounded 13 eqinning at the southermost corner of said land to a large stone laying in one corner of Abraham 13 arker's land and running northerly with 13 arker's land in part and partly with lands in possession of John 12 ter 12 kancey forty four chains and fifty nine links to a heap of stones thence northerly with said land in possession of said 12 kancey twelve chains and fifty nine links to a heap of stones to the land of William Griffin thence southerly running with the lands of the said William Griffin forty two chains and eighty links to a heap of stones and the road aforesaid thence along the easterly side of the said road twelve chains and fifty nine links to the place of beginning Containing fifty four acres one road and thirty nine rods

The other piece of said farm lays on the westerly side of said Road and is

13 ounded 13 eginning at Abraham 13 arkers northeasterly corner directly opposite to the first mentioned boundary of the other piece of land and running with said 13 arkers land twenty six chains and fifty links to the land of Folin Me Farlin as the sence now stands thence with said me farling land twelve chains to a white Oak sapling marked and to land belonging to John Cornell thence north with said Cornells land five chains and seventy eight links to the north end of a stone wall thence twelve chains to a white oak stump on the west side of the 13 rook and to the land of William Griffin thence easterly four chains and fifty three links thence along the stone wall sixteen Chains and thirty links to the end of the Stone wall thence three chains and fifty eight links South wa stake and stones thence easterly ten chains and twenty two links to the road aforesaid and a stake and stones thence with said road on the west side thereof sisteen chain and forty links to the place of beginning. Containing within said bounds seventy one acres two roods and twelve rods of land.

Together with all and singular the tenements hereditaments and appurtenances there unto belonging or in anywise appertaining

185 \_ 148

John 1). Mills signed as Witness.

Nehemiah 13rown and Abby Tane 13rown acknowledged the sale 5 October 1854 before John W. Milk, County Judge.

"at 20 minutes past 1 0'clk. P. M." by Rob. 12. Oakley, Clk.

Nathaniel 13 rown comes, leaves by the same record.

### Griffen - 13 rown House

In the Colonial era William Griffen owned two farms in Scaredale. His lands located from "The Crossway" South along the Old White Plains Road to the so-called "Banker Farm" which adjoined the manuaroneck Line.

Partial Records only trace acquisition, include

Calels Heathcote

10

John Mhoads

22 July "sundry "one ackers

1710 just service" of land" £ . . 5

Caleb Heathcote

10

. "onathan Milk

4 May

1716 63 acres

£ - 117

Monathan mills

10

13 enjamin Griffin

8 Oct.

1726 £40 10th 18 acres "turf and twigg" conveyance

£ - 145

13 enjamin Griffen

10

William Griffen

10ated 1 ,1May 1731

proved

18 acres

N.Y.C.

Will 11 = 129

John Rodes

Isaac Rhodes

to

William Griffon

9 May

14 June 1731

1748 \$ 150 50 acres

G - 430

"part of that one hundred accers which t bought of caleb Hethcot, Esqr."

Griffen - Brown Chain William Griffen Name inscribed on manor map of 1774 7in 130x 318 William Griffen Leah Griffen 16 May 1790 Wated 18 April 1791 Will A. 233 Proved William Griffen William Griffen, Tr. pated 16 may 1790 will A. 233 18 April 1791 Proved William Griffen, Tr. + Wife Priscilla Samuel Titus 54. 1.39 £ 26 Finne 1795 £ 889 15 sh 9 pance 71.2.12 W 284 - 47 Daniel Merritt 10 Nathaniel 13rown 54.1.39 E 7 12gc. 1795 \$ 800 moiety 71.2.12 W 54.1.39 € 9 June 1799 £ 900 moiety 71.2.12 W Recited , reviewed in Deed given in 1854 285 -148

Nathaniel Brown

40

Anna 13rown

5 June 1840 vared 30 Jan. 1845 proved

Will C. 41

Nathaniel Brown

Nehamiah Brown, ar

Dated 5 June 18 40 Proved 30 Man. 1845 Effective 2 Oct. 1854

Will C - 41

Nehemiah 13rown

4 wife Abby

ciames Baxter

6 Oct.

1854 \$ 12 000

54. 1. 39 E 71.2.12 W 285 . 148

James 13 axter

+ Wife Catharine

13 enjamin Archer

1 April

1859 \$12 600

54.1.34 €

71.2.12 17 403 - 402

On Map 1867

1872 reach Grove Farm

13 enjamun Archer

Heirs

Robert C. Archer

+ wife mary

13 enjamin H. Archer

+ Wife Ella

Emily Britt

+ Umband Gilbert 13ritt

Fordham Archer

+ Wije Émma

Eliza Archer

Widow

40

William H. Archer

19 May

1876 5 5 000

54.1.39 €

71.2.12 W 916 - 202

13enjamin Archer Yeirs

Susan Jane Strang

† Unsband James 13. Strang
John Cromwell Archer

+ wife mary frances

40

William H. Archer

19 1404

1876 \$ 1 000

54.1.39€

71.2.12 W 416 - 234

William H. Archer

+ wife martha

to

12 avid 13 eastie

1 muly

1878 4 6 834

3 64 £ 41 93 W 453 - 72

Frank 13 eattie

Heirs of 12 avid 18 eattle

10

martha E. Lejurgy

20 April

1405

3.64 R

41.92 W 1704-331

martha E. Lefurgy Holly Hill, Florida

ra

Mildred Callahan

28 Nov.

1944 5 10

no acres

bounds only 4215- 306

mildred Callahan

10

13arbara S. Marks

25 Jan.

1946

2 acres 4336 - 406

```
Lowis Charles Popham
               11 April
                                 12 1200.
                                    1899
                 Annie Tohnson Floming
               18 July
             1833 1906
Married 3 Manuary 1855
 Emma Atkinson Popham m. Cornelius Berrien Fish 19 March
26 Oct.
                 18 feb.
                                                     1879
     1855
                    1932
  Laura (herbrooke 170 pham
21 June
 Mice Haliburton Popham
                              m. John Sedgwick
                                                  12 April
14 Aug. 6 Nov.
                                                     1887
                     1442
 Annie Fleming Vopham
                              unmarried
26 feb. 20 Tan.
 Alexander Fleming Popham
                              m. Victoria Whitney
                                                  19 April
14 Fuly 1 May *
                                                     1892
                   1433
 Tiane Hill Popham
               1 April
29 March
 George Gordon Popham
9 July
                    1873
     1870
 Ernest Schmidt Popham
24 May
           26 Oct.
                             m. frederick Henry Gunning 11 Tan.
  Louise Clement Popham
4 March
                28 Tan.
                                                     1899
                    1961
     1875
 Robert Clement Popham
2 Feb.
```

burial date - st. Tames the hess

# 13 wgess in 1855



Valeria 12ean 13urgess and 12aughter Fanny



The Burgess Farmhouse

southwesterly corner thereof by land of John Alstyne formerly of Joshua Underhill and the road leading from White Plains to New York and running easterly along said Alstyne's land as the fence now stands to the southeast corner thereof thence northerly along land now or late of Lewis G. Morris but formerly belonging to Thomas I. Cornell

as the fence now stands to the northeast corner thereof being the south east corner of land formarly of Samuel Fisher but now of John and Jesse Fisher thence westerly a straight line along said Fishers land as the fence now stands to the before mentioned road and thence southerly along the said road to the place of beginning."

"13 equining at the southwesterly corner thereof, by land formerly of 13 enjamin underhill now of Joshua Underhill and the road leading from White Plains to New York and running easterly along the said Underhills land as the fence now stands to the southeast corner thereof thence northerly along land now of Thomas Cornell but formerly belonging partly to Benjamin underhill and partly to ferrix Cornell as the fence now stands to the northeast corner thereof being the southwest corner of land formerly of Samuel Fisher but now of John Fisher and Jesse fisher. thence westerly a straight line along said fishers land as the fence now stands to the before mentioned road to the place of beginning." 174 - 345

Francis Wealth

4 Wise Emeline
Valeria 13urgess

2 April
1855 5 \$ \$ 500 64 acres 298 ~ 164



The "13 urgess" House traces its history to two of the early owners.
The original long narrow house built from native trees by Jonathan Waring, Carpenter, dates to 1795.
13 enjamin Maitland added the South wingin 1815.

NEW YORK AND HA	RLEM RAILROAD COMPANY.
Commutation No. 180	New York, Och 3 1 185
Passage in any of the Passenger	Dollars in full for the privilege of a S Trains of the Taw North & Harlem Hailroad Comp
stopping at the Station in the To and betweey that Station and Th of Nov 185) to the	iest day of Jely 1858
TO EXPIRE NOV. 1, 1855. W-YORK AND HABLEM RAIL-ROAD OO. COMMUTATION No. 20	individual, personally, it not being fassforable under any circumstances. It is early, above menthoned: and gives me exemption from the governal rules and recovery of goods, express matter, &c., other than ordinary personal baggage of common is in consequence of the inability of the above-named person to use it. Common them to the Conductors in the curr, whenever required, and surrender is expired; and no notice to entitle the holder of any ticket to its renoval at the the day it expires, or any new ticket will be charged the highest price for each
LEO, TONY SEST in dig of the Parriage Trains storying the United States and processing Section and the States of States States Section and the States	LES, 7HIS FAIVILORS WILL BE LIABLE TO FORTETERS, AND THE PERSON THESE BY, to alter the time of their arrival and departure at all stations, whenever the of the cars as they may think advisable, without returning any perion of the
Will Bounder -	Tress

Commutation Tickets used by George Burgess

```
John Fisher
     William Fuher
15 April
     1784 & 135
                    40 acres
                                 16 . 226
     William Lisher
     Tonathan Waring
               + Wife Elizabeth
30 12ec.
     1791 & 86 40 acres mig 10 - 509
     Jonathan Waring
               + Wife flizabeth
     13 onjamin Maitland
1802 < 3 250 52 acres 72 - 39
    13 enjamin Maitland
               + wife Mary
    William Maitland
         sum of -
3 Oct.
     1836 tawful money 52 acres 72 - 43
     William Maitland
               + Wife sally
     13 aniel Valentine
10 May
    1848 $ 3 500 60 acres 123 - 389
     paniel Valentine
               + Wife Rebecca
     Kennetta f. flammer
24 Oct.
                        byestimate
    1850 5 5 000 64 acres 153 - 230
    John A. Flammer
               + Wife Henrietta
```

654

1851 5 7 000 64 acres 174-348

Francis Health

10 Oct.

Burgess Family memoirs relate that George Burgess made his first voyage to America in 1844 and that upon return he met and married Valeria Dean. They came to New York in 1850.

Credited with soventy five crossings of the Atlantic George Burgess, linen merchant from Dundee, scotland established his business in New York. Listed in the New York City Directory

his bu	sines	in New York. histed	in the New York	City Directory
1851	52		62 17ina	32 Wost 13
1852	53	merchant	62+64 Pine	32 West 17
1853	54	merchant	62+64 12ine	32 Wort 17
1854	5.5	merchant	621 64 Pina	32 West 17
1856		merchant	62 Pine	32 Wort 17
1857		merchant		32 West 17
1858		merchant	60 Broadway	32 West 17
1859	60	importer	58 13 arclay	Scarsdale
1860	61	importer	58 Barclay	Westchester
1861	62	importer	53 Munray	Scarsdale
1863		importer	53 Murray	(caridale
1863	64	importer	53 Murray	Scarsdale
1864	65	importer	53 murray	136 second Ave.
1865	66	linens	53 Murray	136 Second Ave.
1866	67	George Burgess & Co.	53 Murray	136 Second Ave.
1868		George Burgess & Co.	53 Murray	136 Second Ave.
1869		George Burgess & Co.	42 Park Place	136 second Ave.
			+ 47 Barclay	
1870		George 13 urgess & Co.	41 Worth	Scaredale
1871		GEORGE BURGESS & CO.	41 Worth	Scarsdale
1871	72	GEORGE BURGESS & CO.	41 Worth	Westchester
1812	73	George Burgess & Co.	135 риана	Scaridate
1873	74	tinens	135 Duane	Scarsdale
1874	75	importer	135 Duane	Scarsdalo
1876	77	importor	135 Duane	Scarsdale
1877	78	importer	135 Duane	(car dale
1878	79	linens	23 Thomas	Scaredale
1879	80	linens	68 Thomas	Scarsdale
1880	81	importer	68 Thomas	Scarsdale
1881	82	importer	68 тиотах	Scaredale

Among Burgess family keepsakes is a Skeetch made by William Bailey Lang to allay Jeans about damage to Burgess property during a destructive storm.



An accompanying letter dated July 24, 1878 Signed W. Bailey Lang is addressed George Burgess, Esq., New York City.

"Last sunday we had an awful storm here, and as you may hear of it without particulars, I will tell you something about it.

134 the enclosed rough sketch you will see that a large elm was blown upon your house. It was removed to day, and does not seem to have done much damage to the house—several chimneys are demolished and your tall chimney entirely gone—
The injury to your buildings is not too great and the repairs will not, I think cost over \$100

- but the top of your treex is very great.

Your man tells me that 60 appletrees are destroyed being nearly all old ones - a large elm --
20 inches in diameter was broken off --
like a pipe stem!

A large willow shading your small barn --
many of your largest, finest trees are destroyed, some showing --- circular roots 15 to 20 feet diameter, among them that beautiful and largest elm within your fence ---

The damage to your trees is greater than anywhere else.

Hail stones accompanied the storm as big as horse chestnuts — --- you will not be in need of fire wood for the next ten years."

Allan M. Butler writing of Scarsdale in T. Thomas Scharf "History of Westchester County" describes that storm which Struck in 1878 on Sunday Tuly 20.

"tasting hardly over four or five minutes --The path of the storm lay almost directly
from west to east, and although the houses
in its track escaped --- many beautiful and
valuable fruit and shade trees were laid low.

The seene --- was almost indescribable,
the sky being a dark leaden hue,
the atmosphere thick with torrents of rain and hail,
and in the midst of this huge trees recling and
swirling round in the furious wind
and then falling with a terrific crash of boughs,
while in all directions were slying fragments
of light timber and indeed of anything
that lay in the storm's track.

On the "Fox ineadow" farm alone over five hundred trees were destroyed ---

The storm ceased about as suddenly as it had begun, and in a few minutes the afternoon sun shone gloriously upon the dripping and tangled masses of debris that lay scattered everywhere in the path of the storm."

Vol. I - p. 683



The oldest part of the house is identified by the shadow of the post.

The door by the porch windows opens to the old kitchen.

The other door opens to the Maitland room.

The groom waiting to take passengers to the train for New York tied the horse to two posts so he could not eat lawn grass.



The gate and stone sence retain the look of farm years. Through the gate is the old lane.

when Mr. and Mrs. Thomas F. 13 urgess wished more house room on the advice of their architect the original structures were kept intact. They built an addition to the North.

Preserved unchanged is the house built by Fonathan Waring.



The Hall seen through the front door shows the original back door and portrays the width of that first narrow house.

The old front door key is still in use.

The low wall chest is beautifully carved with cherubs, fantastic animals and flower motifs. It was bought in Venice for the Crane family by an artist agent who shopped for museums.



The Partor of the original house has a low, beam ceiling and extremely wide mantel with a side cupboard.

Noteworthy furnishings

the Oriental rug

the Chippendale chair brought from Europe by George Burgess the sireplace equipment




The Dining Room floor clants. Its solid Oak boards are wide. Hand - wrought nails show on the hand - hewn cerling beams. The door from the Hall is weighted and closes itself.



The Maitland 1<sup>2</sup>arlor With

Above the high mantel hange a portrait of Henry Burgess, father of George Burgess, grandfather of Thomas Foljambe Burgess.



Mrs. Thomas & 13 urgess nee Laura Vernon Crane



Portraits

col. Alexander Baxter Crane

Mr. Alexander Baxter Crane

by S. Seymour Thomas

The Clock made in England, 1724,

Stood in the Justinian Palace in Venice

many years. It plays a tune on the hour.

Two tunes are by Handel and

one is by George Farquhar.

The same year, 1863, the same day, June 4, and with the same witnesses, L.A. Lockwood and 12. G. Croslay, George 13urgess and Valeria 13urgess signed their last will and Testament.

George Burgess devised and bequeathed his Estate, real and personal, to his wife and her heirs and named her sole Executrix.

Will 138, 136

Valeria 13 urgess gave and devised to her dear husband George 13 urgess

"the use and during his natural life of all the real Estate of which I may die soized --- and upon his death the same in fee absolute unto my children"

Will 43 - 591

ownership prior to Tonathan Waring belonged to unknowns. Land Records do not list Tonathan Waring as Grantee, Mortgage 12eeds continue the chain.

Mortgage Deeds in particular relate information, contain clues regarding the Burgess and the Underhill Farm adjoining not found elsewhere.

The mortgage given to William Fisher by Jonathan Waring and his Wife Rizabeth on next to the last day of 1791 describes the mortgaged premises

"13EGINNING at the couthwest corner by the Road and the land of 13enjamin underhill, from thence easterly by said underhills land untill it meeks the other tract of said Underhills land (of late the property of 13enjamin Griffen) from thence northerly by said underhills land to the land of John Fisher (the present grantor) from thence westerly by said Eishers land to the aforesaid road, from thence southerly by said road to the place of beginning. Containing forty acres."

Mtg 10 - 509

The description repeats exactly bounds from the weed given William Fisher by his Father 15 April 1789. Therein follows "TOGETHER with all the buildings, fences, trees, underwoods, commons and common of pasture, ways, water courses, profits, commodities, advantages, hereditaments and appurtenances whatsoever --
16 \_ 226

Likewise in the Mortgage Deed given by William Fisher and Charity his Wife 25 July 1789 the same bounds are followed "TOGETHER with all and singular the houses, outhouses, edifices, buildings, fences, trees, woods, underwoods, commons and common of pasture, ways, paths, waters, water courses, profits, commodities, advantages, hereditaments and appurtenances whatsoever \_\_\_\_"

Mtg 10 - 330

unrecorded, too, is the purchase of twelve additional acres which Tonathan Waring sold. The plot is established, identified in mortgage Records.

William Fisher

of Greenburgh + Wife Charity Suxannah 13e Lancey

of town of York

29 May

1792 £ 20

12 acres

174.29 June

Mtg E - 68

William Likher

of Greenburgh + Wife Charity

Thomas Carson

of town of scarsdale

28 June

1792 2 33

12 acres

mtg £ - 87

#### Identical the bounds

"All that messuage tenement and piece of land, situate, lying and being in the town of SCARSBALE, purchased by the said William Fisher, of Samuel Fisher, and martha, his wife, and bounded on the west by the road or highway leading from White 1° lains to Kings bridge on the south by the land of Jonathan Waring, and on the east by the land of 13 enjamin Underhill and ferris Cornell and to run a straight line from said Underhill's and Cornell's lands to the before mentioned road being of equal distance from said Waring's line at each end and so that it will include twelve acres neither more nor less."

mtq £ \_ 68

mig £ . 87

The twelve acrex "lately conveyed" to William Fixher was part of 39 acres sold to samuel Fixher by John Fixher for & 270 on 23 May 1792.

The bounds

North John Fisher

kast Benjamin Underhill

and

Ferris Cornell

South Sonathan Waring West 120ad or highway

895 - 361

Puzzling, unsolved in purchase records the jump from 52 acres to 64. Unexplained save to say the exact same bounds that twice conveyed "52 acres more or less"

are quoted precisely word for word, declared "64 acres more or less"

in a Mortgage 190ed given by William Maitland and his Wife Sarah 10 July 1846.

Mtg 80 . 80

Augmented, the same repeats interspersed with updating by William Maitland in 1848 when he sold the farm as 60 acres.

încreafter 64 acres by estimate became an accepted 64 acres.

## Allan Sheppard Campbell

Margaret Gertrude Popham
28 March
1829 1892
Married 13 January 1857

Allan 120uqlax campbell
8 March 11 May
1860 1862
1862
1861 28 March
1861 1862

<sup>\*</sup> burial dates. St. James the Loss

Samuel 13. Cornell and Martha (Bonnett) Hatfield Married 8 July 1820

Arthur 20 May 27 Mair.
1821 1868

Elixa 12 Sept. 6 Jan.
1823 1910

Hannah 12 Oct. 29 July
1826 1892

m. Montgomery Rosell
22 May 1862

Rachel T. 1829 Samuel 13. Cornell 1782 - 1856 2. Aug. 22 June

The lands ferris Cornell conveyed to his sons in 1791 were held jointly during, throughout his lifetime.

The fortnight following proving the will of ferric Cornell dates title to his son Samuel, Samuel B. He acquired the undivided two third part.

Thomas I. Cornell
of Scaredale
to
Samuel Cornell
of Scaredale

1816 \$1. 102 acres

102 acres
N Noah Tompkins
E Road White Plains
to Mamaroneck
(13enjamin Cornell
W New Rochelle Line

11.2.16

A Thomas Cornell

Thomas Cornell

Tohn Peter Delancey

1 Benjamin Cornell

White Plains

to Mamaroneck 7 - 85 ak (Barker) Bonnett

martha Bonnett dau, of John + Hannah (Barker) Bonnett 20 Sept. 15 Nov. widow of John Hatfield 1787 1857 (Daniel Gilbert Thomas Thomas)

667

famuel Youngs master in Chancery

to

Samuel Cornell

+ Wife Martha

26 Oct.

1836 \$4800 114 acres

N 12ichard Palmer

E Highway

William mead

W Vavid 13 onnett Michael Mc Keel Robert Haviland

N Isaac second

£ James Van Wert

S William Mead
Thomas Ketchum

W Highway

79 - 376

Frayed and of repeated inheritance loosed hold on that parcel lying hast of the Road, the plot first mentioned in the Will of Toseph Cornell.

Arthur, Éliza, Hannah and Rebecca É the Children of Samuel 13., as his heirs released the Hacres 2 roods 16 rods to Hiram 13 enedict for 5 800.

18 July 1791 Vs.

N late Thomas Cornell now I. Spacords

E not given

5 13 enjamin Cornell

W 12oad

28 January 1858

N Isaac second

£ James Van Wart

inomas Ketchum William Mead

W Highway

68.162

390 - 182

Containing within said bounds after deducting therefrom the Highway laid out through the same about Ten Acres of Land, be the same more or less."

668

Arthur Cornell and Eliza, Hannah and Rachel £.
received title to the mortgaged lands from John R. Hayward
28 January 1858.

mig 139=105

meg 194-409

For < 437 Hannah Rosell and Husband 20 October 1862 signed a quit claim to Arthur Cornell, Eliza and Rachel É.

487. 96

In 1869 Éliza Cornell, Rachel É. Cornell, Hannah Rosell and Montgomery Rosell sold 102 acres to Nathan Howard Fir. of New York City for \$17000 on 1 December.

733.342

Nearly a decade later, 4 Tanuary 1879, the 102 acres were sold again - resold by Eliza Cornell and Rachel E. Cornell for s 13 000. The Deed granting the Cornell Farm to Elias Barnes and Samuel F. Barnes of White Plains recounts the missing story.

"Excepting and reserving nevertheless out of the said premises all that strip or piece of land conveyed by Nathan Howard is and Francis This wife to the southern Westchester Bail Boad Company by need bearing date the first day of November and Recorded in Westchester County Registers Office in Liber 814 of Conveyances page 14 on the tenth day of itly 1872.

Being the same premises conveyed by Gerard M. Stevens Referee to the parties of the first part hereto by need bearing date November 9th 1874."

959-203

## Isaac , secor

Legacies and bequests in the Will of Isaac Secor dated 8 October 1856 disclose many a change in the record of his Family line since the signing of the Deed that conveyed Secor property in 1816 to Noah Tompkins.

Trace secon gives to children of Half-Sisters

Margaret Washburn (100 Susannah Washburn 100

13rother Noah 300 Sister Anner Washburn 500 bed + bedding Sister Phebe Van Schoonhaven 200

3 children of Skiter
10 eborah Tompkins

500

sister

Ann secon "And unto her I surther give and bequeath my horse and waggon, and all my other moveable property, and household goods, and furniture, except my bedstead,

which bedstoad I give unto my niece Mary Fiane secor and I further give and bequeath to my said niece Mary Fane secon, the sum of fifty dollars

Will 38 - 267

Isaac socor provides for reversion of property belonging to his deceased Wife and her share of her father's estate upon receipt given by her brother 13 enjamin Wright and heirs of her brother Tohn Wright, deceased.

The residue of his own estate is to be shared equally by his brother Noah, his sisters and children of his sisters.

Isaac secon names Ann socon Executrix and Elijah Tompkins his brother-in-law Executor.

Thereafter he bequeaths & 200 to the Children of Sarah Pine and & 200 to the Children of Mary Ann Washburn.

10 March 1857 Elijah Tompkins appeared at Court and presented the Will signed by Isaac Secor 8 October 1856. Withers affirmed the signing 20 April 1857 and the Will was accepted for probate.

# Recollections of Rowsley

nowsley, the very name sings, still sings a story out of the past.

The lay begins afar with recount of scattered bits garnered by William Bailey Lang on travels abroad.

On his return from Europe, Lang, an iron merchant, residing at 1.38 West 2.3 Street in the City of New York established a country seat in Scarsdale.

Title to 34 60 acres, a part of Parcel No.11 on the Manor Map of 1774 known as the Upland Farm was acquired 24 may 1858 in the name of Susan H. Lang. John Jacob Brake of Harrison and Mary E. his Wife conveyed the plot for 5 6 797.

386 - 392

Tune 9, 1858 William 13 ailey Lang began to transform the woodland setting of rolling farm land to country estate. Atop a knoll near a great oak he built the house he had envisioned, planned amid old world castled estates and museum treasures. Wowsley, the name he bestowed, kept in memory a certain manor House whose charm had captured his fancy.

A sketch made by Lang pictures Rowsley in its heyday party gay. The dwelling so alluving and particularly distinctive with mansard roof is dramatized by the towering oak.





At the highway imposing gates marked driveways of the estate.

Nowsley took on splendor, splendor that reflected grandour that traced to European influence.

In softened light from stained glass windows the entrance hall became medieval. Its walls hung with tapestries and oil paintings and adorned with arms and armor affected illusion.

The large sireplace in a wall alcove was set with tiles, with tiles, which picture tiles - seventy-nine in number.

A carved marble mantel piece decorated the fireplace in the small diving room.

The Carriage House designed with mansard roof matches the fashion style of the great house.

Susan Hawes Lang graced Rowsley so shortly, but a scant few years. She died in 1864. Her Will, proved 29 Time, made effective her words dated Valentines Day, 1855, soon after moving from Boston to New York.

"I give devise and bequeath to my dear husband William Bailey Lang all my estate real and personal of what ever it may consist and wherever it may be situated."

Will 48 . 2

(oon after the death of his Wife William Bailey Lang told part of his land the section on the East to their daughter maria 13. Whealer, the Wife of George M. Wheeler.

On 1 August 1864 he granted 21% acres for \$ 9 720.

Written in the Church Records of St. Fames the Loss is sacred testimony of deep devotion.

"The Land Memorial Chapel was completed in 1865 being erected by Win Bailey Lang, Esq. in memory of his wife susannah who died May 12, 1864."

Fortorn with change the 1870 Census the listing for Rowsley complete with only William 13. Lang, daughter fannie and two servants.

Singled out from eighty-one official entries, two.

Special because they imply a certain solace lent by the families of the older daughters.

A record with date 1864-65 shows change of address from New York City to scarsdale for Adams 13 ailey and Wife Caroline.

Listed in the Scarsdale count for 1870 the 12 ailey household numbers three children - two sons and a daughter, six servants, two gardners and a coachman.



Caroline Walter Bailey Wife of Adams Bailey

George M. Wheeler and Wife Maria 13. moved from 114 East 21 Street to Scarsdale in 1869 and lived next door to Nowsley. There were eight wheeler children - a son and seven daughters. The employed household comprised ix identified as a nurse and five servants.

me years brighten somewhat.

In 1872 Lang added a North addition to Rowsley, the Library at the end of the long hall - the Chuny Room so called. The large room is said to be a reproduction of a panelled room of the Hotel du Cluny in Paris.

The following year Frances Gore Lang became the bride of Edwin 3. Dunning, 31: The record of the marriage ceremony performed June 12, 1873 by the Rev. Philip Brooks of St. James the Less bears the signatures W. Bailey Lang and George M. Wheeler, witnesses.

2 march 1874 William Bailey Lang conveyed Rowsley to his daughter Frances Gove Dunning. The consideration quoted "One Wollar" with mention of natural love and affection.

by his Hurricane missive to George Burgess. That he lived at Rowsley is confirmed in the 1880 Census. Therein he is enumerated, father-in-law, member of Edward T. Dunning, Tr. household. Of singular interest, the entry William Bailey Dunning, grandson, age 6. His birth year corresponds to the year Lang conveyed Rowsley.



Tragedy made historic the Lang drawing of (t. Tiames the Less — historic within Lang's lifetime. Lost—save for his sketch the first edifice. That Chapel proffered in 1864 lay among ruins, destroyed when flames swept through the Church on Palm Sunday 1882.

Page One, column seven, of The Evering Post July 30, 1887

reported the "Death of William Bailey Lang"

"William Bailey Lang died yesterday at his home in Scardale, aged eighty-seven years. He was well known in the iron trade in this city, having been virtually the life-long agent of the Lowmoor Iron Company, and for Clarks Camman & Co., of Sheffield, England. His office was at the corner of Cliff and Beekman Streets, and afterwards at No.50 Beekman Street. He retired from that business on April 15, 1886.

Mr. Lang was a prominent iron merchant in 130ston nearly fifty years ago, when he came to this city. Afterwards he established the firm of William Bailey Lang & Co., his partners being his sons in law George M. Wheeler and Adams Bailey. The firm did a very successful business as agents and importers. Mr. Lang's partners died some time ago. In 1877 missortune overtook Mr. Lang and he made an assignment. Some of the oldest and most prominent men in the iron trade this morning spoke in terms of the highest praise of Mr. Lang's honorable record for fair dealing and uprightness. He had lived at scarsdale for many years, but he had a town house in Eighteenth street. He was a native of this country, but in consequence of his personal appearance, and perhaps, the fact of his representing English houses, he was frequently taken for an Englishman by the people whom he met in business or otherwise. He had been a widower for many years. Some daughters survive him. He will be buried at scarkdale, along side his wife."

Sunday editions of the New York Herald and the New-York waily Tribune carried abridged articles.
Obituary accounts and announcement of burial service the last sunday of July at four o'clock at st. James the Less. The tombstone record in the Churchyard finalized william Bailey Lang 130rn June 30, 1801 vied July 29, 1887 (usannah Hawes, Wife of William Bailey Lang 130rn 5th January 1803 vied May 8th 1864

New York	city Directories carry th	ie story, rep	eat in brief.	Review therein
	LANG WILLIAM BAILEY			way h 13oston
1854.55	LANG WILLIAM BAILEY	agent	sy cliff	n 46 w 23
	LANG W. 13. 8 CO.	com. mer.	s4 cuff	
1856	Lang William 13.	iron	s4 cuiff	h 96 W 23
	Lang William 13. Lang W. 13ailey & Co.	iron iron	en crift	
1857	Lang W. Bailey & co.	iron	sy cliff	u 96 W 23
1859-60	Lang William 13. Lang W. Bailey & Co.	mer:	en crift	n 96 w 23
	Lang W. Bailey & Co.	uardware	.54 Ciff	
1860-61	Lang William 13. Lang W. 13ailoy & Co.	iron	en crift	n 138 W 23
	Lang W. Bailey & Co.	merc.	इस टार्नेरे	
1861-62	Lang William 13ailey Lang W.13ailey & Co.	iron	en crift	h 138 W 23
	Lang W. Bailey & Co.	merc.	sa crift	
186.3	Lang William Bailey Lang W.Bailey & Co.	mer:	en crift	H 138W 23
	Lang W. Bailey & Co.	iron	24 टार्गेरे	
1863-64	Lang William Bailey Lang W.Bailey & Co.	mer.	su chiff	n scarsdale
	Lang W. Bailey & Co.	iron	54 cliff	
1864-65	Lang William 13.	iron	२4 crift २4 crift	h (caredala
	Lang W. Bailey & Co.	iron	24 crift	
1865-66	Lang William 13.	iron	54 criff	h Va.
	Lang W. 13 ailey & Co.	iron	54 cliff	
1866-67	kang William Bailey Lang W.Bailey & Co.	mer.	54 criff	n (caredale
	Lang W. 13 ailou & Co.	mer.	रम दार्गेरे	
1868	Lang William Bailey Lang W.Bailey & Co.	iron	રત crift રત crift	n searsdale
	Lang W. Bailey & Co.	iron	54 criff	
1869	Lang William Bailey	iron	24 crift	h scarsdala
	Lang William Bailey Lang W. Bailey & Co.	iron	स्म टार्गेरे	

1870	Lang	William Bailey W. 13ailey & Co.	iron	54 criff	h (caridale
	Lang	12. 13 ailey & co.	Mon	54 cijj	
1871	Lang	William Bailey	won	su cliff	h (caridale
	Lang	William Bailey W.Bailey &co	iron	en crift en criff	
		7			
1872	Lang	William Bailey	iron	en crift	h scarsdale
	Lang	William 13ailey W.13ailey&Co.	won	sy crift	
1872-73	Lang	William 13.	iron	54 chiff	h scarsdale
	Lang	William B. W. Bailey Eco.	iron	en crift	•
	- 11				
1873.74	Lang	William Bailey	iron	su cuff	h Scarsdale
	Lang	William Bailey W. Bailey & Co.	iron	su criff	·
1874-75	Lang	William Bailey	iron	54 cliff	h 110 £ 18
	Lang	William Bailey W. Bailey &co.	iron	en criff	
	100				
1875-76	hang	William Bailey	iron	.54 chiff	h seargdale
	Lang	William Bailey & Co	iron.	en crift	
1876-77	Lang	William Bailey Lowmoor Iron Co.	agent	54 criff	h (caridale
		Lowmoor Iron Co.			
1877-78	Lang	William Bailey	agent	80 Beekman	h (car(dale
		Lowmoor Iron Co.			
	Lang	W. Lang & Co.	iron	24 crift	
1878-79	Lang	W. Bailey	iron	50 Beekman	h scardale
1879-80	Lang	w. Bailey	iron	50 Beekman	h Scaridate
1880-81	Lanq	w. 13ailoy	iron	50 Boekman	h scaredale
1881-82	Lang	W. 13 ailey	iron	50 Beekman	h scarsdale
1882-83	Lang	W. Bailey	iron	50 13eekman	
1883-84	hanq	W. Bailey	iron	50 Beekman	

1884_85	Lang W.1	3ailey	iron	50	13eekman	h	110 £ 18
1885-86	Lang W. 1	Bailey	iron	,50	13eekman	h	110£ 18
1856	Wheeler	George M.	iron	54	crift	и	13oston
1857	wheeler	George M.	won	54	criff	h	Boston
1859-60	Wheeler	George M.	iron	54	criff	h	114 £ 21
1860-61	Wheeler	George m.	nardware	54	criff	n	114 £ 21
1861-62	Wheeler	George M.	iron	54	cuiff	n	114元 21
1863	Wheeler	George M.	mer	54	crift	h	114 £ 21
1863-64	Bailey	Adams	mer	54	cuiff	H	51 £ 29
	Wheeler	George M.	iron	54	cuiff	h	114 £ 21
1864-65	13 ailey	Adams	iron	54	cuff	h	51 £ 29
	Wheeler	George M.	iron	54	cuff	H	114 £ 21
1865-66	Bailey	Adams	iron	54	ciff	n	scaredale
	Wheeler	George M.	iron	54	criff	h	114 E 21
1866-67	13 ailey	Adams	iron	54	criff	h	scarsdale
	Wheeler	George M.	mer	54	criff	H	114 £ 21
1868	Bailey	Adams	iron	54	cuiff	n	seardale
	wheeler	George M.	iron	54	criff	h	114 £ 21
1864	13 ailey	Adams	iron	54	criff	h	scarsdale
	Wheeler	George M.	iron	54	cliff	h	scaredale
1870	13 ailey	Adams	iron	54	cuff	n	scandale
	Wheeler	George M.	iron	54	cuiff	h	scarsdale
1871	13alley	Adams	iron	54	cuff	h	Scardala
	Wheeler	George M.	iron	54	criff	54	Scarsdale
1872	13ailey	Adams	iron	54	cuiff	H	scarsdale
	Whoeler	George M.	iron		crift		Scarsdale
1872-73	Whaeler	George M.	iron	54			Scarsdale
1873-74	Wheeler	George M.	ron	54	crift	h	scaridale
1874_75	Wheeler	George M.	iron	54	cuff	H	Scarsdale
1875-76	Wheeler	George M.	iron	54	criff	h	(caridale
1876-77	Wheeler	George M.	iron	54	criff	h	scarsdale
1877-78	Wheeler	George M.	iron	.54	criff	*	scarsdale
1878-79	Wheeler	George M.	iron	61	Cedar	h	scarsdale
1879-80	Whoeler	George M.	steel	64	Cedar	u	scarsdale
1880-81	Wheeler	George M.	steel	35	13'way	h	scare dale

Five days after the death of William Bailey Lang Frances Gore 19 unning sold Rowsley, sold to Eugene Kelly then owner of the 21 acre parcel of the original estate.

ma chain of ownership after title passed from the lang family is characterized by short tenure, increased valuation and then diminishing landed area.

> frances G. 10 wining Rugene Kelly 1887 4 15 000 16 114 acres Rugene Kelly Darius G. Crosby 1887 \$ 17 500 16 114 acres 1121 - 112 Darius G. Crosby Marian Schramme

1892 One Dollar 16 114 acres 1267- 415

Marian Schramme

Marie Olsrey 27 10ec.

1894 < 30 000 16 114 acres 1.378 - 409

reanne V.O. Mc Kune + Others

under Will of Marie Obry,

deceased 10

Henry Zuckerman

28 Dec.

1922 555 000 3.912 acres 2351 - 259 Henry Zuckerman

+ Wije Annie G.

charles F. Quincy

18 Aug. 1925 : 10 12arcel # 8

Etta M. I. Quincy

The Scarsdale Woman's Club

30 10ec.

1927 i 10 Release of Dowersele. 277

charles F. Quincy

The scarsdale Womans club

1928 184 250 varcel # 8

2818 - 280

2601 - 244

Thus after forly years of shifting fortune Rowsley created from dreams, was saved by dream.

Restored, remodeled, anlarged in strict keeping with its architectural style by The Scarsdale Woman's Club the mansion was endowed with newdignity, security, honor.

The new role stirs awareness of the heritage to which Rowsley itself holds claim that relates to the land on which it stands.

sold by Indian sachems to Caleb Heathcote it was among his holdings elevated to Manor status - he its first and only Lord. After his death the land was held by his heirs. With partition of remaining undivided lands in 1774 as part of Parcel No. 11 it fell to Anne 10e Lancey.

John Peter De Lancey inherited the 135 acres from his Mother along with other scardale lands. 134 terms of his Will made 28 Francary 1823, proved March 26, 1828, the tenant farm in possession of Tames Angevine was bequeathed to his daughter Elizabeth Caroline.



Karidale Woman's Club 37 13rake Road

is entitled to dream be it of its past, of its future.

## Barry farm

Two photographs made years ago by Mr. Stephen L. Angell transform a walk along Popham Road.



Orchard Barry Farm

View from Window 128 Brambach



Corn Field Barry Farm

View Southeast from Corner of Popham Road and Church Lane

kands held in memory as the Barry farm

Land bordering on the South returns in glimpses 19 Century years. Popham Road reverts as then designated "the New 12 and leading from the Public Road to White Plains to the Scarsdale Depot".

Again on recall is November first 1858 the day Algernon S. Jarvis, New York merchant, conveyed 67 acres for \$ 20000 to 13 ridget 13 arry, Wife of John 13 arry, 13 wilder.

395 - 417

The plot comprised parcels heretofore conveyed to said Farvis by Roswell Mills and Wife Mary December 7, 1850 and by William H. Popham and Wife Sarah H. April 1, 1851.

A purchase mortgage for \$ 3 000 signed by 13 ridget 13 any and John 13 arry was held by Algerian S. Jarvis.

Miq 250. 200 Checkered fortune lays claim to interim years between Cudner - Crane ownership of the tract.

vate	Grantor	Grantee	Acres	Amount	Liber
16,7me 1829	Elijah Cudner 4 Wije Esther	Richard M. Popham Allan Mac Donald	140	default	36.247
1 May 1830	Richard M. Popham Allan Mac Donald	Tompking	140	3 000	38.264
1 May 1832	Tokeph Warren	Francis Losee	85 ectimate	1500	46. 83
13 Sept. 1841	Francis Losee	Caleb Hyatt	49-1.20	2 204.68	44.429
	Francis Losee	Roswell Mills			
10 Sept. 1844	caleb Hyatt 4 Wije Sarah	William H.Popham	7	400	138.455
1 7 une 1850	caleb Hyatt + Wise Sarah	William H. Popham	20.2.25	1657.50	149- 46
7 19ec. 1850	Roswell mills 4 Wise Mary	Algernon Carvis	about 80	7700	155.326
9 Dec.	Caleb Hyatt	William H. Popham	20	2 200	153.448
1 April 1851	William H. Popham 4 Wife Sarah H.	Algernonstarvis	1.1	1470	167. 463
1 April 1851	Algemon C. Jarvic	William H. Popham	10.3.13	1252.81	170- 43
		694			

684

The Barry - Tarvis Mortgage of 1858 was cancelled 20 April 1860 to the satisfaction of Mary Egan, assignee.

Satisfied, but its shadow never left the land. The story of the Barry farm is contained in Mortgage Libers.

13ridget 13arry, 13ridget 7.13arry, deviced the farm to her children in her last Will and Testament which long after is declared recorded in the Register's Office 24 October 1883.

In 1867, March 18, John Barry as Executor and three of the children Ann Eliza, worothea and Thomas J. mortgaged the premises for \$2000, penal sum \$4000. The debt to John N. Turner was paid 28 march 1873.

MIA 410 - 59

Another Mortgage was secured by the farm. Ann Eliza Barry, Norothea Barry, Thomas, 7.13 arry, Mary F. Barry and William A. 13 arry - all unmarried, signed 1 November 1883 for 5.5000, penal sum \$ 10000. The obligation to Executors of Anne Tennings was discharged 19 Tanuary 1889.

Mig 801 . 50

Discharged by another Mortgage.

Tanuary 5, 1889 Ann E. Barry and Others Signed a Mortgage

for < 7000, penal sum < 14000, signed to Alexander B. Crane.

Mia 908. 72

The mortgage 12eed of 5 May 1891 acknowledges that the five 13 arry heirs are justly indebted to Alexander 13. Crane for 5.5000 due 5 May 1894.

mtq 982 - 208

for <8000 on 16 june 1894 the same Mortgagors declare owing & 7000 and < 5000 and sign to Alexander 13. Crane right to sell, to enter and take possession, and have power to pay taxes.

Mtq 1077. 321

At a special Term of the supreme Court held at the court House in White Mains 18 september 1897 sale of the mortgaged premises was ordered. Pursuant to the judgment at public auction 14 February 1898 the premises were struck off to Alexander 13. Crane for s 20 000 that being the highest sum bidden. The 13eed of Conveyance signed by Henry T. Dykman as 12e ferree bears the date 17 February 1898.

13 march 1906 Alexander B. Crane and Laura C. his wife sold a small parcel a West portion of the Barry farm 6 992 acres to The Lockwood Collegiate School for \$20976.

1741 - 220

A new juture awaited the remaining acres soon to be developed as Crane-Berkley.

In remembrance 13 arry 18 ood named for the family runs through neighboring land - land once Cudner, but never 18 arry.

Highway alteration in 1879 required .66 acro of 13 arry farm land and left a fragment fact between the old and new roads.

24 August 1899 Alexander 13. Crane and Wife Laura C. sold "that certain piece or parcel of land part of the 13 arry farm."

10 Oliver A. Hyatt for 5 700.

Highlights from the 12eed describe the plotos surveyed by Oliver A. Hyatt — 200 acre.

"Beginning on the Easterly side of the road known as the Old white Plains Post Road improvement --- 1 feet coutherly from ... the line between Elenor M. Ford and Oliver A. Hyatt --westerly across the Old White Plains Post Road interrected by the easterly line of said road --southerly on a curve to the right along the Fasterly side of the Old White Vlains Road Improvement --- where the tasterly line of said road intersects the westerly line of the Old White Plains Post Road --- along the westerly line 162% feet thence North 27° 34' East 82% feet thence North 23°55' £ast 708 feet thence North 8010' tast still along the westerly line ... 85,0 feet to the place of beginning "

Popham's Mill


The inscription on the 1851 Map of Scardale traces to the Will of the Honorable Richard Morris

"Item the farm in scardale on which I now live and that part of my farm in Greenburgh which lays to the eastward of the road or highway which herein before made an eastern boundary to the farm olevised to my son Robert together with the milk and all the other Buildings thereon with the privileges and appurtenences to the said lands belonging. I give device and bequeath to my son in law William Pophem and many his wife (subject Neverthéless to the incumbrance of a certain lease for the said lands milk and tremises from me to samuel Couldin of the Town of Scarsdale lawaring Date the fifteenth day of December Instant for the Term of five years to be completed from and after the first day of Tanuary next) to have and to hold the same (subject as aforesaid) unto them their heirs and assigns forever



Insert from 1851 Map

All vertiger of the old mill destroyed by fire disappeared with construction of the Bronx River Parkway and the bridge carrying the road aeross the river.



Follow-up records of the Old farm of 13enjamin Cornell sold in 1833 trace its fate.

#### William 13. Mead 94.1.6

William 13. Mead					
+ Wife Sophia					
Charles A. Purdy	11 Mar	94 3	500	65 - 202	2
Elijah E. Purdy	1836				
Charles A. Purdy Elijah F. Purdy					
Tohn 12. Farrington	1 April 1852	94 44	000	181 - 467	
John R. Farrington					
+ Wife Hannah		4			
William Archer	15 April 1857	94 \$ 13	000	630 - 139	•
William Archer					
t wife farah. Ann					
Hiram K. 13 and dict	2 April 1880	74 41000 8	880	477. 317	7
William Archer					
10		./a			
Thomas 16. Morrell	1 April 1885	20 950 4	000	1059 - 448	3
Thomas H. Morrell					
to	0 1				
Thomas Horton	3.Sept 1887	-	\$ 1.	1120 - 297	7

Follow up records of the New Farm of 13 enjamin Cornell sold in 1833 trace its fate.

Thomas Ketchum
119.1.23

Sarah A. Morrell Wife of William Morrell Phebe S. Ketcham Doreas S. Ketcham Mary E. Ketcham

£lijah rompking 12 April 119.1.23 12 000 405.358

Elijah Tompking William Morrell

12 April 119. 1.23 12 000 405 - 433 1859 1/2

Toroph C. Morrell

30 Sept. undivided 4 000 999 - 285 1881 /3 part

Sarah A. Morrell Mary Anna Morrell Toseph C. Morrell Thomas 16. Morrell

23 Tan. 55 \$ 1. 1055 - 415

Mary Anna Morrell Moceph C. Morrell

23 Jan. 60 1. 1055 - 416 1885 Northof 120ad

Thomas K. Morrell Toseph C. Morrell

27 Tan. 120 \$ 4 000 1055 - 418

Follow-up records of the estate of John Morrell include the "Banker Farm" owned by Benjamin Cornell and sold in 1833.

### John Morrell 87.3.7

"The Homestead Farm" "The 13 anker Farm" "The Old Place" of which Tohn Morrell of Mamaroneck died «eixed were all eventually conveyed to his son John Morrell by other Heirs.

Franklin ? Morrell	1	88	
† Wije Eleanor	13 au	nker	
John Morrell	21,7une 4 1852 Old	43 3 000 Place	203 - 10
John Morrell			
	6	47	
William Morrell	3 May & 1855 13as	ast 4747 uker	302. 89
Nohn morrell	2	33	
Tana Purdy	3 May W	est < 4 400	302 - 91
Daniel Morrell	1855 13au	lest \$4400 akar	
William Morrell			
+ Wije Sarah Ann			
David S. 13 urtis			
+ Wife Anna			
many morrell	8	30	
widow of	Hom	vertead	
widow of Nieholas Morrell	4	10	
paniel morrell	Ban	ıkar	
John Morrell	7 June 4	13 116 000	351 - 175
·	1856 old	Place	
William Purdy			
John Morrell	. 10ec. Q	uit ( 1.	351 - 187
•	1856 Cla	im	
Franklin M. Purdy			
by Special Guardian			
Trace Purdy			
John Morrell	Giran. Rel	eare \$ 2 400	351 - 183
	1857		

690

Robert N. Morrell Emma Morrell by Special Guardian Mociah T. mitchell 80 \$ 1700 351 - 174 John Morrell 21 aan. 80 43 1857 John morrell 83 \$5000 351 - 321 Daniel Griffin 6 fels. 1857 John morrell 47 \$ 4747 355 \_ 308 William Morrell 14 Feb. 1857 John morrell Annie Burtis 14 Feb. 80 \$ 4 000 902 - 71 Wife of 12 avid 13 wris 1857 Homestead William Morrell + Wife Sarah Ann 47 34300 405 - 371 John Morrell 1 April 1859

Thomas I. Cornell and Amy Fisher

11. 11. 1803

Richard Mary Antoinette Philips

Anne 12 aniel Griffin

Exther fisher 1808 1812

1812 d. young Amy

Thomas I. Cornell and Guilelma Wood

, mary wood Allen Rosella

Charles Elizabeth Underhill

Phebe Paniel Hunter

Henry Rachel (Tompking) Cornell , mary Field

Thomas K. Cornell 1779 1859 16 April

On 5 February 1816 Thomas I. Cornell, son of Ferris, mortgaged 60 acres of land devised to him by his father to Sarah Cornell, Widow of Ferrix.

> N Tonathan Carpenter deceased

£ Road to mamaroneck Landing

( amuel Fisher Benjamin Maitland Benjamin Underhill

Benjamin Underhill land in possession of Elijah Angevine

mig Q - 131 For \$1350.50 on 2 October 1841 "nomas I. Cornell bought the land

13 enjamin Underhill purchased, 1799, from Executors of the Angevine \_ the Deed signed Joshua Underhill and Suxan underhill.

94 - 658

1841, October 22, he and Wife Gulyelma gave a Mortgage on that 32 acres 3 roods 14 rods to Effama Underhill for \$1000.

meg 66 - 179 Again, May first 1843 for \$500 Thomas I. Cornell of Scarsdale mortgaged to Isaac Barker of Yonkers 90 acres lying on the East side of mamaroneck Road.

Mtg 72 - 300

#### 1 April 1853

Thomas I. Cornell relinquished, sold all his scarsdale held lands.

He gave three 10ceds dividing his Estate and conveyed each separate parcel as being part of the farm formerly owned by Ferris Cornell.

Thomas I. Cornell

of scarsdale

William Foulke

of New York City

1 April

N Richard and Benedict Carpenter

Francis secor Thomas Horton

S lately of James Fenimore Cooper

W White Plains 12oad (so called)
to Mamaroneck

229 - 22

1. Sydia Suydam

of Pelham

1 April

N Richard and Benedict Carpenter

£ 120ad - White 12 lains to Mamaroneck

& Lowis G. Morris

W Richard and 13 enedict Carpenter

129 - 18

Lowis G. Morris

of White Plains

1 April

N 10. Sydiq Suydam

F Highway - White Plains to Mamaroneck

Tokn Angevine
Tames Hatfield

w lately of Toshua underhill 229-

# prake Road

A copy of the Notice of Application submitted by Elias G. Brake to the Commissioners of Highways was recorded by J. F. Palmer, Town Clark, Time 5, 1859.

percription of the proposed new road three rods wide begins "at or near the Northwest corner of lands now or late belonging to J.J. Drake situated on the White Plains Road nearly opposite to the Road leading to scarsdale Depot of the New York and Harlem Rail Road and running through the lane dividing the said Brakes Land from the Land of Mrs. Lang the wife of W. Baily Lang to the Land of Col. Lawis G. Morris, the true lines for the widening of the said Lane to be taken from either side as the Commissioners of Highways may elect and determine and notice is hereby further given that Twelve Freeholders of the said rown will meet at the 10 welling House of Elias G. 12 rake at 40'clock in the afternoon to examine the ground through which the said Highway is proposed to be laid wated Scaredale

13 May 1859 Élias G. 10 rake "

Flias G. 12 rake on 14 May 1859 posted notice of the application at the school House, at the depot of the N. Y. & H. 12ail Road, and at the building south of Nath! Smith's House - the three most public places in the rown.

The Twelve Freeholder, met and subscribed their names Wm. S. Popham F. H. Palmer Chas. W. Carmer A.I. Underhill Caleb Hyatt Wm. 1? Tompkins John C. Griffin Joseph C. Griffin Lawrence Dobbs William Cornell James F. Palmer Harvey 13aker

The commissioners likewise met at the home of Elias G. Wrake May 30, 1859 and ordered, determined and certified that a public Highway be laid out according to the survey made pursuant to the Application.

Substituting the name Underhill, either Benjamin or Toshua, for Alstyne puts historic meaning into the approved description.

"13 equining at a point in the lands of i.i. 12 rake on the east side of the Road, leading from White Plains to New York, one foot south of the south west corner of iohn Alstynes farm and the north side of the Road about to be described by survey thence south 81% one chain and ninety five links to a stake set one foot south of the southerly line of said Alstynes farm thence south of the southerly line of said Alstynes farm thence south of the southerly line of said Alstynes farm thence south of the southerly line of said Alstynes farm thence south of the southerly line and iwenty five links, thence south of the southerly line and iwenty five links to a stake

set on the westerly line of W. 13 aily Langs farm thence same course one chain and Eighty two links to a stake set in the land of said Lang thirty seven links north of Langs South 13 oundary line thence & 45° E one chain and thirty eight links to the South boundary line of said Langs farm thence (61/2° t along the foutherly line of said Langs farm two chains and Seventy seven links thence \ 66 1 t along the Land of said Lang seventeen chains and nine links to a stone set in the wall nineteen links west of a gate thance \ 62 12° E seven chains and nineteen links to a post marked in a board fence with off sets to said board fence as marked on Diagram which is hereto annexed, the said board fence is the south line of said Langs Farm and is to be the North line of the 12 and thence 536/2° £ through the land of said Lang one chain seventy five links to a stake standing on the land of said Lang forty Eight links north of said board fonce

which is the south line of said Langs Farm thence (51 1/2° E through the Land of said Lang one chain and seventy links to the sown of New Rochelle and the Land of Lowis G. Morris

the 120ad is staked out Three Rods in width on the south side of the above Described line and contains Three acres and Twelve hundredths of an acre of the Land of F.F. 12 rake and nineteen hundredths of an acre of the Land of W. 13 aily Lang, as will more fully appear by reference to the annexed map. 77

0. A. Weed Tacob Willets 13enedict Carpenter

Copy Recorded June 6 th 1859

Gershom 13. Weed, Peter Bates and S.A. Hammond as appointed Commissioners of Assessment viewed the premises, heard witnesses and assessed damages for laying out the Highway.

to i.i. wrake \$579.25 for land

158.06 deducted for new fence

222.66 rebuilding 94 4 rods

of stone wall

to wittiam 13. kang \$ 33.25 for land
64.43 rebuilding 28 35 rods
of fence

Copy Recorded
October 6 th 1859
Tax. F. Palmer
Town Clerk

This action occasioned a special Town Moeting to deliberate the expense of any suite which might be instituted for the purpose of competting the amount of damages to be paid by the Town.

Request Signatures November 10, 1859 Town Meeting November 21, 1859

Hiram Benedict
John 12. Farrington
W. Morrell
Elijah Tompkink
William Cornell
Bavid Underhill
George A. Willetk
Francik Secor
Benedict Carpenter
Arthur Cornell
Stephen Camcon
Richard Palmer
Jacob Willetk

13enediet Carpenter
13avid Underhill
Caleb Hyatt
George A. Willets
William Morrell
Charles Carpenter
Tonathan Carpenter
Tas. 12. Mc Cabe
Tacob Willets
Wm. 12. Tompkins
Tas. 4. Palmer
Tohn C. Griffin
Hiram 13enediet
H.14. 13enediet

voted in favor of the Resolution

Elias G. 12 rake

voted No

The decision of Judge Screngham dissolving an injunction to restrict the Commissioners from paying damages was eventually accepted.

Heirs and Next of Kin Will Richard Carpenter

First \* Executor to pay funeral expenses out of money belonging to my Estate

Second · Brother Elisha · family Bible or money to buy a new one Brother Joseph · family Bible or money to buy a new one Sister Hannah · pocket Bible presented to me by my friend John Pease or money to buy a new one

Niece Esther G. Carpenter ~ my sofa

Nephew Richard E. Carpenter - my silver watch

Third - Brother Elisha - no legacy from Estate (sufficient property)
if in need Executor to pay One hundred dollars from yearly
income on a reserved sum to revert to Executor
Nephews and Nieces - each a legacy of Five hundred dollars
Children of my brother Joseph

Jonathan

Children of sister Harmah

Rebecca Jane

Richard Elizabeth Stephen Henry

Children of Benedict

Fisher Richard E.
Charles Phebe Jane
Jonathan Benedict

Brother Benedict for carrying out conditions set forth.

Then I do hereby give, derise and bequeath to him and to his heirs and assigns forever the whole of my Estate..."

and I empower him to possess or sell and give conveyences

Benedict Carpenter - Sole Executor

22 of tenth month 18.57

Witnesses Flijah Tompkins

John Burling

Adaluse Burling

						-
1860						School
	olos Sex		Real 1	omonal		3
conjus	Age.	Occupation	žnate ž	state	130rn	3.
charles Wrede	45 M W	Gardener			Hanove	_
Julia	40 £ 12				Hanove	
Émily	16 # W				NY	
Charles	14 m 10				NY	*
Totephine	9 F W				NY	X
ano mc Gowan	52 M W	Morchant	2000	2500	NY	
Hunnah	48 £ W	•	42.000		HY	
Catherine	12 F W				NY	
George	6 M W				N Y	
nem dekerman	73 M W				MY	
Willet	16 'm w				NY	
mary	13 ¢ W				NY	
Apha Yerks	50 F W				NY	
Trace Murray	28 m w	Silvermith		100	NY	
Susan	18 F W			100	NY	
Susan	9 £ W			,,,,	NY	
Luzabeth	TEW				NY	
Isaac	5 pt 10				NY	
John Callan	30 m 10				AY	
Avis	28 F W				NY	
Tohn	Y M W				NY	
Tames	2 m 12				N 4	
tane	2 m w				NY	
Rob <sup>t</sup> Ogden	34 M W	Farm Laborer		100	NY	
Eliza	34 'F W			100	NY	
Dewitt	4 M W			100	NY	
Nath Leviness	TI M W				NY	
Francis Palmer	30 M 12	13roker	10000	5 000	NY	
Anna	50 F 10		100000000000000000000000000000000000000		14.42	
Marcia Talbot	40 # W				pd or	
Feremiah Shen	45 14 42	( ervant			Treland	
Reidget Donnelly	20 E W	cersant			Ireland	
many Smith	22 F W	corrant			Ireland	
Chas. Carmer	50 M W	Gentleman	20 000	.4 000	NY	
mary	40 £ W		Service Service		NY	
Pri curu	17 F W				N	
William	12 M W				NY	*
Henry	10 M W				NY	*
Robert	8 m w				NY	*
Elizabeth	6 × W				NY	*
Agnes	4 F W				NY	
Arthur	2 M W				NY	
Gertrude	IEW				#4	
Mary Kumen	40 F W	servant			<b>treland</b>	
mary Sullivan	19 F W	iorsant			ireland	
Ann Frynn	22 £ W	tersant		1	creland	
John Lynch	24 14 10	Coachman		2	<i>treland</i>	
•						

Augustus 13 leecker	48			marchant		5 000	MY	
Aletta	30						NY	
Cherbrook	8	M	w				MY	×
1ºierra	6	M	12				NY	×
Charles	4	M	14				NY	
Lawis Popham	25	m	447		10 000	2500	MY	
Anna		·E			, 0 000	2300	20 4	
žmina		=					27	
haura		2						
martha Conton	20			Serjant			スペ	
Cacelia	18		w	servant			NY	
arm ar Oleia	33		4.3	P.E. Cterquman			NY	
wm. w. Okin	32			riting distribution		2000	24	
Eua Eua		=					NY	
Richard		ju						
Emily	7	62	w				NY	
				4 mm a such				
Hugh McGehan	50			Servant			Treland	
Elizabeth Saxon	35	*	147	Cervant			Treland	
Mary 130Hovan	20	-	**	Cervant			Treland	
Sarah Hill	53	F	w		5 000	300	NY	
margaret	50	+	W				NY	
Robert		M		Teacher			14	
		-	100	Parish school			14 4	
India Cooley	20	7	w	corvant			ireland	
a stranka							-1	
James Blocker	26						NY	
Tana	23						MY	
13lanche		2					NY	
Blanche Hill	22						NY	
Bridget Hening	35	F	w	servane			Ireland	
Mary Gillsert	20	*	w				Treland	
Wm (. Popham	67	M	w	merchant	24 000	8 000	NY	
ano.	66				104 000	-	NY	
Sarah Bleecker	69	2	W				NY	
Allen S. Campbell	38	m	23	Clark	10 000	2000	NY	
Gertrude	30	=	w		1000		NY	
Douglas	- 4	+ ne	w				NY	
Jane Thompson	40	2	12	Nure			NY	
Isabella Tohuson	75			\$000.			NY	
Margaret Blank	25			Cersant			Ireland	
13eborah Wright	24			cervant			Ireland	
Christy Cruger	50			farm Laborer			Hanover	
Éliza		2	W	week to get of			- 4 - 4	_
Andrew Thompson	52		w	Farm Laborer				34.
Thos. English	30		w	farm Laborer			Ireland	
Coo Swinter				Gardener			England	
Geo. Quigly	61	· Mar	-	de come			Tretand	
Richard Taylor	-0	M	w	Farmer	17 000	1 000	NX	
A 4 m42 6								
Adeline	50	2					NY	
Adeline Hannah	26	2	W				NY	
Adeline Hannah Alexander	50 26 24	war	w	Carpenter			MY	
Adeline Hannah Alexander William	50 26 24 22	WWAR	100 100	Carpentor Farm <b>o</b> r			ると	
Adeline Hannah Alexander	50 26 24	3322	***				MY	

Nathamel Smith	34 m w	Farmer		2000	142
martha	26 £ W				NY
Adalina	9 5 W				NY
dunanita	6 F W				
Geo Levinocc	22 M W				NY
Ann Tackson	40 F W	cervant			NY
Chas 12ichards	50 m W	, Corolline			NY
	/				NY
Geo 13ungess	42 M 12	morehant		-	-
Valeria	41 2 10	, roc. create	50000	. 000	England
Francis	9 4 10				NY
Lucy	1 F W				NY
Alice					NY
idward					NY
Louise					NY
illen	1 F W				NY
	17 F W	cervant			NY
rimma Newman	52 F W				NY
marth mc Knight	65 M W	Farm Laborer			treland
AbbyHallock	40 F W	Nume			NY
		• •			
Fouth Fompkins	63 M W	Farmer	6 000	1 000	NY
	64 F W				
William	34 m w	Carpenter			4 7
neborah	25 F W	car period		200	44
					No A
43114	,M 12	farmlaborer			(
iliza	I W				Germany
Susan	3 F W				Ireland"
James Johnson	40 mw	F			NY
Murris Mc Car		tarm Laborer			Ireland
	26 M W	farm Laborer			Ireland

August Willis Mary Ann 120becca Tohn	25 K 23 25 K 25 K 25 K 25 K 25 K 25 K 25	Farm Laborer			Hanaver Hanaver NY NY
Wm H. Popham {arah }larriet mark Eliza William George Tohanna Dooky Tenessa Barry Hannah Carson	**************************************	Marchant  (Croant  (Croant  (Croant  (Croant	200000	100 000	NY NY NY NY NY NY Instand Ireland Ireland
Tlias G. Brake Catherine Mary Caroline Catherine Tohn Margaret Brown Margaret Shay May Kelly Susan Bater	12 32 32 31 32 32 33 34 34 34 34 34 34 34 34 34	Gardener servant servant hurce	20 000	3 000	NY NY NY NY NY France Treland Ireland Ireland NY

	200						
James Milk	40 M	w				Ireland	
Ann	29 €					44	
Thomas	11 M	w				NY	×
магч	8 2	w				N.A.	*
Tana	6 F	w				NY	*
wm 13. Lang	52 M	w	Merchant	25 000	10 000	Mass.	
Susan	51 F	w	•			mass.	
Frances	15 €	w				Mass.	×
Mary Alexander	40 F	w	Servant			Traland	
Mary Scanlon	28 F		(er)ant			Ireland	
Tho. McGenic	23 M	100	Gardener			Tretand	
Charles Morris	30 M	w	Farm Laborer			Ireland	
.Tano	31 2					Ireland	
George Wheeler	29 M	w	merchant	25 000	5 000	NY	
maria	18 €			1000112000	111111111111111111111111111111111111111	MY	
William						NY	
Mable	5 M	w				M m	
fanny						NY	
Anna	235	w				M ~?	
Elizabeth Me Mannis	28 F					treland	
mary whitey	35 €	w				Ireland	
Mary Tucker	20 €	12				Ireland	
illia Monahan	21 €	w				Ireland	
miles Walker	50 M	W				England	1
E. Land Dowd	44 m	w	Carpenter	5 000	1 000	Conn.	
Adaline	43 E	w	Car parame			NY	
Ceorge	20 m	w				NY	
12 avid	18 M	w				NY	
Eii	16 m	w				NY	
Esther	10 F					NY	×
Arabella	8 4					NY	×
Dinah Morgan	60 F					NY	~
Cornelia underhill	23 €	w				NY	
Amanda Thomas	11 4	13				NY	
John Barry	46 M	w	13 mider	25 000	5 000	Treland	
13ridget	44 7	23				Ireland	
Ann	20 €	w				NY	
Dorotha	18 F	w				NY	
Thomas	16 M					NY	×
William	13 M					NY	×
Mary	10 2					NY	×
Hannah Geary	47 £					Ereland	-
Hugo Simms		w	Clerk		500	NY	
hora	22 €					NY	
Ellen	4 4					MY	
Hollan	2.4	w				NY	
Charles	BM	w				NY	
michl Hickey	48 m	w	Farm Laborer		100	Iraland	
viella	45 F				20.0	Ireland	
ciamas	1 11	w				NY	
Arthur White	35 M	w	Compenser			NY	
micht Hickey	40 M		farm Laborer			NY	

Caleb Hyatt	70 .	u w	Farmer	15 000	5 000	MY	
Sarah	54 6	w				NY	
Elikha	24 ,	u w	Larmer			NY	
Oliver	22 1	u w	Farmer			MY	
Sarah	16 4	W				NY	
William	13 /	n w				NY	×
Augustus Hiliker	40 %	n w	Farmer		500	NY	
sarah	42 4					الم الم	
1 <sup>7</sup> hebe	13 4	W				NY	×
May	11 4					MY	*
Kliza	9 6	w				MY	*
Sarah	6 6	w				NY	*
Élmira	3 4	W				MY	
Mohn Ellik	40 #		Gardener			Englan	1
Harrist	33 4	- 1	G,Car Cr. 10				
Clara		w				tuglan	
Emily	3 4	w				MY	*
Mary	3	· w				NY	
witting	- "					,	
Andrew 0'13rien	35 1		farm Laborer	. 000		Tratano	i
Thos Wade	30 .	u w	Farm Laborer			Treland	1
matth Gilligan	20 %	n w	farm Laborer			Ireland	1
ino 0'13 rich	23 1	u w	farm Laborer			Tretand	i
Sam 13 equall	40 n	u w	farm Laborer			Treland	Ł
Bavid Kuary	55 M	u w				Treland	Ł
Tane makin	12 6					Ereland	L
may	9 4	W				Treland	Lx
Mary Bonnelly		· w				Treland	L
žuon .		w				Ireland	L
Mary Butter	40 F	W	Servant			Ireland	L
Colin Ridau	20 1	n w	Karm Laborer			Treland	L
Christopher space	18 M	1 14	farm Laborer			13 avari	a
ano me mann	25 1	1 W	farm Laborer			Ireland	L
Lawrence Dobbs	47 A	1 10	farmer			NY	
catherine	44 6	10				MY	
1°ater	23 p	1 12	Carpenter			NY	
Abraham	21 2	1 W	ciark			NY	
Hannah	14 C					NY	
Emma	16 €	w				NA	K
Gilbert	14 1					NY	×
Sarah	11 €					NY	×
Staphen	5 W	L W				NY	
Willia	2 in	e w				MY	
Charles 13utler	57 P	L W	Lawuer	100 000 5	000	MY	
Riza	57 E	12	Lawyer			NY	
Émily	20 €					NY	
Anna	17 £					NY	
Amy Kally	40 €		servant				
nacy he Nativ	40 ¢		servant			Ireland	
may me Nally 13 maget Rely	22 €		servant			Ireland	
Delia Brady	20 €	w	Servant			Treland	
			Kamara			NY	
wm Archor	50 N		Farmer		444	NY	
Harriet	42 £			12 500 1	300	NY	
Mane Williams	19 #						
Max. Fitzpatrick	19 N	- 14				treland	ı

Tesse fisher	61 M		Farmer	15 000	2 000	NY NY
many	48 F	**				, ,
Mames Lawrence	38 M	w	Farmer	3 000	500	カヤ
Sarah	38 €	w	~			44
Kusan	6 €	w				NY X
12ichard	4 11	w				NY
Framer Mack	37 M	w				Ireland
Mohn Scott	17 M	w				England
W <sup>IM</sup> 13 oda	26 M	10	Farm Laborer		100	NY
Tamer	31 4	w				MY
Mano	5 4					MY
India	3 4	W				44
Henry Valentina	26 m	12	Farm Laborer			NY
Ellen	27 '5	w				マイ
Caleb Valentine	71 M	w				NY
martha	69 E	w				MY
12 arius	23 M	w	farm haborer			NY
•						.1.4
Tames Mc Cabe	32 M		Farmer	22 000	15 000	NY
mary	60 F					NY NY
May	33 €					とく
12holse	31 4					NY
Euch	28 =		Standard standard			16.47
Cylvanus Valentine	19 M	**	Earm Laborer			NY
ino Quigly	10 M	w				
710caph Levinecc	46 M		Farmer	8 000	800	NY.
Phebe	40 F					NY
Charles	17 M	w				NY
mary	15 F					NY NY
Isaac	12 M	W				NY
Catherine	7 F	10				NY
Clarence Ida	2 2					NY
Noshua Bedell	32 M	w				NY
· ·	0.70					NY
wm ward	35 M		13 roker			2
India	29 4	w				-1 -1
Walworth Irving	9 M					NY X
margaret	60 F	w				NY
Mary	40 F	12				NY
Rosalie	58 €	W				スペ
Ellen Berry	18 F	w	<i>(ervant</i>			Ireland
Tino Cruines	26	2.7	Farm Laborer		100	western.
Llizabeth	26 M	w			100	bough
Thomas	285 FM	w				bough Ny
		10.25				•

wmfish		pe		Farmer	20 000	2000	NY	
Catherine	36	*	w				NY	
George	12	M	w				NY	×
William	11	M	w				NY	×
Catharine	9	2	w				NY	×
Cohus			w				NY	×
Cornelius	5	M	W				NY	×
mary		*					NY	~
Staphen		M					NY	
Catharine		*					NY	
mary Newel		=		Huric			England	
		2		Cook			NY	
Rebecca (mith		*		Laundross			NY	
Nancy Tones				Coachman			NY	
Floyd Thomas		ME		Wash Woman			NY	
Hannalı				wath woman				53.
Thornton	70	M	13	A			NY	*
Trace Merritt	38			farm Laborer			NY	
wm valoutine	20		13	farm Laborer			27	
Veter Coles	75	m	13	waiter			MY	
13. Carpenter	64	m	w	Farmer	13 000	5 000	NY	
Phelse	55					and day	NY	
Charles		m					NY	
Conathan	22						NY	
1ºhebe	15	2	w				NY	×
13 anodict		M					NY	×
	22	F	w				Ireland	•
mary kudly	21	104	2				NY	
The Maxfield	29	-	w				NY	
Henry Tucker	24		N				NY	
Amos Tones	~7							
Sino 12e Laney	40	M	w	farm Laborer			Ireland	
Catherine	36	*	w				Treland	
William		M					NY	x
Дин	4	=	w				NY	27
John							NY	
kliza	1	14	w				NY	
Patk Corroct	25	94	12	farm Laborer		100	Ireland	
Sarah	27						Ireland	
frank 13emis	26	m	w	farm Laborer			Ireland	
micht Hanon	22	M	10	farm Laborer			Ireland	
cino Langdon	50	m	W	Farm Laborer			Ireland	
Tho Blacke	32	M	42	Gardener		100	Scotland	
Sarah	20	2	14	9.50			scotland	
Mary		•	w				NY	
Ciames Mc Mahon		M		Farm Laborer				
		m	1.7	farmhaborer			Treland	
Thomas malone			12	farm Laborer			Treland	
Pat'k Keany			6.2				Ireland	
Ann Belevan		4	W	Korvant			NY	
Tiane	.5	-					læ. l	

Alex Bruen	50 M W	farmer	360000	90000	NY
Louisa	40 F W				NY
Augusta	9 F W				NY ×
Louise	7 F W				NY X
Alexander	.5 M W				NY
William	3 M W				NY
Adolph Viand	HO M W	Coachman			France
Adeliza	30 F W	Nume			France
Catherine Cook	HO F W	Cook			Ireland
Mary McCabe	40 F W	Laundress			Ireland
Francis 0'13 rien	20 M W	Farm Laborer			Ireland
Gedney Merritt	56 M W	Farmer		2000	NY
Sarah	46 F W				NY
wavid	75 M W				NY
THO Sweet	19 m w	farm Laborer			NY
Fackson Wright	30 M W	Farmar	16 000	2000	NY
Ann Seymour	19 F B	ervant			NY
John Robinson	30 M W	farm Laborer		600	Ireland
Mary	28 F W				Ireland
Tohn	7 M W				NY -
Thomas	5 m w				NYX
Jane -	I F W				NY
John frey	30 M W	farm Laborer			England
Patk Mackaroy	30 M W	farm Laborer			Invland
Chas. Louks	20 m W	farm Laborer			NY
Jomima Willek	68 £ W		14000	1 000	NY
Mary	45 £ W		2000	1 000	NY
Rliza	43 5 W			1 000	NY
Susan.	30 F W			, 000	NY
Mathan Spaulding	76 M W				44

ñacob Valentino Eliza	54 M W	Farmer		500	スペ
matilda Abrm Leviness	19 4 W	Farm Laborer			44
wm Hill Tohauna	35 M W 33 F W	Farm Laborer			England Treland
Francis Secor	44 in w	farmer	26000	5 000	NY
Sarah Chauncy	IS MW				マン マン
Llizabeth Secor	78 E W				NY
13ridgt 0°13rien Margaret 13rady	21 £ W	corrant corrant			Ireland Ireland
Mames Palmer	30 M W	Sarmor	8 000	2 000	NY
Esther Susan	18 F W				NY NY
Richard Louis Loutzil	36 M W	Farmer			NY Bararia

Arthur Cornell	31	14	w	Farmer	20 000	2 000	44	
Hectar	41	E	W				NY	
Žuža			w				NY	
Hannah			W				NY	
Rachel			w				NY	
steph Dichrow			w	Farm Laborer			NY	
Unoccupied								
			1.42					
steph sampson	64	M	w	Farmer	5000	1 500	NY	
Caroline			w				NY	
Nathan	25	M	w				NY	
Caroline			W				NY	
Louisa			w				NY	
Ann Eaton	46	=	13	Kervant			Treland	1
John miller	27	m	**	farm Laborer			MY	
Hiram 13 anedict	64	m	~	Farmer	11 000	1 500	NY	
Sane		=		7407754		1 200	NY	
Ann		=					NY	
Hiram			w				NY	
	75		**	e and abanes			NY	
as Harrison	35	m	13	farm Laborer				
con Williams	2.5	M	13	Farm Laborer			NY	
Sarah Purdy	15	#	13	Cervant			MY	
Robe Purdy	46	M	13		1 000	150	NY	
Lania	38	2	13			1.5	NY	
Ann		=	13				NY	*
rnebe		F	13				NY	×
Frances		F	13				NY	^
Either	2	*	13				NY	
4399 44			42	~ 1 -1- m			.1.41	
wm Purdy	50	in	13	Farm Laborer	800		NY	
Lanor	50	-	13				NY	
unoccupied								
Ino R. Farrington	60	101	w	Former			nd Y	
Hannah	54	'=	w				NY	
Luza		=					NY	
<i>žmeline</i>	22						NY	
cino Williams	14						NY	
Cohn Barnes	17	-	43	farm Laborer			Ireland	
Count 13th 1464	17		-	TATIL LLOUIS			LICKING	L
wm morrell	44			Farmer	10 000	1 800	NY	
Sarah	35		w				NY	
Thomas	22	M	w				NY	*
ramer	114	m					NY	×
may	6	2	w				NY	*
John	4	M	w				NY	
William	2_	M	W				NY	
Moseph	3	m					NY	
Etilale Cameline	4.4			Camaran	18000	2 000	NY	
Elijah Tompkins	67	24	42	Farmer	18000	2 000	NY	
Rlijah	24	in	w	farmer Farmer			NY	
Noah	25	and the	W	+41111				
Hannah			w			5 000	NY	
120katta Long	30	#	W	Servant			Scotlan	d.

Oliver Shoup	68 m u	farm Laborer			NY	
Harriet	45 £ w				NY	
Fias Folincon					NY	
	41 M W				NY	
Mary	5 M W				NY	
	2 = 4				NY	
Emily	2 3 F W				<b>ル</b> ヤ	
Amanda	7 .				W 1	
13 enj Archer	49 m w	Farmer	15 000	2 000	NY	
<i>žiiza</i>	HT E W	,			m'Y	
William	28 M W	7			NY	
Lucare	26 E W	•			NY	
Ciohn	24 M W				NY	
Robert	22 M W				NY	
The second secon	19 M W				NY	
13 enjamin	17 E W	,			NY	
Sarah	14 F 1				NY	
Mary					NY	
Fordham	12 M W					
Ann Secon	10 + w			6000	NY	
Jino Rogert	40 M W	farm Laborer			England	
margaret	36 £ W				Treland	
Tolut	3 M M				NY	
	2 14 14				NY	
Taines	2 M W				NY	
George	40 M W				Treland	
Isaac, me wonald					resure	
Topoph Griffin	54 m w	Physician	6 000	500	NY	
Richard "	20 m w				NY	
Sarah	22 F W	100			NY	
Ann Wright	52 F W	,			NY	
					1	
Sarah Brush	55 F W			1 000	いた	
Tane	25 F W				MY	
John Griffin	48 M W	Farmer	7 000	1.500	NY	
13eboráli	32 F W				NY	
Martha 13loomer	14 £ W				NY	×
AZ-16-15 AZ-1-101 AC	55 m w				NY	•
Rujus Raynolds	55 F W				NY	
Mary						
Sino Murphy	25 m w	farm kaborer			Rreland	
w <sup>m</sup> cornell	41 M W	Farmer	16 000	2 000	NY	
Elizabath	30 F w	The state of the s	100000000000000000000000000000000000000	100000000000000000000000000000000000000	NY	
William	14 M W				MY	×
Edwar	9 M M	,			NY	×
Frank	5 M W	,			NY	-
Frederick					NY	
	66 M W				NY	
Tho Theal		(00.000			•	
maria 13 www					treland	
mary Kily					troland	
ino Gallagher	20 M W				Treland	
Charles Heath	28 JM 13				NY	
Wm Smith	25 M 13					
Wm Smith Pavid Jones Thomas Rock	25 M 13 26 M 13 35 M W				NY Ireland	

iamer suiffen	39	M	13				MY
Menny	30	*	13				NY
John	6	,81	13				NY
William	4	194	13				NY
Tane	27	=	13				NY
Mary	. 1	4	13				NY
Oliver miller	62	me	13				NY
Harriet	45	3.	13				NY
David Underhill	62	M	12	farmer	20000	2000	NY
Sarah	60	*	w			100000	NY
Hannah	40	=	w				NY
Martha	38	+	W				NY
Mary	32		13				NY
Lither	18	8	W				NY
Backel	14		12				NY
Jino Anderson	24	m	13	Farm Laborer			NY
Randolp Tohnson	26	m	13	Farm Laborer			NY
Wm Purdy	12	194	13	77 600 777 600-			NY
www.areid			-				
Hannah Merritt		5	13				NY
Mary	30	4	13				N Y
John Whalen	30	-	13	farm Laborer			Ireland
larah	18		w	7 00. JJV B100 0 1 0 1			Ireland
•				A			
michl Roake	33	m	10	farm Laborer		250	Treland
Eliza	28	*	w				NY
Ellen	6	*					NY
India	4	+	W				NY
12 aniel	2.		12				NY
Ann	-5		w				NY
Geo Lawrence	25	m	10	Farmer		1 000	NY
Mary	25	2	12				MY
Mary	46	2	W				NY
Ida	-		w				MY
13 en Chaw	17	,m	w				NY
Johanna Tobin	20	F	W				Ireland
Chris Rouse	35	314					Baden
•		127					
Michel Gilooley	27		42	Day Laborer			Treland
13ridget	24	2	14				Ireland
Stephen	2	m	W				NY
Bridget	72	5	W				NY
19avid Timans	30	m	W	19 au Laborer			Ireland
John Rouse	.18	m	w	12ay Laborer			Hanover
Christiana	3.5	F	W				Hanover
India	4	=	W				NY
~acob	2	m	w				NY
2000	,	*	12				NY
iacob (tessin	28	m				c	onstainburgh
Tames miller	25		10			c	onclain burgh
*		7		40 1 4.44			
Wm Galloway	40	M	W	Daylaborer			Ireland
Анн	32	=	W				Tretand
Tane	4	=	W				NY
vennis Hays	26	in	W	pay Laborer			rreland

michl Barry	23	m	w
Bridget	19	*	12
Cacherine	4	F	W
Margaret	50	F	W

vay Laborer

Ireland
Ireland
NY
Ireland

Town of Caridale Concluded
The whole number of houses in this return is 651
I certify that the above returns was
well and truly made according to my oath of
office and instructions to the best of
my knowledge.

wm I Kunjefiel

T. C. Cmith

comme of 12 eeds

There is one blank page in this return which is numbered. This makes the whole number of pages 651 instead

Robert Clement Popham

1 Aug 29 March
1830 1911

Vatherine Terrill Meigs
24 June 13 June
1838 1916

Married 22 October 1861

Henry Meige Popham m. Mrs Georgia F. Meigs 6 April 9 (cept. 14 Aug. 1915 1862 1455 m. Rosina Newport William Sherbrooke Popham 30 April 16 Aug. 1892 1864 Laura S. Popham m. Courtney Hyde 30 Aug. 1866 Robert Clement Popham 4 march 1873 1868 unmarried Edward Morris Popham 1.3 Sept. 9 1000. 1902 1870 nn Elizabeth W. Curtis Charles Whitney Popham 20. Tune 1 April 1927 1876

Twists and turns of Saxton Woods Road as surveyed May 23, 1862 "Beginning at a stake on the fasterly side of the White Plains road on land of Hiram 13 enedict and running thence

	4		<b>J</b>			
	1	N	620	ĩ	415 feet	
	2	N	68°	£	459	
	3	N	55 °	£	117	
	4	N	480 48'	£	472	
	5	N	280 09'	£	81/2	
	6	N	260 29'	£	222	
	7	N	410 15'	£	41	
.5	8	N	240 45'	Ê	24534	
a	9	N	270	£	903/3	
x	10	N	38° 30'	Ē	157/6	
t	11	N	45 0 37'	£	127	
0	12	N	510 38'	E	190 to Willots + Purdy line	
n	1.3	134	center N 500	£	161/2	
	14	N	82° 30'	E	225/2	
12	15	N	86° 30'	E	55	
0	16	N	79 30'	E	7534	
0	17	N	710	E	11134	
d	18	N	75 "	E	172	
*	19	N	750 15	£	77/2	
	20	N	47 0 45	£	11/2 to a flat rock	
12	21	N	740	£	113	
0	22	N	770	£	125/2	
a	23	N	360	£	106	
d	24	N	770	をもる	127	
	2.5	N	540	£	76/2	
	26	N	37° 15'	£	271	
	27	N	90 301	£	64	
	28	N	20 30'	# #	182/2	
	29	N	20	£	6534	
	30	N	580	# # # #	161/4	
	31	N	870 15'	£	35%	
	32	N	800 30'	£	301/3	

To the Centre of the 13 ridge over the 13 ranch 13 rook (so called) The line thus described is the Southeasterly side of said Road from the 13 equining to Willets and Purdy's line and from thence to the Branch the centre line of this road said Road through and by the lands of Hiram Benedict, George Willets, Kobert Purdy." 712 E.G. Failer & Francis secon

28 February 1863

Hiram 13 enedict made request for alteration of the part of the highway through saxton's woods that runs past his house and through his lands. 134 his declaration the application was free of demand for compensation.

The Commissioners of Highways met and ordered the requested alteration be made.

"13equating at a point seven feet southerly from the southeasterly corner of the intersection of said highway with the aforesaid road leading to Mamaroneck, thence easterly about four hundred and fifteen feet in a straight line to a point four feet southerly from a rock in the southerly line of said highway (as it was before this alteration) thence easterly one hundred and thirty one feet to said highway, such line to be the southerly line of said highway and said highway to be two rods in width and no more." Subscribed the third day of March

13 onjamin Archer Commissioners Conathan G. Tompkins of Highways 13 onedict Carpenter of Scarsdale

26 March 1863

The commissioners met at the premises of George A. Willetts to deliberate alteration requested in the highway through his lands to be made at his expense and according to the survey the Commissioners had caused to be made.

"Beginning at a point on the easterly side of the mamaroneck road, distant three Rods and eight feet from the fence on the westerly side of said road adjoining the land of Tames & Palmer thence north 61. Degrees east passing seven links south of a large apple tree (as marked on diagram) four chains and forty four links to a stake, thence North forty six Degrees hast one chain and sixty links to the fence on the southerly side of the road leading to White Plains."

The order for alteration in the road "Commencing at the above named place of beginning thence south twenty five Degrees east along the Easterly side of the Mamaroneck road four chains and seventy five links to north post of a gate opposite the barn of Tames F. Palmer the aforesaid lines to be the southerly side of the road leading to White Plains said road to be of the Width of three rods, and the Easterly side of the Road leading to Mamaroneck." Subscribed the thirty first day of March 1863

13 enedict Carpenter \ Commissioners of 13 enjamin Archer | Highways of the Tonathan G. Tompkins ) Town of Scaredale

The record on file of the Highway as laid out 19 January 1842 is revived. Retold in 1863 description makes mention of early names George Wildey samuel Cornell Hiram 13 enedict Tacob Willetty Tonathan Purdy Caleb Purdy the land owners along the roadway.

Then minutely described in survey terms distances measured in chains and links are enlivened with rocks, stones, sonces, trees and houses.

The record concerns encroachments on portions of the highway - citer, specifically details, charts with exactitude infringement of fences and bars of George A. Willetts and fences of Robert Purdy.

> "Now therefore we the commissioners of Highways of the said Town of scarsdale (all three of us attending and acting in this matter) do hereby order the aforesaid fences be removed so that such highway may be of the breadth & width originally intended being two 12ods."

Tonathan G. Tompking of Highways of Staredale of the Town of Staredale Dated October 9th 1863 13 enjamin Archer feb. 13 th 1864

Westchester county, N.Y.

Necorded

Peter M. 130bbs Town CLK

The 50th Anniversary report of the Village of Scarsdale records 1964-65, 88.102 miles of Highways in Scarsdale and 17.504 miles of Sidewalks.

"Dear Annie"
Out of the Mail 13ag

A letter written by Lewis Charles Popham to his Wife has survived as a family keepsake.

NEW Gerk aug 21/62 My dear anno I ree a letter from you last night I am purry that you were so disaposited at not receiving a letter from mo in the 1 suf the mest. I have not bein to Scardalo Rue Runday, fatuo was down to day they are all very well, I will send Charlies trunk up this oftenown I hope it will arrive all of I have fent your dries and alice's harasolo also those jets gen wanter tibe fixen also the Children's book's, also sono litros + hipe, fu Charles. Inca a lette from Rob & Charlie to day they are coming home nixt werse. I hope Charlie Flemmy were out go before they come back . I am very mell modes I think Jano always will when I have plenty todo. Take good care of your Cold todo not growt in the Every ain . Ihrpe letter

12eparting from the personal the ending classes the letter as a memento of Civil War days.

"There was a great town meeting at scarsdale last Night. We have to jurnish 16 men.
The town of scarsdale pays a bounty of \$ 350 that is the town state + county all told.
Mc Grath gave \$ 500 13 much \$ 500 Lew Morris \$ 200 + W.H. Vopham \$ 250 + several others \$ 100 + 50 + 25 + 25 + 46 \* 2"

Courtesy of Stephen 13. Fish

The minutes of that Town Meeting filed at Village Hall read:

"meeting held to raise funds to fill the quota of scarsdale Aug. 19th 1862
to raise \$ 2 000

At a meeting of the Inhabitants of the Town of Scarsdale held at the School House in said Town on the 19th day of August 1862 To increase the bounties to Induce volenteers to Inlist The following Resolutions were passed

12exolved that the sum of Two Thousand Dollars be raised towards Paying the bounty for Twenty recruits to be Enlisted for the Town of Scarsdale to be joined to some regiment now forming in the County = The above sums inclusive of any sums subscribed at White 12 Lains 12 revious to this meeting.

Resolved that a bounty of one Hundred Dollars be paid to each person enlisting in the town of Scarsdale Previous to the 22 inst.

Revolved that William Cornell Wm. H. Fish and C.W. Carmer be a committee to Procure subscribers to raise the above amount.

Resolved that we adjourn

Wm. H. Popham Chairman Jas. F. Palmer Secretary

A call for a special meeting in september is signed

William Cornell
13enjamin Archar
Toceph Griffen
Hiram 13enedict
Tax. F. Valmer
George A. Willet

A.M. 13 men
Tackson Wright
F. A. Mc Grath
Tosse Fisher
Lawrence 130bbs
W. H. Popham
Stephen Samson

At that special Town Meeting 23 september 1862 "For the purpose of causing a tax to be levied and collected in said town to refund the moneys advanced by citizens thereof for the purpose of inducing volunteering"

those voting affirmative
G. A. Mc Grath
13en Archer
Tohn C. Griffen
O. A. Weed
12. H. W. Griffen
Toseph Griffen
Charles W. Carmer
Alexander Taylor
Nathaniel Leviness

Oliver A. Hyatt

Ti.k. Hilliker

Tohn Ellis

Wm. S. Popham

Wm. H. Popham

Charles Butler

Alexander M. Bruen

Augustus Hilliker

Peter M. Dobbs

Tohn C. Archer

those voting nay
William Morrell
Toseph Leviness

The resolution unanimously adopted "Resolved that the Supervisor of the town of Scarsdale we required to Apply to the legislature for the passage of an Act authorizing the levy of a tax on the town of Scarsdale for the amount of bounty money advanced to the volunteers representing the quota of said town required by the President of the United States."

A request for a special meeting in October is signed

william Cornell John C. Griffen Joseph Griffen Hiram Benedict Jac. F. Palmer George A. Willets A. M. 13 ruen 13 enjamin Archer Tesse Fisher O. A. Weed Caleb Hyatt Lawrence 13 obbs Tonathan H. Carpenter, Town clerk, records without naming "only one dissenting vote" at the meeting held 16 October 1862 for the purpose of refunding moneys advanced.

The Town Auditors
William Cornell, Fames 12. McCabe, Fames F. Palmer sign
"12elief of families of United States Volunteers"
in pursuance of Legislature of 21 March 1862

Mrs.	wreda	3	35	
	Ogden		35	
Mrs.	Fuller		35	
	Gorman		35	
	Odell		30	
Mrs.	carpenter		35	
	13 outon		15	
•		4	220	pated scarsdale Nov. 1 st 1862

The Resolution of 9 March 1863 filed 16 June 1863 by 12 eter m. 120blzs, Town clerk, regards the 5 2 000.

William Cornell	\$ 315	Charles Carpenter	;	50
William H. Popham		racols Q. Hileker	'1	25
Lewis G. Morris	200	John Ellis		2.5
Charles Butler	200	Caleb Hyart		25
William H.Fish	100	13 enjamin Archer		25
A. M. Bruen	100	iecce ficher		2.5
F. H. Mc Grath	100	Jackson Wright		25
Sames 10. Mc Cabe	100	(rephen (amson		25
William Cornell	100	Thomas Theall		25
		David Underhill		10
		siohn C. Griffan		5
		12. U. Griffen		.5
		witter millet		.5

minute of Advice

from a meating for sufferings held in New York on the 6th of 10 mo. 1862

"The meeting being introduced into a consideration of the war now devastating our country, felt that it would be right to transmit a minute to our Monthly Meeting encouraging them to a faithful maintenance of our discipline in relation to our well known principles and injunctions of the 1'rince of 1'eace, whom we projess to follow.

These times will prove our faith, and we ardently desire that triends every where may be enabled firmly and consistently to maintain it. 77

Samuel Willets, Clerk The story continues in the minutes of special Town Moetings.

3 12. M

7 (ept. 1863

"Resolved: That the Town Auditors of the Town of Scarsdale be authorized to borrow upon the credit of the Town the sum of 3 600 Dollars or so much thereof as may be necessary for the purpose of relieving the person that may be wrafted under the United States Conscription act in the following manner if such conscript so elects to enter the service of the United States to pay the sum of 300 Dollars to him or his family, is he does not so elect to enter such service and a substitute can be procured for not exceeding 300 bollars if such conscript does not elect to enter such service and then can no substitute be procured then to pay to the proper officer of the United (tates Government the sum of 300 Dollars in lieu of such services."

Tames & Palmer | Justices of the Peace

P. ju. 120bles Town Clerk

The next special meeting was hold 26 Franuary 1864.

"Resolved: that there be raised upon the credit
of the Town of Scarsdale, the sum of 3 200 120 lars
or so much thereof as may be necessary, for the purpose
of raising Volunteers to fill the quota of men
essigned to this Town for the next 12 rafe
if the Volunteers can be procured and
a draft should take place then to relieve the persons
12 rafted in such way as they can be relieved.

Resolved that a committee of three be appointed to carry the above resolution into effect such committee to consist of Francis Secor Wm H. Fish and Wm H. Archer

Resolved that the above amount be raised by a tax upon the 70wn in six equal installments to fall 12ue in the year of our Lord one thousand eight hundred and sixty (---) the interest to be raised annually and paid from the 12ate of the 12onds."

Names F. Palmer | Sustices
Wm. H. Fish | of the Peace

P. M. 120bbs Town Clerk

At the Special Town Meeting held at Scarsdale 22 February 1864 the following resolutions were adopted.

"Resolved: that there be raised upon the Credit of the Town of Scarsdale the sum of 4 000 Dollars or so much thereof as may be necessary for the purpose of raising Volunteers to fill the quota of men assigned to this Town for the next Draft

1 revolved: that there be a committee of three appointed to carry the above revolution into effect such committee to consist of Francis Secor Wm Hrish and Wm. H. Archer

Names f. Palmer )
Non M. Lich (Tustices
Tames 1). Mc cabe )
Of the Peace

12. M. Dobby Town Clerk

William Cornell and Sarah Theall

William Thomas Élizabeth Vail Kushmore

Édwin Theall Mary F. Robinson

William Cornell and Elizabeth Theall

Frank S. 1857

Frederic he 13run 1860 - 1895

Howard M. 1863 - 1880

Ella Louise 1863 William Cornell 1818 \_ 1891 30.9 1.8

1 April 1864 William Cornell and Elizabeth his Wife sold, signed away lands identified by the Cornell name from early Colonial years.

William H. Stiles

William H. Stiles of Flushing 1 April

1864 \$ 16 719.34 75 100 acres Scarzdale Mamaroneck New Hochelle bounds in links & chains only 525 - 282

Gilbert C. Halstod

of Flushing

1.April 1864 : 8 102.84 27 acres

and another piece in New Rochelle N. Tames M. Fuller

F-Stephen Griffen, deceased

1 Wand to Mamaroneck
 Wood – Mamaroneck
 White Plains

called Weaver Greet

Scarsdala 525 - 289

of the City of New York

1864 < 7 427.82 41 90 acres
N. S. S. Cornell

E-Stephen Griffen, deceased S-Iprook - road

W-120ad - Mamaronock to White Plains called Weaver Stroet

Scaredale 525 - 297

725

## Cornell Lands for a century and a half

cornell ~ until that first of April day in 1864 replaced the cornell family name with fuller, Halsted and Stiles and marked the ending of an era.

Gone ~ farmer and wagon to be remembered along with yeoman, or team and eart.

with changeover different the fate that befell each parcel, soon befell.

Gilbert C. Halsted and Wife Amanda 12. sold a strup 100 ft.x 459 ft. along the Halsted - Fuller boundary for \$ 200 on 1 August 1866 to James M. Fuller.

616-279

13 June 1868

Gilbert C. Hakted + Wife Amanda 12.

William H. Stiles

600

1/2 acres New Rochelle 88 acres New 12 ochelle 681. 294

\$18 000

9 158 acres scarsdale 681-287

James, M. Fuller

17 acres Scarsdate
10 15 acres New Rochelle
681.290

Tames in Fuller created his land into a country estate.

He writes in his Will dated 27 march 1885 "I give device and bequeath to my beloved wife Tane Augusta Fuller and to her heirs forever my homestead and buildings thereon situated in the town of Scarsdale ... and all the land connected and adjoining the same in the Towns of scarsdale manuaroneck and New 12 ochelle."

Deeds 1118 - 354

Carolina A. Rhodes bought the estate 18 march 1896 from the Executors of Jane A. Fuller, her Mother. The weed signed by 13 radford Rhodes, Zacariah 13 elcher + George R. Howe granted 113 81 acres for \$ 67 000.

1425 -

William H. Stiles subdivided his land for development and sale.

The far comer of scansdale cut by Griffin Avenue and Cornell Street took on a jigsaw pattern.

The Map in the Brainley Atlas for 1910 plots the story.



## Quaker Ridge Acres

The Farm on Weaver Street which Pavid Underhill bought in 1833 from the Widow and heir of Icaac Cornell was sold by him during the Civil War.

David Underhill

+ Wife Sarah Charles Carpenter

30 April

1864 5 9 500 94 acres

529- 172

N Toroph Carpenter Élijah Tompking

£ 13enjamin Archer Waniel Griffen John Griffen

Samuel S. Cornell

w Road Friends Meeting House 10 Benjamin Cornells now william morrells

Charles Carpenter

+ wife mary w.

William E. Iselin

12 Nov.

1890 \$ 20 000 94 acres

1217- 407

William L. Teelin

+ wife Mice

Antonia Treupel

10 June

1904 ( ) 94 acres

1682 - 450

Antonia Treupel

Samuel M. Garvis

21 Jan.

1905 ( 1

94 acres

1698. 179

The next year Samuel M. Tarvis bought additional acreage, land to the North long Carpenter that traces to William Griffen. William T. Patterson

10 (amuel M. Tarvis 1 Oct. 1906 5 100 15.725 acres 1974-327

Carpenter ties held but briefly after the death of Tonathan 7 August 1900. Vis Widow in accordance with terms of his Will signed her claim and right to the surviving children of Esther C. Pierce, deceased, sister of Tonathan. In acceptance of \$30,000 in lieu of Dower Phila Tane Carpenter, daughter of Viram and Tane 13 enedict, made 10 eclaration August 6, 1901.

August 7, 1901 she signed Release of Dower to Hannah T. Pierce, Joanna W. Purdy and Jonathan C. Pierce.

1587. 468

Hannah A. Pierce Aonathan C. Pierce Asannette 13. Pierce

Joanna W. Purdy

25 Sept.

901 < 14000 18 acres

1600. 198

Joanna W. Purdy

40

Thompson J. S. Flint Charles 13. Halsey

8 may

1906 ( 15725 15.725 aeres 1755 - 24

Thompson 3. S. Flint Charles 13. Halsey

William 7. Patterson

27 Sept.

1906 \$ 100 15.725 acres 1774.295

Samuel M. Farris

late of the Town of Scaridale
Trustees of
William Patterson

Milliam Patterson
Mugh S. Tarvis

10

Quaker Ridge Homes Inc.

30 Dec.

1925

108.7 acres 2644-72

Will of Caleb Hyatt

caleb Hyatt died July 28, 1864 aged 75 yrs. 2 mos. 2 da. as recorded on his tombstone.

The Fourth clause of his Will dated 30 April 1863 reads "I give and devise to my said wife sarah Hyatt the farm now owned by me, situated in the town of scarsdale aforesaid for and during the term of her natural life and from and after her decease I give and devise my said farms to my sons Oliver A. Hyatt and Elisha Hyatt and to my daughter sarah Hyatt to have and to hold the same to them their heirs and assigns forever as tenants in common share and share alike."

To his children he bequeathed his farm in New 12 ochelle adjoining land of Lewis G. Morris and containing about forty acres of land and also his house and lot in Greenburgh.

Oliver A. Hyatt and Elisha Hyatt are named Executors.
Will 48 - 97

## State of New-Pork, County of Westchester, ss. : I. George A. Millels of the town of Scauso ale in said County, Appraiser, duly appointed by the Surrogate of the said County of Westchester, do affirm and declare that I will truly, honestly and impartially appraise the personal property of Celle Deg att late of the said County of Westchester, deceased, which shall be for that purpose exhibited to me, to the best of my knowledge and of angula A. D. 1864, before me, Jeorge A. Willets Justil of the war State of Ach-Hork, County of Westchester, ss.: I, Elisha & Ferris of the town of White Places in said County, Appraiser, duly appointed by the Surrogate of the said County of Westchester, do Luca - and declare, that I will truly, honestly, and impartially appraise the personal property of Cellel County of Westchester, deceased, which shall be for that purpose exhibited to me, to the best of my knowledge and ability. of august \_\_\_\_ A. D. 1864, before me, Chil. Astil Pival Justice of the peace

A TRUE AND PERFECT INVENTORY of all the goods, chattles and credits which were late of the town of late of the Execut of the said deceased, with the aid, and in the presence of long of Westchester, later having been duly appointed and sworn appraisers; containing a full, just and true statement of all the personal property of the said deceased, which has come to the knowledge of the said later of the said deceased, and other circulating medium belonging to the said deceased, and of all just claims of said deceased, against said Execut of and of all bonds, mortgages, notes, and other securities, for the payment of money belonging to the

## ARTICLES INVENTORIED.

ARTION	11 13	1 14		
0 10	· .	-1-	amount houghluf &	8433.50
2 Sanels foul;	4.	50	3 Spellis Komedlis	3.00
18 Bulalsof			1 Sets double hamily	15.00
lemin lla-em)	10.	00	1 home Rales	15:00
5 Bull of Bull				10.00
wheat		00	1 Hanowy & Plans	
8 Bules of lige	12.		I leider Mills	10.00
6 Carles of Ningar	30.	00	1 Toles of Circu	188.00
9 Priss	80.	00	9 leaves	200.00
1 line	50.	00	2. ge arling heiping	40.00
Go Mowls	30.	00	5- Eline jais	3.00
1 ox bails	5:	00	• • • • • • • • • • • • • • • • • • • •	
2 Magnis	70.		113 ulli mold	. 28
I law ayor hamps	100.		Carlin Sowey	211
1 Sleigh	5=		danning Sante)	246.00
2 lerow Barg Brakes			Many in Maleta.	
and 8 Jules &	57	00	and Livelling hours,	90.00
4 Ox chains son bule	6.		S	1765-88
amount canied up		-	armand carried down	
	,,,,			
Commission of the Characterists				

The following articles are exempt from appraisement, to remain in the possession of Sarah kly alto the widow of the testator, pursuant to the Statute:

Spinning Wheels, Weaving Looms, Stoves, One Fami y Bible, Family Pictures, Library Books, Sheep, their Flecces, Yarn and Cloth, One Cow; .

One Table, Six Chairs, Six Plates, One Sugar Dish, Two Swine, and pork of such Necessary Wearing Apparel, Beds,

Bedsteads and Bedding;

Cooking Utensiis, Family Clothing, Clothes of the Widow, Ornaments of the Widow, One Tea Pot. Six Knives and Forks. Six Spoons, Six Teacups and Saucers, Oue Milk Pot.

In addition to the within enumerated articles exempt from appraisal, the appraisers in the exercise of their discretion, pursuant to the Statute, set apart the following articles of necessary household furniture, and other personal property, for the use of the widow and minor children of the testator, the same not exceeding in value one hundred and fifty dollars

	DOLLARS	CENTS.	dingitany		\$ 131	
1 Sofa	25:	00	L' Lunly	3		50
Ichen Eland	3.	00	1 Hag		18:	Contract of the
2 Talles	6.	00	3 axes		2	00
Carpetion Parlos	15:	00		8	150.	00.
1 Lorlein, Slap	4.	00		1		
4 Mooden chair	8:	00				
10 Myands Lugarin Cull	5.	co				
1 Maria Standon Killing						
and Bord }	3.	00			100	
Mordenchai ; in Miller	7.	00				
13 Ruch Bollend chairs		co				
2 Mordin Rocking "	3.	00				
50 gards Ray Carpel,	30.	00				
adilina Time	-2	50				
1 cheny stand		00				
30 mill Pans	4:	10	5,0			
<del></del>	2.	-				
1 Chum	1.	50				
Lot gerodine.	10-	00				
to the ingoft and	10-	64				
	131.	50				
D						

Dated this Record day of September - 186%.

George Allillett Elisha Polisher.

Samuel 54 Stephon 13 enjamin 2 Richard

Samuel S. Cornell and Hannah Carpenter 20 Tanuary 1820

Nabecca

12ichard C. 12nebe Susan Mott

Élizaboth Peter J. Boyd

Stephon 3. Caroline Samson

Henry G. Karriet Robertson Samuel S. Cornell 1796 - 1867

As the youngest son of stephen and Margaret (Haviland) Cornell Samuel S. Cornell inherited "the Remainder part" of the stephen Cornell Farm. He gave a Mortgage on land in scardale.

Samuel S. Cornell to William H. Cornell

Hannah T. Cornell

1818 \$ 1050 50 acres

N John Cornell

tohn cornell Stephen Griffen

William H. Cornell
W Highway New Rochelle
to White Plains

mig 5 - 191

The estate of samuel s. Cornall when sold in 1871 comprised 101707 acres situated in scarsdale and New Rochelle. The bounds of that 50 acres in scarsdale

N Charles Carpenter
Charles Carpenter
Sohn C. Griffin
Sames M. Rullar

W Highway formerly called Weaver Street now known as Lincoln Avenue

13y terms of the Will

of
Samuel S. Cornell

dated proved

24 June 11 Sept.

1867

Hannah Cornell

13 part of extate

all household surniture

Richard C. Cornell
"the lot of land known as
the carmel Farm
which I purchased
of Jacob Willits "

Stephen F. Cornell
Henry G. Cornell
Rebecca Fane Cornell
Elizabeth 13 oyd
"all the rest and residue
to be divided equally
deducting from
Stephen F. Cornell's share
all the moneys charged
on my books against him"

will 54 . 442

On 13 November 1871
Hannah Cornell, Widow

of Samuel S. Cornell, and
Others conveyed the estate
to 12hineas 13artlett
of South Orange, New Tersey
for \$ 22 374.

The Indenture bear, the signatures of

Hannah Cornell

17ichard c.Cornell 17hebe S.Cornell

Rebecca Tane Cornell

Henry G. Cornell

(. T. Cornell Caroline Cornell

žlizabeth C. Boyd Veter 3. Boyd

Stephen C. Griffin Executor

Henry G. Cornell Exocutor

Richard C. Cornell Executor

788- 244

12 hinear 13 artlett signed a purchase Mortgage
13 November 1871 to the Executors for & 9000. The Mortgage
assigned to Rebecca Fane Cornell was satisfied 19 April 1878.

Mrg 559. 205

The bequest of Richard Cornell to his heirs and assigns forever blazed the Cornell name across Scarzdale lands for yet another century and longer. Generation to generation is confirmed by successive Wilk.

Liber	Testator	vate	Witnesses	Proved	Executors
20- 251 N.y.c.	Richard Cornell	31 Oct. 1756	Poter Huggeford Tarred Erwin Magdalan x Kelly mark	4 May	Richard Cornell Edward Burling John Burling
	Richard Cornell	1758	Thenezer Haviland Abiqail Cornell Hannah Cornell	1758	Mary Cornell 1 <sup>2</sup> eter Cornell 1 <sup>3</sup> enjamin Cornell
28- 62 N.y.c.	Cornell	1763	Edward Burling Edward Burling ir. 12ebeka 13urling	29 Aug. 1771	Migail Cornell Hannah Cornell John Cornell
	1 <sup>2</sup> eter Cornell	1767	Tohn Burling it: Tohn Flandreaw Timothy Wetmore	1767	Benjamin Cornell James Horton Jr. Thomas Cornell

Joseph	21 NOV.	Élijah Godney	30 pec.	Puebe Cornell
Cornell			1771	Toteph Cornell ferris Cornell
Stephen				margaret Cornell
Cornell		-		William H. Cornell Richard Burling
Abigail	2 mar	1 <sup>2</sup> ermplia Cornell	5 Nov.	13 enjamin Cornell
Cornell		7.7	1805	William H. Cornell
Formis	3 may	Samuel Fisher	3 feb.	Thomas I. Cornell
Cornell	1812	John Fisher		John Fisher
Thomas	1 Feb.	Noah Tompking	20 Feb.	Peter Cornell
		T T T T T T T T T T T T T T T T T T T		John 13atos
	Cornell	Cornell 1771  Stephen 3 Aug. Cornell 1801  Abiqail 2 mar. Cornell 1805  Ferrix 3 may Cornell 1812	Cornell 1771 (amuel Townsend 13enedict Carpenter  (tephen 3 Aug. (amuel Mott Cornell 1801 Andrew (mith 13hila Griffen  Abiqail 2 mar. Permelia Cornell Cornell 1805 Texce Cornell Tane Cornell  Ferrix 3 may (amuel Fisher Cornell 1812 John Fisher Texce Fisher  Thomas 1 Feb. Noah Tompkins Cornell 1815 Thomas 1. Cornell	Cornell 1771 (amuel Townsend 1771) 13enedict Carpenter  (tephen 3 Aug. (amuel Mott 21 Apr. Cornell 1801 Andrew (mith 1802) 17hila Griffen  Abiqail 2 mar. 17ernslia Cornell 5 Nov. Cornell 1805 Nexce Cornell 1805 Tane Cornell 1805 Cornell 1812 Tohn Fisher 3 Feb. Cornell 1812 Tohn Fisher 1816 Thomas 1 Feb. Noah Tompkins 20 Feb. Cornell 1815 Thomas 1. Cornell 1817

L - 185		1825	Parmelia Cornell 1°hebe Griffan Gohn Cornwell	1827	Benjamin Cornwell Isaac Cornwell James Varian
			Nichard Peck Tompking		William H-Cornell
			Maria Farrington Carolina Willet		Mary F. Cornall Amos Willets
		1856	Samuel S. Cornell Richard C. Cornell Stephen T. Cornell	7 Apr. 1856	Stephen Cornell William Cornell
	Samuel S.			1867	Stephen C.Griffin Richard C.Cornell Henry G.Cornell

Relationships	Michard Cornall	1756	
declared	12ichard Cornell		son
by	Edward Burling		son_in_law
•	Richard Cornell	1758	*
	, mary Cornell		wife
	Peter Cornell		con
	13 enjamin Cornell		brother
	Benjamin Cornell	1763	
	Abigail Cornell		wife
	Hannah Cornell		daughter
	John Cornell		brother
	1 <sup>9</sup> eter Cornell	1767	
	130njanin Cornell		uncle
	James Horton Fir.		friand
	Thomas Cornell		son
	Tough Cornell	1771	•
	Phebe Cornell		wife
	Toteph Cornell		son
	Ferris cornell		Lon
	Stephen Cornell	1801	
	Margaret Cornell		wife
	William H. cornell		son
	12 ichard 13 urling		brother_in_law
	Abigail Cornell	18 05	
	130njanin Cornell	1000	son
	William H. Cornell		
	Ferry Cornell	1812	grandson
	Thomas I. Cornell		son
	John Cornwell	1825	,,,,,,
		10~	kineman
	13 enjamin Cornwell		sou
	Isaac Cornwell James Varian		•
	Permelia Cornell	1851	con_u_law
		1021	daughter
	Mary F. Cornell		daughter
	Amor Willota William H. Cornell	1856	friend
		182.0	(04)
	Stephen Cornell		con
	William Cornell	1067	Son
	Samuel (. Cornell	1867	
	Richard C. Cornell		con
	Henry G. Cornell		Kon

centus of Centus

1870	Age Color	Real Personal Occupation Estate	13ireh	Varents Foreign School Citizen Vote
				~ m
Read John Jr Ellers J Wm L Ella	31 M W 35 & W 5 M W 2 & W	Farmer 20 000 2 000 Koop House	Carolina Vermont New York New York	** *
Palmer mary E	60 E W		Vermont	
13 ailey Cathe	29 E W		New York	
Ellic Mary	50 F W	Cervant	Ireland	XX
Graham Kobert May L	20 M W	Servant Servant	Ireland Ireland	××
Bailey Scremiah Leah Edward	30 M W 25 & W 5 M W	Farm Laborar Keep House	New Jiercoy New Jiercey New York	*
Swartz Ernst	31 M W	Laborer	Waster lage	
Ann	29 = W	Keep House	Wurtenberg	
Anthony	3 M W	Many Many	New York	
Rlizabeth	2 F W		New York	
krnet	1 M W		New York	
morrou Harvey	36 M W	Laborer	Connecticut	

Me Cabe Tax 10		M			10 000	2 000	New York	* *	4
many	70	=	W				New York	xx	-
mary i 10	4.3	2	W				New York	XX	
12hebe A		2						10-4176-5	
Fuen A	39	4	w				New York	XX	
Edward 10		m					New York New York	XX	
Valentine Henry	37	M	w	Stone Wall Build	es		New York		
maria	38	2	w	Keep House			New York		×
Charles	8	M	W						
Honriotta	6	2	w				New York	×	
<i>x</i> ,0.00 12000			•				New York	×	
Lawrence James Ji	47	in	W	farm Laborer	•	200	New York		
carah H		7					New York		
Sucan L	16	2	W				New York		
Richel L		M							
	, ,		•				New York	×	
Fisher Tesse	77	m	W	Farmer	10 000	2 000			
Mary 13	57	42	W			2000			-
Palmer Japach	90	M	W						
13011112	63	m	12					7	~
Augood Eliza	35	~	12	Contrast				,	×
Aller Take				Cervant					
, and a second	<b>**</b> **	m		Farm Hand			Wurtenberg	××	

	Byrne Anthony	.14	m	10	Gardener	1200	Ireland	* *	×
	Ann	32	4	w	Keep Howe		Iraland	××	
	Mary	11	*	W			New York		
	Rosanno	7	*	W			New York		
	Framac		M				New York		
	Anthony		M				New York		
	Henry	1	M	W			Now York		
	murphy John		m		Laborar		Ireland	* *	×
	Mc Manas Tohn	25	m	12	Laborer		Treland	* *	*
	meighan Hugh	40	n	w	Laborer		Ireland	* *	×
	Carroll John	22		W	Laborer		Treland	* *	×
	Kuman Bernard	35	a		Laborer		Ireland	* *	×
	Mulhall Dank	40		w	haborer		Treland	* *	×
	Murray Patrick	•	in		Laborer		Ireland.	**	
	Vount Vatrick		M		Laborer		Iroland	xx	
	Konny Patrick Konny Patrick		m		Laborer		Ireland	xx	
	Comior Thos	26	M	1.7	Lahorer		Ireland	××	
		60	111	w	Laborer		Treland	* *	
	Callagan Patik		111				Ireland	xx	
	castollo Patik	20			Laborer		Zi C Marie	~~	
	Water Philip	44	JM	w	Retired Merch	4 000 70 000	Ireland	**	
	Elian Ti	34	=	12	кеер Ноше		New York	-	-
			F		neep nome		New York		
	Mary Carrie		2	_			Hew Jersey	*	
			2				New York		
	, Tonnie						New York	×	
	Philipm	44	Se Se	4.3	4 0 - 2			*	
	Gaynor Cath				Servant		Tretand	××	
	18 lanek Tacob		jos.	44	farm Hand		Ireland	×	
	Orkorke 19ant	1.3	ju		Servant		New York	xx	
	Chaw Charles	28	m	44	farm Laborer	100	New York		×
- 1	Margaret		2		Keep House		New York		
	Mary		=		recep home		New York		
	intia	14	=	W			New York		
	Edward		M				7 .		
	13 enjamin	25	M	4.2	Painter		New York		×
	15 Light Trees	~.			· contagg		TOTAL		~
	Hail William	48	304	w	Gardener		England	* *	
	Toanna	4.3	F	13	Keep House		Troland	* *	
					The Mount				
	13 untic mary	50	#	w			Ireland	* *	
	Timothy		14				Treland	* *	
	, 20000 00 704		*						
					12 12				
	шытан Geo №	40	M	w	Ticket Agent		13 avaria	* *	*
			•				,,,,,,,,,,,,,,,,,,,,,,,,,,,,,,,,,,,,,,,		-
	ward Gilbert	68	M	12	No profession	5 000 2 000	New York		×
	Harrist	60	2	10	Hoop House		New York		
	Nancy		4		At Home		New York		
	Stephen		m		(ash - 13 Lind		NOW YORK		
	, oct process		-		Maker		10110		
					,				
	Kkidmore John	30	M	w	Land Agent		New York		×
	Ellan		*		Keep House		New York		-
	Willie		M		المرابع المابع		New York		
	Saml	5	M	12			New York		
	•	_	•						
	Tompking W1	41	pe	w	Teamster		New York		*
	12aborah		=		warp House				-
	Sarah		2		many monte		New York		
	f. and cross	~~	-	77			New York		

				1		
(edqwick Tames)	t 35 M W	merchant 25 000	10 000	New York		×
Kitty	33 # W			New York		
лони 13 22 г. д	6 M W			New York		
bavid m	5 M W			New York		
Warnick	2 M W			France		
Henry	. 60 E 12	cervant		New York	4.	
Candford Dianal		(errant		St Domingo		
Thomas Georgian		Cervant		New Orleans		-
Clause Many	35 M 13	Servant		N. Carolina		×
Clancy Mary	35 F W	Servant		Ireland	XX	
Raffan Louis	28 M W	Servant		France	××	
Amalie	70 15 W			TICTICE	××	
Doury Reuben	57 M W	Gardoner	150	England	**	
Caroline	47 F W	Koep House	1,10	England	××	
Chas F	18 M W	,,,,,,,,,,,,,,,,,,,,,,,,,,,,,,,,,,,,,,,		New York	××	
rosaphina	13 & W			New York	××.	
win Henry	11 M W			Now York	XX:	
Geo w	9 m w			How York	XX	
John Jac	7 04 43			New York	×× ;	
mark	5 MW			New York	XX	
caroline A	2 F W			New York	XX	7
cui oune a	~ · · · · · · · · · · · · · · · · · · ·			7020 10110	~~	
13utler Chas	66 M W	Lawyer		New York		*
Eliza A	65 7 W	Neap House		New York		
Emily 0	30 £ W	At Home		New York		
Annie	26 £ W	At Home		New York		
12 onnelly Ellen	35 & W	Corvant		Troland	**	
me Kenny 13 ridge		Servant		treland	××	
O'Donnell Mary	30 E W	Sarvant		Troland	* *	
Johnson Johanna		•		Sweden	xx	
					37 80 -	
Tiones Tames	70 M 10	Farm Laborer Kaep House		England	xx	
Rachel	56 F W	naep House		England	* *	
Tucker Edmund	27 M W	Gardoner		England	* *	
Louice	26 F W			England	* *	
Louise Édmund Ar	>m w			New York		×
	444	C 2 124 222		Tunt and		
me Nulty Hugh	42 m w	Farm Overseer	130	Ireland	* ×	×
margaret C	44 & W	1keep House		New York	×	
mary	17 E W	At Home		Now York	*	
Lillie	15 F W	At Home		New York	×	
charles	13 M W	, DI Home		New York	*	
Tolun	11 m w			New York	*	
William	5 M W			New York	×	
13 arus Michel	14 14 W			Ireland	* *	
rames	24 M W			Treland	* *	-
Regan William	35 M W			Treland	××	×
Gassney Patrick	26 M W			Ireland	* *	
Tiones Thomas	28 M W			Treland	××	*
Anderson August	24 m w			weden	* *	
£llis Robert	47 m 43	Vineyardist		England	* *	
Harriett	45 & W	Heep House		England	××	
12obert	16 M W	At Home		England	××	
Mary	14 & W	At Home		England	××	
1-1-1-1-1	1.1 2- W	4101110		- Marie		

13 maces Creorge	53	M	10	mercht	10 000	1 500	England	××	×
Valeria	51	*	10	4/00 . 410440			New York		
4 元		7		At Home			New York		
,s c	17	#		At Home			New York	,	
AK	15		13	At Home			New York		
C,co A	13	m	12				New York		
Ē Ē	11	-	10				New York	,	
7 6		M	20				New York		
Gough Tulia	24	*		Servant			Incland	* *	
Harwood Tiane	22	2	12	Servant			Ireland	* ×	
Gardner .~		*		cervant			Ireland	* *	
Harwood Tames		M		Coachnan			Ireland	* *	
Schnidt Matthew	36		12	Farm Hand			1º russia	××	
2.4		1							
Gayner Eliza	40	*	w	Koep Home		100	Heise Cassell	* *	
Gayner Eliza "Amelia	8	£	12	,			Heise Cassell New York	* *	
Taylor charles	24	m	w	Laborer				**	
	24	M	14	Keep Home			Ireland Ireland	* ×	
Margaret	~ .			,, ,, ,, ,, ,, ,, ,, ,, ,, ,, ,, ,, ,,			21000000		
Taylor Richd	67	101	12	Farm Agent		100	New York		×
Adelinet	57	4	10	Hoop Home			New York		
Trace		M		Farmer			'New York		×
Alex		M		corpenter			New York		*
Sarah		=		De Home			New york		-
Augustus A		m		farmer			New York		*

Popham wis		M		Farmer	30 000	10 000	New York		* *
iana	77	2	447	Keep House			new York		
Lawis C	37		W	Marcht			New York		
Annie Fane	37	4	12				Vermont		
tmma A		=	24				New York		
Kliza H	8	=	12				New York		
Annie F.	6	~	12				New York		
C100 G	2	* ***	w				New York		
Fleming Emma		2	42				New York		
Emma A		#	13				vermont		
McArdle mary	48	4	12	<i>servant</i>			Ireland	* ×	
O'Brien Bridget		#		tersant			Ireland	××	
10cegan Norah	21		13	Servant			Ireland	**	
Livingston Richd			W	Servant			iraland	**	
		•							
Bleecker August	.52	m	w	M			New York		*
Alathaa H	N.S	~	₩	Keep House			New York		
Sharbroke 19	18	m	w	clark			New York		
Pierre me 13	16	M	10				New York	*	
Charles 12	14	M	w				New york	×	
(arah A	7	M	10				New York	*	
Sarah R		=					New York		
Norke Bridget		2	14	Servant			Treland	××	
moore Fand	15	-	23	Servant			New York		
•				*			,		
freming Mr. Chark	27	*	20	Keep House	5 000	500	New York		
Charles	14						New liercey		
<del>žliza</del>	2	4	W				New York		
Cuarles K	28	m	W				vermont		*
Hill Margaret	68	2	W				New York		
farrell Annie	20	4	W				Ireland	* *	
McGowen Helen	18	4	w				Scotland		
•									

Francis Timothy	40 h	1 13	Laborer	New York	*
Lanar	50 F		Keep House	New York	~
70 0011001			resp mone	, NOW 10 PIC	
Bleecker Fames	36 M		Auctionaer 5 000	1 000 New York	_
Annie C	33 €	4.2	Keep House		*
				New York	
A Blancha	13 5		.Dr Homa	New York	
Anthy Fas	5 M			New York	
wm Hill	3 M	100		New York	
Holen S				New York	
Hill Mrs. France	69			Penncylvania	
maryc	27 5			New York	
Hudson Susan	16 €			New York	
Camman Annie	16 €	W		New York	
White Fames	17 M	14		New York	
				•	
Popham Re	40 M	w	marchant	700 New York	
Cath	40 M	12	Koop House	New York	
Hanry M	7 M		•	New York	
wmx	5 M	4.7		New York	
Laura	5 M	4.7		New York	
1206 C	2 11			New York	
Farrell Barnard	45 M	4.7	Servant		*
	30 E			Treland	×
Alford Sarah Rayner Ellen	21 2		Servant	Ireland	
Rayner Liter	21 2	744	Cervant	England	
1 1					
sunquater Augt	4.5 M		farm Laborer	500 Hanover xx	
Annie	44 €		Keep House	Hanover **	
	1.5 F		At Home	New York **	
rederick	9 M	W		New York XX	
Lizzia	7 5	W		New York XX	
Minnie	2 =			New York XX	
Klurich Carl	17 M	12	Farm Laborer	Hanover XX	
Adams wm	27 M	w	Grocer	New York	×
Malan	21 4	w	,	New York	15.5
Henry C				New York	
willm	M	w		New York	
Mallaby Flizabh	40 E	147	servant	Ireland xx	
maher Jenuma	21 2	42	rervant		
Mc Grath Ann	38 ₽			Ireland XX	
millor Martin	25 M		Sorvant Coachman	Ireland XX	*
Political inserinces	25 100		Coachinan	treland xx	-
torge Zugger		4.7	Common 75 000	a zea mlasa at a de	
secor Francis	60 M		Farmer 35 000	2.360 New York	*
Karah	58 E		Keep Home	New York	
Hannah	56 €	- 1		New York	
Chancoy	27 M	**	Farmer	New York	
.4.4					
Nelson Geo 12	5,3 IM		Lawyer 35 000	1 500 Now York	*
Cordelia	76 E		Keep House	New York	
Cordelia	18 F			New York	
Georgiana P	15 F		At Home	New York	
Edmid G	9 m	W	.At Home	New York	
Lamb Cath	40 E	W	Servant	treland	
Neary Sarah A	22 F	w	Servant	Ireland	
forkill Geo	21 m		Sorvant	New York	×
Winfield Barney	38 m	W	Servant	New York	
,			*	30.00	

Locee 1 <sup>2</sup> eter 13	27	m	4.2	Farm Laborer	200	Mark York	
Sarah A				Koep Home	300	New York	×
13aer Rachel		F		hereb House		New York	
Kay William		14				New York	
Train white						'New York	
forkill John	41	M	w	farm Laborer	125	New York	*
mangaret		E		Keep House		New York	
Sarah		\$				New York	*
Charles		M				New York	*
Allan	6	m	12			New York	×
Sarah	2	*	W			New York	-
Hyatt Oliver	32	m	w	Surveyor		New York	4.
Carroll		4		Weep House		New York	×
Elisha		M		Farmer		New York	
Sarah	26	-	w	At Home		New York	
White Elizabh	13	=	13	Servant		New York	
Hearing Tames		M		Laborer		Ireland	~ *
Tompking George	13	m	W	Servant		New York	2.0
				~		-	
12 rake Elias G		M		Farmer 2000	0 1 500	New York	×
Catharina		4				New York	
Marry		~				New York	
Caroline		4				New York	
Charles	35	M	W	marchant		New York	×
murphy mary	24	E	12	Cervant		New York	
Ogden 10e Witt	1.5	M	W	rervant		New York	
cornell Éliza	40	~	w	1/cep House 17 00	0 500	Hew York	
Rachal		2		,,,,,,,,,,,,,,,,,,,,,,,,,,,,,,,,,,,,,,			
wishrow staphen		34				New York	
	50	2	1.2			New York	
Hatfield Hostick	2.0	70	-			New York	

Willie Geo A	45	M	w	Farmer	New York		*
remima		4		Keep House	New York		-
Mary		~		At Home	New York		
žliza		F		At Home	New York		
Susanf		~			New York		
George ?		M		farmer	New York		
mary	9	*	w	At Home	New York		
me carry carls		#		Servant	Tuest 101-12	**	
Johnson wm13			W	Servant	Treland Maryland	~ ~	
Palmer Richd	86	m	12	Farmer 7 000 1500	New York		
Hester		2		A/a - Alama	New York		
rames &		M		Farmer	New York		
Carroll Tohn		M		13 lacksmith	Ireland	××	
Sampson Stephen Caroline	173	M	w	Farmar	New Torkey		×
Caroline	65	E	W	Keep House	New remen		-
mary	25	F	W	At Home	New Jakey		
Edward	22	in		farmer	New Terrey		
sharpe hoseph	18	M		Cervant	New York		
ware margaret	22	~	w	servant	New York		

Archer William	48 M W	farmer	New York	*
Sarah Ann	42 F W	Keep Home	New York	
Ephraim (	24 M W	farmer	'New York	
Morrell William	1 54 M W		New York	×
Sarah A	47 F W		New York	
Thomas	21 M W 16 # W		New York	
mary A	16 2 W		New York	*
John	14 pr w		New York	*
Williams	12 M W		New York	×
coseph c	10 M W		New York	x
Ketchum 12habe		Corvant	New York	
Glaklin many	38 F W	Servant	Treland	XX
Hompe Charles	26 M W	Farm hand	Prussia	* *
Ester Olle	27 M W	farm hand	Prusia	XX
~ 1.1 . # 15 at				
Tompking Elijal	all per w		New York	*
Riijah <	39 M W		New York	×
Noah <	33 M W	41 - 41 - 4-	New York	×
Cornell Mary	50 F W	Home Keeper	New York	
Mallary Mary Cinning Bernan O'Conner John	20 + W	Corvant	Treland	××
Linning Bernan	d 25 M W	Farm hand	Treland	xx
O'Conner Toun	24 M W	Farm hand	Ireland	××
Archar Benja	60 M W	Farmer	1 500 New York	×
Lliza	56 2 W	160ep Home	alant at and	^
Sarah	26 F W	recep years	New York	
fordham	21 M W		New York	
seofiold Asanc	19 m w		New York New York	×
Marchall Grail	65 M W	Laborer	New York	x
LLIZER	35 ¢ W	Keep House	New York	
Griffin Richard	35 M W	Carpenter	New York	×
sarah £	32 £ W	Каер Ноше	Connecticut	
Foannette	10 E W		New York	
Stephen "	9 M W		New York	
Louisa	3 F W		New York	
Cyriffin Tohn C	49 m w	Farmer	New York	
weborah L	46 & W	Keep Home	New York	×
	12 # W	At Home	New York	
tva		, at tome	John John	
munzing fred'k	50 M W	Gardener	Wurtonberg	××
Anne	49 F W	Keep Home	Wurtenberg	xx
1201ocrt	18 M W	Wheelwright	New York'	* *
<b>Ē</b> liza	1.3 E W	At Home	New York	xxx
caroline	11 E W		New York	xxx
Kate	7 F W		New York	×××
Edward	4 M W		New York	**
			4	
Carle Cyrus	35 m w	Gardener	800 New York	
Charlotte C	29 F W	Keep House	New York	
Annia	5 7 W	•	New York	

Perrine Nabecca 1	1 60	*		Teacher	New York		
many E		*		Teacher	New York		
A nabecca		4		Teacher	New York		
Emily		E		Teacher	New York		
saeny George I	. 49	111	13	Cashier metro			×
72 hebe A	.78	-	W	Keep House			
Robert	20	M	W	At Home			
ciames A	17	M	w	•		1	*
hillie 12		سيم				,	×
Albert G		M				,	×
Gertrude		سير				,	×
George Tar		M	_			,	×
mary 12	7	6	w				
Nettie H	14	E	w				
16ate		F	w				
12 onwelly mary		F	17	Servant	England	* *	
Hall Ellen			_	Cervant	Ireland	* *	
Callaghan Mate	21	E	47	Servant	Ireland	* *	
13 Lanck Hannah		-		servant	Bavaria	××	
					120000000000000000000000000000000000000		
fich William H	48	PL	2	No projection	New York		×
Catharine H		=		Keep House	New York		-
George		M		Farmer	New York		*
want it	22	M	12	farmer	New York		*
Catharine 13	20	, E.	12	At Home	New York		
Tic 13 cekman		M		Clark	New York		
Cornelius		M			New York		
mary	12	1	W		New York		
W 13 ayard		M			New York		
Cortlandt		M			New York		
Harrietta		#			New York		
Catharine 13		F			New York		
c7 13		M		No projession	New York		×
Kervin mary	_	E	_	Servant	Troland	××	
murphy cathe	.33	2	w	Servant	Ireland		
12 ugan klizabeth		F		Cervant	Ireland		
\$1					,		
100bbs Lawrence	57	M	w	Stone Mason 18 000	New York		
Catharine 4		4		Hoep House	New York		
Gilbert		M		Farmer	New York		
Sarah		~		At Home	New York		
Tohn		M		At Home	New York	×	
Willie	11	M	12	At Home	'New York	*	
		•			•		
Warner Leviness		114		Farm Laborer	New York		*
Hillard A Tane	54	#	12	Keep House	New York		
Harriet 13	8	=	12	At Home	'New York		
rames	4	111	w	At Home	'New York		
				· · · · · · · · · · · · · · · · · · ·			

13utler 13enj <sup>12</sup> # 40 M W Merchant 25000 5000 New York  Even G 36 F W York 13 M W At Home New York x  13enj <sup>12</sup> # 7: 11 M W At Home New York x  13enj <sup>12</sup> # 7: 11 M W At Home New York x  A M S M W At Home New York x  A M At Home New York x  A H G 4 M W At Home New York x  A H G 4 M W At Home New York  William Teremiah 45 M W Coachman Ireland x x x  Eitzpatrick Tax 21 M W Gardener Ireland x x  13oston Tane 40 F W Servant Ireland x x  13oston Tane 40 F W Servant Ireland x x  Mc Cobe Mary 26 E W Servant Ireland x x  Mc Cobe Mary 26 E W Servant Ireland x x  Mc Cobe Mary 26 E W Servant Ireland x x  Mc Cobe Mary 26 E W Servant Ireland x x  Mc Cobe Mary 26 E W Servant Ireland x x  Mc Cobe Mary 26 E W Servant Ireland x x  Mc Cobe Mary 26 E W Servant Ireland x x  Mc Cobe Mary 26 E W Servant Ireland x x  Mc Cobe Mary 26 E W Servant Ireland x x  Mac Noble 12eter 32 M W Servant Ireland x x  Mac Noble 12eter 32 M W Servant Ireland x x  Mac Noble 12eter 32 M W Servant Ireland x x  Mac Noble 13 69 M W Servant Ireland x x  Mac Work  Valentine £ Ann 61 E W Noble New York  New
13 anj <sup>m</sup> F fir 11 M W At Home  13 anj <sup>m</sup> F fir 11 M W At Home  14 G 9 M W At Home  A M B M W At Home  A M York X  A M B M W At Home  A M York X  A M At Home  A M York X  H G 4 M W At Home  Mew York  William Faremiah 45 M W Coachman  Fitzpatrick fiat 21 M W Gardener  Connelly M A 22 F W Servant  Freland XX  Mackson Fliza 28 F W Servant  Freland XX  McCobe Mary 26 F W Servant  Freland XX  McCobe Mary 26 F W Servant  Freland XX  McNelon Cathan 29 F W Servant  Ireland XX  Mew York  Whelon Cathan 29 F W Servant  Ireland XX  Whelon Cathan 61 F W  Carpenter  Mackson Fliza 29 F W Servant  Ireland XX  McNelon Fliza 29 F W Servant  Ireland XX  McNelon Fliza 29 F W Servant  Ireland XX  Mackson Fliza 29 F W Servant  Ireland XX  Mackson Port  Mackson Fliza 29 F W Servant  Ireland XX  Mackson New York  New Y
13 enj <sup>n</sup> Fir 11 M W At Home New York X 12 G 9 M W At Home New York X A M 8 M W At Home New York X A M At Home New York X H G 4 M W At Home New York X H G 4 M W At Home New York X H G 4 M W At Home New York William Teremiah 45 M W Coachman Ireland X X Fitzpatrick fiat 21 M W Gardener Treland X X Fitzpatrick fiat 21 M W Gardener Treland X X Toologo Filiza 28 f W Gervant Treland X X Tackson Filiza 28 f W Gervant Treland X X Mackson Filiza 28 f W Gervant Treland X X Mackson Filiza 28 f W Gervant Treland X X Mackson Filiza 28 f W Gervant Treland X X Mackson Filiza 28 f W Gervant Treland X X Mackson Filiza 28 f W Gervant Treland X X Mackson Filiza 28 f W Gervant Treland X X Mackson Filiza 28 f W Gervant Treland X X Mackson Filiza 28 f W Gervant Treland X X Mackson Filiza 28 f W Gervant Treland X X Mackson Filiza 28 f W Gervant Treland X X Mackson Filiza 28 f W Gervant Treland X X Mackson Filiza 28 f W Gervant Treland X X Mackson Filiza 28 f W Gervant Treland X X Mackson Filiza 28 f W Gervant Treland X X  10 olos 4 Peter New York  Lang W 13 G M W Garpenter New York New York  Lang W 13 G M W Garpenter New York  Mass Fingland X X  Holbrooke F G S M W Maitness Fingland X X  Holbrooke F G S M W M York Language Mass Mass Mass Mass Mass Mass Mass Mas
12 G 4 M W At Home New York X AM AM At Home New York X Mew York X H G W W At Home New York X H G W W At Home New York X Mary H 1 F W At Home New York New York Milliam Ferenciah 45 M W Coachman Treland X X Fitzpatrick Fax 21 M W Gardener Treland X X Fitzpatrick Fax 21 M W Gardener Treland X X Me Cobe Mary 26 E W Servant Treland X X Me Neit Agnes 28 E W Servant Treland X X Treland X X Whelon Catham 29 E W Servant Treland X X Treland X X Treland X X Whelon Catham 29 E W Servant Treland X X Treland X X Machilda 29 E W Servant Treland X X Mew York New York
And B M W At Home New Jersey X H G W W At Home New York X H G Y M W At Home New York X William Teremiah 45 M W Coachman Treland X X Fitzpatrick Jan 21 M W Gardener Treland X X Fitzpatrick Jane No F W Servant Treland X X Connelly M A 22 F W Servant Treland X X Connelly M A 22 F W Servant Treland X X Mc Cobe Many 26 F W Servant Treland X X Mc Cobe Many 26 F W Servant Treland X X Whelon Cathay 29 F W Servant Treland X X Whelon Cathay 29 F W Servant Treland X X  120 blos Peter 32 M W Carpenter New York X Matilda 29 F W Kaep House New York New York Valentine F Ann 61 F W  Lang W 13 69 M W Kaep House New York New York  Lang W 13 69 M W Waitness Rapided X X Hawthome Mary 20 F W Waitness Rapided X X  Holbrooke J G 56 M W The Agent Mass Maria 34 F W Servant Wass Mass Maria 34 F W Servant Wass Mass Mass Mass Mass Mass Republic Mass Mass Mass Mass Mass Mass Mass Mass
HG 4 M W At Home New York  Mary H 1 F W At Home New York  William Freemiah 45 M W Coachman Treland X X X  Fitzpatrick fax 21 M W Gardener Treland X X  Fitzpatrick fax 21 M W Gardener Treland X X  Boston Fiane 40 F W Servant Treland X X  Connelly M A 22 F W Servant Treland X X  Connelly M A 22 F W Servant Treland X X  McCobe Mary 26 F W Servant Treland X X  McCobe Mary 26 F W Servant Treland X X  McCobe Mary 27 F W Servant Treland X X  120lols After 32 M W Carpenter New York  Walentine F Ann 61 F W Hoep House New York  Valentine F Ann 61 F W Waltness  Famile 25 F W Waltness  Mary 10 000 50 000 Mass  Famile 25 F W Waltness  Mary 10 Mass  Mary 10 F W Waltness  Mary 10 Mass  Mary 10 Mass  Mary 10 Mass  Mass  Mass  Holbrooke F G 56 M W Ting Agent  Mass  Goo 0 20 M W Goodhman Waltzeland X X  Mochette Francis H0 M W Coachman Waltzerland X X  Adina 36 F W Servant Witzerland X X  Maitzerland X X  Mitzerland X X  Witzerland X X
HG 4 M W At Home New York  Mary H 1 F W At Home New York  William Freemiah 45 M W Coachman Treland X X X  Fitzpatrick fax 21 M W Gardener Treland X X  Fitzpatrick fax 21 M W Gardener Treland X X  Boston Fiane 40 F W Servant Treland X X  Connelly M A 22 F W Servant Treland X X  Connelly M A 22 F W Servant Treland X X  McCobe Mary 26 F W Servant Treland X X  McCobe Mary 26 F W Servant Treland X X  McCobe Mary 27 F W Servant Treland X X  120lols After 32 M W Carpenter New York  Walentine F Ann 61 F W Hoep House New York  Valentine F Ann 61 F W Waltness  Famile 25 F W Waltness  Mary 10 000 50 000 Mass  Famile 25 F W Waltness  Mary 10 Mass  Mary 10 F W Waltness  Mary 10 Mass  Mary 10 Mass  Mary 10 Mass  Mass  Mass  Holbrooke F G 56 M W Ting Agent  Mass  Goo 0 20 M W Goodhman Waltzeland X X  Mochette Francis H0 M W Coachman Waltzerland X X  Adina 36 F W Servant Witzerland X X  Maitzerland X X  Mitzerland X X  Witzerland X X
Mary H 1 F W At Home  William Ferentiah 45 M W Coachman  Fitzpatrick fias 21 M W Gardener  Treland X X X  Titzpatrick fias 21 M W Gardener  Treland X X  Toolston Fiane  No F W Gervant  Connelly M A 22 F W Gervant  Connelly M A 22 F W Gervant  Treland X X  Me Cobe Mary 26 F W Gervant  Me Neil Agnes 28 F W Gervant  Treland X X  Whelon Cathan 29 F W Gervant  Treland X X  Toolobs 12eter  Marida 29 F W Koep House  Valentine F Ann 61 F W  Toolobs 12eter  Marida 34 F W Gervant  Marida M
William Jeremiah 45 M W Coachman Treland X X X Fitzpatrick Jay 21 M W Gardener Treland X X 130ston Jane No 4 W Cervant Treland X X Connelly M A 12 & W Cervant Treland X X Jackson Fliza 28 & W Cervant Treland X X McCobe Many 26 & W Cervant Treland X X McCobe Many 26 & W Cervant Treland X X McCobe Many 27 & W Cervant Treland X X Whelon Cathan 29 & W Cervant Treland X X Whelon Cathan 29 & W Cervant Treland X X 100bbs 12eter 32 M W Carpentor Mew York X New York New York Valentine F. Ann 61 & W Keep House New York N
Fitzpatrick jax 21 m w Gardener Treland xx 130ston Jane 40 f w Gervant Treland xx Connelly mA 22 f w Gervant Treland xx Jackson Fliza 28 f w Gervant Treland xx McCabe Mary 26 f w Gervant Treland xx McCabe Mary 27 f w Gervant Treland xx McCabe Mary 27 f w Gervant Treland xx  130bbs 12eter 32 m w Carpenter New York Matilda 29 f w Koep House New York New York Valentine f Ann 61 f w 10 000 50 000 Mass Valentine j Ann 61 f w W Maitness Famile 25 f w Waitness Mass Mass Maria 34 f w Gervant Gweden xx  Holbrooke j G 56 m w This Agent Mass Mass Geo 0 20 m w 12noj Language Rochette Francis 40 m w Coachman Gwitzerland xx Adina 36 f w Gervant Gwitzerland xx  Witzerland xx
13 oston Fiance Ho F W Servant Treland ** Connelly MA 12 F W Servant Treland ** Fiacks on Fliza 28 F W Servant Treland ** Me Cabe Many 26 F W Servant Treland ** Me Cabe Many 26 F W Servant Treland ** Me Cabe Many 27 F W Servant Treland ** Whelon Cath M 27 F W Servant Treland **  13 oblos 12 eter 32 M W Carpentar New York New York Valentine F Ann 61 F W Noep House New York  Lang W 13 69 M W 10 000 50 000 Mass **  ** ** ** ** ** ** ** ** ** ** ** **
Connelly mA 12 & W icroant Treland xx Mackion fliza 18 & W icroant Treland xx Me Cabe Mary 26 & W icroant Treland xx Me Neil Agnes 28 & W icroant Treland xx Whelon Cathen 29 & W icroant Treland xx  100bls Neter 32 m W carpentor New York New York Valentine f Ann 61 & W Keep House New York  Lang W 13 69 m W 10000 50000 Mass  Lannie 25 & W Waitness Mantid 34 & W icroant New York  Mantid 34 & W icroant New York  Mass Mass Mass Maria 34 & W icroant  Holbrooke i G 56 m W Instead Agent Mass Mass Mass Mass Mass Mass Mass Mas
Me Cabe Mary 26 g w servant Treland xx  Me Cabe Mary 26 g w servant Treland xx  Me Neil Agnes 28 g w servant Treland xx  Whelon Cathou 29 g w servant Treland xx  100bls 1 eter 32 m w Carpenter New York  Matilda 29 f w Keep House New York  Valentine \$ Ann 61 \$ w 10 000 50 000 Mass  Eamile 25 g w  Hawthorne Mary 20 g w Waitness  Maria 34 g w Waitness  Mass  Mas
Me Cabe Mary 26 & W Servant Ireland XX  Me Neil Agnes 28 & W Servant Ireland XX  Whelon Cather 32 M W Carpenter  Matilda 29 & W Keep House New York  Valentine & Ann 61 & W  Lang W 13 69 M W 10 000 50 000 Mass X  Earnie 25 & W Maitness  Maria 34 & W Servant New York  Maria 34 & W Waitness  Maria 34 & W Servant New York  Holbrooke & G 56 M W Ince Agent  Mass Mass  Goo O 20 M W Servant  Mass  Goo O 20 M W Servant  Mass  Goo O 20 M W Servant  Ketia 45 & W Servant  Mass  Witzerland XX
Mc Neil Agnex 28 & W Servant Ireland xx  130bbs 1 <sup>2</sup> eter 32 m w Carpenter Matilda 29 & W Keep House New York Valentine £ Ann 61 & W 10 000 50 000 Mass  Lang W <sup>m</sup> 13 69 m w 10 000 50 000 Mass  Lang will a 25 & W Waitress  Maria 34 & W Servant Sweden xx  Holbrooke £ G 56 m W Inc Agent Mass  Geo O 20 m W 1 <sup>2</sup> rof Languages  Rochette Francis 40 m w Coachman Lelia 45 & W Servant Switzerland xx  Adina 36 & W Servant Switzerland xx  Witzerland xx
Whelon Cathan 29 & W Servant  12012 12012 12012 120 M W Carpenter Matilda 29 & W Keep House  Valentine & Ann 61 & W  Lang W 13 69 M W 10 000 50 000 Mass  Lannie 25 & W  Hawthorne Mary 20 & W Waitness Maria 34 & W servant  Holbrooke & G 56 M W This Agent Mass  Geo 0 20 M W 1001 Language  Rochette Francis 40 M W coachman  Lalia 45 & W servant  Misserland x x  Witzerland x x
Whelon Cathan 29 & W Servant  130bbs 12eter 32 m w Carpenter reatilda 29 & W Koep House  Valentine EAnn 61 & W  Lang Wm 13 69 m w 10 000 50 000 Mass Lannie 25 & W Hawthorne Mary 20 & W Waitress Maria 34 & W Servant  Holbrooke & G 56 m w This Agent m M 57 & W Keep House  Geo 0 20 m w 12nol Language  Rochette Francis 40 m w coachman Lalia 45 & W Servant  Miller Adina 36 & W Servant  Sireland x x  New York N
Matilda 29 £ W Koop House  Valentine £ Ann 61 £ W  Lang W 13 69 M W 10 000 50 000 Mass X X  Eannie 25 £ W  Hawthorne Mary 20 £ W Waitness England X X  Maria 34 £ W servant Sweden X X  Holbrooke 6 G 56 M W This Agent  Mass  Geo O 20 M W 12noj Languages  Rochette Francis 40 M W Coachman Switzerland X X  Lalia 45 £ W servant Switzerland X X  Adina 36 £ W servant Switzerland X X
Matilda 29 £ W Koop House  Valentine £ Ann 61 £ W  Lang W 13 69 M W 10 000 50 000 Mass X X  Eannie 25 £ W  Hawthorne Mary 20 £ W Waitness England X X  Maria 34 £ W servant Sweden X X  Holbrooke 6 G 56 M W This Agent  Mass  Geo O 20 M W 12noj Languages  Rochette Francis 40 M W Coachman Switzerland X X  Lalia 45 £ W servant Switzerland X X  Adina 36 £ W servant Switzerland X X
Matilda 29 £ W Koop House  Valentine £ Ann 61 £ W  Lang W 13 69 M W 10 000 50 000 Mass X X  Eannie 25 £ W  Hawthorne Mary 20 £ W Waitness England X X  Maria 34 £ W servant Sweden X X  Holbrooke 6 G 56 M W This Agent  Mass  Geo O 20 M W 12noj Languages  Rochette Francis 40 M W Coachman Switzerland X X  Lalia 45 £ W servant Switzerland X X  Adina 36 £ W servant Switzerland X X
Valentine E Ann 61 # W  Lang W <sup>m</sup> 13 69 M W 10 000 50 000 Mass  Eannie 25 E W Maiss  Maria 34 E W Waitness  Maria 34 E W Servant Sweden XX  Holbrooke & G 56 M W Instead Mass  Mass  Geo O 20 M W 1200 Languages  Rochette Francis 40 M W coachman Switzerland XX  Adina 36 E W Servant Switzerland XX  Witzerland XX
Lang W <sup>m</sup> 13 69 M W 10 000 50 000 Mass  Famile 25 F W Maiss  Maria 34 F W Servant Sweden XX  Holbrooke 5 G 56 M W Inst Agent Mass  Mass  Geo O 20 M W 1200 Languages Mass  Rochette Francis 40 M W coachman Switzerland XX  Adina 36 F W Servant Switzerland XX  Witzerland XX
Hawthorne Mary 20 F W Waitness England XX  Marid 34 F W Servant Sweden XX  Holbrooke F G 56 M W Interpolate Mass  Mass  Mass  Mass  Mass  Mass  Mass  Mass  Mass  Geo O 20 M W 12nof Languages Mass  Rochette Francis 40 M W Coachman (witzerland XX  Lalia 45 F W Servant (witzerland XX  Adina 36 F W Servant (witzerland XX)
Hawthorne Mary 20 F W Waitness England XX  Marid 34 F W Servant Sweden XX  Holbrooke F G 56 M W Interpolate Mass  Mass  Mass  Mass  Mass  Mass  Mass  Mass  Mass  Geo O 20 M W 12nof Languages Mass  Rochette Francis 40 M W Coachman (witzerland XX  Lalia 45 F W Servant (witzerland XX  Adina 36 F W Servant (witzerland XX)
Holbrooke i G 56 m W Inc Agent Mass  Maria 34 f W servant Sweden XX  Holbrooke i G 56 m W Inc Agent Mass  Mass  Geo O 20 m W 12nof Languages Mass  Rochette Francis 40 m W coachman (witzerland XX  Lalia 45 f W servant (witzerland XX  Adina 36 f W servant (witzerland XX)
Holbrooke i G 56 m W Inc Agent Mass m, m 57 f w Keep House Mass Geo O 20 m W 12nof Languages Mass Rochette Francis 40 m W Coachman (witzerland x x Latia 45 f W servant (witzerland x x Adina 36 f W servant (witzerland x x
Holbrooke & G & M W Ince Agent Mass  m. M & 57 & W Keep House Mass  Geo O 20 M W 12nof Languages Mass  Rochette Francis 40 M W Coachman (Witzerland x x Lelia 45 & W servant (Witzerland x x Adina 36 & W servant (Witzerland x x
m M 57 F W Keep House Mass  Geo O 20 m W 12nof Languages Mass  Rochette Francis 40 m W Coachman (Witzerland * *  Latia 45 F W servant (Witzerland * *  Adina 36 F W servant (witzerland * *
m M 57 F W Keep House Mass  Geo O 20 m W 12nof Languages Mass  Rochette Francis 40 m W Coachman (Witzerland * *  Latia 45 F W servant (Witzerland * *  Adina 36 F W servant (witzerland * *
Geo O 20 m W 12noj Languager mass Rochette Francis 40 m W Coachman (witzerland x x Lelia 45 F W servant (witzerland x x Adina 36 F W servant (witzerland x x
Rochette Francis 40 M W Coachman (witzerland x x kalia 45 F W servant (witzerland x x Adina 36 F W servant (witzerland x x
Adina 45 FW servant (Witzerland XX) Adina 36 FW servant (Witzerland XX)
Adina 36 FW Servant Switzerland XX
City Compa 30 M W Carrenge Proland 11
Ida 9 f W At Home New York XX
Robert s M W New York X X
Hagherly John 36 M W farm Laborer 300 Treland XX
inary 39 FW Keep House Ireland XX
Tolur 10 M W New York X X X
13 armand 6 m W New York xx
Dant 32 M W New York XX
susan 2 W New York xx

wheeler Good	141	M	W	merchant New York		
maria 13	38	2	13	Keep House Mass		
wml	15	M	12	New York		×
Mable	14	~	W	Mass		×
Fannie	11	*	10	New York		*
Anna		#	_	New York		×
Carolina		4		New York		*
Virginia		4	w	New York		*
Susan		4	12	New York		
Rosalind	- 1	2	12	New York		
memanus Betsey	38	2	W	Nurse Ireland		
	30	\$	W	Cervant Ireland		
Kuman Cath	30		W			
marcella	-	è	4			
13clia			W	corvant Ireland		
Palmer Karah		2	W	Servant England	××	
moredith Tane	22	F	147	England	××	
Bailey Adams	52	M	w	Merchant Mass		×
Caroline	35	2	w	16eep House Mass		
Walter		m		CalcuttaIn	dia	
Herlaert	11	M	w	Mass		
Susan	6	2	W	'New York		
Craig Mary		~		Servant Ireland	××	
Tobin Bridget		~		Cervant Treland	××	
Daigon Marqt		2		servant Ireland		
	-	E		,,,,,,,,,,,,,,,,,,,,,,,,,,,,,,,,,,,,,,,	××	
Clark Mary		E			××	
Roberto Alice				(ervant England	××	
Mangt		*		Servant England	××	
me wonald win		M		Gardener 1200 Ireland	××	×
fallain Patk		M		Coachinan Ireland	16 ×	
Keeley 13arthw	18	m	14	Apt Gardener	××	
Murrell Martin	30	m	13	farm Laborer Mississippi		*
Mary		F		Farm Laborer Mixixxippi Penna		
Julia A É		2		Connecticus		
mary ?		4		Connecticu		
				Completing	•	
Johnston John	31	14	13	Blacksmith 250 New York		
Phelse Jane		=		Keep Home New York		
Kabella		#		New York		
Augustus		M		New York		
Coanella		~	W	New York		
\$ · Ostrp_b				, our you		
Griffin James	50	m	47	farmer 4 000 15,500 12enna		×
Matilda		*		neep Home New York		
Sarah		#		At Home New York		
Ann	26	2	W	At Home New York		
Спартан Лак	32	M	ومه	Closen was as a state of the st		
		2		Clerquinan 400 Vermont		
many m	20	7	•	Keep House N Hampshi	72	
Arrowsmith Thos	45	m	W	Gardener England	××	
Annie	49	~	W	Keep House England	××	
13 ritton Chas		M		Hostler England	x x	
Riley Thomas	26	m	w	Apt Gardener England	XX	
Farrell Baniel		m		Carpentar England	XX	X
		6			~ ~	

mecredie Robt	45	912	10	farm Laborer	1 000	300	scotland		×
Agnes	40	2	43	keep House			(cotland		
Fannette	7	~	w				Scotland		
Tane		2					New York		
Thomas Albert	52	,81	13	Stable Man			New York		*
cnac	14	104	14	stable boy			New Jerkey		
Whalan Tohn	15	M	10	stable boy			Ireland	* *	
Francis Edwd	15	M	12	stable boy			England	* *	
, , , ,			•	,			m.64-0		
(week Mohn G	28	,114	w	Farm Overcear	65 000	500	New York		×
mary		~		•			New York		
willia		M					New York		
Frances	1	2	24				New York		
130ardman		M		Form hand			New York		
merritt Sarah	66	•	1.2	Servant			New York		
				cervant					
White Maria		2		_			New York		
Vandeman Daruu		74		Farm hand			New York		
Crook Uriah	16	M	W	farm hand			Ireland		
Carpenter Tonn H	31	M	ANT.	Farmer	20 000	1 475	New York		
kimma N	16	2	147		20 000				
		E		noch House			New York		
Phobe M		*					New York		
Ector allege Actor				6040			New York		
me Laughlan Kato		24		servant			Ireland	* *	
Furtong Chas	-17	M	•	Servant			Virginia		
13 muen Alex M	60	M	13	JM 10 1	20 000	40 000	New York		×
Louisa ?	44	F	w	was House			New York		-
Louisa A		E	_				New York		
Alax 7		M					Anode Island		
w sevingston		M					New York		
Christianson	14	3.0	• •				TOTAL		
Lohannia	37	=	447	Governecc			Ruccia	* *	
		2						0.20	
Clark Ann		Ē		Servant			England	**	
Clerinion Ann				ervant			Treland	**	
Hugher Mary		سيم		servant			Ireland	XX	
Rooney Lucan	21	=	W	sersant			Ireland	××	
Wright Green	46	M	17	Contractor	44 000	400	New York		×
Elizabeth		2					New York		
moses G		34					New York		
	10	2	4				New York		
Amelia	9	~	13				New York		
Gilbert	5	2					New York		
mary Ella		M		e			New York		_
racks on					25 000				×
Mullen Drin	39	-	W	Servant			Ireland		
Carpenter Benedict	74	M	~	Farmer	12 900	1.500	New York		×
Phabe	45	2	W				New York		
Phebe Fianc	24	7	W				New York		
13enedict Ti		m		Farmer			New York		
	24			Servant			Treland		
Allen Catha								XX	
Black Wm	40		•	farm hand			New York		

Benedict Carpenter

5 May 24 Sept. 1791 1873

Phebe Griffen

16 řeb. 12 April

1805 1892

married 18 October 1832

žither G.	31 Aug. 1833		Edmund Titus	15 Sept. 1858
Charles	7 Fan. 1836		mary W. Griffon	7 100c.
Tonathan Horton	7 June 1838	4 Feb. 1903	žmma m. Morrell	5 Oct 1864
Richard E.	20 Jan. 1841		mary w. Titus	17 Nov.
1°hebe ñane	11 April 1844	157ume 1932		
13 enedict .T.	11 June 1847	26 Feb.	Narah 13 rewiter	15 Kept. 1876

12 nebe Griffen dau of Toseph + Philadelphia (Miller) Griffen granddau of Toseph + Tane (Cornell) Griffen of Abraham + 12 hebe (Hankshurst) Miller

Edmund Titus

1831 d. 11 Oct. 1892

mary w. Griffen 10 Dec. Tames + matilda (willets) Griffen

1837 d. 2 mar. 1914

Emma. M. Morrell 6 Oct. 17. Nicholas + Mary (Mason) Morrell

1845 d.29 Dec. 1910

many w. Tikus

Narah 13 rewiter 2 vec. Noveph 13.4 Narah A. (Hutchinson)
1847 d. 22 Feb. 1901 13 rewiter

"vied - Carpenter, suddenly at Scarsdale, N.Y., Sarah 13 rewster, wife of 13 enedict T. Carpenter, daughter of the late Toseph 13. 13 rewster. Funeral at the Family residence, Scarsdale, Monday, February 25, at 1:30 12 m."

A three quarter contury after the name of Carpenter supplanted the name of Gedney transfer to third generation bid for continuance.

I April 1870 Bonedict and Phebe Carpenter conveyed that part of their farm lying between Mamaroneck Road and the White Plains line to their son Jonathan Horton Carpenter for \$ 15 000.

soon after diaster struck.

"In the fall of 1874 the residence of Benjamin Carpenter on the high ridge to the east of the post road, was set on fire by an incendiary and in a short time was burned to the ground together with numerous out buildings and barns and some live stock."

Scharf. 7. Thomas. History of Westchester County. Nol. T. 684

The calamity occasioned two unusual Carpenter Deeds.
Although original records of settlement of the estate
of Tionathan Carpenter had been recorded in 1862
both Tionathan H. and Benedict T. sought confirmation.
Two Deeds granted and given by Elijah Tompkins 1 July 1876
recount and review. Circumstance recited verbatim includes
"which conveyance was lost and destroyed by fire

never having been recorded "

"And whereas the said Richard Carpenter decd.

by his last will and testament devised his interest in the said premises to the said Benedict Carpenter"

"he the said Elijah Tompkins hath remised released aliened and Quit claimed and by these presents doth absolutely remise release alien and forever quit claim and confirm unto the said

Jonathan M. Carpenter

about one hundred acres "whereas the said 13 enedict Carpenter with Phobe his wife did by their Cortain deed of conveyance sell and convey to the said from than Il. Carpenter"

Benedict T. Carpenter
"Whereas the said Benedict Carpenter
by his last Will and testament did devise...
to the said 13 enedict T. Carpenter 77

941 - 337

1,7anuani, 1880 Benedict 7. Campenter for 1500 bought 58 acres from the Executors of Benedict Carpenter - Charles Carpenter, 7onathan H. Carpenter and Richard E. Carpenter. 13ounded

N 120ad leading from the New York Post Road to mamaroneck passing house of Alexander M. 13ruen and by land of Catharine 13. fish

E by said Road and in part by land of Catharine 13. Fish

by land of Green Wright

W by land of Lawrence 10 obbs and land late of William Tompkins now Mrs. Ann £. Coe and land of Gilbert Ward and the White Plains Road

974 - 87

.5 1) ecomber 1890 Phebe Carpenter, Widow of 13 enedict, signed 13 elease of 13 ower to 13 enedict. Carpenter on a tract "containing about sixty acres"— 4.5 part of Gedney. Carpenter farm and the remaining unsold portion of Griffen—Carpenter land. With 12 hebe is. Carpenter her witness she signed away "all her right litle and interest dower and right of dower without exception".

- N Road leading from the White 12 lains Post Road and passing the house of Green Wright (deceased) 10 mamaroneck and bounded northerly also by land of welecta Park
- t by said highway and land of welceta Park

s by land of G. Wright deceased

w by land of Lawrence Bobbs deceased and lands of Thomas Callan and Gilbert Ward and highway 1252.388

For the same dimensions 120 ft. x 583 ft.

to a stone wall

to family

Sister Esther C. Titus Wife of Edmund

13 rother 13 enedict T. Carpenter

including right and title to highway in front of premises

1262-33

In August of 1895, Elizabeth 7. Sackett signed as witness for an Indenture given by 13 enedict 7. Carpenter to Esther C. Titus her mother. The 13 eed concerns a Well which the two parties "agreed to dig, wall up and properly cover — a Well of water for their common use — the expense of the same to be equally divided.

when the Agreement was carried out, in order to secure a proper supply of water all or nearly all of the well and well house were upon the land of 13 enedict 3. Carpenter.

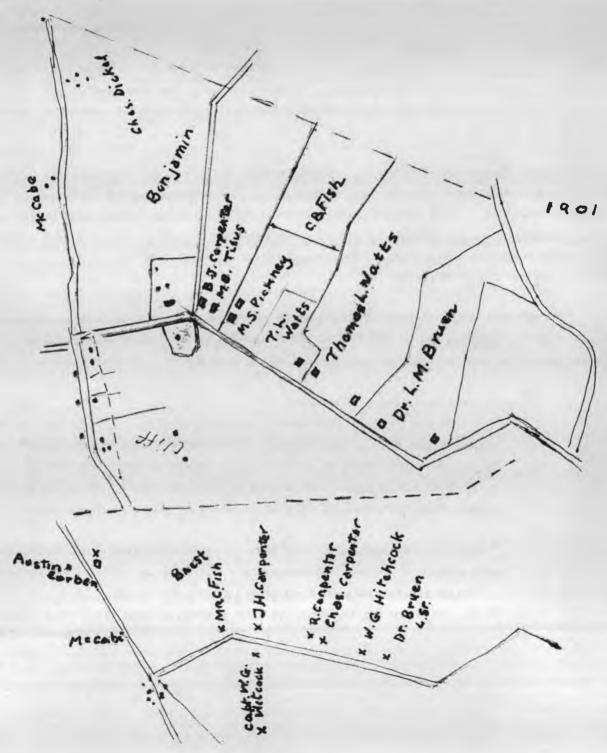
Therefore a covenant that

"Exther Titux her heirs and assigns --- at all times hereafter have the right of access to and beneficial use of said well and of drawing water from the same - as if the said well and well house stood entirely upon the premises of the party of the second part"

"this agreement shall be perpetual and at all times construed as an agreement running with the land — but that no part of the fee of the soil \_\_\_ shall pass or be vested in the party of the second part"

1415. 231

cornelius 13. Fish and Wife Emma A. conveyed two small parcels 2.136 acres along Garden Avenue and 1.452 acres along a new road to 13 enedict Fi. Carpenter 10 13 ecember 1900.



### Grandchildren

# 13 enedict and Phebe (Griffen) Carpenter

Famund Titus

Charles Carpenter

Conathan Horton Carpenter

Esther G. Carpenter mary W. Griffen

Emma M. Morrell

Rlizabeth

kua G. Jennie F. Mamie Bentha F. Lizzie Sarah Edith Richard E. Annie C. Edmund 7.

Richard E. Carpenter mary W. Titus

Benedict T. Carpenter Sarah 13 reweter

> Sarah Brewster Alice Hull Benedict Foreph

## Benedict & Children

The Carpenter name gradually, subtly replaced eventually was erased by repeated mortgage and piecemeal sale. cionathan H. Carpenter

+ wife £mma M.

13 enedict Carpenter

1 April

1870 5 7 000 100 acres

mig 518 - 330

The bounds recited in the mortgage bearing even date with 120ed of sale and quoted exactly trail changed history.

William H. Fish formerly Toroph Harfield £ Thomas Horton

formerly Azariah Horson formerly Jacob 13 onnett George Seaman

Fackson Wright formerly Thomas I. Cornell

w Highway

13enedict Carpenter

Emma M. Carpenter

Wife of Tonathan H.

1872 6 7 000

mrg Release 575. 154

Emma M. Carpenter

Henry N. Hamilton

8 10ec.

1/2 acres 1877 5 935 942 - 180

Jonathan H. Carpenter

+ Wife Emma M.

Hanry N. Hamilton

of White Plains

8 bec.

1877 5 935 1/2 acres 942 - 183

```
Tionathan H. Carpenter
              50
      John Park
      Stephen L. Underhill
3 Feb.
                         reserving
            $ 2 000
                       1 1/2 acres
      1883
                                Mtg 189-235
      Emma M. Carpenser
      John Park
      Stephen L. Muderhill
                         recerving
   Feb.
      1883 1 2000 11/2 acres
                                       789 - 239
      Monathan M. Carpenter
                   + Wife Emma M.
      John Park
      Stephen L. Underhill
                        reserving
9 sept.
      1885 : 6000 1/2 acres
                                       830-233
      Emma M. Carpenter
      John Park
      Stephen L. underhill
                         reserving
29 Sept.
     1885 One pollar 1/2 acres
                                       830-237
      Monathan H. Carpenter
                   4 Nije kuma M.
              10
      flizabeth W. Wright
                     Executors + Trustees
                          Samuel C. Wright
                          John M. Wright
                         recerding
 1 Fiely
                       1 /2 acres to
     1890
              6 000
                    Henry N. Hamilton
                                      960- 5
```

Emma M. Carpenter to Elizabeth W. Wright Trust. of 1 Tuly Mig 960 - 10 6 000 1890 M George E. Price and formerly Catherine 13. Fish Charles M. 13 enjamin (Priest and Benjamin) Thomas Horton formerly Azariah Horton Thomas Ryan Mrs. Fules Reynal formerly George Seamon Green Wright formerly Thomas I. Cornell Highway Emma M. Carpenter Tionathan H. Carpenter 29 Feb. Release 1892 1262 - 31 Mtq 518-330 Jonathan H. Carpenter + Wife Emma M. Benedict J. Carpenter 10 march 1892 : 2000 1262 - 33 Tonathan H. Carpenter

+ Wife Emma M.

Esther C. Titus

Wife of Edmund Titus

10 march 1892 : 2000 1262-34 ionathan H. Carpenter

† Wife Émma,M.

mary G. Pinkney

of City of New York

12 .com.

1899 : 100. 98.692 acres

1509. 290

13 ound names

N Esther C. Titus Benedict J. Carpenter Belecta Park

Thomas Horton mrs. Reynal

Thomas L. Watt formerly Welcome G. Hitchcock Thomas L. Watt formerly Charles Carpenter Thomas L. Watt formerly Mary Carpenter

w Road

ine 1/2 acre plot	Kold in 18 Henry	N. Hamilton	) Carpenter fa	mily ownership.
	·	+ wife	e mary A.	
	Frank	L. Townsend		
18	March			
	1880	One Dollar	12 acres	979-167
	Frank	L. Townsand		
		+ wife	Kittie M.	
	Mary	4. Hamilton		
24	march			
	•	One wollar	1/2 acres	979 - 188
	Sames	H. Moran		
		12050	eree	
	David	Cromwell		
		of m	hite Plains	
		v. Guar	dian Annie M	l. Kichardson
		Guar	dian Lewis Ri	chardson
	Mary !	4. Hamilton		
16	Oct.		4	
	1886	£ 2850 761	1/2 acres	1094.376

mavid Cromwell

4 Wife Fannia 10. of White Plant

mary T. Carpenter

of westbury, L.I.

3 Jan.

1907 3300 1/2 acres 1101-124

ману 7. Сагрениег

1 Musband Richard E. of scaredala

Mary G. Pinkney of City of New York

29 Nov.

1908 One Dollar 1/2 acres 1507 - 300

## southern Westchester Kail Road

At Heathcote Road and Palmer Avenue a low building, long familiar, faces Weaver Street. The outmoded style of the structure catchy with a two story section and red tile roof dates to yesteryears when it served Heathcote Stop on the New York, Westchester & Boston Railroad.

The abandoned Station, now Headquarters of The Scaredake Ambulance Corps, doubles as a memorial to more distant years. It was the first day of November in 1871 that the land on which it stands was purchased by the Southern Westchester Rail Road Company.

Special significance attaches to the purchase. That parcel is the only plot in 13 railroad land strips (kirting the Scarsdale bound that crosses the Town Line and locates in Scarsdale.

further, though the grant was given by Nathan Howard Tr.

the 203 acres are CORNELL ~ Cornell for seven generations.

Richard' Richard. Peter Peter's 4 sons

(Thomas Richard. Ebenezer. Haviland) Thomas ferris

ferris's 3 sons (Toseph Thomas T. Samuel B. Samuel B.

(amuel 13.'s Heirs (Arthur. Eliza. Rachel E. Hannah)

Eliza Cornell, Rachel E., Hannah and Husband. Sold the 102 acre farm to Nathan Howard Fr. 1 December 1869.

The Deed of 9 November 1874 that returned the farm, lost by default, to Eliza and Rackel E. Cornell excepts and reserves the parcel sold to the Rail Road Company.

959-203

Likewise the 12eed of 4 fanuary 1879
given by kliza Cornell and 12achel k. Cornell of Scarsdale
to klias 12arnes and Samuel f. Barnes of White Plains
repeats "excepting and reserving" land sold to the Rail Road.

959-203

## Land fold to the fouthern westchester Rail Road Company

16 Sept. 1871	William A. Passavant Wija Eliza oj Pittsburgh	\$ 1500	2 85 acres	Eastchestar Not. 82 ~ 75 788.326
1 Oct. 1871	fli Trott  4 Wife Lois E.  Tared Macy  4 Wife Paulines.	450	1 05 acres	Eastchester Vol. 82 - 75
	of Mow York City			788.320
1 Nov. 1871	Tane Barker Angeline Barker Sarah Barker Hoster Barker	260	1 19 acres	White Plains Vol.
	of white Plains		diagram	788 - 307
1 Nov.	Adele M. McCreary + Husband Tohn 13. McCreary	486	100 acres	white Plaint Vol. 82 - 77
	Tohn 13. McCreary		19 est.acres	vol.
1 Nov. 1871	Nathan Howard fir.  + Wife Frances T.  of New York City	1	2 03 acres	Vol. 82 - 77 New Machalle Vol. 194 - 261 Scardale Vol. 812 - 14
	of New York City		10	912- 14
10 Nov.	Rachel T. Cornell + Hurband Hanry Cornell	,	1 de acuer	New Rochella Vol. 82 - 77
	of New Rochalla			788-316
11 Hov. 1781	t wife Ann	500	2 02 acres	New Rochelle Not. 82 - 74 788 - 299
11 Nov. 1871	William (.Ackerman 4 Wife Phebe of Eastchester	100	100 Acre	New Rochalla Vol. 82 - 74 788. 303
18 Nov.	Pablo Toxe Cazanax 4 Wife Angela 12. of New Rochelle	500	1 410 acres	New rochelle vol. 792 - 5
21 Nov.	James Parrich	34	Lease	792- 24
1 fan. 1872	Patrick Gilligan 4 Wise Catharine of New York City	10	18 acre	New Rochalla Vol. B14 - 10
29 Jan. 1872	clark Bavic + wise Mary Ann of New Rochelle	490		Now 120chelle Vol. 82 - 77 799 - 4
25 April 1872	Andrew findlay  + wise Jane Anne of Lastchester	1000	1 3 acres	New Rochelle Vol. 83 - 13
	of ranconciter	764		812 - 217

No sooner sold than dire sinancial trouble beset that delayed, then halted construction work on the railroad. And the panic of 1873 brought collapse.

failure, nonetheless, did not cause abandonment which by express condition of sale required the land revert to grantor, heirs or assigns.

Long after, in 1905, the original Charter was sold. A new group took over management and in 1906 sold to New York, New Haven & Hartford.

In 1912 the New York, Westchester & Boston started Commuter Service. Trains serving East Scarsdale ran from the New York terminal at Willis Avenue and 133 Street to White Plains.

For a quarter century the Railroad operated, operated despite mounting difficulties.

Inability to extend the line to City Hall, deficits and increasing costs caused complete failure of the Railroad in 1937.

134 and by the property was dismantled and sold. During World War II the rails and gurders were turned into weapons of defense. The land was again sold for residences, for business sites.

Heathcote Station survived, stands an authentic reminder.

Moroph! Stephen & Morephs. Mohn! Mohn! John? Edward'

Tokeph Griffin 15 Mar. 29 Nov. 1868 1871

"I Toreph Griffin of Scaredale...

proved

I give and device all my Estate both real and personal to my beloved son Wichard H. W. Griffin and to his hoirs and assigns forever.

I hereby constitute and appoint my son Richard H.W. Griffin Executor of this my last Will and Testament."

Will 56 - 459

The calendar of events between 11 Francary 1869 when the Will was presented at court and its proving includes two related Land Records.

Richard H.W. Griffen and Wife Sarah E. mortgaged the "premises of which roseph Griffen died seized and possessed".

on 29 Tanuary 1869 for \$ 400 the 21 acres were signed to George A. Mallette.

### The bounds

- N 10 aniel Griffen
- E Charles Griffen
- & Griffen Avenue
- w John C. Griffen Waniel Griffen

Mtg 470. 201

The \$ 400 Mortgage of 1851 was discharged by Richard H.W. Griffen 6 February 1869.

## John C. Stephens. Toseph Tohn Tohn Tohn Tohn Edward

Tohn C. Griffin 28 Fan. 4 Feb. 1873 1874

proved

"Tohn C. Griffin of the town of Scarsdale

is a ooo at interest for Florence Eva 13rooks a girl we are bringing up (lunown by the name of Eva Griffin) to be paid when of age

Wife weborah L.

rent income interest and projet

of the remainder of estate

during her lifetime and

one half of the remainder of my property

the residue of my property
to my brother Thomas T. if living,
if deceased to his children
Stephen Griffin, Amy Carpenter,
Sarah E. Arnold and Caroline Griffin

the remaining fifth I give to my nephew Richard H. W. Griffin to his heirs and assigns forever

named as Appointed Executors Wife Deborah L. William Burling William Cornell

Will 72 - 183

Richard M. W. Griffin "the same premises + Wife Sarah Elizabeth of which William Cornell John C. Griffin 8 may 1881 ( 425 died seized " 49'2 acres 995 - 294 William Cornell + Wife Elizabeth "late of John C. Griffin" Sarah É. Griffen I mar. 1882 5 425 49 /2 ocres 1007- 256 William, A. Woodworth Referee Charles L. Schufferdecker 8 Sept. 1882 5 3 600 4956 acres 1016.385 Charles L. Schufferdecker + Wije Florence £. 13. Charles 12. Shepard 18 Oct. 1882 \$ 2 900 49.56 acres 1017. 39 Clara V. Shepard + Charles T. Shepard 13 radford Rhodes 28 Oct. 4956 acres
1511-332 1898 5 1 Charles De 13. Shopard Admr. Clara V. Shepard Bradford Rhodes 29 Oct. 1502 - 274 1898 3 420

Wilson 13rown Tr. Referee

13radford 12hodes

1 Nov.

1898 ; 3 360 768 49.56 acres 1.506. 96

### Elisha Horton

promises of Richard H.W. Griffin sold at public auction at the Court House in White Plains

Tames M. Fuller 7 Tune 1881 \$ 1 493.90

22 2 acres 194-328

Tames M. Ruller

+ Wife Jane A.

Charles D. Shepard

28 Nov.

1883 3 3 125

22 /2 acres 1036- 94

Charles 19. (hepard 4 Wife Clara V. Louisa Cahon

10 17ec.

1888 5 7 000

30 aeros by actual Survey 1152 - 297

Louisa Cahen to

Samuel 1200eff

24 April 1899 \$ 4 500

30 acres

Samuel 120, eff 4 Wife Fanny Quaker Ridge Estates 29 1900.

1909 \$ 1.

18.588 acres

# carpenter lawmill

The Carpenter Sawmill located on Weaver Street along the Scarkdale - New Bochelle border is included in the Collection of 12hotographs of historic local sites kept by Mr. Stephen L. Angell.



The Mill, property of Tokeph Carpenter of New Rochelle and Scaredale, then his son Tonathan Carpenter, was long a landmark.

The settlement of the estate of Jonathan Carpenter revives the neglected record of a certain 28 acres long a part of Carpenter held, searsdale owned land.

The plot appears out of unknowns. 134 location and description the 28 acres trace to the last Will and testament of william Griffen wherein he designates "two fields" at the Northwest corner of his farm for sale. Sold as 37% acres in 1793 by William Griffen's Executors to Hetty Griffen

M - 131

Again cold, part of 37 1/4 acres conveyed in 1797 by William Griffen and his Wife Hester to Isaac Horton for £ 300. The bounds repeat 1793.

N Benju Cornwel E William Griffen

& John Cornwel

W road from the White Plains to Scarsdale Friends Meeting House

M - 166

Isaac Horton married Margaret Cornell daughter of John and Alice (Williams) Cornell In 1807, Letters of Administration were issued at Bedford on June 19, granted to Margaret Horton, Widow of Isaac Horton late of the Jown of New Rochelle, and to Caleb Jompkins.

13 - 78

Next the land is on record divided. Each parcel betrays the other story. John W. Cornell, brother of mangaret Morton, mortgages to

Newberry Bavenport, Junic.
5 may
1815 < 700 28 acres
N Jeremiah Horton
E Benjamin Cornell

Cliver Second John Cornwell

ciohn Cornwell

Highway

Friends Meeting House to White Plains

meg Q - 22

1saac Cornell 23 July

N Teremiah Horton

Noah Tompkins Jornerly Oliver Second

John Cromwell
John Cromwell

Highway

w highway Friends meeting douse 10 White Plains

Meg 12 . 371

Teremiah Horton mortgages the other part to

Thomas Clapp

31 May

1824 Vollar 12 acres

1829 \$ 200 12 acres

1800 | 1300 | 1300 | 1300 | 1300 | 1300 | 1300 | 1300 | 1300 | 1300 | 1300 | 1300 | 1300 | 1300 | 1300 | 1300 | 1300 | 1300 | 1300 | 1300 | 1300 | 1300 | 1300 | 1300 | 1300 | 1300 | 1300 | 1300 | 1300 | 1300 | 1300 | 1300 | 1300 | 1300 | 1300 | 1300 | 1300 | 1300 | 1300 | 1300 | 1300 | 1300 | 1300 | 1300 | 1300 | 1300 | 1300 | 1300 | 1300 | 1300 | 1300 | 1300 | 1300 | 1300 | 1300 | 1300 | 1300 | 1300 | 1300 | 1300 | 1300 | 1300 | 1300 | 1300 | 1300 | 1300 | 1300 | 1300 | 1300 | 1300 | 1300 | 1300 | 1300 | 1300 | 1300 | 1300 | 1300 | 1300 | 1300 | 1300 | 1300 | 1300 | 1300 | 1300 | 1300 | 1300 | 1300 | 1300 | 1300 | 1300 | 1300 | 1300 | 1300 | 1300 | 1300 | 1300 | 1300 | 1300 | 1300 | 1300 | 1300 | 1300 | 1300 | 1300 | 1300 | 1300 | 1300 | 1300 | 1300 | 1300 | 1300 | 1300 | 1300 | 1300 | 1300 | 1300 | 1300 | 1300 | 1300 | 1300 | 1300 | 1300 | 1300 | 1300 | 1300 | 1300 | 1300 | 1300 | 1300 | 1300 | 1300 | 1300 | 1300 | 1300 | 1300 | 1300 | 1300 | 1300 | 1300 | 1300 | 1300 | 1300 | 1300 | 1300 | 1300 | 1300 | 1300 | 1300 | 1300 | 1300 | 1300 | 1300 | 1300 | 1300 | 1300 | 1300 | 1300 | 1300 | 1300 | 1300 | 1300 | 1300 | 1300 | 1300 | 1300 | 1300 | 1300 | 1300 | 1300 | 1300 | 1300 | 1300 | 1300 | 1300 | 1300 | 1300 | 1300 | 1300 | 1300 | 1300 | 1300 | 1300 | 1300 | 1300 | 1300 | 1300 | 1300 | 1300 | 1300 | 1300 | 1300 | 1300 | 1300 | 1300 | 1300 | 1300 | 1300 | 1300 | 1300 | 1300 | 1300 | 1300 | 1300 | 1300 | 1300 | 1300 | 1300 | 1300 | 1300 | 1300 | 1300 | 1300 | 1300 | 1300 | 1300 | 1300 | 1300 | 1300 | 1300 | 1300 | 1300 | 1300 | 1300 | 1300 | 1300 | 1300 | 1300 | 1300 | 1300 | 1300 | 1300 | 1300 | 1300 | 1300 | 1300 | 1300 | 1300 | 1300 | 1300 | 1300 | 1300 | 1300 | 1300 | 1300 | 1300 | 1300 | 1300 | 1300 | 1300 | 1300 | 1300 | 1300 | 1300 | 1300 | 1300 | 1300 | 1300 | 1300 | 1300 | 1300 | 1300 | 1300 | 1300 | 1300 | 1300 | 1300 | 1300 | 1300 | 1300 | 1300 | 1300 | 1300 | 1300 | 1300 | 1300 | 1300 | 1300 | 1300 | 1300 | 1300 | 1300 | 1300 | 1300 |

miq Y. 509 miq 32. 249
Teremiah Horton selk the same as 10 acres "more or less".

```
Teremiah Horton
             Elisha C. 13 loomer
        2 April
             1836 $ 700 10 acres
                                               68 . 542
           N Thomas Ketchun
           £ £ + 5 Tompking
           S Toseph Carpenter W Highway
            Elisha G. Bloomer
             Jacob Willets
        1 May
            1845 $ 500 10 acres
                                               111 - 161
            Jacob Willer
            Samuel S. Cornell
       23 April
             1852 ( 625 10 acres
                                               195 . 31
             Samuel S. Cornell
             Richard C. Cornell
proved 11 Sept 1867
                                       Will 54 - 442
             Richard C. Cornell
                         Frecutory of
                       Stephen S. Cornell
                           + Wife Sarah W.
                       Walter H. Cornell
                           + Wife mary C.
             Roy A. Swain
       26 Feb.
            1906 : 1 10 315 acres 1740. 259
          N Treupel
É schumaker
           1 Late of Carpenter now Toanna W. Purdy
          w weaver Street
```

Roy A. Swain

Matthew M. Looram.
28 Feb.
1906 : 1 10 315 acres

1765 . 187

Toseph Carpenter and Margaret (Cornell) Carpenter bid for Carpenter-cornell continuance by conveying property to their son Tonathan.

Jonathan Carpenter

Carpenter

Grandson

Cornell

Tonathan + Exther (Coles)

Tsaac + Sarah (Bennett)

Great Grandson

13 enedict + Abigail (Horton)

John + Alice (Williams)

Joseph Carpenter

+ Wife Margaret

Tonathan Carpenter

19 April

1872 : 1 000

110 acres New Rochelle

28 acres scarsdale

5 acres woodland Scarydale

13 ounds of the 18 acres

Richard C. Cornell

N Richard. Charles Carpenter

Charles Carpenter

W 12oad

839. 236

839- 236

Bounds of the 5 acres

1 May 1833

William 13. Mead

William 13. Mead

Road from

Friends Meeting House

Maurice (. Griffen

deceased

50 . 500

19 April 1872

William Archer

William Archer

5 noad from

Friends Meeting House

Peter E. Gallandel

deceased

839-236

Bronx River Domain

with nearly all Fox Meadow in his grasp Charles Butler added adjoining outlying land to West, to North.

The original Tompking Farms made his a long stretch of 13ronx River ~ lands along the Scarsdale bank, along the Greenburgh bank joining midstream.

The river, the railroad, the pipeline became lures as charles 13utler bit by bit enlarged a 13ronx River domain.

A Map of 1872 shows the Hartsdale Station area and land owners along Fisher Street Eastward to 1901 120ad.

1872 ~ the year Charles 13utler began a purchase run that spanned the score of years next ensuing.

Franklin Crawford + Wife Henrietta Charles Butler 15 Fran. a acres 1872 1 025 10 acres 807 - 64 Greenburgh between Bronx River and Kailroad Franklin Crawford + Wife Henrietta Charles Butler 15 Jan. 1872 ( 1 400 807. 71 Premises formerly conveyed by Brundage Iniffin Greenburgh to Bartholomen Lynt 21 August 1851 Charles Harris Phelps to Referee Charles Butler 5 July 1872 370 1000 acres 814-131 Greenburgh Lot No. 28 Map of Land belonging to Tohn & Coles Charles It. 17 helps to Referee Charles Butler 5 July

1872 : 1 061.55 10 00 acres 819 - 65 scaredale + Greenburgh Loss No. 18 + 19 Map of Land belonging to john (. Coles

> Charles H. Phelps to 12eferee

Charles Butler

16 July

1872 6 768.26 6 de acres 819 - 70 scaridate + Lot No. 16 Map of Land belonging to John 1. Coles Greenburgh

> Sold by Charles Butler to Welcome G. Hitchcock 16 November 1891 for 1 4055

1256 - 450

Catharine M. Hosier

+ Husband Benjamin F.

Charles Butler

8 June

1889 : 250 Lot at Hartsdale Station

1173-119

Lydia M. White

Widow of Robert White

Charles Butler Welcome G. Hitchcock

26 Oct.

1891 5 25 825 Lots 1282-13.15.21.22.23. 24.25.26.27

Harry M. Brundage Edward F. 13rundage

Carrie A. Brundage - Guardian

Charles Butler

11 Fiely

1892 5 275 Tract

between 13 roux 12 iver and 12 ailroad North of Toreph Carpenter

Carrie A. Brundage

Widow of Robert F. Brundage

Charles 13utler

11 July

1892 Sum of \_ Quit Claim

1277- 126

Mary Ann Butler

Charles 13utles

Walcome G. Hitchcock

24 10ec.

Greenburgh

1892 (14 000 Tract 1297-386 running along southerly side of road leading from Hartsdale to scarsdale follows brook as it winds and turns 165 feet bounded westerly by railroad track

Charles F. Butler

Mary Ann 13utlor - Guardian

Charles 13 utler Welcome G. Hitchcock

1892 (1000 Tract

1297- 387

Greenburgh

triangular piece of land

conveyed by James Stark to Timothy Butler 8 June 1885

Annie E. Morrell

of Frank A. Morrell deceased

Charles 13utler

30 Tan.

1897 5 1 500 Lot

1448 - 441

Greenburgh

near Hartsdale depot

between Pipeline Road and Rail Road

Singled out for particular mention the 12ced of 1891 when Charles Butler and Welcome G. Hitchcock became co. Owners of certain Powder Mill Property. The long delayed ownership traces to July 5, 1872 involves lands lost by Ernst f. Haubold, lost by John s. Coles. Interim records hold the fate of the Mill.

5 July 1872 Charles Harris 12 Holps, Referce, signed three Deeds, conveyed to Robert White Lote 24.25.26.27 20 00 acres for 17901.70 4 63 acres for 795.60 Lot 23 813 - 258 15 100 acres for 3.596.35
16 100 acres
9 100 acres Lots 13.15 14.17 21.22 813- 162

23 October 1876 Edward W. Anderson, Referee, at public auction in White Plains conveyed mortgaged premises to Robert White.

24.25.26.27 20 50 acres sor \$1 000

4 63 acres

922 - 283

12 obert White of the City of New York gave a Lease on the property 7 march 1879 to the Leago Brothers of the City of New York ~ Thomas A., Edward and Henry F.
The Lease was for a term of three years from May 1, 1879.
The yearly rental, 5 400, was payable in advance monthly.
In case of default the right to reoccupy the premises was reserved. The privilege of extending the Lease for an additional two years at the same rental by written notification on or before 1 February 1882 is cited in the bargain.

The Leave includes "all buildings on the said land and all rights to the Bronx River (for Mill purposes) attached to the said Twenty Five Acres and known as a part of the old Powder Mill Farm"

that the parties of the second part
are not to cut down any trees
may trim fruit trees
quit and surrender premises in as good state
and condition as reasonable
be excepted from damage by the elements
make all repairs to said buildings
leave all improvements they make

40 the House and 13 arm

970-196



Apposite that the year the mill wheel last turned and abandoned buildings were eventually torn down is the claim of uncertainty.

Leggo Lithographic Works revive memories, bring recall the waters of the Bronz ran purple 7.





The mill Pond above the 12 am

134 his Will Charles 13 utler bestows his Estate with the words "I give, devise and bequeath all my real and personal property of every kind and description and wherever situated to my Baughter Emily Ogden 13 utler

--- and I appoint her executivix of my will."

Will NYC 356. 341

The Will proved 22 December 1897 transferred title.

An Agreement between Emily 0. Butler and scarsdale Estates dated 10 May 1910 declares

" the parties are now the owners as tenants in common of three certain pieces of property situated in the towns of Scarsdale and Greenburgh --- known as the White Property, the Anthony 13 yrne Property and the Ward Property.

The White Property being part of the Lands formerly of John Coles, and being Lots 13.15.16.18.19.21.23.24.25.26.27 and the so-called Depot-lands."

1925- 405

The Agreement citing restrictions and uses is signed by Emily O. Butler and Robert E. Farley, President of Scardale Estates.

Soon thereafter Emily 0.13utler sold all her undivided one half interest of 12owder Mill lands.

Emily 0. 13utler to {carydale Estates | Tuly

Scarsdale and Greenburgh

1910 \ 100 65.913 acres
6.579 acres

1925 - 412

Another Agreement signed 3 December 1912 concedes "the so-called Greenacres Tea House, now existing and maintained on the parcel of land described in schedule No.3 annexed to said agreement, shall not be deemed to be a violation of any of the restrictions in said agreement contained, but this stipulation or provision shall not be construed to permit the sale of spirituous or intoxicating liquors in said Tea House or in connection therewith."

2010- 20



Greenacres Tea House

Powder mill House

## Alexander Baxter Crane

In the year 1873 Alexander Baxter Crane came to scarsdale, came as a person of prominence. He had campaigned vigorously for the election of Abraham Lincoln. He had served with distinction in the War between the States. Captured and held at Libby Prison he was freed by exchange May 5, 1864.

At the Wark end he married Laura Cornelia Mitchell daughter of his law partner.

1'iece by piece Colonel Alexander 13. Crane and his Wife Laura C. Crane acquired the Carmer property lands once Popham and Morris - Popham

On 9 May 1873 Laura C. Crane bought 8 00 acres for \$ 17000 from Susan 13. Nelson the property she purchased from Apollo, 12. Wetmore and wife mary.

With the purchases by Alexander 13. Crane in 1881 from Mary M. Carmer and in 1883 from Phebe Mc Donald ne and his wife owned all the land originally conveyed to Charles Whitehead Carmer

William H. Popham

4 Wife Sarah H.

Charles W. Carmer

1 June

5 acres 1850 4 1600 rood

168 - 225 7 perches map 81 - 13

William (. Popham

+ Wife iane

Charles W. Carmer

1 June

1855 4 1 900

9,00 acres

306 - 199

Map 81 - 43

Charles W. Carmer

+ wife Mary H.

Apollo 12. Wetmore

4 Nov.

1859 \$ 18000 951 acres

450 . 33

Apollos R. Welmore + Wife Mary Tiano Cammann

28 July 1860 : 5000 3 60 a.

Apollos R. Wermore + Wife Mary Susan 13. Nelson 1864 \$12500 8 00a. 1873 \$ 1. 3/2a.

Apollor R. Wetmore +Wife Mary Mary M. Carmer

572-354 Map 82. 42 533 - 283

864- 69 May 82. 31

Tane Cammann to 120bert C. Popkam 2 May 1866 Leave

Sucan 13. Nelson mary M. Carmer

9 May

Wife of Edward D. Wife of Charles W. Laura Cornelia Crane Alexander 13. Crane 1873 117000 8 0 a. 1881 6 600 3 /2 a.

607 - 169

838. 430

996 - 92 map 84 - 4

Phobe Me Donald Alexander 13. Crane 4 Oct. 1883 (3200 3.61a.

1033. 300 the same premises Apollos R. Wetmore conveyed to Tane Cammann, mother of 12 hebe Mc 12 onald

In keeping with long established Scardale tradition Laura C. Crane bought a farm in Greenburgh. Its bounds extended from Central Avenue to the middle of the river 13 ronx. She bought the 104 537 acres from James Kearney, widower, 19 march 1891 for \$15000. The Kearney title dates 18 march 1891 given by Thomas Nekon and Wife Corneliak. The farm comprised two parcels

one conveyed 17 October 1868 by Executors of Gilbert Underhill to William Nelson, the other a gore of land conveyed to William Nelson by Albert S. Leviness and Wife 27 November 1868. The same two parcels were conveyed by William A. Hunt, Referee, to Thomas Nelson 21 October 1885.

1230. 105



Underhill Tavern became Crane Farmhouse
The stone work is unique
exposed stone chimneys mark each end of the house
stone walk encircle the yard
stopping stones lay a path around the house
great stone slabs fashion a walk the length of the porch
the center stone measures 5/2 ft. by 7 ft.
all stones so large that oxen must have pulled them in place

childhood memories recounted by Laura (Crane) Burgess report the arrival each day at Holmhurst of the Farmer his norse cart loaded with fresh vegetables.

9 september 1885 Alexander 13. Crane purchased 2/2 acres for \$1000 from Lewis C. Popham and his Wife Annie 7.
1069-68
Map 84. 40



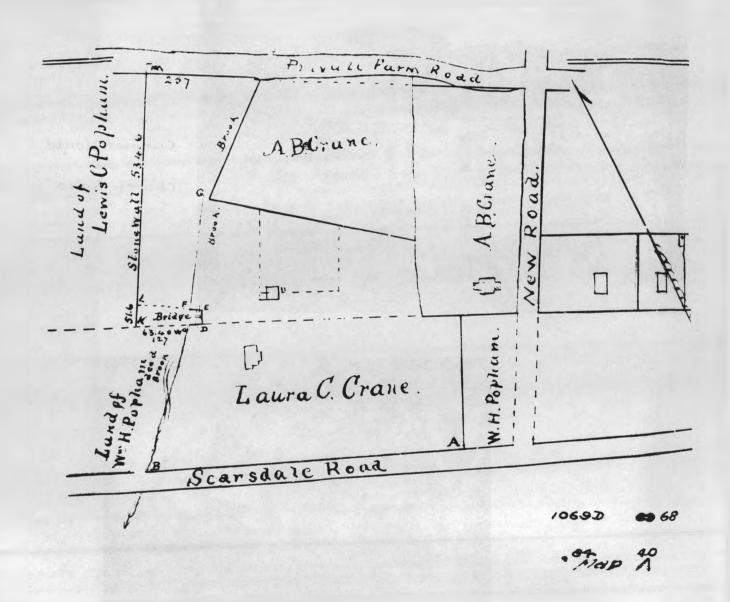
tarmer House on Church Lane



Carmer House on Old Orchard was turned into the Crane Mansion Which became Trinity Lutheran Church

Tiune 1892 Laura C. Crane received the weed from Henry 7. 104kman, Referee for Heir of William H. Popham, which added Lots 2 and 3 struck off for 5 4 500 to i. Lenox Popham, G. Morris Popham and Eliza H. Popham and conveyed added 499 acre and 4 76 acres to the Scarsdale estate.

Map 10 - 1



Will of resse fisher

Tesse fisher of the Town of Scaredale signed and published and declared his Will the 5th day of October 1862. Proved before Owen 7. Coffinthe official seal was affixed "the 12th day of December A 10 1873".

Therein he gives and bequeaths

"--- to lesse fisher Palmer son of Thomas Palmer my wife's brother the sum of Two hundred Dollars to be deposited by my wife in a Savings Bank and to be paid to him with the interest accumulated thereon when he shall become of age, or in case of his death before that time then to be divided equally among the other children of Thomas Palmer

... to Exther 10. Palmer and Tames F. Palmer and Thomas Palmer being the sister and brothers of my wife, the sum of One Hundred Dollars each

--- to my wife many 13 in lieu of her dower the sum of One Mousand vollars, also two cows one horse and all my one horse wagons together with all my household and kitchen furniture

... to my wife Mary 13 all that portion of my farm in the town of (caredale which is bounded on the North by the highway leading from the New York Post Road to Hark Corners, on the East by the New York Post Road, on the Couth by land now owned by F. M. Grath and on the West by land of Charles (. 13 utler including all the buildings upon it

Also four acres of my woodland including the lane leading to it on the East side of the road leading from White 12 lains to New York, and bounded on the North by land of Lawrence Dobbs

said portions of land to be held by my wife Mary 13. during the term of her natural life or till she shall marry again

I hereby direct my executors at the decease of my wife many 13. or in case she shall marry again to sell those portions of my lands which I have bequeathed to her and to divide the proceeds in the same manner as in the next section is directed for the remainder of my estate.

I do further direct my Executors as soon after my decease as in their judgment it can be done to good advantage to sell all the remainder of my real and personal estate of which I may die possessed and divide the proceeds into two equal portions and to pay one half in equal parts to the children of my deceased nephew Richard Cornell, and the other half in equal parts to the children faif in equal parts to the children of half in equal parts

I do hereby appoint my wife Mary 13.

and Stephen Griffin and Charles Carpenter

Executors of this my last will and Testament

with full power to Carry into effect all its intentions "

File No. 110-1873

State Consus Records
trace the decline of Scarsdale as farm land

	Peopl	a				Lan	id in	Acr	es	
	Ench	abitants	Im	prove	d		M	eadon		Value
		Owner	: 11	nimp	roved	120	stur	2 20	odland	L
1835			3 03							
1845	341		4 39	1						
1855	445	45	280	1 1	132	97	T	786		427 140
1865	557	61	3 16	8	948	1 26	14	993		712 800
1875	529	94	2 56	6	875	50	3 1	207	531	630 500
	Crops	in 13 ush	ais						Тонк	Vounde
	13 uc	kwheat	Oak		Wh	eat	ĩ	шнір	•	Honey
		Corn	-	Rye		Pote	atoes		Hay	Grapes
1835									10	
1845	724	8200 A	1 495	1 45	2	5	265			
18.55		5 982 1	1 376		10	54 2	080	139	5 1225	435
1865		6 435	1 898	1850	)	7	872	2570	1436	730
1875		5 145	490	2 668	3	5	275		1635	6.375
				e and						
	Neat	Cattle		Horse		_				itry-Eggs
1835	472			84		524		46		
1845	420	21,3 mi	leh.		-					
1855	315	190 mi	rking	116	-	161	636	32	5 5	1 853
1865	322	60 ox	2H	142	-	214	363	21	9	1 325
1875	259	149 mi		131			321	17	τ	3 358
			C	ther	Prod	ucts				
	Home	5khrni	Milk	120	iry 13	utta	l.	App	les	Cider
1835										
1845	262			,	8 63	5				
18 55		19	.540	1	7.33	9				
1865		2	800		214	.3	5 :	512	13 663	450
1875		4	925						37 97.5	
	yd.		al.							bbl.
The Sp	inning	Wheel, so	et in th	e cor	ner,	turn	red a	geni	ine A	ntique.
										60+661.

Will of John Morrell Fir.

Heirs of John Morrell of Mamaroneck reappear in after years, reappear in the Will of his son, John Morrell of Mamaroneck. His last Will and Jestament dated 22 June 1875, proved 11 August 1875, sets the juture course for Morrell holdings. Clause Seven relates to the scarsdale purchase from William Morrell in 1859.

"I give and device to my said Nephew John Morrel Burtis the use and enjoyment of the farm owned by me situated in the town of scarsdale in the County of Westchester known as that part of the Banker farm and containing about forty seven acres of land until the said John Morrel Burty shall attain the age of twenty-one year, and when he attains the age of twenty one years I give and device said farm to the said John Morrell Burtis to have and to hold the same to him his heirs and assigns forever and in case the said John Morrell Burtis shall die before attaining the age of twenty one years then I give and devise the said last mentioned farm to the oldest living son of my brother William Morrell who may be living at the death of said John Morrell Burtis."

will 75. 501

Brothers

Paniel

Nicholas, deceased

Robert N. Morrell

Emma Morrell

William

Franklin M. Purdy
Ann, Wife of

David T. Burtis
Nicholas Burtis
David Burtis
Tohn Morrell Burtis
Morella Any Burtis

more than a quarter century later the 47 33 acres again on record are sold for 5 12,500.

Maxel May 13 urtis by Special Guardian George A. Willetts gave a 12 eed to Walter F. Sheridan of the City of New York.

1692 - 437

The same day, 11 June 1904, Mary E. Burtis, Widow of John M. Burtis signed Release of Dower.

1682 - 436

### Centennial School 1876

Coincident with the hundredth anniversary of Independence a new School was built.

Told with dollar signs the land acquired in 1874 for shood and in 1875 s 2 500 voted for the building. The construction begun in February 1876, directed by a 13uilding Committee. 13enjamin F. 13utler, 13enjamin Carpenter, 12eter 120bbs, Tames Mc Cabe and John Read. was completed by september 1876. The school opened with an enrollment of 49. The average attendance numbered 19. Miss F. Harriet 12strick was teacher.

The building 30 ft. x 50 ft. combining stone and wood and slate was made more picturesque with porch and bell tower. It fronted the old Post Road and faced due West. The basement designed for Town use, Meetings and Elections was entered from the East. The schoolroom on the ground floor was equipped with "modern school furniture". The lost was unfurnished. The bell cost twenty dollars.

Not the little red schoolhouse of tradition this frame clapboarded structure with slated roof was painted gray with trim

Of the school it replaced Allan M. 13 wher writing ten years later reports no trace remained save portions of stone foundations. The old two story unpainted building 20 ft. x 25 ft. he states had been moved to the North side of the road to Hartsdale and made into a dwelling house.

The school new in every way except for name.

fox Meadow school

When the Post Road was widened and improved in 1879 the schoolhouse bot became a triangle bounded by the road to Hartsdale (fenimore) old Post Road (Tompkins) and new Post Road.

Year	School Trustees Clerk	Cost	Library 13ooks	ĩeacher
1870	Philip Waters , Tames McCabe , Tohn Carpenter 13 onjamin Palmer	\$ 500	•	≆liza Alqood
1880	John H. Carpenter Peter M. 190bbs	796.25		miss Ameigh
	Gilbert W. 130bbs			
1884	13avid A. Wood 13enjamin J. Carpentor F. W. 13rooks Gilbert W. 13obbs	841.25	250	Misspartand





Cornelius 13errien Fish
3 Aug. 19 Nov.
1854 1931
Emma Atkinson Popham
26 Oct. 18 Feb.
1855 1932
Married 19 march 1879

Lewis Pophar	n Fish	m. Mary Ruger Whitney	25 April
3 Tan.	11 May		1901
1880	1926		
Stephen 13 aye	11 Mayl 1926 urd Fish	m. Helen Everett Smith	9 Oct.
3 March	13 Tan.		1907
1881	1927		
	rtlandt Figh	m. Leontine Marie Suce	14 Sept.
			1907
1884 1884	1943	m. Florence Roselle Coolidge	e 16 10ec.
			1922
Anne Flemin	9 fish	m.īdward Albert 13 rittain Willmer	9 Feb.
25 April		Willmer	1918
1886			
Alice sodgwi	ck fish	m. William Oscar Farvis	8 Sept.
8 Nov.		*	1909
1887			·
Rutgers Fish	•	m. Lucille Singleton	2 Tune
12 March			1933
1891			
Margaret 130	rekman fish	m. 13 <b>er</b> n 13udd	210ct.
7 pec. 1894 120rothy sets	2 Sept.		1914
1894	1452		
120 rothy sets	on Fich	m. Weyland 17 feiffer	1810ec.
30 Copt.			1920
1896	1964		

# , Map of the Old White Plains Post Road Improvement

### Commissioners

Stephen S. Marshall T. 13. McCabe W. L. Sykes, Tr. Cornelius Corson

Horace Loomic Engineer

### Town of scarsdale

		4 February
		187
H. Voris	.50	Acres
Oliver Hyatt	. 06	
Thos Barry	. 66	
Geo. P. Nelson	. 033	
1)rake	. 031	
John Alstyne	.041	
Geo. Burgess	.017	
Chas. 13utler	. 063	
L + 12M. 120bbs	. 21	
resce Fisher	1134	Sq. Feet
L. 130bbs	1.8	Acres
W.1? Tompking	. 55	
G. Ward	. 412	
13. Carpenter	. 56	
W.H. Fish	. 5	
John Reid, Jir.	. 15	
	. 58	
James C. Cole	. 24	
-		

Tin case 100 - 19

Fish Estate

Abraham Keteltax Lich born 12 December 1784 died 5 October 1828
Catharine 13. Fish born 11 September 1798 died 3 December 1883
William Hanry Fish born 26 September 1821 died 23 November 1875
Catharine 4. Fish born 5 June 1823 died 16 September 1888

William H. Fish died Intestate. The Administration of his Estate was granted to his Widow. The Inventory filed presents farming in the last half of the 19 Century.

Despite.		Charles and Market
	articles Inventoring	7
	Horses 410,00 each	130000
	Harness baddle and Sleigh Bells	5000
	Sleighs 825,00 Each	5000
The Control of the Co	Dight two Horse Spring loager	3500
	Jagger Wag on	3500
	Hatform Spring wager	12500
	Hay Wagon andbox	40.00
	Of Cart	2000
	Ladders !	250
	Horse rake	1250
A	Mowing Mashine Thous and Harrows	4000
1,	Bows \$3 7,50 Cash	20 00
	ball	150 00
1/4	Trons of Hay in Shell to her low	1000
1	Hay butter	500
	Bil 2 11	0/1-
	Rotals	897850
	1	5676
	George & Brish's Noto	12500
	Bash in Bank	392 84
	bash on hund	149 16
	79.5	1702 16

In addition to the within enumerated articles exempt from appraisal, the appraisers in the exercise of their discretion, pursuant to the Statute, set apart the following articles of necessary household furniture, provisions, and other personal property, for the use of the widow and minor children of the testator, the same not exceeding in value One Hundred and Fifty Dollars.

Each Allowed widow	DOLLARS.	CENTS.	
n use of Middon	730		

Dated this 23 day of Desember 1875

Jonathan Holas pender Appraisers.

An account filed by the Executors of Catharine 13. Fish her son\_in\_law William Foulke and her son s. 13 ayard Fish along with their request to resign in favor of Cornelius 13. Fish

and Cortlandt fish continues the story.

1		From Catharine A. Fish, proceeds of	
		pale of furnitive, carriage and other articles of personal property at farm Westchester County.	135 95
	21		
,		apl 1 lease of farm	50 00
Way	11	do May rent. do	50 00
June	24	do June do	5000
July	20	do July do	50 00
ang		do aug, do	5000
Left.	23	do Sepet do	5000
Oct.			5000
Sec	21	do on ge of the. do	3600
Sec	5	do do do do	1400
Febry	2	do do Sec do	2500
"	9	de de de eto	2500
the	2	de to any to	3200
n	18	de de de do	18 00
	31	do to Ferry do	5000
at:		do d'Asch do	5000
1 ay		do do apl do	3000
"	26		2417
"june	3	do do May do	4410
(		William Foulte and & B Fish extrustes for	
			24 2 51
		Cost Fish under residuary clause of Well	
		forward	5107625

	1	Coloda Da B	forward	\$1076	· ·
		Showing all payments made by pa	id Tructor	AL SELEN	
		on account of paid Frust			
1885		or section, by passes			
		School Fax for 1884 on James at Scaredo	le \$1852	25 1 15	
1 ch	6	School Fax for 1804 on farm at Scaredal Collector of Faxes, Fown of Scaredale These	Listila		
		of 1885, State, County and Foron	11411		
	21	I. Spruding, brokerage on leaving farm to			
		F. Kurst	30 00		
lune			\$000	100	
V	25	Caltrarine N. Fish on af of income - I W. Lobbs. Overseer of Nighways, 13 days			
		labor ou road	1300		
luly		Caltarine N. Fish on of income	5000		
dug	14	do do	5000		
Sepi	12	do do	5000		
Och	7	do do	5000		
Nov	12	do do	5000		
Dec.	8	do do	5000		
Jarry	3	& W. Lobbs Far Collector, School teres on Farm			
		Por 1883	1947		
()		Catharine N. Frish on go of Income	50 00		
	1	Darius Vandemark, Collector Jakes on farm	- 1	Tollag	
Moh		Calharine N. Fish on ap of income	5000		
			50 00		
apl		Noue Ires. Co. premium of ins. for 3 yers on			
to will be	11	house te	3180		
	"	american Sus Go de	18 00		
May		Caltarine V. Fish on of of incomi	5000		
Luce		do	0834		
6.0.0		*	107685	1076	P5
	7			,	
L	Just	ed June 25th 1886			
		798			

Shortly after receiving their inheritance Grandchildren of Catharine 13. Fish began sale and resale of family real estate.

Catharine 13. Van Aktyne of Kinderhook, Columbia County, New York, and Mary A. Hamilton of Yonkers on 5 April 1889 conveyed "the undivided two ninth parts of several plots or parcels of land \_\_\_ in scarsdale"

"One wollar"

the other heirs

william H.Fiçh Of Kinderhook Cornelius 13. Fish

of Scarsdale

13 ayard fish, fir.

of Yonkers

Henrietta fish

of Yonkers

Cortlandt fish

of City of New York

C. 13 cekman fish

of City of New York

The detailed 10 ped specifies and reviews acquisitions 91 acres 1 quarter 2 rods Elizabeth Osbrey
2 acres 1/2 acres 28 rods 1 April 1850 146 - 19 1 April 1850 James D. Mc Cabe 441 - 32 • 22 acres 1 rood 22 rods
"all the land
• within said bounds" 31 Oct. 1860 13 arus C. Valentino 659 - 191 1 Feb. 1868 Caleb Valentine 688 - 202 . 1 acre 17 Sept. 1868 Nancy E. Palmer . 2 82 acres 729 - 15 .5 Oct. 1869

"It being intended to convey hereby all the right, title and interest of the parties of the first part in and to all the real estate --- of which the said Catharine B. Fish Catharine H. Fish and William H. Fish died seized." 1161-395

On 4 March 1889 George S. Fish of White Plains and Wife Flizabeth M. Fish for the consideration of \$1600 conveyed an undivided ninth share

40

Corneliux 13. Fish Honrietta Fish S. 13ayard Fish, Sr. Cortlandt Fish S. C. 13eekman Fish

The Deeds 5 April - 4 March are in charp contract. The one quotes from original purchase Deeds. The other describes by relating bounds in terms of current owners.

"... on the West by the New York Post Road on the North by Charles Dickels land formerly of John Read land of the estate of Vaniel Quinby Louis V. Sone and Thomas Ryan Rast by land of Johnthan U. Carpenter South by the Road leading from the said New York Post Road to Mamaroneck Just past the residence of said Johnthan H. Carpenter and Green Wright Containing one hundred and twenty two acres more or less.

also all that certain other piece of land being a part of said above mentioned farm situated on the south side of said road leading to Mamaroneck 13 ounded on the east south and west by land of 13 enedict is carpenter and on the north by said road containing three acres more or less

Also a small triangular strip of land situate in said town of scarsdale at the sunction of the New York Post 120ad with the old New York Post 120ad and 130unded on the east by the new New York Post 120ad wost by the old New York Post 120ad and 50uth by said mamaroneck 120ad.

1160 \_ 2

W. Popham Platt signed in witness.

The Deed was recorded 11 march 1889 by Toseph O. Miller.

The same description repeats in the Deed of 15 April 1889. for "One 12 ollar" Cornelius 13. Fish

Emma A. Fish his Wife and Others

Henrietta Fish S. Bayard fish, Fir. Cortlandt fish 7.C. Beekman Fish

convey their undivided shares

William H. Fish of Kinderhook

1165 - 55

Again, the same recital pattern is used in the wood given 10 January 1890 by William H. Fish of Kinderhook and Mary H. Fish his Wife confirming the premises to Cornelius 13. Fish for \$ 3000.

1191 - 20

				7		4	4
1880	6 4	el		Profession !		4	7
Census	707	8	Relation.	Occupation 1	. 13 irth	थ	Moth
•			2,004				
Carpenter Charles	WM			farmer	New York	NY	NY
mary	WE	,	Wije	Keeping House	New York	Penn	
Rua G	WE	16	Daughter		New York	NY	NY
Senne F	とな	1.3	naughter		New York	NY	NY
marij	WF		Daughter		New York	NY	MY
130rtha	WE		vaughter vaughter		New York	NY	NY
Lizzie Sarah É	WF	7.3	vaughter		New York		NY
Williams Enoch	13 M		scriant	Laborer	maryland	NY	MY
Williams Bavid	13 M		servant	haborer	Maryland	md	MY
13erry Moshua	13 M		corvant	Laborer	maryland	ma	md
wanzey John	13 M		cersant	Laborer	Maryland New York	NY	MY
vanzey Tane	13 E		corvant	pomertic	New York	NY	NY
			•		•	,,,,,	** *
Munzing Nohn	wm	60		Works in Garden	Wurtenberg	Ger	нанц
Hamali	WE		wife	Keeping House	Wurtenberg		nany
Robert	WM	_	Son	wheelwright	New York		emberg
Eliza	WF		Baughter	pressmaker	New York	- 4	enberg
Caroline	WF	19	paughter	••	New York		tenberg
Carharine	WF	17	Daughter		New York		renberg
ždward	mim	14	Son	Hostler	New York	<b>4</b> /w4	en berg
fuller frames m	wm			Hetired Banker	New York	NY	NY
Fane A	WE	_	wife	Keeping Home	New York	NY	NY
Kare H	WF		Daughter		New York	NY	NY
amoun	wm		SOH	*	New York	MY	NY
many s	WE		Daughter		New York	NY	NY
Comings Many W	WE	_	Niece	*	New York	NY	NY
Florence A	WE		Niece	And an are the second	New York	NY	NY
Spellman Samuel 12	WM		father in law	Retired, merchant	New York	NY	MY
Catharine	WF		mother in law		MEN ADLA	•	NY
Gorman John H	WM		Cervant	Coachman	New York		and
Mathew John Henry	13 M		servant	Coachman	New York		and
Ragan Karah	WF		Servant	Waiter	Virginia Ireland	_	Va
Lyon Catharine	WF		sorvant	Domestic	Ireland		and and
Gilgun mary	w=		servant	12 omestic	Ireland	Irel	4
stiles William H	wm	54		Commis Merchant	New York	Com	INY
mary c	WF		wife		New York	NY	NY
William Har	wm	19	Son	Keeping House	New York	NY	NY
James &	WF	1.3	Son		New York	NY	NY
George 5	WIM		Son		New York	NY	NY
Lattie H	WE		paughter		New York	NY	NY
Thomas 12	WM	7	Son		New York	NY	NY
Elis Margaret	13.4		Karvant	Domestic	Maryland		Md
haw Alice	134		Corvant	Domestic	Virginia	va	va
13 erry George	13,M		Sorvant	Domestic	Virginia	va	Va

Coill Cyrus	WM 44		farmer	New York	MY MY
CharlotteC	W# 39	wife	Keeping House	New York	אא אא
Annie	WE 17	wanter	* *	New York	NY NY
13 arnette George	WM 24	servant	Laborer	New York	NY NY
Glauson William	W M 34	cervant	Laborer	13 adan	13 adan
Classic of the contract		,,,,,,,,,,,,,,,,,,,,,,,,,,,,,,,,,,,,,,,		,5 00000	12 (440)
Mulchay George	WM 34		Laborer	Ireland	Ireland
Catharine	W# 36	Wife	Keeping House	Ireland	Ireland
Tiames	WM B	Son		New York	Ireland
Mary	W'E 6	wayhter		New York	Ireland
Cleorge	Wm 1	Son		New York	Ireland
William	WM 32	isrother		Ireland	Ireland
e interpretation	42		4 - 44 - 444		
Smith Facols	13 M 45	42:60	Laborer	maryland	ma ma
Sarah	MF 36		Keeping House	New York	MY md
margaret	ME 12	Daughter	*	New York	Md MY
Williams	MM 10	Son		New York	Md NY
Frances	me 8	13 aughter		New York	Md NY
tinina	MF 5	12 aughter	*	New York	Md NY
John	MM I	Son		New York	med NY
Karver Martha	MF 77	mother in law		.N Carolina	ine inc
Robinsan Eli K	WM 25			New York	NY NY
Gertrude	W# 21		Keeping House	New York	NY NY
Generude L		12 aughter	Manage of the same	New York	NY NY
Arthor		Con		New York	MY MY
		Kervant	Domestic	New York	NY NY
matthews Annie		Kervant	Domestic		Ireland
Walsh Kate		Kervant	pomestic	Ireland Ireland	Ireland
Cornell Henry	WM 47		Carpenter	New York	NY NY
Harriet M	WF 31	wife	Kadrind Home	New York	NY NY
12obecca C	WE 59	cistor		New York	NY NY
Griffin Richard Hw	WM 44		farmer	New York	al 4/ al 4/
Gregorie F	WF 41	wife	Keeping House		
Sarah E			7,77	Connecticut	
tennette	W = 20	12 aughter Kon	*	New York	NY Conn
staphen C	WMIT	•	5	New York	NY COM
houvisa	W4 13	13 aughter	5	New York	NY Conn
Sarah t	W# 4	Baughter	*	-	NT Conn
Oliver Catharine	WF 89	13 oardar	4	England	
flinn Nohn	win 40	Servant	Laborer	Treland	Treland
Griffin Charles	13m 48		famuer	New York	NY NY
Lydia A	WF 41	Wife	recoing House	Maine	me me
waniel	WM 19	Son	*	HOW York	NY Me
Alice	W# 17	Daughter	*	New York	NY Me
Charles W	WM 13	Son	×	New York	NY me
Johns	WIM 4	Son	×	New York	NY ME
William	wm r	Son	4	New York	NY Me
Amy L	W# 6	paughter		New York	
Auturk		ion	,	New York	NY ME
Author W				,,,,,,,,,,,,,,,,,,,,,,,,,,,,,,,,,,,,,,,	in fine

morrell Thomas	WM 36		Farmer	New York	MY MY
Sarah A	WF 57		Keeping House	New York	NY NY
marianna	WF 26			Now York	NY NY
Toceph C	Wm 20			NEW YORK	NY NY
Ketchum Phebe	WF 53	Aunt		New York	NY NY
Carpenter Ann E	WF 40		School toacher	New York	NY NY
	WF 62				
Glacking May			13 omestic	Treland	Treland
Vell Fritz	WM 45		Laborer	Witzerland	
Glouson Casper	W,M 28	Corvant	kaborer	Witzerland	(witz
Archar William	WM ST		Farmer	New York	NY NY
Sarah	WF 53	wife	Keeping House	New York	NY NY
£ seaman	WM 30	Son	Farmer	New York	NY NY
Laura	WE 28	Dau in law		New York	NY NY
Clara	WE T	Grand Dau		New York	NY NY
William	WM 4			New York	MY MY
Frank					
	WMI	Grand son		New York	NY NY
John	WM	Grand Son	a Saules as Esses	New York	NY NY
Ward Thomas 13	W.M 67	Brother in law	works on Jarm	New York	NY NY
Rily Peter	W.M 18	(cr)ant	Works on farm	New York	NY NY
12ily Elmer	WM 14			New York	NY NY
at at at minant	12-14 64		Farman	44 mm d = 44	
Purdy Robert	13 M 60		farmer	Maryland	md Md
Ellenor	13 F 65	wije	Roepurg Home	New York	NY NY
Tohnstone Ester	13 F 21	12aughter		New York	Md NY
Howard	13,M 1	Grand Son		New York	Md NY
White Hubbord	13 M 35		Laborer	N Campling	AC NO
		40160		N Carolina	
Maney		wife	Kooping House	Virginia	Va NY
Ocear	13M 7	son		New York	NC Va
may L	13 4 3	13 aughter		New York	NC Va
Andrew	13 M 2	Son		Naw York	NC va
Latten Harriot	13 4 67			Man York	MA NAS
Johnson Jerry	13 M 31		Laborer	Maryland	
Canala nd	13 F 3.5	wife			Md Md
Sarah M			Keeping Home	New York	NY NY
thenor	13.5 1	Daughter		New York	md NY
Tompking Elijah	WM BT		Farmer	New York	NY NY
klijah S	WM 49	Son	Farmer	New York	NY NY
Noah (	WM 45		Earmer	New York	NY NY
name C	WF 38	nou in law		New York	
Mary Co	WF 6		Koeping House	New York	NY NY
(arah E	A	Grand bau			NY NY
mary Louke	WF 4	Grand Dau	. The small	New York	NY NY
13 ennet George	13 m 20	cervant	Laborer	New York	NY NY
Williams Sarah	134 55	Cervant	Bomestic	N Carolina	We He
Dreher William H	Wm 48		Farmer	New York	
Martha	WE 49	wife	Keeping House	New York	
	W# 10	vaughter	The state of the s	New York	
Emma			Laborer		Tual and
Flanagan James	WM 45	Cardout	Laborer		troland
Hecker William	WM 25	Consent		New York	Germany
Kenan Kate	WF 25	Kervant	Domestic	treland	Ireland
Archer Eliza	WE 51		Keeping House	New York	NY NY
Sarah		12 aughter	1 ///	New York	NY NY

130atie 12avid	WM 48		farmer	Scotland	scotland
13eHa	WF 30			Scotland	scotland
Percy George	Wp4 17		Laborer	Scotland	<b>«cotland</b>
Logan William		servant	Laborer	New York	Ireland
		•		•	
Gibbons Tiohn	WM 42		Laborar	Ireland	Ireland
13ridget	WF 37	wife	Keeping House	Treland	treland
Anna	WF 13	paughter		r New York	Treland
Kate	W# 11	vaughter		* New York	Treland
Lizzie	WF 8	wayanter		* New York	Troland
John	WM 6	Son		x New York	Treland
James &	wm	Son		New York	Ireland
1 <sup>p</sup> hilice	Wm 1	con		New YORK	Ire Land
ratice		4000		,	2100000
Lojurgy Isaac	WM 58		farmer	New York	NY NY
Sarah	WF .55	wife	Farmer Kooping House	New York	NY NY
Sarah E	WF 27		10-11-11-11-11-11-11-11-11-11-11-11-11-1	New York	NY NY
Albert	WM 23	son			144 44
	we 18			HOW YORK	NY NY
Euch F		maughter		New York	NY NY
Trace ?	WM 15	Con		New York	NY NY
maria	W# 12	paughter		New York	NY NY
Foster William C	WM 25	Nephew	Works on Jarm	New York	אא אא
manua Ganna M	WM 42		Abla alcensite	***	<b>84</b> 444 <b>84</b> 444
morce George H Lentha		4.2i Ca	Blacksmith Koeping House	mass	mass mass
De n weet	WF 30	wije	Roeping Noine	maine	Ve Ma
Sweet John G	WM .38		Farmer	New York	NY NY
mary <	WF 37	wife	KoepingHouse	New York	NY NY
william m	WM 13	son	The state of the s	K New York	NY NY
	WF 11	• .		New York	
Fairnie	WF T	Daughter			
carrie		naughter		New York	NY NY
Hellie	WE 3	naughter		New York	NY NY
myer Sarah	W# 65	mother	44	New York	NY NY
Vendermak Darius	WM 34	corvant	Home Trainer	New York	יאי יאי
Haick con Thomas	WM 28	.cersant	Hostler	New York	Treland
Lucus George 13	WM 25		works in Garden	Now York	Ireland
Martha	we a	12:10	Kaaning Marke	Fueland	
martha	W# 19	rije	Keeping House	wind intrict	England
Galiger Robert	Wm 47		Overseer	Ireland	ireland
iulia	WM 47 WF 47	wise.	Keeping Home	Ireland	Ireland
Thomas	WM 21	(2)	works on Jarm	New York	
Baniel	12 -4 .4	You	wer more jets the	Now York	Ireland
_	WM 14		7	New York	Treland
Roger	WM 12	Con	7	new York New York	treland
maggie	ME 8	vaughter	*	HOW TOPK	Ireland
Rajerty Timothy	WM 32		Works in Gardon	Troland.	treland
Sucan	WF 33	wile	Works in Garden	Ireland	Ireland
	***	,-		210-0-0	<b>D.</b> O.
Carponter Benedict?	Wm 32		farmer	New York	NY NY
(arah 18	WE 38	Wife	farmer Keeping House	New York	NY NY
Carah	WF 2	Daughter	341.10.130	New York	NY NY
Alice	WF I				NA NA
	WE 16	baughter	Domestic	New York	NY NY
Daniele Many		cervant		'New York	Ireland
Whalen William	WM 16	cervant	Laborer	New York	Treland
Downg Cohu	Wm 40	servant	Laborer	Treland	Ireland
Carpenter 12 nebe	WE 72			New York	אא, אא,
17hebe ?	WF 35	naughter		New York	NY NY

Carpenter, ionathan H	WM 42		Tarmer	New York	NY NY
Emma pr	WE 34	wife	Keeping Howe	New York	NY NY
12haba M	WE 14	12 aughter		New York	NY NY
Ecter	WF 11	Daughter		New York	NY NY
12iehard K	WM 7	Son		New York	NY NY
Annie	WE 5	Daughter		New York	WA MA
Admond 13	WM 2	Son		New York	NY NY
Lemiox Henry	WE 30	servant	Laborar	Ireland	Ireland
Weldon Christopher	WM 31	servant	Labarer	Ireland	treland
Bunn James	Win 25	Boarder	Blacksmith	New York	NY Ire
Fetterman Mary A	13° 14	servant	Domestic	New York	MY MY
Fish Catharine H	WF 54		Keeping House	Now York	NY NY
william H	WM 32	Con	farmer	New York	NY NY
TC 13eekman	WM 29	Kon	13 anker	New York	NY NY
< 13 yard Jr.	WM 20	Son	Clark in Store	New York	NY NY
Cortlandt	WM 18	Son		New York	NY NY
Henrietta	WEIS	Daughter		New York	YN, YN,
Catharine 13	WF 84	mother in la	W	New York	NY NY
ã 13 eekinan	WM 62	13 rother in la		New York	NY NY
13 yard	Wm 51		w Real estate agent		NY NY
Emina W	WE 13	Niece		New York	NY NY
haura, A	WE 7	Niece		New York	NY NY
Colling Margaret	WE 18	Corvant	Domestic	New York	Ireland
Moran 13ridget	WE 60	Cervant	Domestic	Ireland	Ireland
weice occar	WM 18	Kervant	Laborer	Sweden	. weden
Smith Patrick	Win 25	Karvant	Laborer	Ireland	Ireland
, , , , , , , , , , , , , , , , , , , ,					
Lish Cornelius 13	WM 25		farmer	New York	NY NY
Emma A	WE 24	wife	Keeping House	New York	NY NY
Louis 12	WM 5	Soir	it in programme and	New York	NY NY
Chilluly Rosa	WE 17	Servant	Domoctic	New York	'NY 'NY
Chronial	. •			,	
Gilluly Frames	Wm 37		Laborer	Ireland	treland
codelia	WE 30	Wife	Keeping House	Vermont	VC V6
Annie	WE 11	vaughter		New York	tre V1
Katie	WE 10	vaughter		New York	tre ve
then	WF 8	Baughter		New York	Ire ve
Staphen	WIM 7	Son		New York	tre Vt
Many	WE 5	Daughter		New York	ire vi
Tames	WIM 3	Son		New York	Ire Vi
18osa		Daughter		New York	tre ve
					<i></i>
Durka Henry	WM 66		Retired farmer	1º muscia	Prussia
			Ornamental		* *
carr Oliver Howard	W m 49		Design Vainter	England	England
tesabella	WE 37	wife		New York	Coun Conn
tisabella	WE 12	Daughter	Kaeping House	New York	êng NY
Olmstead Ida L	WE 18	Niece		New York	Conn Ill
13 ruen Alexander M	Wm 70		natired voctor	New York	NY NY
Louisa	W# 49	wife	Keeping House	New York	NYNY
Louisa	WE 28	Daughter	,,,,,,,,,,,,,,,,,,,,,,,,,,,,,,,,,,,,,,,	New York	NY NY
Alexander .	Wm 25	Son		New York	NY NY
William S	Wm 21	Son		New York	NY NY
13rehm 12ora	WF 30	Servant	10 omestic	13 adan	13 aden
13 renen Sarah	WF 40	Servant	Domestic	Ireland	Ireland
13 генен магу	WF 35	Servant	nomertic	Ireland	Treland
13renen Tohn	Wm 35	servant	Coachman	Ireland	Ireland
6				2.0	

Wright Green	WM 56		farmer	New York	NY NY
zlizabeth	W= 44	wife	Keeping House	NEW YORK	NY NY
mover G	WM 22	son	Hoad Constructor		NY NY
laran A	WF 21	Daughter		New York	NY NY
					NY NY
Cullsert A	WM 19	Con		New York	
Zita	WE IS	Daughter		New York	NY NY
Elma	W# 9	12 aughter		New York	NY NY
Cypher Susan	WF 40	servant	Nurke	Now York	אין יאן
Koban Mary	WF 30	Servant	nomestic	Treland	Ireland
Hamilton Hanry	WM 30		Civil Engineer	New York	אין אין
Mary Adelia	W # 22	wife	, , , , , , , , , , , , , , , , , , , ,	New York	
Oneil Robert	Wm 19	<i>(ervant</i>		Tretand	NY NY Treland
011011		· · · · · · ·		L'I CLUTTE	reama
12016 Gillsert W	10 pt 33		Farmer	New York	NY NY
Tocephine	WF 23	wife		New York	England
thic L	WE I		Keeping Home		NY NY
		Daughter	1 also adat	New York	NY NY
10 ovel 10 aniel	WM 23	corvant	Laborer	New York	
Harriot John	Wyu 25	servans	Laborer	New York	NY NY
wobbs George	13 rt 23	resvant	Laborer	New York	NY NY
19 rewry William H	WM 21	Servant	Laborer	New York	England
fisher mary 13	WF 60	Widow	Keeping Home	New York	אץ אאן
Roed John	Wm 48		Farmer	New York	Tunt I
		42:60		•	Ireland
then Tane	W# 4.5	Wife	Heeping Home	Vermont	N4 N4
William P	WMIS	50H		New York	NY VE
Ella Tocephine	WF 12	1) aughter		New York	NY VE
John Adams	WM 6	son.		New York	NY VI
13 ailey Cynthia	WE 37	Concin		New York	conn Vi
me Lamara Mary	WE 35	Servant		Tretand	treland
13uffy Vatrick	W M 40	Cervant		Treland	Ireland
13arnes Ann	WE 44		Keeping Home	Ireland	treland
Mary	WE 21	1) aughter	school teacher	New York	Ireland
Rosa	W = 17			New York	treland
	WM IS	Daughter	Domostic		
rame		con		New York	troland
Anthony	WM 13	con		New York	treland
Horace	WM II	Kon		New York	Troland
Kate	WE 8	13 aughter		New York	Treland
tlla	WF .	naughter	*	New York	Ireland
Theil William	WM 54		Laborer	England	England
ñoann	WF 51	wile.	Kooping House	Ireland	Ireland
		II G	morphing mount	~	Lieund
Gilmay Michael	Wm 44		Laborer	Ireland	<i>ireland</i>
13 ridget	WE 44	wife	Keeping House	Ireland	Treland
Stephen	Wm 21	Son	Carriage l'ainser	New York	Ireland
13ridges	WF 20	Daughter	12 omestic	New York	Ireland
				New York	Ireland
rames michael	10 pt 15	Son			
michael	W pt 13	Con		New York	Ireland
Mary	WE 11	Daughter		New York	Treland
Kate	WE 6	Daughter		New York	Treland
imaddie	74	Daughter		New York	Ireland
Shaw Charles	Wm 37		Works in Garden	New York	NY NY
mary	WE 31	wife	Keeping House	New York	NY NY
Tiulia	WE 13	Daughter	*	New York	NY NY
Émma	WE 12	vaughter		New York	NY NY
Charles	WM 9	Son		New York	
Over 150	4	1	~	,,,,,,,,,,,,,,,,,,,,,,,,,,,,,,,,,,,,,,,	WA WA

reggo Thomas	10 M	42		vnotolographer	Canada	Canada
Cornelia	WE		wife	Keeping House	New York	MY NY
13 ell	WE		13 augliter		New York	Can NY
Edward	WM		13 rother	Photolographer	Canada	Canada
Henry	WM		13 rother	Photolographer	Canada	Canada
William	TH PL		Hephew	· no to to quap no		
Carpenter Trace			uncle		lanada	Canada
	W M				New York	N NY
Gorman küzabeth	WE	7.7	servant		rngland	England
Carlock John 13	WM	52		Caarea	Now Same	NA NA
of auton			43:50	Cooper	New Terces	NA NA
Nancy Addia	WE	45	wife		New York	NY NY
	-	17	Daughter		New York	NA NY
Hattie (	104	11	vaughter	3	New York	את הא
willie K	WM	8	con	5	new york	NA NY
Lillia L	WE	.5	wanghter		New York	N.T NY
Ward Gilbert	WAL	80	Father in law	tarmer	new York	NY NY
Harriet	WE	7.5	Mother in law		New York	NY NY
Stephen	WAL	42	13 rother in law	Carponter	New York	NY NY
42 - 4 - 2 (44) 41				~		ifor the
Ruer William H	win	44		Iron moulder	New York	MY MY
rane	WF	47	wife	Keeping House	New York	NY NY
many	WE	21	vaughter		New York	NY NY
tinora	WF	17	vaughter		New York	HY NY
Hattie	WA	.5	paughter		New York	NY NY
Culver Maria	WF	45	Aunt		New York	HY HY
Foringtone lanuel 13	Wm	58	Brother in law	farmer	New York	MY MY
12-1	4.2 44			~	ala a ataut.	ulat alas
Palmer rames &	WM			Farmer	New York	MY MY
Ester 10	40 5-	66	sixter	Keeping House	New York	NY NY
William 19	WM	64	13 rother	Works on Jarm	New York	NY NY
13rury Reuben	was	60		Overseer	England	England
Caroline	WE		wife		A	A =
	wm	_		Keeping House	England	ingland
George		19	ion	Clerk in Store	New York	England
Mounte	W M	14	Son		New York	england
Carria	WE	11	13 aughter		Hew York	rngland
Buston Benjamin &	12114	50		Vanker	New York	NY NV
13utler 13enjamin F Ellen	42 2	46	alica.		84.466	אץ אץ
zitest.		•••	430	Keeping Home	Mass	NY Mari
401111 may 42	442 444	.4	4	Commissioned	alantarine.	afat
William P	Mim	2.0	son	Merchant	Now York	NY mair
40 - 1 6	4 9			mining	1 - 4 44	4.4
13 en j 4º	WM	21	Son	Engineer	New York	MY mass
Robert G	win	19	con		New York	NY Mass
Allen M	war	17	con	At school *	New York	NY Mais
Frank t	WM	15	Son	At school *	New York	NY Marc
Howard G	WW	1.3	Son	*	New York	NY Marc
mary H	WE	11	Maughter	*	New York	NY mass
Charles 2nd	1874	9	Son	*	New York	NY mass
Fithe William 13	WM	22			New York	NY NY
Adams nebecca		50	Servant	Domestic	Ireland	Ireland
Griffin Maggie	WE	26	Servant	Domostie	New servey	Treland
Griffin Mary Ann			Sarvant		New Terroy	Ireland
Barnes William			Sorvanu		Ireland	
A DESCRIPTION OF THE PROPERTY OF			6 I wante		~· wana	Ireland

Boardingham					
William H	WM 31		Gardener	England	England
maria	WE 33	wife	Keeping House	Treland	Ireland
Sarahik	WF 8	vaughter		New York	ting the
William H	WM 6	son		New York	Ing Ire
Tana	WE 4	Daughter			The Tre
	WF I	vaughter		New York	
Harrist M		•		New York	tng Tre
Harriet	WF 16	sister		New York	England
4	42 -4 70			1	ulat tas
Francis Timothy B	13 M 78		Laworer	New York	יאא אאי
120bbs Lawrence	MM 62		farmer	New York	NY NY
Catharine G	ME 66	wife	Keeping Home	New York	NY NY
Sarah É	WF .30	Daughter	runic teacher	New York	NY NY
Locee Herbert	WM 17	13 oarder		I NOW York	MY NY
					***
Ellic Robert C	WM 50		Grape Grower	England	Ingland
Sarah M	W# 40	Wile	Keeping Home	New York	אין אין
Maria	W# 22	,-	neet in a financial	Mand Noute	
				New York	Eng NY
Robert	WM 4	1		Now York	Eng NY
Enule	wm,			New York	Eng NY
			~		
me Nulty Charles	WM 23		Farmer	New York	THE NY
margaret	WF 60	Mother	Keeping Home	New York	NY NY
			(owing Machine		
John A	WM 21	13 rother	Agent	New York	Ine NY
willie	Wpt 15	13 rother		New York	Tre NY
12 obbs Frank W	wm 5	Nephew		New York	NY NY
Whalen Sarah	W'E 15	Kervant	Domestic	New York	NY NY
Adams John	13,M 40	servant	Laborer	New York	NY NY
nes Cail Detaile	WM 21		haporer		
me Gail Patrick		cervant		New York	Treland
O'Conner Edward	WM 39	Corvant	Laborer	troland	Treland
Farrel Tames	WM 34	Servant	Laborer	Treland	Ireland
hane hames	WM 26	Korvani	Laborer	Treland	Treland
			_		4 . 4 .
Hyatt Oliver	WM 42		Farmer	New York	NY NY
Sarah k	W.F 27	Wife		New York	NY VE
caleb	wm .	Son		New York	NY NY
Sarah	WE 72	mother	recepting House	New York	NY NY
Elisha		13 rother	Works on farm	New York	MY MY
Sarah	WE 36			New York	NY NY
		Servant	vomestie	New York	Ireland
martin ciulia	,,,,	,,,,,,,,,,,,,,,,,,,,,,,,,,,,,,,,,,,,,,,	Commente		L' Citirit
Austron Carolo	Autor Ga		Farmer	New York	44 44
Arthor Tacobs	WM 61	49:00			אין זין
<i>(ucan</i>	W# 36	wije	Keeping House	Mass	marimare
Keirnan Mary	W# 25	Seivant	130mostic	Ireland	Treland
				4	4.4 4.4
Wood Bavid.	min 38		Farmer	New York	אא אא
Sarah A	WE 39	wife	Keeping Llowe	new York	NY NY
minnie A	WF 3	Daughter		New York	NY NY
Tompkins Harry	Wm 10	Nephew		New York	NY NY
13 arker 12 elancy	13 m 14	servant	Laborer	New York	אץ אץ
12 4 AM 194 AM	WE 50	Servant	Domestic	Ireland	Ireland
12 yan many					
Me Manald adillian	was do		Candonas	Tueland	Tratant
me wonald William		43:60	Gardener	Treland	Ireland
Sarah	WF 32	Wije	Keeping House	Treland	Tretand
Ellon	WE 3	paughter		New York	Tretand
Tohu	WM 2	Son		New York	Ireland

Bailey Caroline W	WE	44	Widow	Kaeping House	mass	mais mass
watter h	WM	22	Son	Banker	India	mass Mass
			4	Works in		, ., .
Herbert O	WM	20	Son	Clock factory	macc	mass mass
susannah C	WE	1.5	Daughter		New York	Mass Mass
Frederic W	14 111		Son		New York	mass mass
Galiger (arah	WE	18	<i>(ervant</i>	Domestic	New York	Ireland
Dunning Edwin 750	13 14	3,5		Stock 13roker	New York	44 44
Frances G	WE	3.5	Wije	Keeping House	mass	אן יין
William 13	WM	6	Son	the principle of	New York	NY Mass
Emily	WF	3	Daughter		New York	NY Man
margaret	WF	- 1	paughter		New York	NY mass
Amy	WF	9	Daughter		New York	NY man
Lang William Bailey	WM	18	father in law		Mass	Ena Mass
Berenie Sarah	M.E	5.5	Servane	Domestic	Irriand	Ireland
Armstrong Ellen	WI	42	Servant	Nurse	Ireland	Ireland
Whaten maggie	WF	16	servant	Domestic	New York	Ireland
Lacy Ellenor	WE	16	Cervant	Donuestic	New York	Ireland
Hairny Martan	14 14	60	cersant	Coachman	Ireland	Ireland
			•			
12 object Arthor	W M	40		Gardener	England	England
£Hen			Wife	Keeping House	rigland	England
						74
				Architect		
Barry Tohu	1014			+13uilder	Ireland	Ireland
Annie E	ME		Daughter	Keeping Home	New York	Ireland
poritly f	WE		vaughter		New York	Treland
Thomas	Wm		Son	farmer	New York	Ireland
william A	W M		Son	Farmer	New York	Ireland
Mary	WE	23	12 aughter		New York	Ireland
Lapp Convad	WM	63		farmer	Descrip	12 mussia
Anne	w =	64	wije		Prussia	Prussia
August	wm	20	Son	Wante on Larry	New York	Pruccia
	•	,,,,,,,,,,,,,,,,,,,,,,,,,,,,,,,,,,,,,,,		Works on farm	,710,00	Pruisia
13 rown fredrie W	WM	42		Storekeeper	Germany	Germany
12060	WE	42	Wife	Keeping Home	munich	munich
Annie	WF	14	Daughter		New York	•
12.0(a	WE	5.5	paughter		New York	
William	we	10	Son		New York	
martha	WE	- 4	19 aughter		New York	
13 ertha	WF	•	Daughter		New York	
more back John	40 504		13 oarder	Home Painter	mass	Mass Mass
manning Fames	wim	22	13 oarder	House Painter	Germany	Germany
Colling Cooper	wm	36		424 4		44.1
rolling George			49'4-	13 Lacksmith	maine	Maine
Catherine	WE		wije	Keeping Home	New York	44 44
Lucy Florence	WZ	10	Daughter		New York	Me NY
Lefurqy Florence	WM	4	10 aughter		New York	NY NY
4.0.00		7	Son		New York	אין אין
				12 12		
uman George W	WM	59			Canada	C 0
Sophia	WF	.56	Wife	Ticket Agent	Cornery	Germany
Lochta Ellanor	WF	16	lister in law		New York	Germany
						C101

	-						
Powell 12 huben	WM	34		Gardener	England	Eng	land
Annie	WF		wife	Keeping House			land
Annie	WE		Daughter	Accept 194 Months	England		land
žlizabeth	WE	_	paughter				
		_			England		rand
Tane	WE	- 5	naughter		New York		land
Fannie	WF				New York		land
rames	WM		con		New York	Enq	land
Carney James	ww			Gardoner	Ireland	Irel	and
Lizzie	WA	35	wife	Keeping Home	Ireland	Irel	and
Lizzie	WE		vaughter		New York	Irel	and
				Carpentar			
12066 Peter m	4.344	41			Mars Mark	mlat	41.44
	WM			+ 13milder	New York	NY	NY
matilda V			wife	Hoeping House		NY	NY
Valentine Andrew		51	Brother in law	Carpenter	Hew York	NY	NY
Harric Laura G	WE	19	, Nicce	married	New York	NY	NY
Charles	WM	: :			New York	NY	NY
12halps Albert E	wm	34		uphokter	England	Ēna	land
ruia A			wise	Keeping House	England		land
		• •		med wild treat	-1240000	7.73	
Crana Alexander 13	WM	47		Lawyer	marc	Mass	Mass
Cornelia	WF		wije	Keeping Howe	Carolina	< c	· c
130,510	WE	1.3	10 aughter		x New York	mass	SC
Caroline	WE		vaughter		* New York		
Hellen	WE		• .			mair	100
Aurelia	WE		vaughter		* New York	PL044	
					New York	Mass	
Mexander	10 11		Son		* New York	mais	S.C.
Laura	WE		manghter		* New York	mass	se
Varnon Laura	WE		succesus law		1		
Wakefield Fulia	WE		(ersant	12 omestic	New York		land
<i>k</i> adie	Wm	4	13 oarder		* New York	tuq	NY
Anderson Mary	WE	15	Cervant	Domestic	New York	NY	NY
Weiland Charles	WM	45	(ersant	Laborer	Germany	Gar	many
Lout Trace	WM	23		School toacher	New York	NY	NY
Lillia A	WE		wife	Keeping Home	New York	scot	NY
Charles &	Was		Son	the state of the state	New York	NY	
Dice M	WE		•				
			Daughter		New York	NY	
Moderick, Kate	~~~	20	(ervant	120mostic	* Ireland	Inch	ina
Floming Charles K	wm	48		coal merchant		NY	NY
mary H	WE	37	wife	Kaeping House	New York	NY	NY
Charles C	WM		con	, , ,	New Jersey		NY
Eliza A	WF		Daughter		New York		NY
Grace 5	WE		vaughter		New York		NY
mary m	WF		12 aughter		New York		NY
Hill Margaret	WF		13 oarder		New York	NY	NY
	WE		13 oander				MY
Liethia					Pann	NY	
Carmer Gertrude	WE		130 arder	44	New York	NY	NY
mathews Take	WF	23	Servant	13 omestie	New York	Irel	and
Blecker James	WM	45		Auctioneer	New York	NY	NY
ciane	WF		Wife	Keeping House	New York	NY	NY
Blanch	WF		Daughter	4	New York	NY	NY
.iames	war		Son		New York	NY	NY
William	MW		Lon			NY	NY
Edwin	Win		6.		New York	NY	* 4 .
			ton ton		NOW YORK		NY
Hickson thrabeth	WF	1 4	cervant		New York	NY	NY

Chase Francis	wm	48		Clargyman	Vermont	NH VE
Mary C	WE	39	Wije	Keeping House	New York	NY NY
many Livingston	WF	9	vaughter		Nelampohira	WE NY
Olmstead Tolut	WM	6	father in law	Éditor	New York	MY MY
inary L	WE	6	Mother in law		Now York	NY NY
Berty maria	WE	21	cersant	Bomestic	Treland	Ireland
Hickson James	W M	14	Servant		New York	Ireland
*					•	
10 rake Elias G	WM	80		Farmer Keeping House	New York	NY NY
Catharine M	WE	74	wije	Keeping Home	New York	NY NY
Many	WE	48	12 aughter		New York	NY NY NY NY
Caroline	WE	44	Daughter		New York	NY NY
Anderson Lizzie	WE	35	servant	Domestic	Ireland	Ireland
Anderson Bessie	WE	14	13oarder		New York	Ireland
Griffith Mathew	WM	25	Servant	Laborer	Ireland	Ireland
			•			
Harly Lawrence margaret	WM	29		Coachman	Ireland	Treland
margaret	WE	30	Wife	Keeping House	Ireland	Ireland
			,			
whoeler George m	WM	51		Iron Merchant	New York	NY NY
maria 13	WF	.36	wife	Keeping Home	Mass	Mass Mass
William	WM	24	Con	Lawyer	New York	NY Mass
mabel	WE	22	12 aughter		New York	NY Macc
Fannie	WE		paughter		'New York	MY Mass
Anna	WE	19	vaughter		New York	NY MALL
Caroline	WE	18	Daughter	*	New York	NY Mars
Augusta	WE	16	naughter	*	New York	NY Mais NY Mass NY Mass
Kusan	WE	1.3	naughter	*	Now York	NY mass
Rosalind	WE	12	paughter	%	New York	NY Mass
Me Manis Elizabeth	WE	48	servant	Nurve	treland	Ireland
Barret Annie	WE	19	corvant	pomestic	New York	Ireland
Sweney Catherine	ME	25	Cervant	Domestic	Ireland	treland
Anderson Louise	WF	30	Servant	vomestic	New York	Iroland
Patticon Louise	WE	30	Servant	vomestic	Kweden	weden
me Carval Mary	WE	15	Servant	pometic	Treland	Ireland
Shean Tolun	war	28	Servant	Coachman	treland	Ireland
				Retired		
Popham William	war			Coal, Merchant	New York	MY NY
same L	WE	87	wife		New york	NY NY
Louis C	WM	47	Son	Coal Merchant	New York	NY NY
Annie Ti	WE	46	Day in law	Keeping House	Vermont	Vt Vt
Alica H	WE	18	Grand Dau	*	Now york	NY NE
Annie &	WF	16	Grand bau	*	New York	NY VE
Alexander F	WM	1,3	Grand son	*	New York	NY VE
houis C	WM	.5	Grand con	*	New York	NY VE
floming Emily	WC	43	13 oarder		Vermont	NY NY
Hill 120 bert C	WM	40	Nephew	Coal merchant	12 cm	NY Venn
woyl James	WM	25	Servant	laborer	Ireland	Ireland
Leach Triza	WC	60	Servant	pomertic	Ireland	Ireland
Lynch Julia	WE	26	Cersant	nomettic	Ireland	Treland
Popham William H	WM	27	13 oarder	Farmer	New York	NY NY
					•	4.

Hennifield Barney	WM 44		Farmer	Baden	Baden
Nova	WF 44	Nife	Keeping Home	Prussia	Prussia
Hóva Louis	17 min 17	lon	Clark in Store	Now York	Baden Prussia
Loister	Wjm 15	ron		Now york	Baden
Emma	WF 11	payqhter		New York	Vrussia Badon
rva	wf 7	Daughter		New York	Prussia Radon
Galloway John	Wm 59	Servant	Laborer	Treland	1 <sup>2</sup> russia Ireland
City a satate Assessed	4344 66		raborer		Commen
(lingwater August Annie	W & 50	wije	Kagning Mausa	Garmany	Germany
ixinia	War 20	wije	Kooping House	Germany	<i>Germanu</i>
Gurnen John	12 M 46		Farmer	Wurtanbara	Wurtanhary
Euzabeth	WE 50	wife	Farmer Keeping Howe	Herren	Hessen "
Amelia	WE 18	wije Daughter			Wurtenberg Hessen
			Fire Insurance		
Burgess Edward L	WM 25	13 oarder	Agent	New york	NY NY
welany Michael		Servant	Laborer	New York	tre inq
Hatfield Mary		13 oarder		New York	MA MA.
			Ornamental		
13 lackmore David	10M 45		Vainter	England	England
Sophia	WF 43	Wife		England England	England
			Ornamental	_	142
marid	4 44	son	Vainter	rngland	England
Hattie	WF 21			new York	England
May		Daughter		New York	Rugland
George H	MM 11			New York	trigland
Albert F	WAL 7	Kon		New York	England
			Fire Incurance		
me Cabe . Tamos 10	WM 53	Widowar	Agent Clerk in	New York	Ire NY
Edward 13	Wyn 16	Son	drygoodsstore	New York	NY NY
Mary			2.2	New York	NY NY
mary 7	WE 55	rtother lister lister		New York	Ina NY
Phobe A	WE 51	Sixter		New York	THE NY
Euch A	WE 49	litter		New York	Ire NY
Clark Anthony	Mh 38	Servant	Laborer	Ringland	Treland
Valentine Henry	WM HT		Farmer	New York	NY NY
maria		wife	Keeping Home	New York	אין אין אין אין אין אין
Charles		son	works on farm	New York	NY NY
Honriotta	WF 16		. ,	New York	NY NY
Besser George	WM 24	(er sant	Laborer	Germany	Germany

Adams William	WM 40		Bankar	New York	mass mass
Hollen	WF 31	wife	Keeping House	New York	NY Conn
Henry C	WM 11	son		New York	MY NY
William	W 14 10	Kon		New York	NY NY
Thatcher	W'M 6			New York	NY NY
margaret	WIF 4	12 and hear		NOW YORK	**************************************
John 13	WM 3			New York	NY NY
Thomas	wm	Ston		'New York	NY NY
Thener Kattie C	WF 25	Servant	Governous	mass	mass mass
Mayer Annie	WE 45	Kervant	10 omestic	Ircland	Ireland
Mayher Matilda	WF 31	servant	13 omestic	Ireland	Ireland
Reed Susan	WE 20	<i>(ervant</i>	bomestic	New York	Ireland
Gardner Annie A	WF 1.5	Servant	nomostic	New York	Ireland
more Francis	WM 40	servant	Coachman	Ireland	Ireland
Brown John W	Wm 20	13 oarder		New York	MY MY
				*	
Lochie Frederic	Wm 25		Chardener	Hanover	Hanover
Lochte Frederic Lillian A	WF 23	wife	Keeping Home	New York	NY NY
		,			
13 armer (annuel &	WM 32		farmer	Hew York	NY NY
Karah G	W4 25	wife	Keeping House	New York	NY NY
motion John	WM 39	Carvant	Laborer	New York	NY NY
		•			
13 enedict Hiram K	43pt 4.3		farmer	New York	NY NY
Louise m	W= 39	wife	Keeping House	New York	NY NY
Hiram C	WM 14	Son	*	New York	NY NY
Francie	WE 10	Daughter		New York	NY NY
fannie	WF 6	Baughter	*	New York	NY NY
Lule	WF I	12 aughter		New york	NY NY
13 and Nelson	13 M 28	Servant	Laborer	New York	NY NY
Folimatone Foreph	13 m 28	<i>(ervant</i>	Laborer	New York	NY NY
Boldwin Wilson	13 M 22	Servant	Laborer	New York	אא אא
•	•	•		•	
Butler Henry	13 M 52		Laborer	New York	NY NY
, maria	13 F 65	wife	Keeping Home	New York	NY NY
•		,		•	
secor Francis	Wm 70		Farmer	New York	NY NY
Hannah m	W# 71	Sister	Keeping House	New York	NY NY
Sarah T	WF 73	rictor		New York	NY NY
Chaurcy 7	13 m 36	Kon		New York	HY HY
**		•			
Willete George A	wm 56		Farmer	New York	NY NY
George 27	WM 28	Son	Farmer	New York	NY NY
mamie	WF 14	paughter		New York	NY NY
Mary	WF 68	Sistor	Keeping House	New York	NY NY
Eliza	WE 66	Sister	74	New York	NY NY
<uan .<="" td=""><td>WE SO</td><td>sister</td><td></td><td>New York</td><td>NY NY</td></uan>	WE SO	sister		New York	NY NY
Groghoran Nora	WF 22	carvant	Domestic	Treland	Tretand
Horiand Aifred	13 M 25	cervant	Laborer	maryland	md md
13 erry Thomas	13 M 25	servant	Laborer	Maryland	md md
Robinson Andrew 9		corrant	Laborer	New York	NY NY

# List begun in 1875 of Parishioners of St., "ames the selected from

### Consus Related Miscellany

wm K. Popham Jane Popham Margaret Hill Emma S. Fleming Emma A. Popham Alice H. Popham Louise C. Popham Flias G. Drake Catherine Brake Charles Carmer Wm Adams Helen Adams William H. Popham Sarah Popham William H. Popham Sr. Sarah Popham Lewis Popham Lenox Popham George W. Wheeler Maria Wheeler William Wheeler Mabel Wheeler fanny Wheeler Tane Wheater Nanuie Wheeler Ross Wheeler Susie Wheeler Adam Bailey Caroline Bailey Herbert Bailey Walter Bailey Surie Bailey Frederick Bailey Wm Bailey Lang Walter Dunning Fanny Dunning Wm 13. Durning Sarah (13ates)

Edmund Tucker

Died 1885 Died 1882 pied 1881 1) ived Oct. 1876 Mrs. C. 13. Fish Mrx. 7. Sedqwick Mr. F. H. Gunning Died 1889 Died 188. Removed Died 1890 Removed Died Died nemoved Mrs. Geo. H. Purcer vied d. Fran. 11, 1941 buried in churchyard micd 1881 Removed Removed namoved Removed Removed Removed Removed Removed peccased nemoved nemoved nemoved Removed Removed See Comments July 25'77 Died 1887 nemoved 12amoved

Mrs. O.A. Hyatt Mr. C. Butler's Gardener

12cmoved

815

## From the Register of Marriages at St. James the less

.3	Aug.	John Hanry Boda	
	Aug. 1852	Tlizabeth Carmer	
12	~iune	Edwin J. Dunning	
	71une 1873	Francis Gore Lang	
30	April	Edward P. Van Alstyne	
	April 1874	Edward 19. Van Alstyne Katherine 13. Fish	
19	March	Cornoling 13 arrien figh	
	March 1879	Cornolius 13 arrien Fish Emma Atkinson Popham	
16	April 1879	Oliver Avery Hyatt	
	1879	Sarah Cornell Bates	
6	Пине 1883	George Houston 13rown	
	1883	Gertinde Campbell Carmer	
		at house of C.K. Fleming	
		both of somerville, N.T.	
.3	Sapt. 1896	Chauncey Tompkin Secor	
	1896	Honrietta Fich	
5 5	Tan.	Louise Clement Popham	2.3
	1899	Frederick Henry Gunning	27
τ	June	Thomas foljambe 13 wygess	38
	1900	Laura Vernon Crane	26
29	may	William Walter Orr	29
	1901	Mary Montgomery Fleming	2.5
1	San.	Harry Cook Pierce	29
	1903	Harriet 13ennett Spencer	24

Aug. Žiiza Hill William H. Popham Lowic C. Popham 18 july Sarah Popham Sarah Hill 1851 M. Gertrude Popham Wm. W. Oksen

This was the first baptism in the newly erected church.

8 Sept.	Allen Campbell	Campbell	Lowis Charles Pophan	Adult
			Wm.W.Ol	ccen
17 June	Sarah Hyatt	Calab Hyatt	margaret G. Hill	Adult
1857	Oliver Avery	Sarah (Odell)Hyatt	Ædward W.Fanking Wm.W.OL	
7 24 44	1. Etti grav 42al. grav	Lawis C Allatt		_
1000	William Popham	Lewis C.12latt	Charles Carmer	16 maid
1870		Laura (. (Popham)		
		Platt	25 4.2.01	
			Wm. W. 01	
21 Mar.	Kichard Morris Popham	Augustus Bleecker		13feb.
1858	Popham	Alethaa H.Bleecker		1858
			Laura (.1° latt	
			Wm.W.04	ccen
11 San.	Honrietta	W'' H.fish	Wm H. H. Fish	HNOV.
1855		Catharine H.Fish	Catharine H. Fish	1854
			Catharine 13. Fich	
			Wm. W.OL	«con
12 Tune	Henry Myer	ñamos m <sup>e</sup> cabe morindo m <sup>e</sup> cabe	Charles Galloway	
1859	youry inver	marinda mecabe	Same Samuels	18
		100000	Wm. W. 01	
12 Tune	Tames Hiram	jamai mecabe Merinde Mecabe	Charles Galloway	26 Oct.
1859		merinde mecabe	Calab Wright	18
			12m. 12.01	· · ch
1 mar 1874	<del>ž</del> va	13 arry Hanne sield	Father	19 Feb.
1874		Laura Hannefield	Mother	1873
		13arry Hannefield Laura Hannefield	W.A. Holbre	ook
8 Mar: 1874	Annie	Barry Hannefield	Amelia Gurney	7.Tune
1874		Laura Hannelield	mary 12 rake	1869
		, ,	Barry Hannefield	
			W.A. Hollor	

31 May	Laura Vernon	Alexander 13. Crane		Oct.
1874		Cornelia Crane	Caroline 7.1) rake	
			Alexander 13. Crane	
			w.A. Holbro	ok
30 Aug	William Bailey	Edwin J. Dunning	William Bailey Lang	30 Aug.
1874		Frances Gore Dunning	Faller	1874
at Churc	:h	Dunning	Mother	
30 Sept.				
1874				
			W.A. Holbro	ok
31 Oct.	Laura	13 army Hannofield	Rector	Linne
1875		Laura Hannefield	Caroline brake	1874
		Laura Hannefield	Lina Mannefield	
			W. A. Holling	ok
5 1300.	Mary Montgomery	Charles K. Fleming Mary H.	Henry C. Carmer	14 Sept.
1875		mary H.	Agnos S. Carmor	1875
		•	kmma A. Popham	
			W.A. Holbro	ok
11 April	Caleb	Oliver A. Hyatt	Oliver A. Hyatt	
1880		Sarah C. Hyatt	Alfred & Bases, in	
		•	Sarah Hyatt	
			Francis Cha	
29 May	Alfred Bates	Oliver A. Hyatt	Elicha Hyatt	27 Feb.
1881		Sarah C.(13ates)	Oliver A.	1881
		Hyatt	fannie m. Embury	
		•	Francis Cha	Ke
3 July	walter (torer	Charles King	Francis Chase	7 April
1881		Freming	Charles Carmer	1881
		mary Hill Freming	Freming	
			Gertrude Campbell	Į.
			Carmer	
			Francis Cha	ce
9 Oct.	Henry lage	Edwin J. vunning	R. J. Durming	7. aly
1881		Fannie G. (Lang)	Farmy G. Durning	
		Durning		
			Francis Chi	Ke
22 Oct.	Oliver Avery	Oliver Avery Hyatt		7.iuma
1882		Sarah Cornell	O. A. Hyatt	1882
			Ann E. Batos	
			Francis Che	ne

2812c. 1884	George	Oliver A. Hyatt (arah C. (13 atec) Hyatt	Oliver A. Hyatt George V. 13 ates Lucy 13.13 ates Francis Cha	1 Sept 1884
	Everett Wiles	Frank G. Swartwout Morgaret Estelle (Wiles) Swartwout		7 cept.
	Frank Robert Swartwout			28 April 1887
	Russell George (Wartwout		Francis Cha	19.iune 1891
30 April 1899	Tompking	Secor Secor Secor	Chauncey î. (ecor Édward 1! Van Alstyne îr Mrs. Mary H. Fish Francis Cha	10 fran. 1899
13 Sept.	Alexander Crane	thomas F. Wurgess Laura V. (Crana) 13 urgess	mm.c.m.Crane Alexander m.Crane The father At the Parish Churc	1903

```
Edward T. Oksen
16 May
    1859
            Caleb Hyatt 75 years
28 June
   1864
            Adams Bailey 13 yrs.
29 July
   1870
            Jana Hill
                         70 yrs.
 7 June
    1872
            Win. H. fich (56)
25 Nov.
   1874
            Emma S. Freming (81)
31 Oct.
   1876
            William H. Popham
                             (63)
30 June
    1880
            George M. wheeler
25 march
                                         Woodlawn
   1881
            Margaret G. Hill (794. 8d.)
2 Aug.
   1881
                                       61 yr.c.
            mrs. Valoria (12ean) 13 urgess
28 Oct.
   1881
            Mrs. Jane O'Noill (Hill) Popham
 March
                                            894.5d.
   1882
            mr. Sarah (1ºopham) Bleecker
                                            (91 yes.)
8 Aug.
   1882
                                (1 mo. 6 da.)
            Fanny Dunning
 Jan.
   1883
            Oliver Avery Hyatt
                                  (11 mo, 9 da.)
16 May
   1883
            Alfred Bates Hyatt (2 yr. 3 mo.)
22 may
    1883
3 Tan.
            Mrc. Catharine (13 sekman) Fish
                                         (85)
   1884
            William Sherbrooke Popham 924x. 1mo. 9da.
20 June
                        Senior Warden of the Parish
    1885
                      suce its formation (4)1.3,1849
                      + most heartily always
                      its faithful friend and helper
```

```
Catharine Henrietta Fish
25 Fran.
                                        2 wk. 2 da.
    1886
            Mrs. (arab Uyatt (18)
 7 Oct.
                 widow of Caleb
   1886
             William Bailey Lang (86)
31 July
                 the donor to this Parish
   1887
                 of the Lang Memorial Chapel
             Katharine M. Wrake (82)
24 Fan.
                 wife of E. G. Drake, Eig.
   1888
                 St. Paul's Churchyard
                    Eastchester
19 13ec.
            mrs. Catharine Hourietta fish
                                            (65)
   1888
                 Widow Wm. H. Figh Cir.
            Mrs. (arah (Spencer) 120pham
27 Sept.
                                            (63)
                 Widow of Wm. H. Popham
   1889
            Mrs. Margaret Gertrude (1°opham) Campbell (63)
5 March
   1892
                 widow of A. S. Campbell
10 10 Re.
            William Hill Popham (39)
                 Son Wm. H. + Sarah
    1892
            Cortlands Fish 35-10-17
17 April
   1897
            Thomas K. Morrell 49 yrs. 4 mo.
26 July
   1897
                White Plaint Kural Cemetery
             havis Charles Popham 66 yrs.
12 Dec.
                 for nearly 15 years Warden of this Church
   1899
            Stephen Bayard Fish II (42)
 2 Oct.
   1900
            Creonge Burgess
                                (83 41x. 7 mos.)
12 Oct.
   1900
            Henry Valentine
22 Fan.
                                  (66)
   1901
8 March
            Loonard Augustus 13 Leecker (8.5)
                 died 13 toomfield, N. J. 4 Mar.
   1904
            Frederick Henry Gunning
18 .~an.
                                         (35)
                 procumonia burial 20 Fran. L.T. Schuyler
    ~
            Annie Tohnstone (Flaming) Popham
18 Aug.
                 Widow Lawis C. Popham burial 21 Aug. 1906
    1906
                                           12ev. G. A. Carxtancon
                                          nov. I. C. Surges
                                          Rev. L. P. Schuyter
```

```
Elicha Hyatt (74)
 1 April
                burial 4 April
    1410
                                         William Occar Faris
                                                minister
            Mary Morrix (1ºopham) Carmer
20 (sept.
                                            (41)
                burial 22 (ept.
   1910
13 March
            Chauncey Tompking Secon
    1912
26 Jan.
            Laura Cornelia Crane (9.3)
    1917
                burial Fan. 29, 1917
            Alethea Hill (Popham) Bleecker
 1 Can.
                                             (96)
    1919
                burial Man. 3, 1919 12.McDonald Bleecker
                                                Minister
22 10ec.
            William Popham Carmer
                                      (71)
    1919
            mark (pencer Popham (71)
22 Oct.
    1920
            Cornelius 13 errion Fish II (27)
 6 Nov.
   1920
            Ruth (Walker) Crane
22 Feb.
                                   (42)
   1922
24 Fels.
            Tames Bleecker (87)
    1922
            Flixa Hill Popham (72)
12 April
   1923
30 Aug.
            mary Hill (Carmer) Fleming (81)
   1924
            Oliver Avery Hyatt
23 Nov.
   1928
            mary Whitney Fish (55)
14 10ec.
    1929
            Alaxander 13 axtor Crane (96)
16 April
   1930
25 NOV.
            Helen Cornelia Crane
    1930
            Cornelius 13 errian Fish (77)
19 Nov.
    1931
            Emma Atkinson (Popham) Fish (76)
18 Feb.
   1932
            Tizabeth Crane (21)
25 Sept.
   1932
```

24		
~ (	19ac.	momas Foljambe Burgess (69)
	1932	
1	May	Alexander Flaming Popham (65)
	1933	Lee, macc.
10	Oct.	Rlizabeth Green Crane (67)
	1933	
9	Frely	Alexander Mitchell Crane (64)
	1936	
18	May	Thomas Foljambe Burgess (32)
	1939	
24	Sapt.	Sarah Cornell (13ates) Hyatt (87)
	1939	
	Sept.	Agnos Stuart Carmon (85)
	1940	
	.ian.	Lanox Popham (74)
	1941	burial 13.7am.
	cian.	Annie Fleming Popham (77)
	1942	burial 22 Fan.
24	sept.	Henry Van Cortlandt Fish (59)
	1943	
27	march	William Occar Farvis (79)
	1944	burial 29 march
	.ian.	William Walker Orr (74)
	1947	burial 18 cian.
4	July -	Athelaic (Cranford) 19unham (78)
	1947	burial Thuly
31	19ec.	burial Täuly Sara Hurd Purger (B6)
	1951	burial 3 Fan. 1952 Orangeburg, N.Y.
2.5	Oct.	mary montgomery (Fleming) Orr (76)
	1952	burial 27 Oct.
10	march	Aurelia 13 lair Crane
	1953	burial 13 March

## William S. Popkam

William S. Popham died at his residence, in Scarsdale, N. Y. yesterday morning age 9.3. He was an interesting character in the history of this country, not so much for what he himself as for his connections nearly or remotely with interesting folk. His father major Popham, was on the staff of Gen. Washington in the Revolutionary War and was married to miss Morris, with whom he cloped, in the presence of Washington and his fellow officers. His father succeeded Washington as the President of the Society of the Cincinnati, and he himself was the Vice. President of the same society for many years before and at the time of his death.

mr. Popham went into the coal business in this city 53 years ago, being the first to establish an office of this kind, and he continued in it until far past fourscore, when he retired in favor of his son Lewis C. He was a veteran of the war of 1812 and a pensioner. He was an active member of the Protestant Episcopal Church of St. James the Less in Scarsdale and a Warden from that society's formation. He leaves one son and four daughters, the eldest being the wife of Henry meigs, the banker.

Quoted from
The New York Times - June 19, 1885

The account prompts Stephen 13. Fish, Stephen Bayard Fish, a great - great - great Grandson of major Popham to write

"W.S. Popham, Obituary

He was not a-d.c to Washington.

Henry Meigs, Banker, did not marry WS12x daughter, he was probably father-in-law to Robert Clement Vopham. I hope the Washington marriage story is right."

major William Popham served as aide-do-camp to the Baron Steuben.

The eldest daughter of a sister of William S. Popham, mary Noel (13leecker) Macdonald married Henry Meigs, Fir. Their daughter Katherine married Robert Clement Popham.

Moham Henfosham 1750 - 1847 1793 - 1885

military Roll credits William (. Popham with 92 days service in the War of 1812 as a volunteer in Captain Duncomb's Company dating from 15 September to 15 December 1812.

For this service he was granted a Pension of \$8 per month in 1871, but was denied claim to bounty land pending proof of additional service.

William S. Popham married twice, married sisters ~ Éliza Carmer Hill and Sane Hill.

Related entries in the City Wirectory denote family assiance.

1836 - 37	Hill, William S.	Coal	20	13arrow	h. 238 Sullivan
	Popham & Hill	coal	20	13 arrow	
1837 - 38	Hill, William S.	Coal	20	13arrow	h. 149 13arrow
	Popham & Hill	coal	20	13arrow	
			694	Broadway	
1839 - 40	Hill, William (.	Coal	20	13 arrow	h.322 Fourth
	Pophame Hill	Coal	20	Barrow	
				Broadway	
1841 - 42	Hill, Williams.	coal	694	13roadway	h.322 fourth
	Popham & Hill	Coal		Broadway	
				c.Fourth	
1842-43	Popham & Hill	Coal	694	13roadway	

Thereafter follow years that locate, relocate, alternate between New York and Scarsdale.

ĩne	city pirec	tory lists				
1818.19	•	ardware		Pearl	house	88 Liberty
1819		ardware		Maiden Lane		88 Liberty
1820						*
1821						
1822						
1823						
1824						
1825						
1826						
1827						
1828						
1829						
1830	Wm.s.					8th c. morcer
1831 - 32	Wm. K.					8th c. marcar
1832 _ 33	Wm.K.					mercery likely
1833 _ 34	•					mercer+lixth
1834_35						Waverly Place
1835 _ 36	William S.					Sullivan
1836 - 37	William S.	coal	20	13 arrow		Sullivan
1837_38	William &	coal		13arrow		Sullivan
1838 _ 39	William S.	coal		Barrow		waverley
1839, 40	William &	coal		13arrow		Waverloy
1840 _ 41	William (	coal		13roadway		Waverly
1841 _ 42	William 1.	coal		13roadway		waverley
1842 _ 43	William S.	coal		Broadway		Waverley
1843 _ 44	William .	coal		Broadway		Waverley
1844_45		ate coal		* *		waverlay pl.
1845 _ 46		ate coal				Waverley pl.
1846 _ 47	•	coal				
1847_48						
1848_44						
1849 _ 50						
1850 - 51						
1851 _ 52	william .	coal	13 roa	dway cor.fourth	h. s	caredale
1852 _ 53	William (.	coal		dway c. fourth		caredala
1853 _ 54	William . S.	coal		idway c. Fourth	_	caredale
1854 _ 55	William S.	coal		idway c. Fourth		caredale

1856	William S.		696 13roadway 342 Fourth	h.	scarsdale.
1857	William (.	Coals	199 Amos St. W. 23 d 199 Amos	h.	Scarsdale
1858	William S.	Coal	702 Broadway ft. W. 23 d	h.	Scarzdale
1859 - 60	William S.	Coal	702 13roadway 702 13roadway 229 Thompson	h.	Scarsdala
1860 - 61	William S.	Coal	23 dn. Tenthav. 945 13 roadway 229 Thompson	h.	Scarydale
1861 - 62	Williams.	Coal	W.23 <sup>d</sup> n. Tenth av. 83 Maiden ka. 945 Broadway	h.	Pa.
	-		229 Thompson W.23 <sup>d</sup> n. Tanth 81 Maiden La.		

## John Sedgwick

11 13ec. 30 Oct.

1854 1945

Alice Haliburton Popham

14 Aug. 6 Nov.

1861 1942

Married 12 April 1887

Katherine Sedgwick	m. Clarence Newton Durant	7 Sept.
18 March		1910
1890		
mary sedgwick	m John Martin Deely	17 Oct
12 (ept.		1916
1893		
John Popham Sedgwick	m. Icabel Powers Emery	27 Oct.
23 Jan.		1923
1899		

Parcel No. 13

The sale of Parcel No. 13 in 1870 gave rise to a story that passed as true for many a year. Evidence disputes the tale, turns to a might connection with President Arthur.

Harvey Voris

+ Wife Caroline L.

George 13. Arthur

24 April 113 acres
1870 (30 000 2 roods
7 perches 742 176

escepting 556 acres

George 13. Arthur
+ Wife Mary A.

William 13. Haues

William 13. Hayer

12 March 113 derer

1891 \( 25000 \) 2 roods

7 perches 1230 - 5

excepting 5.56 deres

Four days after William 13. Hayes took title to Parcel No. 13 he conveyed the same to his Wife.

William 13. Hayes
of the City of New York

Amelia E. Hayer

of the City of New York

16 march 11.3 acres

1891 1. 2 roods

7 perches 1230 - 99

excepting 556 acres

Ameria E. Nayer

10
George W. Lyonx

14 Oct. 113 acres

1891 \$ 65 000 2 roods

7 perches 1248-320

excepting 556 acres

George W. Lyonk of the City of New York gave a Mortgage 10eed bearing even date with the purchase to Amelia E. Hayer for \$ 47 000 due 20 October 1901.

George W. Lyons

4 Wise Fane L.

Arthur Suburban Home Company

28 Oct. 113 acres

1891 5 65 000 2 roods

7 perches


excepting 5 60 acres 1254. 80

inat suttering seather of rumor wasted about, bidding variously for acceptance. The story, told with a somewhat wishful reluctance mingled the possibility of a connection to Chester A. Arthur. 'Twas said "he visited here". By repetition "he lived here" or "his brother operated the sarm" survived as likelihood that "the owners were probably related to him". A large slat stone near the old house with the date 1776 and hard to deciphor initials was cited as supporting evidence.

The truth is a far cry from say-so.

Genealogy records preclude relationship between George 12. and Chester A. George 12. Arthur is declared of 13rooklyn in 1870 and of Ossining in 1891. The lineage of Chester Alan Arthur does not support any family connection.

The Arthur name maintained, perpetuated in The Arthur Suburban Home Company that laid out and developed the property. Names of officers of the company became names of roads and Streets that cross and crisscross the farm land converted, surveyed and mapped as Arthur Manor in December of 1891 by William Bradley.



A sketch made before 1891 of the farm house near the Eastehoster line that remained a symbol of early days.

The old house was included in the first release given by Amelia E. Mayes to the Arthur Suburban Home Company in 1892.

13EGINNING at a white ash tree standing on the west side of Huschinson's 12 were at the south east corner of said lot

13 EGINNING at a white ash tree standing on the west side of Hutchinson's 12 iver at the south east corner of said lot

to a Chestnut tree standing on the west side of the road a little southerly from the house which when 13 arker now lives in

to a Chestnut tree standing on the west side of the road a little southerly from the house in which Tohn 13 arker formerly lived

two chains eighty nine links to a butternut sappling thence north four links to a heap of stones

two chains eighty nine links to a butternut sapling thence north four links to a heap of stones

to the aforesaid road thence south
fifty eight degrees ta — 1e chain across said road
thence northerly along said road

to the aforesaid road thence south fifty eight degrees east one chain across said road thence northerly along said road

to a bunch of maple sprouts standing on the west side of Kutchinson's River then southerly along said river

to a bunch of maple sprouts standing on the west side of Hutchinson's River and to the middle of said river thence southerly along the middle line of said river

once only did a grant mention, reserve mines of gold and silver that might be found on the premises

Arthur Suburban Home Company

Frank G. Swartwout

26 Feb. 1260\_ 414

1892 6 500 17 18 19 20 42 43 44 45

Block Two

Soon thereafter he conveyed the property to his Wife. Frank G. Swartwout

marquerite E. (wartwout

18 May

1269. 374

1892 One Dollar 17 18 19 20 42 43 44 45

13 Lock Two

jury. Swartwout enlarged the house setting by buying four more lots.

Arthur Suburban Home Company

Marquerite £. Swartwout

1894 1 900 21 22 46 47

1366. BS

13 lock Two



The old house set on the crown of a hill stood some distance back from Post Road. Once Barker, twice Bonnett, the historic homestead in Arthur Manor occupied Lots 18 19 20 and 43 44 45.

## Oliver A. Kyatt

The same day the Hyatt family sold the homestead farm to The North End Land Development Company Oliver A. Hyatt bought a two acre lot from Mary Drake and Caroline T. Drake. He acquired the plot, the Southwest corner of Parcel No. 11, that became his Ferneliff Estate 1 April 1891 for \$ 1414.70.

on the easterly side of the Old White Plains Road and at the southwesterly corner --- adjoining land of Wavid A. Weed thence running northerly along the easterly side of said land two hundred and fifty one feet and three inches to a stone fence thence easterly along said stone fence and land of said parties of the first part three hundred and thirteen feet thence southerly along a stone fence and land of the parties of the first part three hundred and ninety feet to the land of wavid A. Weed and thence westerly along the land of said David A. Weed two hundred and sixty feet to the point or place of beginning, containing two acres and 21 of an acre of land more or less

together with all the right title and interest .... in and to the land lying in said old white Plains Road in front of and adjacent to said premises to the center line of said road."

The accepted bounds are described in terms of the survey

made by Oliver A. Hyatt.

"13 equining on the Easterly side of the road known as the Old White 12 lains Post Road Improvement at a point two and four tenths (2 1/2) feet southerly from the point where the line between land of Elenor M. Ford, and land of Oliver A. Hyatt extending Westerly across the Old White Plains Post Road intersects the easterly line of said road known as the Old White Plains Post Road Improvement thence southerly on a curve to the right along the tasterly side of the Old White Plains Road Improvement seventeen and one tenth (17%) feet wa blue stone monument marking the Easterly side of the said Road thence south twenty seven degrees (27°) thirty four minutes (34') West along the Easterly side of the said road three hundred and seventy six and eight tenths (3768) feet to the point where the Easterly line of the said road intersects the Westerly line of the Old White Plains Post 120ad thence North thirty nine degree (39°) one minute (1') kast along the Westerly line of the Old White Plains Post Road one hundred and sixty two and six tenths (162%) feet thence North swenty seven degrees (27°) thirty four minutes (34') East Eighty two and nine tenths (829) feet thence North twenty three degrees (23°) fifty five minutes (55) tast seventy and eight tenths (708) feet thence North eight degrees (8°) ten minutes (10') East still along the westerly line of the Old White Plains Post Road eighty five and one tenth (85%) feet to the place of beginning."

1528 - 147

Two 11eeds concerning the old White 12lains Road between Oliver A. Hyatt and Wije Sarah C. to Henry Smith Ford and between Henry Ford and Wije Eleanor M. were executed 7 October 1905.

1725 - 271

A Deed of Confirmation was given Oliver A. Hyatt by Eleanor M. Ford 16 Francary 1923.

Certain records concern investment purchases.

Oliver A. Hyatt bought 4.829 acres of land along the road from Scarsdale to Mannaroneck for \$ 2 897.40 on 29 May 1896 from Welcome G. Hitchcock and Clara F. Hitchcock his Wife.

Me sold to John I. 13enton 30 September 1896 for \$ 3 500.

1442 - 27

0.A.H. bought a plot containing 2.045 acres
of John J. 12 rake of Harrison for 1 750 on 22 12 ecember 1898. 1506 - 345

He sold 18 February 1899 to scarsdale Estates for \$3500. 1512.324

26 may 1924 Oliver A. Yyatt and Wife Sarah C. conveyed the Hyatt Homestead for the quoted consideration of 5 100. to their son Caleb Hyatt.

> "ALL that certain lot, piece or parcel of land situated in the Town of SCARSDALE ... beginning at a point formed by the intersection of the northwesterly side of a new street now laid out and known as Lee Avenue ... distant two hundred and forty five feet southwesterly from a point where the southwesterly side of the lands now or late of one 13 arry intercects the northwesterly side of said White Plains Road; thence running couthwesterly along the northwesterly side of the said White 12 Lains Road One hundred and ninety (190) feet thence north forty nine degrees forty four minutes and fifty seconds west and parallel with said Lee Avenue three hundred (300) feet thence south thirty degrees, fifty-four minutes and twenty seconds east one hundred and ninety (190) feet to the southwesterly side of Lee Avenue thence running along the southwesterly side of said Lee Avenue south forty-nine degrees forty-four minutes and fifty seconds east three hundred (300) feet to the point or place of beginning."

The 19eed further confirms and records acknowledgment of the brief four days that title to the Cudner\_Hyatt House was vested outside Hyatt Family ownership.

"13EING part of the same premises... in a certain deed made by the North End Land Improvement Company to the said Oliver A. Hyatt, bearing date the 25th day of July, 1891, and recorded in the office of the Register of the County of Westchester in Liber 1242 of deeds, page 14, on the 29th day of July, 1891"

2502 . 66

23 April 1927 Oliver A. Hyatt released land along Lee Road to Caleb Hyatt.

2766 - 498

26 April 1928 Oliver A. Uyatt released land along Lee Road to Caleb Hyatt.

2845 - 240

26 April 1928 Oliver, A. Hyatt granted land along Boulevard adjoining land of Caleb Hyatt to Elvina R. Hyatt Wife of Caleb Hyatt.

The Will of Oliver A. Hyatt dated 19 November 1926 was proved 3 December 1928.

Therein Oliver A. Hyatt grants his Executors, his Wife Sarah C. and son Caleb, his property and estate in trust to invest and reinvert. The income thereof is to be paid his Wife. At the death of Sarah C. the estate is given to the three sons Caleb Hyatt, George Hyatt and John E. Hyatt.

meanwhile in keeping with the proviso of the Will the house was leased to the Westchester Conservatory of Music, Inc. 2974 - 476 m 1929.

15 September 1938 Sarah C. Hyatt and her three sons sold land along 13 outevard to Fohn Sanford Peck.

134 her Will dated 27 September 1934, proved 1 10ecember 1939, Sarah C. Hyatt named her son Caleb Hyatt of 937 1°0st Road sole Executor.

As Executor Caleb Hyatt gave 12eeds 13 April 1940 to land in White 12lains and also along 13oulevard.
3823.245

3823 - 240

Likewise he conveyed land along 13 outerard 6 August 1940.

3850. 120

3850-123

In 1952 on February 19 the homestead of Oliver A. and Sarah C. Lyatt was sold to Artic C. Stevenson and Sara E. Stevenson his Wife of 13 ronxville. The 12 eed granting the 2.9 acres is signed by Caleb Styatt and Elvira 12. Hyatt his Wife and Others. The Other signed by Caleb Hyatt their Attorney in Fact include John E. Hyatt and Lucille Hyatt his Wife of California, Alfred M. Hyatt and Flora Hyatt his wife of Michigan, and George Hyatt, Fr. and Virginia Hyatt his wife of Wisconsin.

5021- 26

hewis M. Krohn bought the "Oliver A. Hyatt" House 21 May 1957 from Artie C. Stevenson. The sign by the driveway KIROHN 990 Post Road.

Shirley Krohn 27 December 1961.

6172- 188

Shirley Krohn sold to Édward Yoaker and Barbara Yeaker residing at 990 Post 120ad 28 Tune 1976.



Hyatt Farm Sold

Narah Hyatt Widow of Cateb died 5 December 1886

1891 April 6 Oliver A. Hyatt, Wife (arah C. Hyatt, Elicha Hyatt and Sarah Hyatt sold the remaining 45 acres of the Scarsdale Jarms to Henry E. Murgatroyd of New York City for 18 000.

The same day Murgatroyd conveyed the property for \$18000 to The North End Land Improvement Company and 61 adjoining acres for \$30000.

"13 equinning on the westerly side of the White 12 lains 12 oad at the northeasterly corner of the premises about to be conveyed, adjoining the lands of Thomas Barry, thence running southerly along the westerly side of the White Plains Road, four hundred and ninely one and eight tenths (491.8) feet to a brown stone land mark, thence southerly on a curve to the right, still along the westerly side of the White Plains Road three hundred and thirteen and seven tenths (313.7) feet to land of George 12. Arthur, thence westerly and southerly along land of George 12 Arthur, about four hundred and seventeen (417) feet to land of Henry W. Baker, thence westerly along land of Henry W. 13 aker, about two thousand and eighty six (2086) fact to a marble land mark set in the stone fence at the lands of Helen Adams, thence northerly along land of Helen Adams, three hundred and fifty (350) feet, to a marble land mark set in the ground under the stone fence, thence easterly along land of Helen Adams and land of Thomas 13 arry about one thousand five hundred and twelve (1.512) feet, thence southerly about three hundred and eighty four (384) feet, thence easterly still along land of Thomas Barry about four hundred and eleven (411) fact to the place of beginning ... 842

all the above described lines being as the farm is now enclosed with stone fences "

Cudner-Hyatt land became a cornerstone of a new era.

The Hyatts held a \$ 12 500 Mortgage signed by Henry E. Murgatroy to secure part of the purchase money. 13 ound lines of the mortgage 12 ced repeat 1229 - 287 save that Henry W. 13 ates replaces Henry W. 13 alcer.

1949 981 - 205

		1841	
Liloer	Pate		Rolease.
1256 _ 210			Agreement
	1891		to Surrender
			·
		1892	
1266 - 306	22 San.	200	13lock 19
	1892		21 22 23 24
			13lock 18
			21 22 23 24
1267 - 158	21 March	780	Block 18
	1892		38 39 40 41
			13 lock 19
			6 7 8 9 12 13
			32 33 38 39 42 43
			13 lock 20
			23 24 28 13Lock 21
			46 47 48
			13lock 39
			2 .3 4 5
			A 17 T 1
1266 - 309	6 April	200	1310ck 19
,	1892		21 22
			13lock 20
			19 20 57 58
1267 - 164	10 April	3 050	13lock 20
	1892		.38
			1310ck 22
			41 42 43 44
			13lock 19
			19 20 3 18 31
1269 - 214	13 May	70	13 Lock 18
	1892		2 3
1269 - 216	13 May	35	13 Lock 22
	1892		8

1892
------

		1842	
Liber	12 ate	Amount	Release
1277 - 162	ع جواليا	500	13 lock 18
	1892		4 5 42 43
			13lock 17
			11
			Block 22
			1 2 3 4
			45 46 47 48
1280 - 153	21 July	200	13lock 20
	1892		41 42 53 54 59 60
1282 - 289	2 Aug.	100	13 lock 17
	1892		16 17 18
1287 - 225		7.5	13lock 19
	1892		16 17
1289 - 85	7 oct.	300	13 lock 2
	1892		9 10
			13 lock 6
			2 3
			13 lock 17
			15
			13lock 21
			5 6 31 32
1289 - 83	13 Oct.	200	13 lock 17
	1892		7 8 9 40 41
1296 - 184	21 Nov.		
	1892	100	13lock 22
			13 14 15

	1.	893	
Liber	12 ate	Amount	Release
1310 - 402	1 May	35	Release 1310ck 20 21 1310ck 17
	1893		21
1315 - 116	22 May	70	13 lock 17
	1893		5 6
1319 - 357	5 July	150	13 lock 19
	1893		46 47 48
1329 - 31	12 Aug.	150	13 Lock 19
	1893		5 11 40 41
1329 - 29	16 Aug.	100	13 Lock 19
	1893		10 00 00
1328 - 401	19 Aug.	70	13 Lock 17
	1893		23 24
1329 - 371	17 Sept.	35	13lock 19
	1893		H
1329 - 113	26 Sept.	350	13lock 17
	1893		25 26
			13lock 18
			12 13
			13lock 19
			44 45
			13lock 21
			25 26
			13lock 23
			1 2
1332 - 111	9 Oct.	200	Block 18
	1893		6 7 8 9 10 11
1337 - 130	25 Nov.	600	13lock 17
	1893		1 2 47 48
			13lock 18
			14 15 16 17 18
			19 20
			Block 20
			17 18 31 32 33 34

			1894					
Liber		1)ate	Amount	Rel	ease	2		
1345 -	391	5 march	150	13lock	19			
		1894		14 15				
				13Lock				
				17				
1357 -	,30	9 may	100	13lock	17			
		1894		10				
				13lock	18			
				34 35				
1364 -	230	8 Aug.	534	Block	5			
		1894		15 16				
				Block	6			
				7 8				
				13 lock	-			
				24				
				13lock	20			
				15 16	22	26	27	
					29	30		
				13 Lock	21			
				23 24	•			
				Block	22			
				9 10				
1.367 - 444	444	6 Sept.	67	13 lock	18			
		1894		36 37				
1372 -	188	18 Oct.	300	13Lock	5			
		1894		12	3	4	5	6
				13Lock	2			
				2				
				13Lock	22			
				11				

		1895	
Liber	19ate	Amount	Release
1387 - 106	12 March 1895	400	13 lock 4
	1070		17 1310ck 6
			1 4
			13lock 17
			14 19
			13lock 20
			14
			13 lock 21
			1 2
			13Lock 22 7 12
			13Lock 5
			7 8
1400 - 102	28 June	210	Block 6
	1895		57 58
			13 lock 3
			1 2
1402 - 132	1 Aug.	245	13lock 18
	1895		44 45
			13lock 20
			12 13
			13lock 22
			5 6 21
1416 - 28	7 19ec.	4.5.5	13 Lock 20
	1895		47 48 49 50 51 52
			13lock 17
			20 21 22
			27 28 29 30

1896
Liber 10ate Amount Release
1426\_303 8 April 100 13lock 16
1896 10
13lock 17
42 43

The Discharge of the mortgage is dated 20 April 1896.

Releases granted The North End Land Development Company implemented transformation of the farm Land to house lots.

The 19eed of 21 July 1891 is among the most dramatic of the conveyances. For \$3700 Oliver A. Hyatt, Elisha Hyatt and Sarah Hyatt released a strip of land along Post Road on which stood the house.

"13 equining at a point on the Northwesterly side of the White Plains Road, where the same is intersected by the southwesterly line of the lands now or late of one \_ 13 arry running thence Southwesterly along the Northwesterly side of the White Plains Road four hundred and fifty five feet thence North forty nine degrees forty four minutes and fifty seconds West three hundred and forty three Northerly degrees fifty four Minutes and twenty seconds tast and on a line parallel with the White Plains Road four hundred and sixty four feet, and nineteen one hundredship of a foot to the fouthwesterly line of the land of the said 13 arry thence Southeasterly along the said line of the lands of the said Barry three hundred and two feet and four one hundredthe of a foot to the point or place of beginning. Together with the hereditament, and appurtenances... 1256 - 210

On 25 July 1891 Oliver A. Hyatt reclaimed the house taking title from The North End Land Improvement Company for 5 3 500.

1242. 14



Office of The North End Land Improvement Company



The Cudner-Hyatt House is actually two houses. The Hyatt addition faces South, the other fronts Post Road.



Adams House

Other Cudner - Hyatt land heretofore sold by Heirs of Caleb Hyatt came under development of The North End Land Improvement Company.

19 June 1894 Helen Adams residing in the City of New York sold her scarsdale property to Henry E. Murgatroyd for \$ 50 000. Inc 1894 Deed bounds four separate parcels that fit together precisely.



The Adams Home surrounded by stately trees ~ tulip, chestrut, oak ~ revered as among scarsdale's oldest.

The Carriage House near 12 apot 12 oad, now Popham 12 oad, became the Office of Scarsdale Estates and Scarsdale Company.

Photograph by Hal Costain

Christmas Greeting of Stephen L. Angell & Co.



The Adams House became the original part of Heathcote Inn enlarged in 1912 and 1914.



Guest 13ooks in the Stephen L. Angell Collection at Scarsdale Public Library contain Signatures of Lon Chaney and Greta Garbo.

Heathcote Inn Apartments occupy the site of the Village Landmark demolished in 1950.

Henry G. Silleck did not sell the remaining portion of his farm to Charles Butler, but rather

Henry G. Silleck

+ Wife susan William Archer

1 April

1858 5 13 000

25 acres 381 - 194

William Archer

+ Wife Harriet

mary K. McGrath

26 Sept.

1860 5 16 500 25 acres

444 - 266

mary K. Me Gratle

Tames H. Sedqwick

2 June

1865 515 000 25 acres

566 - 430

James Henry Sedqwick died in France in 1872. After his Widow Katharine Warnick Sedqwick married Bernard Tone a series of 12 eeds were executed by her and her some. Indentures of 1889, 1892, 1895 and 1896 total eleven. Thus title to the 1/5 undivided share of each sedgwick son - Warnick Fames, David M. deceased, Henry James and Theodore - was eventually vexted in Kitty W. Tone.



Tompkins-Silleck-Sedqwick House

No Longer Carpenter

on the last day of March 1892 exactly three weeks after buying the corner plot at Mamaroneck and Garden from Fonathan H., Benedict F. Carpenter sold his scardale farm.

13 enedict T. Carpenter

+ Wife Sarah 13.

Welcome G. Hitchcock

31 march

1892 ( 28 000 60 acres

1265 - 260

The commonplace recital of the Beed of 1880 structures the updated description which repeats with frilk.

1880 "Northerly by the Road leading from the New York Post Road 1892 "Beginning at the coutheast corner of the New York Post Road

to Mamaroneck passing the house of Alexander M. Bruen and the road -- to Mamaroneck (called Mamaroneck Road)

and by land of Catharine 13. Fish.

pasterly along said Mamaroneck 120ad to land of the 12electa Park,

now or late of Priest and 13enjamin and Jormerly of Catharine 13. Fish

thonce southerly along said last mentioned land to a corner

factorly by said 120ad to Mamouroneck and in part by land of said Cutharine 13. Fish thence easterly along said land to said Mamaroneck Road

Southerly by land of Green Wright thence southerly along said road to land formerly of Green Wright deceased now party of the second part

and Westerly by land of Lawrence. Dobbs thence westerly along said last mentioned land to land of Dr. George D. Clift thence northerly along said last mentioned land

and land late of William Tompking now of Inn E. Coe and land of T. Cauan thence westerly along said Callan's land

land of Gilbert Ward
to land formerly of Gilbert Ward deceased now his heirs
thence northerly along said last mentioned land
thence westerly along said land

and the New York Post Road to the said New York Post Road
thence northerlyalong said road to said mamaroneck Road ---

Containing sisty eight Acres be the same more or less " containing all the land within said bounds being sixty acros more or less"

1880 974 - 87 1892 1 269 - 260 Alexander Fleming Popham

14 July
1866
1933
Victoria Whitney
19 April
1866
1967
1007

## Edith Popham

1843		
victoria Whitney Popham	m. Vincent Martin Myerk	6 Oct.
28 Feb.		1914
1894		
Either Livingston Popham	m. Harold 13. Woolner	27 Aug.
25 Sept.		1921
1895		
Lewis Charles Popham	m. Harriet Andreas	24 May
12 feb.		1924
1847		

burial hee, Massachusetts

ashes buried It. Tames the hess

"Wayside Cottage

2 July 1892 Charles Butler acquired the other moiety of late Varian holdings to which Sarah Huldah Popham took title from Catharine S. Hall and Husband 25 October 1862. 489 - 452

That part of the farm was mortgaged 31 March 1863 by Carah Huldan Popham and Huxband William H. Popham to George 12. Varian and James Varian. The Mortgage weed declares it a portion of the Farm of land which Mark (pencer bought from George w. Varian and Tames Varian 12 February 1851.


1863 bounds

"On the North by land of Charles 13utlor on the East by said division line on the South by land late of William S. Popham and on the West by the Bronx River"

Meg 331 - 30

mark Spencer Popham and Others, all Heirs, Eliza H. Popham, G. Morris Popham, Sarah Pursor, J. Lewis Popham, and William H. Popham and Wife Lydia conveyed 107 60 acres for \$ 40 000.

1278- 41



The Old Hyatt - Hadden - Varian Houses became "Wayside Cottage" in Butler Years

1 March 1893

Charter 13utler bought back a 5 acre plot
next the Old Turnpike road to White 19lains. The land
which adjoined the redquick Estate had been conveyed
to Ellen G. 13utler in two reparate 19eed; 1866 and 1874
by Charler 13utler and his Wife Eliza A. 13utler.
MapleHurst with manrion and carriage house was granted
to Charler 13utler for \$ 20 125 by Ellen G. 13utler,
widow of 13enjamin f. 13utler.

874 - 300

1305 - 145

Will of Phebe Carpenter

Thebe Carpenter made her Will 24 August 1888.

The named two of her sons Executors - Conathan H. Carpenter and Charles Carpenter.

"I give and bequeath to my daughter

12 hebe A. Carpenter all my household furniture

and wearing apparel ~ also my personal estate

which shall belong to me."

The Will, presented for probate by the witnesses Edmund Titus and Esther C. Titus, 7 September 1892 was recorded the same day.

Will 116 . 535

## Will - Isaac Lefurgy Lefurgy Holding

"I give and bequeath to my two som jointly Albert and sherman befurgy my farm on which they now reside in the town of scars date with all the appurtenances thereon of any description all stock, hay, grain, carriages, waggons, sleight, harness be together with all the household furniture to share and share alike to them and their heirs forever.

I authorize and empower my two sons
Albert + I. Sherman Lefurgy
to sell the farm whenever they can realize
the sum of Twenty thousand dollars,
otherwise the time mentioned viz:
5 years must remain in full force."
Will 118 - 560

Albert Lejurqy

4 Wise Allie

Isaac Sherman Lejurqy

to

Thomas Simpson

t.

7 Oct.

1901 One Dollar 48.327

came premises conveyed to Isaac Lejurgy bu

Stephen Samson

on 1 April 1872

803 - 302

+ wife

und Miram K. Benedict 7 April 1873 + Wife

841 - 316

860

Thomas Simpson

4 Wife Grace S.

Ida 13. Morrell

10 Nov.

1904 | 10 10

1691 - 412

Ida 13. Morrell

Clarence M. Vavis

28 Feb.

1920 One wollar 10.019

2240 - 218

Clarence M. Davis 4 Wije Eleanory.

of City of New York

8 April 1925 \$ 100 10.019

2560 - 465

fanny £. Rongy of City of New York James 12. Roberts of Jacksonville, £la.

19 Mar.

1947 One Dollar

4506\_ 17

James 12. 120 berts

55 Garden Road

13 ernard Д. Feldman

3 Continental Road

21 Aug. 1957 5 10

5732.398

Bernard A. Feldman

Borah . T. White

## William H. Popham Heix

The Estate of William Hill Popham as property of his Heirs involves settlement of a complaint suit in Supreme Court in White Plains.

16 Fanuary 1894 Henry F. Dykman as Referee conveyed property to Eliza H. Popham, George Morris Popham and Fames Lenox Popham.

to William L. Banks who had assigned his bid in writing to the three and to William L. Popham, in: 1278-50

George Morris Popham dated his Will 2 August 1894. He bequeathed to his Sister Eliza U. Popham all his right title and interest in his real estate 25 947 acres bounded

- N land of Mary Flemming
  occupied by William 13leecker
  tand formerly of William 5. Popham
  tand of Annie 7. Popham
- E New York Post Road
- 1 Road to scarsdale Depot
- W Church Lane
  land occupied by Church of St. Tames the Less
  new road east side of A.13. Crane property
  to 13 utler lane so called

The next item pietures, captures a style of life that was jading when the Will was proved a November 1908.

"I also give and bequeath to my sister Eliza H. Popham all the horses carriages wagons harness sleighs and stable jurnishings of all kind and description and all household jurniture and jewelry..."

The remainder of his estate he divides two-thirds, one-third between his sister Eliza X. and his brother, Tames Lanox Popham. He names Eliza X. sole Executrix.

18 January 1897 Contract 1451-451
G. Morris Popham, Eliza H. Popham, James Lenox Popham
and Lydia Popham, widow of William Hill Popham, Jr.
Signed a contract with Henry G. Autenrieth. They agreed
to grant land adjoining his residence property.
The weed for the tract along Church Lane was given
25 February 1897.

1452. 244

The same Grantors conveyed 368 acres lying North of the road to the station to Henry G. Autenrieth 13 Tanuary 1903.

Among Weeds given, one to Union Free School Wistrict No.1. G. Morris Popham and Fliza H. Popham sold 2.093 acres on Post Road and Wepot Road for 5 6 000 on 2 May 1905.

1707. 331

Post Road School opened in March 1906.

Sold to the Village, in 1917 the School became Village Hall. The familiar landmark was demolished to make way for a new structure.

## welcome G. Hirchcock



nn. (sephen L. Angell wrote regarding the photograph of the first home of the Scarsdale National Bank

"The building shown was constructed about 1902 to provide office space for the scarsdale Company, a company formed by sames G. Cannon to aid in the disposal of acreage properties acquired for investment by welcome G. Hitchcock and which had to be liquidated because of Mr. Hitchcock's financial reverses.

Mr. Cannon was Vice President of the Fourth National Bank one of Hitchcock's chief creditors. As a resident of Scarsdale, Mr. Cannon not only did much to help Hitchcock but also his intelligent and constructive policies were an important influence upon the character of the Village as we know it today"

Property conveyed by William T. Curtis, Assignee of Welcome G. Hitchcock on 16 Tune 1898 for 6622 600 to Tames G. Cannon, Warner Van Norden and Edmund C. Converse is recorded in Liber 1493 pages 298 - 343.

No.	Year	Acres	Grantor	1 <sup>2</sup> lace Amount	
1	11 Fiely	8	Toceph W. Howe	Westchester	1207. 288
	1890		4 Others		
2	11 Tuly 1890	127,000	George 1? Clapp Executors Toteph W. Howe	scarsdale	1207- 288
			Charles F. Moulton formerly Benjamin Underhill		
3	413ec.	66	Compelia A. Doyle	NewKochelle	1244 - 263
	1841	1	formerly Edwin 1. Underhill Wife to	34 000	
		77 98	Lowis G. Morris  and  Lsaac Adriance + Wife		
			to Lowis G. morris		
4	12 Mar. 1892	42 /2	Cornalius 13. Fish + Wife EmmaA. formarty		1264 - 179
			samuel J. 13 arnes and		
		4		New Rochelle	
5	10 April	60	Benedict J. Carpenter		1265 - 260
	1892		4 Wije Sarah 13.	\$ 28 000	
6	30 Mar. 1893	334	mary T. Callan formarly Cornelius 13. Eich	Scarsdale	1310 - 283
			437		

No.	Year	Acres	Grantor	<sup>17</sup> lace Amount	Record
				Amount	
7	1 Aneil.	86 57	Elizabeth Wright		1264 - 265
•	1 April 1892	100			
	1892		<i>formerly</i>	60 000	
			Forris Cornell		
			excepting		
			2 acres to		
			Charles Carpenter		
	ائس ۸ میزا	7 756	Hanne ~ Maleur an		271
8	2 April	1000	Henry 7. Bykman		1275 - 331
	1892	64	Referee		
		50 000	formerly	Yonkers	
		3 756 1000 50 64	William H. Popham	40 000	
			escepting	4	
			i acre to		
			Tames 13rite		
		403			
9	2 Feb.	62 000	Robert (herwood		1302 - 401
	2 Feb. 1893	100	Even Peck	44 032	
			+ Wife Mary Lavinia	**	
10	1 Testes	7.3 408	Salve & marks	Sandala	1349 - 148
, ,	.000	1000	John J. Wrake		1.79 - 170
	הףטו		excepting	\$ 25 000	
			37 acres 10	408	
		C	stated 10 Larence L.Smith 22	000	
		CI	W Wastanuan H	409	
			liver A. Hyatt 4	829	
				084	
			,,		
	20.0			C 1122 1 1	
11	20 Oct.	12	margaret berry	Greenburgh	
	20 Oct.	s brecer	margaret 13erry michael 13erry	Greenburgh	
12	30 Time	78 500	Thomas N. White	Harrison	
	30 Tune 1892	100	Thomas N. White  + Wife Almira L.	\$ 25 000	
	, , ,		43- ,	4 2.000	
4.00	40.01-0	7	Ct and Caller		
13	10 Nov.		Moma Canar	Greenburgh	1284 - 347
	1892		Thomas Callan + Wife Mary 7.	One wollar	1289 - 347
14	8 France	1.040	Cornelia A. Leggo	Greenburgh	1313 - 460
	1893			\$ 10 000	1313 - 460
				4	
	•	01454 ft.	866		

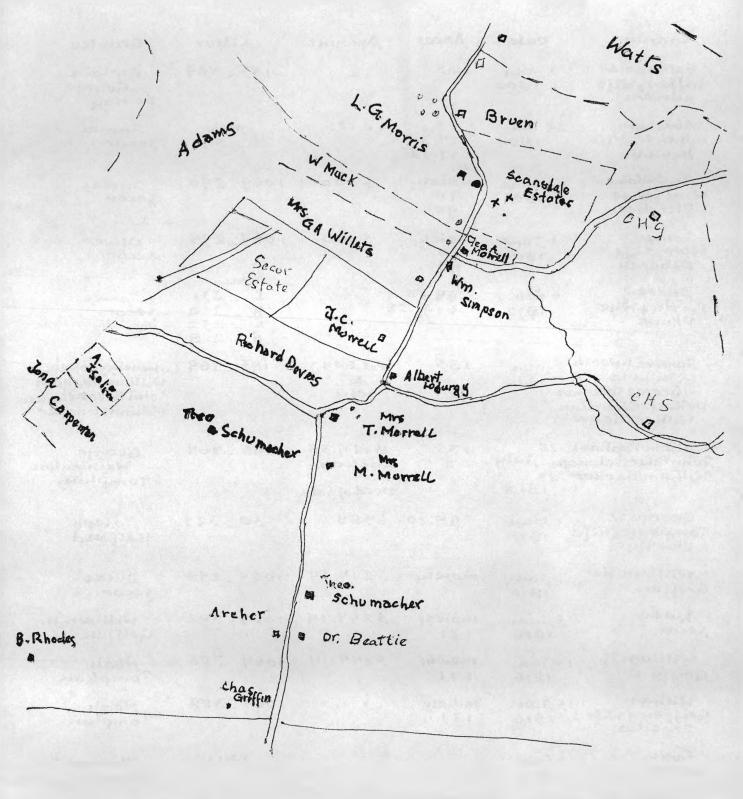
	***				
No.	Year		Grantor	Place Amount	Record
15	13 Feb.	<i>small</i>	John H. Hart	Greenburgh	1 13 03 - 423
	1893	small triangle	.iohn H. Hart + Wife Abbie Ann		
16	14 Feb.	parcel	John W. Gallaway	Greenburgh	11301 - 335
	1843		John W. Gallaway + Wife Elizabeth	One wollar	
17	14 Feb.	1/8	John W. Gallaway	Greenburgh	1301 - 336
	1893	8	John W. Gallaway + Wije Žlizabeth	,	
18	26 Oct.	Lon	hydia M. White	Scaredale	1252 - 6
	1891	nalf	13-15-21-22-23	Greenburgh	
		interest	24.25.26.27	\$ 25 825	
19	16 Nov.	Lots	Charles 13utler	scarsdale	1250 - 450
	16 ,Nov. 1891	•	16-11 Block No. 16	Greenburgh	
			10-11 13Lock, No. 18	\$ 4 055	
20	18 Dec.	276	George W. Quintard	Harrison	1255 . 215
	1891		George E. Weed	< 40 000	
			Assignoes and Trustees o	uf"	
			John Roach		
			John 13. Hoach		
			William F. Mc Pherro	n	
21	.5 10ec.	57.377	Arthur	Eastchoster	1342 - 1
			uburban Home Compai		
		2 parcels	Jormerly	One Wollar	
			George W. Ackerman		
		141	reluding purchase from		
			Harvey 13 aker		
			+ wije claricca M.		
12	25 mar:	11 65	,martha É. Van Wyck	Scarsdale	1264- 54
• •	1892	100	Charles 13. Van Wyck	4	
	, , .		Henry L. van wyck	*	
			George W. Blunt		
		1	Executors and Trustees of		
			Henry L. Van Wyck		
			,,-,,, d , ,, ,, ,, ,, ,, ,, ,, ,, ,, ,, ,,		

,No.	rear	Acres	Grantor	Place Record
23	13,April 1892		George 13. me Cabe mary 7. D. me Cabe 12hebe A. me Cabe Ellen A. me Cabe	(caridale 1266 - 64 22 575
24	27 juay 1892		Martha E. Van Wyck Charles Van Wyck Henry L. Van Wyck George W. 13lunt cecutors and Trustees of Henry L. Van Wyck	
25	14 April 1892		Mary Willetts and George A. Willetts Executor of Eliza Willetts Jormarly Nacols Willetts	Searsdale 1266 - 79
26	26 April 1892		12 avid 5. Garth + Wife Sucan C. excepting Lots 37.38.39-40.66.67	Eastchester 1266 _ 244 \$ 35 950,20
27	24 19ec. 1892		Charles F. 13utler Guardian Mary Ann 13utler	Graenburgh 1297 - 386
			Mary Ann Butler	Greenburgh 1297 - 387
28	10 Oct.	parcel Lots	formerly	Greenburgh 1250 - 168  Hartsdale 1250 - 165
29	20 Sept. 1892		Fohn Hunter Hart + Wife Abbie Ann	Greenburgh 1293_352

,No.	Year Acres	Grantor	Place Record
30	17 Jan. 174 1843	Thomas T. Hart Toseph F. Hart Twife Ella T.	Amount Greenburgh 1301 _ 345 < 62 000
31	11 Sept. 6.626 1895 half interest	Mary Wincott  1808 13yrne Anthony 7.13yrne  Catharine 13yrne  Margaret C. 13yrne	Scaredale 1410 - 43
32	31 Mar. 338 1893 half interest	Stephen L. Ward Nancy Carlock	Scaredale 1307 - 442
33	9 Oct. tract 1897	cornelius 13. fich + Wise Emma A.	White Plaim 1472 _ 102 One 120llar

Frederick Henry Gunning
25 May 18 Fan.
1871 1906
Louise Clement Popham
4 March 28 Fan.
1875 1961
Married 11 Fanuary 1899

Frances morris Gunning
21 Oct. 22 Aug.
1899 1902
Louise Popham Gunning m. Paul Bana 20 Sept.
13 May
1903



Grantor	vale	Acres	Amount	Liber	Grantee
Bartholomen Griffen + Wife Miriam	1 May 1800	135	-	145.469	Caplain George De Kay
Abraham Boncker, Wife Hannah	29 70sc. 1804	63 24.3 17-12	3 125	Mea. H_391	Tamer
Bartholomen Ward, Wife Elixabeth	12 Fune 1805	moiety 90	5000	1069_290	secor secor
Tames Sécor, Wije Deborah	1,7une 1806	4.0iety 70 90	5 000	1069_294	Secon Oliver
Andrew Purdy + Wije Phébe	6 řeb. 1912	69.13	2	M. 331 H. 250 L. 252 N. 218	Secon
james Elsword juliana George Colem DeKay Guardi William Howe	1814 an 11	135	Petition to Sell	145 469	Commissioners William Yopham John Feler Belance William Barker
William Pophan Tohn Peter Welan William Barker	1 12 1004 Tuly 1814	135	\$129.58 Auction veed of Sale	145 . 469	George Washington Tompking
George W. Charity	1 May 2 1815	94.20	6588	50 _ 329	Foreph Untfield
William H. Griffen	1 Jan. 1816	moiety	5 244.14	1069.298	I (aae (ecor
Jecor	5,7an. 1816	moiety	5244.14	1069-302	William H. Griffen
William H. Griffen	15,7an. 1816	moiety 171	5244.14	1069 _305	Noah
William Griffen i Wife Priscilla	15,7an. 1816	moiay 171'	<u> </u>	1064_308	Noah Tompkins
ferris Cornell	3 feb. 1816			H _ 86	Thomas I.
Thomas I. Cornell	12 Feb. 1816	<sup>3</sup> / <sub>3</sub> (har 102 11.2.16		7 _ 85	Samuel Cornell
Helinor Isaac Anna	20 Feb. 1816	moiety 171.38	5500	1069 - 310	Noah Tompking
Deborah			872		

.Tohn Peter	May	undivided	\$ 1,	160	Tames
Welancey	1916	thare	•		Cooper
in Trust					Suran Augusta
					Cooper
~					
John Peter	2 May	Parcel	\$ 10.	5 - 162	Tames
velanceur Wye	1816	54.5	•		Cooper
tlizabeth		itizkoren			Suran Augusta
					Cooper
2 1 (6000)		a 14			.1 4
Phebe ((ecor)	26 June	Quit	§ 1.	1069=314	Noah
Vancchoorehaven	1816	Claun			Tompkins
<b>~</b>		443	M 404	171 0	*
Thomas Cornell Executor	5 May	A . C.	4 000	131- 8	Isaac
Veter Cornell	1917				Дин
John Bates					Deborah
, to the Collect					secon
John Peter	3,7am.	<i><b>East</b></i>	\$ h.	recited	Thomas, Tames
velancen + Wife	1818	Portion	4	32 - 79	rdward f
ilizabeth		Parcel			Delancey
		#8			Tames
					Turan Augusta
					Cooper
Nonathan	I May	145%	10000	477 _ 6	Elijah
Carpenter	1818				Tompking
Executors					
Noah Tompkins					
William H. Cornell					
Richard Caspenter					
# 111 . A	4.04			44 99 99 4	42: 1 1
Flijah	1 May	145%	10000	477 - 1	Richard
Tompking	1818				Benedict
					Carpenter
George	5 May	Quit	į 1.	1069-316	Noah
Baxter+Wife	1818	Claim		10010	Tompkins
Mary	, , , ,				Templetiti
Moali	8 April			WILL	tlijah
Tompkins	1820			2 - 34	Samuel
					Tompking
Benjamin	26 May	63	3000	Mig.	Henry
Cornell+Wife	1820	17.1.2		11 - 205	Actor
Pamelia					
	a. Cal.	A	•		and the same of
Thomas, Tames	21 Feb.	Portion	\$ 1.	w - 305	John Peter
hy Mother	1823	Parcel			Dekancey
Mary Jane		#8			
nelancey		3.0			
cooper+Wife					
Swan Augusta					
,					
Tames	1 May	80	3000	W-364	George
Cooper + Wife	1823	go Hickorica	3000	., ., ., .	willis
Curan Augusta					
Tochua	30 May	80	Peleace	W.366	George
Brooks	1823	Hickory	5 1.		Willik
		AGU INS	2		
		87	• *		

Robert justermot	30 May 1823	80 Mickories	Release	W- 367	George Willia
vavid S. Tiones Guardian	1 May	159 Hickories	2108.28	Mtq 805. 31	George Willis
frances Bignon			600		**
Ferris	3 Fan. 1825	91年.32 22.28	528	2-198	Horton
Tohn Townsend	24 mar. 1825	70 Hickories	250	2-272	Forhua Brooks
Theriff					
Marsield Wife Charity	2 Fan. 1826	61 <sup>2</sup> 4.20	2750	26.403	James Harfield
John Peter De Lancey	11 Fan. 1826	Portion	\$ 1-	Recited 32. 19	Cooper
in Truct to William Heatheot De Lancey	e	parcel #8			4 Heirs
Benjamin Underhill Executor Toshua Underhil	18 Fam. 1827	33	660	231. 204	rames Natsield
Tothua	30 April	35/2	800	31. 62	20166
BrookstWife Martha	1827			• • • • • • • • • • • • • • • • • • • •	Licher
Brooks, Wije Martha	30 April 1827	354	1050	184. 413	Richard Palmer
John Peter Delancey	26 Mar. 1828	32		WILL L - 206	martha Alabella Behancey
George W. Tomoking Wije	3 May	44	1600	53-383	13eth Horton
Tompking Wife Charity					
martha.A. DeLancey	14 (ept. 1832	32	1200	48.52	Isaac A. Underhill
Benjamin Cornell+Wife Permelia	10 Tan. 1833	94.1.86	disigned	48. 66	Assignees William H. Cornell William H. Burling
Isaac A. Undorhill wije Mary	8 April 1833	32	1600	50. 181	rames Van Warl
13 etts Horton: Wise	22 April 1833	414.32 25.28		50. 334	Trizabeth Osbrey Widow
Cornelia'		*2/28			of John Ochrey
Flijah Tompking Wife	1 May	share 45	1000	83. 121	teac
neborah			374		

13enjamin Cornell Assignees	1 May 1953	94.1.86	3 205	50,495	William 13. Mead
Benjamin Cornell Assignees	1 May 1833	1 19.1.23	12 000	51-192	Thomas Ketchum
13 enjamin Cornell	1 May 1833	103	4152	52-358	Marren
Assignees					Tompking
Norren	19.33	4.3.2	200.	51-175	William 13. Mead
Tompkins					
William B. mead + Wije Tophia	1, May 1833	5	575	50,500	Foreph Carpenter
Foreph Warren	1 May 1833	87.3,2	3 504.12	52.498	rohn Morrell
Tompkins					
William B. Mead 4 Wife Sophia	27.7une 1833	冶	50.	51-244	Thomas Ketchum
		3			
Thomas Ketchum + Wije Mary	1833 1833	74	2.5,	51.245	William 13. Mead
13etts Horton	22 Mar. 1834	44	2 000	53,344	Richard Benedict Carpenter
Richard 13enedict Carpenter Wife	26 May 1835	4.3	362.	60_ 98	Caleb Valentine
Phebe					
William B. Mead 4 Wife Sophia	11 Mar. 1836	44	7 500	65,202	Charles A. £lijah F. Purdy
Samuel Youngs	26 Oct.	114	4 800	79.376	Samuel Cornell
m in C	1836				
					e
Samuel Tompkins † Wije Mary	1, April 1837	moiety 71.133 91.3.5	7.500	74 - 90	Elijah Tompkins
Richard 13 enedict Carpenter+Wije Nuebe	25 April 1837	22.1.22	399.21	72-77	Abraham Brower
					Min and
ramei Van Wart + Wije	1 May	32	1600	79-495	Hiram 13enedict
Ellen		8	75		

Terre	sfeb.	35/2	1 650	83.139	Niram
fisher, Wije	1639	Hickories			Benedict
Mary 13.					
-	06-4-4			0= 41=0	C
Trace	25 Mar	45	5 000	83.408	George
Ann	1839				Wildey
Secor					
Canada	15 April			WILL	Tacolo
George Willess	1841			W-552	George
winch	467.87				Willeti
					•
Marthad.	19 Mar	47112	2,355.60	99-130	Tohn
Delancey	1842	100			Angerme
				4 7114	
Abraham		22.1.22	1 000	1200,348	Phebe
Brower, Wije	1842				Donovan
iane	ack 3 May				
Nathaniel	307an			WILL	Anna
Brown	1845			28.176	13 rown
progen	10 15			2011(0	D10-11-
Llizabeth	1 April	913,32	6 500	146-18	Catherine 13.
Osbrey	1850				fich
		22.28			•
		~			
William H.	23 sept.	Lace	5 I-	260-175	Paul
Delancey	1850	Portion			fennimore
		Parcel	Transfer		Cooper
		मेड	Trust		
A A	12 Mar.				Sacob
George A.	1851				Willets
Willets + Wife Charlotte H.					
Tacob	12 Mar.	80	4 000	268-282	George A.
Willets	1851	10			Willets
Sacob	12,Mar	69	7 000	440- 51	mary
Willet	1851				Rliza
					Willek
Paul F.	I Oct.	57.3.23	š 1.	260.382	Sugan A.F.
_	1851	* ( * * * * * * * * * * * * * * * * * *	4		Cooper
Cooper					C
charles A.	1 April	94	4 000	181.467	John R.
Elijahf.	1952	•			farrington
Purdy Wife					
Sophia					
	- <b>~</b> .	41	7 444	4-7 (4	~ .
Franklin T.	21 June	share	3 000	203.10	John
morrell thise	1852	80			inorrell
<i>Éleanor</i>		80 43			
		7947			
Richard	18 (ept	35	2000	205.419	James F.
Palmer	1852	Hickories			Either D.
					Susan F.
					Palmer
		. 3			
Tames	31 Mar.	6174.28	10000	229. 13	Lewis G.
Hatfield - Wife	1853	14	2~/		Morris
Lither f.		•	376		

Thomas I. Cornell	1853	48 575	3866	229 - 1	Lewis G. Morris
Thomas I. Cornell	1 April 1853	48 515	3866	229-18	D. Sydig Suydam
Thomas I. Cornell	1 April 1853	86 530	8571.71	229.22	William Foulke
Tames F. Esther D. Susan F. Palmer	17 Aug. 1853	3.5 Hickorius	2 000	243.162	Richard Palmer
CLAPACI					
suman A.	6 feb. 1854	60 East	7 000	260.384	Fames Humes
Newy Frederick Phinney+Wife Caroline Martha		Portion Parcel #8			
Anne Charlotte Fennimore Cooper					
Richard Cooper + Wise Maria Frances Paul T.					
Cooper					
Tames Humes + Wife	6feb. 1854	60 East Portion Parcel	<u>.</u> 1.	290-36	Alexander M. Bruen
		n 8			
Thebe Tompkins	20 May 1854	share 12	Š. L.	357.345	Tohn morrell
Nathaniel 13 rown	2 Oct. 1854			471LL 28-176 969-150	Nehemiah Brown
Nehemiah Brown 4 Wije Abby Jane	80et. 1854	54.1.39 71-2-12	12 000	285-148	Famer Baxter
Lewis C. 1 <sup>9</sup> latt Referce	30April 1855	80 88 43	17 147	302-70	Tohn Morrell
Tokn morrell	3 May 1855	moiety Bo	4 000	302-87	Ann Burlis
John morrell	3 May 1855	чү	4747	302.89	William Morrell
.Tohn Morrell	3 May 1855	83	4 400	302.91	Tane Purdy Daniel Morrell
Wildeyt Wife 1°hebe	10 Aug.	4.5 8:	6 500 77	315-256	Krephen Kankon

v. Lydig Suydam	1 Nov.	48 525	5 343,2	5 317-101	Eleanor Elizabeth (mith Nwift
William Morrell, Wife Narah A. David S. Burtis + Wife Anna	175the	80 80 43	16 000	351-175	John Morrell
Mary_Widow Nicholas Morrell Daniel Morrell					
Cornell	22 7 une 1856	102		Intestate File No. 35 1856	Arthur
			•	Administrati	Kachel É. Cornell
Franklin M. Purdy Special Guardian Isaac Purdy	63an. 1 <b>8</b> 57	80 80 43	2 400	351.183	Morrell
Robert N. Rimma Morrell	10,7an. 1857	80 80 43	1 700	351-179	John
Special Guardian Mosiah 7. Mitchel		7.			
Morrell	6 Feb. 1857	83	5 000	351.321	vaniel Griffen
Norrell	14 Feb. 1857	47	4747	355.308	William Morrell
Angerine Many	1 April 1857	47,000	7 066.8	0 354-382	kewix G. Morrix
William Foulke+Wije Mary	10ct.	86 57	12 000	367.354	Green Tackson Wright
Arthur Eliza Hannah Kachel E. Cornell		aster educting ighway	4 800	390-182	Hiram Benedict
Tames Baxter+Wije Catharine	1. April 1859	54.139	12 600	403_402	Benjamin Archer
Sarah A. morrell Phebe S.	12 April 1859	119.1.23	12 000	405.358	īlijah Tompkins
Norcass. Mary 7. Ketchum		8	178		

Thisah Tompking	12 April 1859	119.1.23	12 000	40-433	william Morrell
Richard Carpentar	19.May	145/2		111LL 11 - 24	Benedict Carpenter
Éleanor Élizebeth Smil Swift	2.April 1860	48 575	57.50	431.294	.Tackcon Green Wright
Thebe Bonosan	1 Aug.			179-142	Macabe 10.
Tames V. McCabe	31 Oct. 1860	22.1.22	2200	447- 22	Catherine H. Fich
Lijah Tompking	1,May 1862	171.28	÷ 1-	565-124	Lijak (. Noak (. Tompking
Hannah Rosell Husband Montgomery Rosell	20 Oct. 1862	100	437	487 - 96	Arthur Eliza Rachel Cornell
Hiram Benedict	1 April 1864	(32410)	2000	571-319	Hiram 16. 13 enedict
Tane-Widow of Hiram Ann M. Benedict Aaron S.	3 Aug. 1865	Hickory	.5000	570-296	Hiram 16. 13 engdiet
Benedict Suran David H. Benedict					
Sarah CharlesG. Benedict Mandaret					
Thild Tane Carpenter, Huban Conathan Carpen	nd nor				
caleb Valentine wife martha	9,may 1866	2 82	564	596-468	Nancy E. Palmer
Caleb Valentine, Vije Martha	26 May 1866	pounds	į .	600 - 280	Darius Valentine
rackson	30Mar. 1867	86 57 100 48 515	11000	633 - 354	Green Wright
zohn R. Farrington-Wife Mannah	15 April 1867	94	13000	630-139	William Archer

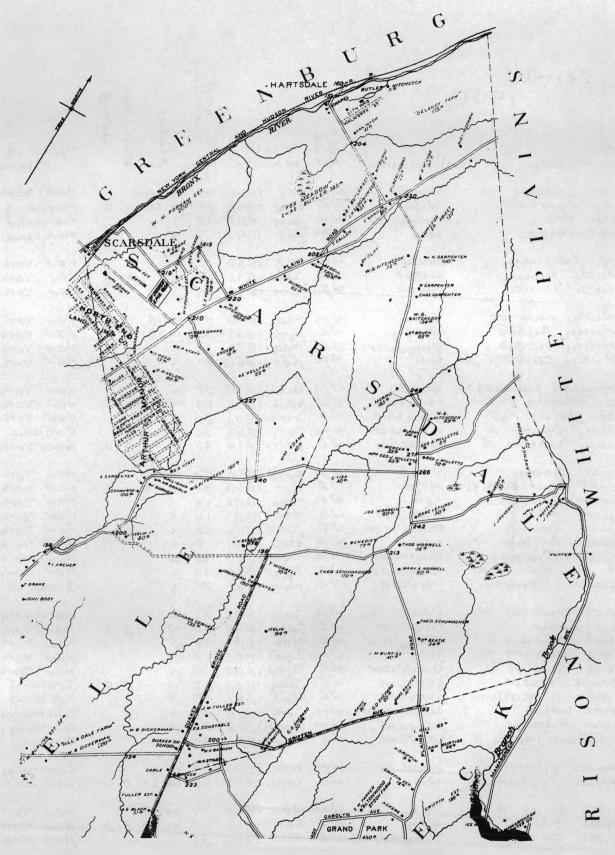
Valentine , Vije Euch	1868	bounds	150	659.111	Villiam H. Fich
Caleb Valentine	17 (ept. 1868	1 34		688_202	William H. Fijh
.1 =		- 82	6641	~~~	. *****
Nancy E. Valmer	5 Oct. 1869	282	.564	729- 15	William H. Fişh
Éliza	1 10 ec.	102	17 000	733-342	Nathan
Rachel Cornell	1869	102	,,,,,,,,,,,,,,,,,,,,,,,,,,,,,,,,,,,,,,,	(00000	howard alias Nathan
					Thomas
44.4					
Benedict	1 April	100	15 000	441-338	ronathan
vuebe	1870				Horton Carpenter
					•
Benedict	18, Tune	1/2	600	1235. 422	Nachkon
Carpenter+Wife	1871				Wright
Phebe					
and it are	a A and I	46		902 702	*****
lamon thise	1 April	45	16 500	803.302	Isaac
Namion Lwitz	1972				Lejurqy
Caroline					
Hiram K.	1 April	2	800	841. 316	Isaac
13 enedict + Wije	1872	~			Lejurqu
Louis					20,0
1.5					
Gerard M.	9 Nov.				ž liza
Stevens	1874				Cornell
Stevens Referee					
a alm	000	44.00		WILL	* al * * * * * * * * * * * * * * * * * *
, Tohn	22 Tune 1875	47		75, 504	Morrell Burtis
morrell	19(3			10000	euro
Robert C.	19 May	54.1.39	5 000	916-202	William H.
Archer+Wife	1876	71.2.12			Archer
Mary H.		•			•
Benjamin H.					
Archer wife					
itta					
Limity					
Britt + ilusband					
Gilbert Britt					
Fordam					
Archertrise					
Emma Lliza					
Archer - Widow					
Swan Fane	19 may	54.1.39	1 1 000	916.234	William H.
Sirang + Huband	1876	71.2.12			Nittiam H.
Tames B. Strang					200
John Cromwell					
Archer+Wife					
mary frances					
			2		
Llijak	1 Tuly	100	\$ 1.	941 - 337	Tonathan
Tompkins	1876		880		Carpenter
			-		•

Elijah Tompkin	1 Fiely 1876	45	į. i.	474 107	Benedict j. Carpenser
Sucan Fane Strang Fohn Comme	14.7une 1878 1	3,00	š 1-	953 - 64	William H. Archer
Robert I. Benjamin H. Sarah Archer					
Emily 13 met					
Fordham Eliza -Widow of Benjamin					
Archer		2013			
William M. Archer + Wife Martha	1879	3 100 4192 4190	6834	953 - 72	Vavid Beatie
Eliza Rachel E. Cornell	1974	102	13 000	9.59.203	Elias Samuel Barnes
Genedics Carpenter Executors	1,7an. 1880	.58	15 000	974- 87	Henedict Jr. Carpenter
Charles Fonathan H. Bichard L.					
Carpenter					
William Archer+Wife Susan Ann	2 April 1880	74 1000	8 880	977-317	Hiram K. 13enediet
Morrell	301ept. 1881	chare	4 000	999 - 285	Thomas K. Morrell
George A. Willels	1 May 1883	70.85	10 000	1025.404	George 7. Willett
Green Wright	23,May 1883	86,00	į L	1026-385	Gilbert A. Wright
Gilbert A. Wright	29 May 1883		<u>.</u> 1.	1026-380	Llizabeth Wright
Hiram K. 13enedict + Wife Louisa M.	16feb. 1884	35 2 Hickories	6 000	1039-357	William Mercer
Catherine 13.	21 May 1884			WILL 48-408	catherine H.
Sarah A. Mary Ann Moseph C.	23 Jan. 1685		<u>.</u> 1.	1055-415	Thomas K. Morrell
morrell		8	81		

William	1.April 1885	20 455	4 000	1059.448	Thomac K. Morrell'
Carah Helena Mary Louise Tompkins	28 Nov. 1885	171.28	7 311.30	1072 - 230	Theodore
Elijah Tonipking	28 Nov. 1885	79.1.33 91.3.5	9 000	1072.233	Theodore Schumacker
Mary G. Tompkins	28 Nov. 1885	Pelease of Dower	1 699.40	1072 - 237	Theodore Schumacker
Toreph C. Narah A.	1888 1888	65	4.500	1131 - 422	Marianna Morrell
Morrell Catherine 13.					slein
fich					
Catharine H	•				Heins
Samuel 7. Barnes, Wife Sarah G.	5 Jan. 1889	60	12 000	1155 . 29	Ida 13. Morrell
Hannah L. Barnes Martha T. Wid Of Samuel	low				
Barnes					
Catherine 13. Van Aktyne	.5 dord 1889	914		1161-395	William H. Fish
Mary A. Hamilton		22.29			
William H. Cornelius 13.		22.1.22			
Cortlands		134			
Fish					
Cornelius 13. fish + Wife	15 April 1889	122	\$ 1.	1165 - 55	William H. Fish
Henrietta		triangle			
K.13ayard Cortlandt T.C.13ækma	4				
Figh					
William H.	10 Jan.	122	3 000	1191 - 20	Corneliu 13.
Fish, wife mary H.	1890	triangle			fişh
Cornelius 13. Fish + Wije Kmma.A.	23 April 1890		30 000	1200.368	George É. Priest Charles M.
					13 enjamin
Henrietta 7. C. 13eekma	29 May 18 90	thare triangle	; i.	1209. 85	Cortlandt Fixh
rich			882		

Corneliu B. Tick Wije Emma A.	1890	share triangle	100.	1209 - 88	Cortlandt Fish
George £. Priest ¡Wife Amelia Charles M. Benjamin	24 plos. 1890	z	7 000	1222-212	Cornelius 13. Fich
žlizabeth Wright	30gc. 1890	2	1 400	1220-296	Charles Carpenter
Samuel 7. Barner + Wife Sarah G.	20 April 1891	42%	6500	1231-227	Cornelius B. Cortlandt Fish
Tackson Wright Hife Sarah Ann	8,7 cme 1891	Lot	600	1235_422	Charles Butler
Lither 1). Palmer	10,7uly 1891	3.5 Hickorie	5000	1238_277	Narah A. Willets
Tonathan H. Carpenter Wife Emma M.	10 Mat. 1892	Lot	2 000	1262 - 33	Benedict 7. Carpenter
Tonashan X- Carpenter Wife Kmma M	10 <sub>1</sub> Mar. 1892	Lot	2000	1262 - 34	Esther C. Titus
Cornelius B. Fish + Wife Emma A Cortlandt Fish	12Mar. 1892	42/2	15 000	1264-179	Walcome G. Hireheock
13 enediet 7. Carpenter Wije Narah 13.	31 Mar. 1892	60	28 000	1265-260	Walcome G. Hitchcock
Elizabeth Wright	1 April 1892	86,57 48,575 48,575	60 000	1264-265	Welcome G. Hitchcock
Mary Willets Executor George Millets	12 April 1892	69	12 500	1266-79	Welcome G. Hitcheock
Isaac Lejurqu	17, May 1893	45		118-550	Albert Legurgy
Hiram K. Benedict tWije Louisa M.	1 Taly 1843	38752	11900	1318-732	Kichard Deeves
Bavid Beattie	15 Mar. 1895	٤	183	Intestate file No. 26-1895	Nohn Frank Beattie

George A. Willer	310ct. 1895	5	\$ 1.	1412 - 153	George 7 Willets
George J. Willets	31 Oct. 1895	5	£ 1.	1412-151	Thomas
Samuel T. Barnes + Wife Sarah G. Hannah L. Martha I. Barnes	1 May 1897	60		1458-426	Ida 13. Morrell
Cornelius B. Fish + Wife Enuma A. William H. Fish + Wife Mary T.C. Beekman	6 May 1897	triangle	į 1.	1461_ 75	Stephen Bayard Fish
Henrietta Secor Katharine B Van Alstyne Mary A. Hamilton					
Monathan H. Carpenter, Wije Emma M.		92.692	100.	1509 - 290	Mary G. Pinkney
Ida B. Morrell	12,7an. 1899	60	÷ 1.	1551 - 331	Noveph C.



Map of Scarsdale 1901 885

					-			
Cencus								
1900	)				2.2		Children Living	
1900					74	٧.	5 4	
		, i				Status	43	
		7 %	132	. 61.	64.0	9	3 7	121
20000	12 clation	9 %	134	424	4.0		3	1º lace of
1 <sup>2</sup> erion	7, Glasson		13 in	117.	Made			Birth
nobbe George	Head	WM	Nov	1856		M 16		New York
120bbs carrie	wife	WF	May	1866	34	M 16	2.2	Maryland
120bbs Vearl	Daughter	WE	Aug	1885		,5		maryland
190bbs Peter	Son	WM	May Aug Nov	1892	7	.5		maryland
Ward Stephen	Head	WM	Dec	1836	63	<		New York
Carlock Nancy	sister	WE	Asoil	1931	67		5.2	New York
Carlock Lillie	Nieca	WF	Fan	1876	24	_		New York
	•							
menulty charles	Head	wm	Mar	1856	44	M 18		New York
menuty Addie	wife	WE	April	1862	38	m 18	4-2	New York
menuity Hattie	Daughter	WE	Aug	1885	14			Now York
menuty Charles H	Con	win	Nov	1888	1.1	.5		New York
farrington Samuel 13	Head	W.M.	Oct	.444	5.5	4.3		Hew York
Ryer Phebe	m in Law	WE	Sept	1432	67		5.2	New York
Ryer Nonie E.	s in Law	WE	inne	1863	36		2.4	hen york
Budley Occar &	13oardar	W M	Tune	1862	37	in		Virginia
Dudloy Hattie ?	130 arder	WE	Oct	1874	25	M	0.0	New York
						•		
Renier John	Head	WIM	April	1856	44	M 22		New York
12 eniar marietta G	wife	WF	Oct	1858	41	m 22	6.4	Now york
Remer Angustus	con	WM	Nov	1881	19	*,<		New York
Remer Ada 13	Daughter	WE	NOV	1883	16	.<		New York
Renier Emma	Daughter	4.7 0.4	iune	1886				New York
Renier Arthur W	Kon	42 44	1000	1991	77			New York
mc Cabe Filen A	13oarder 13oarder		Dec		13	W		Now York
Mc Carthy Martin	Servant	12 101	April	1965	35	3		Ireland
,			,,	.,,	• '•	*		z. court
Dickel Charles W	Head	Win	Jan	1848	.52	12		Germany
Read Anna	13oarder	WF	Testes	1944	50	12	2.2	New York
vickel 13ertha	19 aughter Kon	WE	Nov	1882	17	, \$		New York
wickel Albert M	•	14 14	April	1886	14	.*		New York
Dickel Gladys C	Daughter	WE	4	1892	8	,<		New York
O nowd Lizzie	Servant	WE		1862	37		0.0	Ireland
McTeenay Katha	(er)ant	WE		1881	18			Ireland
13 Phot Louis	Coachman	WM		1858	42	.5		Germany
Moyar August Houlahan Mary	sersant sersant	WE		1868	32	15		Germany
House leading	ver verie		mig	1875	47	*		Ireland
Illman George	Head	WM	April	1821	19	m 21		Germany
Illman Kophia	wife	WE	Scot	1853	46	M 21	0.0	New York
A -11 -1 -1	Mand							
Angell H H B	Head		Mov	1845		nt 34		New York
Angell tda C	Wife	WE		1846		M 34	2.3	New York
Angell Ida M Angell Leroy S	Vaughtar	WM	Aug	1868		5		New York
Angell Leroy .	Con	Wm	6 . 63	1878		-2		New York
market Names of	, on	44 144	Oct	1883	16	5		New York

				*		7						ā	
			1	.9		940	7			- 4		Mortgag	9
		- 1				10	1	4	9	Spoak	2024	ř	. Mouse
			,			ž	2	<b>40</b> 04	rita	3	0	3	20
			V 2	7		Ž	*	Ž	3		*		
				3	Occupation	7	.5			Z Z	3	.00	3
13inth 1	Place		7	. 4	Trade	3	7.	r S	ğ	3	3		Farm
father	mother	•	1 ?	7,	Projection	2	2,	บ	3	Englis	h	H	14
Now York	New York				макон	0	44	25	40,6	406	0	M	36
Maryland	maryland							Q.C	401	404		•	
New York	maryland						10 4		406	404			
Naw York	maryland						10 4	ec	404	404			
New York	day Made				Carpenter		4.4	01	1101	1100	4	۶	
New York	New York New York				carpenter			ac	400	400		-	н
New jareay	New York				13 ookooper			or	406	406			
11011	,				уссисерс.			*	404	-			
Ireland	New York				Teamster		41	ac	406	400			H
New York	New York							ac	400	400			
New York	New York						10 4		404	400			
new York	New York						10 4	ai	400	426			
New York	New York				Carpenter			04	4404	44.04	41	*	e.f
new York	New York				carponar			o.	401	Hot	'IC	7	71
New York	New York							ar ar	yes	404			
Virginia	Virginia				pruggict	0	-	QL.	406	464			
New York	Naw York				27717			es	yes	400			
	•												
New York	Now York				Teamster	0	4	ar	400	401	12		H
Naw York	New York				******	_		ec	400				
New York	New York				Clerk	0	-	CL	400				
New York	New York						10 4		400	0.00			
New York	New York				40 - 4 - 6		104		400				
Treland	New York				Retired farmer		10 4		400	મુલ્			
Ireland	New York				30011100			or or	Hot	नव्			
Ireland	Treland	1890	10		Gardener			OL	400				
	•								*				
Germany	Germany	1867	33	1872	Riding Acadomy		4	ar	rlac	400	0	M	£
New York	New York							a	400			•	
Germany	New York						4	O1	400	404			
Germany	New York						4	ai	400				
Gormany	New York				a note			er	404				
Treland	ireland	1888			Cook			ac	400				
Ireland	Treland	1896	4		Waitross Coachman			oi.	400				
Germany	Germany	1870			Groom		-	er 21	400				
Germany Ireland	Ireland	1876			Laundress			O.	404	, ,			
Areiana	LICITION	1910					-1	Q.	400	400			
Germany	Germany	1857	43	1867	RR Agent		ч	ci	40,	401			H
Germany	Germany				Assist PO		4	04	400				
Zugt and	New York				Real Estate		44	01	1101	400			.1
England	TO WE TO THE				react myrette			OL OL	Har				H
								ar ar	400				
								O.	426				
								26	406				
								•	1.				

Evany Wm H	Head	201	vec	1857	42	M 4		ingland
Evans Hilda A	wife					m 4	7 1	
Evans Q		ME	inne	.001				England
Evani	17 aughter	44	June					New York
Evans Kolvin	on			The second second				New York
	You		Aug	1897	2	.5		New York
1 <sup>9</sup> eterson	Boarder		can	1882	18			New York
		W 101	ma	1882	18			
				-04				· Statement
vaniek Vivian	Boarder	101	May	1888	12			England
Gustavason Martin	13 oarder	WM	Tune	1881	18			weden
Guduson Alma	130arder	WE	Feb	1878	22	.5		weden
at the makes t	alocal.				~ ~			1
Raill John L	Head	WIM	ian	1861	34	M 5		new York
Naill Nellie W	wife			1871	28	M S	1 . 1	New York
Raill Mary A	vaughter	WF	issley	1888	11			New york
					_			
Caman Frank A	Head		July		38	14 10		New York
(eaman Margaret &	wife	WF	. uly	1864		M 10	3.3	New york
Caman many &	naughter	WF	June.	1891	8	*		new York
Caman Gordon G	Son	WM	Tian	1843	7	•		New York
Seaman Laura &	naughter		Feb	1848	2	3		New York
	*					•		
Chaw Boni F	Head	WM	Mar	1848	52	M 9		New York
Show Annie ?	Wife	WE	May	1873	27	M 9	0.0	New YOHL
						•		
Williams William	Head	W M	HOY	1863	36	M 11		England
Williams Elizabeth	wife	WE	Aug	1867	32	M 11	3.3	scotland
Williams Arthur ?	son	WM	April	1840	10			Haw York
Williams May L	naughter	WE	SCOT	1843	6	<		New York
Williams Edward ?	.ton	WM	Mau	1847	3	*		'New York
	•	•				•		, , , , ,
Taylor John 13	Head	10 11	May	1852	49	M 20		Now York
Taylor Helen	wije		Mar		58	M 20	1.1	New York
Taylor Mary R	naughter		Mar		17	* <		New York
Finch Floyd	(ervant			1879	20			New York
7-01-0-1		•			~	•		THE YORK
13 urgess George	Head	wm	Mar	1817	83	w		England
13 urgers frances &	10 aughter		Oct					New York
Glynn Edward	cervant					M 32		Ireland
	corrant	we	Oca	1944	51	M 32	14 0	
Glynn Catherine	, and a filter			.0.0	• •	*****	7.0	Ireland
13ishop 13ridget	Head	44.5	.Tune	1866	45	w	0.0	Ireland
			,,,,,,,		,,	•		21 046144
Marks Count W	Head	WM	Aug	1859	40	M 15		New York
marks succe s	wife	WE	May	1860	40	M 15	4.3	New York
Marks Lillian 0	vaughter		, an		14			New York
marks susie L	Daughter	WE	oce		12			New York
Marks Count Wire	ion	win		1890	10	4		
	•				-			Hew York
13irch Edward A	Servant	WM	nec	1864	35	Š		Georgia
Henefield Barney	Head	wm	mar	1836	64	M 28		Contractor
	wife	WE		1836			1 2	Germany
4.5	( in haw	47 M	May	1868		m 28	~· ~	Germany
		WE				M 6	2 4	New York
Nichok tva	Daughter	WM	Fab	1873	27	M 6	4.2	New York
Nichola Chiston 13	Grandson		Aug	1844	5	.5		New York
Nicholi Goacy H	Gr voughter	WE	HOY	18 98	1	*		New York

*	2	10.00		1000	C1000					42		-4
Rugland	England	1890	_	1945	Crerdilman		400	406	400	12		H
England	England	1892	8				भवर	400	ца			
England	England						10 400	401	400			
rngland	Ingland											
England	England											
New York	New York											
,	,,,,,,,,,,,,,,,,,,,,,,,,,,,,,,,,,,,,,,,											
England	England	1848	2				10 401	400	404			
•						-		and the second second	404			
Sweden	sweden	1896	- 4			0	Har	406	426			
Kweden	Weden	1899	,			0	400	401	400			
New York	New York				Vainter	M	404	401	406	12		£
Ireland	Ireland						400	426	400			
New York	New York						404	400	406			
New York	New york				Farmer	0	44.04			12		*
					" CLI-PYLALI"		400	400	404	Y		7
New York	Treland						404	Her	400			
New York	New York						10 400	401	400			
new york	New York						10 406	401	426			
New York	new York						No	No	960			
Haw York	Hew York				Vainter		406	406	406			
New York							-					
,,,,,,,,,,,,,,,,,,,,,,,,,,,,,,,,,,,,,,,	new York						400	yec	Har			
England	England	1881	19	1887	Coachman		406	406	400	12		H
Ireland	Ercland	1887					426	426	406			
rugland	Scotland						426	406	406			
England	scotland						406	406	426			
England	scotland						401	401	400			
ala a at at	ala tatat				41 -1 12-2		4. 4.					. 1
New York	New York				Harlam KR	0	400	400	400	0	M	n
Treland	scotland						400	400	406			
nlew York	Man York				at Home		400	400	404			
New York	New York						426	406	400			
	22				Retired							
England	England	1840	60		farmer		404	406	426	0	r	F
England	England				Coachman		1106	404	401			
Treland	Ireland	1865	35	1880	+ Gardener	0	401	406	406			
Ireland	Treland	1865			Laundrass	0	404	1106	406			
<i>2.</i> - <i>1. 1. 1. 1. 1. 1. 1. 1.</i>	21 (10110)				+Waitress			100				
Treland	Ireland	1872	28		Laundress	0	400	404	400	12		H
Now York	New York				13uilder	0	400	406	404	12		u
New York	New York						401		401	~		515
New York	new York							400	44.04			
							10 मदर	400	400			
New York	New York						10 400	400	400			
New York	New York				General Man	_	426	400	406			
Georgia	Georgia				description.	0	400	400	404			
Germany	Germany	1855	45	1860	Gardener	0	406	400		12		H
Germany	Germany	1870	30				401	401				
V.entucky	New York				General Man	0	406	406				
Garmany	Germany				-,		400		406			
New York	New York							HOC				
	NOW MARK						400	406	424			
New York	New York						1106	406	400			

ford Harry 5	Hoad	was	April	1460	40	1ML		New York
ford El	wife		ian			14 23	3.2	'New York
Ford manville Charles	Son		may					'New York
ford stella	maughter	12'5	mar	1441	18	*		New York
Marine 144	carvant	WF	mar	1916	24			Connections
Dunn 194 Élliott	corvant	42 6		19 (0				Connecticut
FILLOTI	4				40			ireland
	Con		Nov		, ~			New York
~	icriant	WILL	, an	1965	35	W		Цестанц
						. •		1 1 1
	Head	win		1860	40	W		new york
			~ .					
13 rewiter Henry 19	Hoad			1860		M 11		New York
13 rewiter this M	wife	WE	Aoril	1861		M 11		New York
Brewiter Harry	COH	WIM	April	1891	9			France
13 rewiter mildred	12 aughter	WE	Fune	1893	6	•		France
						•		
watters George	Head	WM	Mau	1877	23	M I		New York
Walter Lucie M	wife			1874				Connecticut
Hubbell Limma M	m in haw			1851			2.2	Connecticut
Walters mamie C	& Los Law			1887				New York
Hubbell George	13 in Law		Feb		7			Connecticut
Street Closifier !		4	,,			*		COMPLETE
carpenter Jonathan +	1. Head	407 004	Tune	1837	62	M 37		New York
Carpenter Emma .M.				1845				New York
Carpenter Richard &		24	ed art	1874	26	7		New York
	Daughter	ANC	Asset	1976	2.14	101 5		New York
Aldrich Annie Aldrich Fredr'k A								42 Televisia
Aldrich Edmund 13	s in Law			1871				R Island
Aldrich Magazan	Con		- I would	1878	4			new york
Aldrich Margery	Gr Daughtes	6	1425.003	1441	16			New York
Ward Susan miles Adelaide	Turyani.	125	Compt	1041	60			Virginia
Miller Properties	Murke	-VV #-	, item	1841	20	74		Now York
Campling Alegad 4	Mond	0.7 004	0-1	.010	27	44 17		day and
Stubling Alfred H	Mead	win		1852		m 13	- /	new york
(subling Halen A	wife	WA		1867		M 13	1.6	New York
Stubling Minnie H	Daughter	WF		1890				now rencey
stubling Lucy +	vaughter	WE	mar	1892	8			NOW YORK
Stubling Helen A	paughter	WA		1894				New York
Kubling Linda A	Daughter	WF		1896	3	,5		New York
scubling Edwina 12	vaughter	WE		1897	- 3	.5		Now York
Stubling Borathy L	12 aughter	WF	Fols	1899				New York
Gaylor Clarence W	Head	WM	April	1855	45	M 21		New York
Gaylor mary 2	wite	WF	ang	1855	44	M 21	4.4	now york
Gaylor Parcy M	Son	wm	m4	1881	14	,<		new York
Gaylor Graca C	naughter	WE	repr	1886				New York
Gaylor Albro C	Son	WM	Oct	1891	8	.5		New York
Gaylor Helen	waughter	WE	Nov	1895	4	.5		New York
weightedt Carrie	cervant	WF	Dec		17	,<		New York
witer wittred	Hoad	wm	Feb	1864	36	M 4		New York
wiles minnie A	wife	WE	1000	1876			1 - 1	New York
Wiles Edith A	paughter	WE	mar		.3			new York
	4			-1 .		•		1.0

	4.2										
New York	New York			Retired Gent	:	406	426	400	0	*	
New York	New York					406	1106	400			
New York	New York					400	1100	406			
New York	New York					400	400	400			
Connecticut	Wicconcin			Ladies maid Cook		400	400	400			
Ireland	Treland	1898	2	Cook		406	400	4126			
New York	new York							335			
Garmany	Gormany	1884	16	Gardener		Har	406	404			
New York	New York			12 12 implayer	2	400	406	yac	12		H
						Hai		1000			
				Laborer		400					
New York	New York			carriage Mygn	0	404	400	401	0		H
New York	New York					406	426	406			
New York	New York				- 1	0 406	406	400			
New York	New York				j	0 406	404	401			
				Super-			2.0				
New York	Now York			intendent		1100	400	LICK	12		X
Connecticut	Connecticut					406	404	426			
Connecticut	Connecticut					406	426	406			
New York	New York				-	0 426	1106	404			
Connecticut	Connecticut					8 400	401	401			
				Retirad				-	_		
New York	New York			Retired farmer		404	400	400	12	1	+
New York	New York					406	400	400			
New York	new York			reediman	0	400	400	400			
New York	New York					40,6	400	40%			
12 Island	12 Teland			Clark	0	400	400	400			
New York	New York			Clark	6	400	404	400			
n Kland	New York					460	400	46.			
Virginia	Virginia			General Help		400	406	401			
New York	New York			Nurse		40,0	404	40%			
New York	New York			Physician	0	406	400	yes	R	*	H
New York	New York			•		406	401	400			
New York	New York					0 406	406	404			
New York	New York				1	0 406	426	406			
New York	New York				1	0 406	404	406			
New York	New York					No	No	400			
New York	New York					No	No	No			
nlow York	New York					No	No	No			
New York	New York			Real Estate	0	401	405	400	0	M	H
New York	New York			•		401	404	400			
New York	New York			Clerk	0	401	406	400			
New York	New York					0 406	401	401			
New York	New York				- 1	0 406	404	401			
New York	New York					No	No	4104			
New York	New York			General	0	400	404	404			
New York	New York			Real zitate	0	406	406	400	n	M	H
Naw York	Now York					400	401	401		*	
New York	New York					401	401	400			
,	,,,,,,,,,,,,,,,,,,,,,,,,,,,,,,,,,,,,,,,						7	100			

sinco camos H	Head	WPL Mar 1863 37 M 9	New York
ceinco Annie	Wile	WF June 1867 32 M 9 6.4	Ireland
sunco Tames in	son	Wm 744 1992 7 '6	New York
Krinco William	Son	Wm (ept 1895 4 4	New York
sinco Annie	Daughter	WF July 1897 2 4	New York
sture Foreph	Son	Wit April 1997 2 (	New York
		AJM A 1 1063	New York
Martin Christopher	13 in haw	WM April 1863 37	HEW TOTAL
Lacon Fraise C	Mond	AJAN 0 30 7	New York
Locea Ervin S	Head	WM mar 1870 30 M 7	
Local Mainie L	Milo	WE Oct 1875 24 M 7 3.3	New York
Local Charles A	Son	WM Dec 1894 5 5	New York
Locee Mill	13 aughter	WE 7:an 18 97 3 4	NOW YORK
	Con	1074 12	New York
Tda G	(in Law	10 Tan 1883 17 (	New York
Albert	13oarder	WM Oct 1885 14 5	New York
		400	
Hyatt Olwar A	Hoad	WM Dec 1837 62 M 21	New York
Hyatt Carah C	Wife	we dov 47 m 21 4.3	New York
Hyatt Elicha	13 rother	14 m Tuly 1835 64 (	New York
Hyatt Calab	6011	Wm 7an 1880 20 (	New York
Hyatt George	COH	WM (cpt 1884 15 K	NOW YORK
Hyatt John t	Kon	Wm feb 1889 11 6	New York
Holland Ellen	Cervant	WE mar 1880 20 6	Ireland
weed David A	Head	Wm Kept 1842 57 m 35	New York
wood tarah A	wife	Wm (ept 1842 57 m 35 WF April 1842 58 m 35 10.1	New york
Pickett Mathew	Corvant	CM (ept 1866 33 M	Virginia
, , , , , , , , , , , , , , , , , , , ,			,,,,,,,,,,,,,,,,,,,,,,,,,,,,,,,,,,,,
Hill Horrace Ar	Head	Wm Aug 1865 34 m 6	Indiana
Hill Alice C	Wife	Wm Aug 1865 34 M 6 WF Tune 1873 26 M 6 4.3	New York
Hill Loyd L	COH	WF time 1873 26 M 6 4.3 WM tept 1894 5 5 WM Time 1895 4 5	New York
	Kon	ADM Tung 18 06 4 6	New York
Hill Weydelle	4	WM June 1895 4 5	New York
	naughter		
Costello Annie	corvant	W# Dec 1880 19 4	Treland
Pollich Lome	cervant	WM May 1876 24 5	Voland
Pollish Michael	Kervant	WM X X 22 (	Poland
and testing a set of the con-	aland.	23th	da a stante
(chilling William	Head	Wm mar 1860 40 M 10	
schilling matilda	wife	WF Dec 1864 35 M 10 1.0	Ireland
·	1	Alay F 1861 114 . A	Z 1
Simpson Thomas	Head	wm , an 1851 44 M 8	England
simpson Grace .	wife		New York
Simpson Robert C	Son	WM 7444 1892 7	New York
Cimpson Thomas 13	Kon	WM Oct 1845 4	New York
	at a A		1
1906bs Peter M	Head	WM Jan 1839 61 m 36	New York
130bbs Matilda	Wija	WF July 1841 58 M 36 0.0	New York
world reducert	Nephew	Wm April 1868 32 5	New York
Harris Laura G	Nioce	WF June 1859 40 W 0.0	New York
Harris Charles N	Nephew	Wyn Mar 1880 20 5	New York
Leggo Edward	Boarder	WM Kept 1842 57 K	Canada
Leggo Henry	Boarder	WM (ept 1844 55 5	Canada
Leggo William	130 arder	Wm mar 1854 41 (	Canada
Loggo ciohn c	13 oarder	WM June 1878 21 1	Canada

New York	new york				General Man		Her	404	400	0	PE	21
Treland	Treland	1870					406	400	400		•	
New York	Ireland						406	400	406			
new York	Treland						No	NO	406			
Haw York	Ireland						No	NO	No			
Hew York	Treland				Tool		No	No	No			
Ireland	Treland				Tool	0	406		406			
								137				
Now Mork	new work				Special Officer		406	496	401	0	114	H
New York	New York						404	401	406			
New York	New York						NO	No				
New York	New York						No	No	NO			
Now York	New York						No	4 4	No			
New York	New York				seametrock		406	400	1100			
New York	New York								400			
New York	new York				Engineer	0	400	404	400	0		H
New York	Varmont						404	406	406			
New York	New York				Civil.		406	401	406			
New York	New York				Civil Engineer		400	400	426			
New York	New York				**		10406	401	406			
New York	New York						10404	401				
Treland	Treland	1897	3		Cook	0		401	404			
New York	New York						401	400	406	0	m	H
New York	New York						426	400	406			
Virginia	Virginia				Laborer		NO	No				
Indiana	Indiana				Litaria Man		44.04			42		
	-				Literary Man		400	404	400	12		H
turope	Europe						400	400	401			
New York	Indiana						406	426	464			
Indiana	New York						406	406	400			
Indiana	new York		-		House		No	No	No			
Treland	Troland	1897	. 3		Servant	0	400	401	404			
Poland	Poland	1894	G		Laborer	0	401	401	406			
Poland	Poland	1898	2		Laborer	0	NO	No	No			
Germany	Germany				Farmer		44.04	4404	1106	42		F
	Ireland	1879	21				1100	400	-	1		7
Treland	2, 0,0,0	1011	~,				406	400	400			
Ingland	England	1864	36	1872	Loans		406	400	uge	۵	14	H
Connecticut	New York										•	~•
England	New York						400	426	400			
England	New York							42	464			
. 27												
Now York	New York				Carpenter	2	1100	406	400	12		H
New York	New York						400	401	406			
New York	New York				Carpenter	0	401	406	404			
New York	wow york				Assistant	0	400	406	400			
New York	Naw York				Laborer	0	400	406	400			
Canada	Canada	1872		1898	Lithographer		400	404	400			
Canada	Canada	1872		1848		0	406	401	400			
Canada	Canada	1876	24		Lithographer	0	400	1106	406			
Canada	Canada	1892	8		Lithographer	0						
		_ ,	_		*,	_	420	400	400			

Van Wyck Fred'k	Head	WM	Oct	1853	46 M	20	New York
Van Wyck marie L	wife	WF			45 M	20 3.3	New York
Van Wyck Marie Lir	Daughter	WF			18 5		Pennsylvania
Van Wyck Henry 13	Son	10 201		1883	16 5		New York
Van Wyck Ered'k L	ion		reb		10 4		New York
Cooley Cohn	servans		.an		47 6		Treland
Codran martin	(gryant	~	Feb		24 6		Ireland
Andreson Clara	ceryant	WE	April	1475	25 3		Swadan
	corvans	WE	Fran	2.70	22 3		Ireland
Kelley Maggie	corvant	WI	mar		21		Ireland
Amman mary			~ .		24 3		(weden
Nailson Victor	Servant	WE	mar				Ireland
Garry Mary	(er Jant	WF	Fob		30 4		
meighan mary &		WF	Oct				Ireland
Weddy Annie H	(21 Vant	•••	OCI	1860	34 6		England
Factor Coconte	Head	~ d ms.	Seeles	.446	14 04		day stade
feeley Foreph			July		34 M		New York
feeley Mangaret	wife		Dec		28 m		New York
	130arder	~ A	April	8) 81	28 .		Norway
Cantalant Canal	Mand	4.7 000	Santa	1050	HA	16	day Made
(wartwout Frank C)	Head		. ruly		40 M		Man York
(wartwout marquerite		WE		1866		15 5.4	new Mork
(wartwout Everell W	Son	14 14	cept	1885	14		new york
(wartwout 120bert £	Con	wm	April	1887	13 5		New York
(wartwout Ruccall G	Kon	WIM	nune	1890	9 5		new York
(wartwout marrion	Daughter	WE	mar	1898	2 .5		New York
Gilhooly Katie	Servant	WA	ian	1881	14 ,5		treland
(	Mand	4.2	60-1	1075	64 N		Mariachurette
Spraque of M	Moad	41 m		1835			
spraque Evelyn	Daughter	40 5		1883			New York
Spraque Harry	Kon	MIM		1886	•		New York
Spraque Estella	naughter	WE		1888	11 5		New York
wulin maggie	<i>(errant</i>	WF	april	1882	18 5		Ireland
Robinson William	Head	W 14	Aug	.420	61 14	44	Canada
Robinson Lorrena	wife	WE				40 2.2	canada
Boyer I N		NM	Oct				How Mork
130 yer mildred £	< in Law	WC	Mar		40 M	9	
130 yer mildred L	vaughter		Aug		_	9 1.1	Canada
	Gr Daughter	WF	1000				New York
fitzar mary	Daugheer		Jan			1 - 1	Canada
First Orvill	Grandcon	10 pt	Aug		12 .5		Allinois
marion 7 w	130arder	wm		1870	30 5		Mariachuretti
sullivan Tosephine	Corvant	WE	may	1862	38		Virginia
Carrier Manager	Head	WF	~te.	1070	/ C A3	, 4	Connecticut
Glacius Hoxanna				1830	69 W	63	olova olovak
Glacius George W	Son						New York New York
Glacius Louise B	Daughter	- NO AC	und	18 (0	29 5		NOW YORK
13 arnard Toceph	Head	wm	last	10.40	50 14	10	France
Barnard Lavina A	wife	WE	Aug	1044	30 M	10	or Ed Island
	13 in Law		Parity	10.60	39 m	1	Now York
Hawk Frank		WF					
Hawk Isabelle	( in Law			1874		3 0.0	Marrachurotti
words Mary	(or Jant			1874			Ireland
rodd Charles K	Corsant	Wim	mac	1880	14 5		, Now York
planter cathorina	Head	WF	Mas	1871	14 W	4.3	Ireland
moore Claire	Lictor	WF		1874		7.00	
	6 6	WM					treland
Herter Fredk 12	con	WIM		1844	6 <		New Mork
Herter Austin N	Kon			1896	4 4		new york
Herter Kathleen	<i>isaughter</i>	WF	, ept	1897	2 3		New York

New York	New York				Printing			4.01	1100	_	4	~
Pennsylvania							400	401	400	O	*	*
New York	New York						404	400	460			
New York	New York						400	401	Hor			
New York	New York						400	404	406			
England	Treland	1881	19	1895	Coachman	0	400	404	406			
Treland	Treland	1894	6		Gardener	0	406	406	406			
Sweden	(waden	1898	2		Laundress		400	400	404			
Ireland	Traland	1894	6		Waitress		406	406	404			
Angland	treland	1891	4		Cook	0	406	401	404			
(weden	(weden	1896	4		Gardener		40%	404	400			
Treland	Ireland	1888	12		cook	0	406	401	401			
Treland	Treland	1899	-		General Girl	0	401	406	404			
England	England	1899			Governocc	0	406	400	406			
Treland	Ireland				Coachman							
Treland	Ireland				Laundress	0	400	1100	400	12		И
Horway	Norway				Waitress	0	400					
	insiman					0						
New York	New York				Real Estate		406	406	4106	0	M	1
England	rlew York						400	100	405			10:
New York	New York						4196	400	400			
New York	New York						404	406	400			
New York	New York						1106	406	400			
New York	New York						No					
Ireland	Treland	1898	2		General Girl		406	406	yes			
Massachusatta	massachusett											
Massachusett							Mar	400	400			
massachusette							460	400	401			
Marcachurett							406	401	400			
Ireland		1900					404	400	406			
~ · · · · · · · · · · · · · · · · · · ·	× • • • • • • • • • • • • • • • • • • •						400	400	400			
Canada	Canada	1865	35	1875	Photographer	0	406	4126	401			
Canada	Canada	1865		- 60			404	406	426			
New York	New York				Photographer	0	1104	400	406			
Canada	Canada				*		40,	400	426			
Hew York	Canada						406	400	426			
Canada	Canada	1865	35				406	400	424			
Wisconsin	Canada						406	406	404			
Massachusetts	marrachurette				Photographer	0	406	404	406			
Ireland	Treland				*		404	400	424			
Connecticut	Connecticut						44.04			^	سے	. 4
Denmark	Connecticut				Carpenter		400	401	400	0	F 1	H
Denmark	Connecticut				om point		405	400	400			
DEMINEO "	Confection						400	Hei	400			
France	France	1875		1880	manager		406	400	1126		1	K
Ve ed Island	Nova Scotia	1875	25		3.57		426	401	400			
Garmany	Germany				Lithographer		401	401	400			
re Ed Island	Nova scotia						400	406	400			
Treland	Treland	1898	2		General Girl		404	Her	406			
nlew york	New York				Laborer		401	400	400			
Ireland	Treland	1888	12				44.00		44.00			L
Treland	Treland	1881	19				401	406	406		y	t
110 uaquay	Ireland						400	460	401			
waquay	Ireland					,	No	Hor	404			
นานอาเอา	Ireland						No	No	nei			
							140	,40	406			

Baker Frank	Hoad	wne	Mau	1854	46	W			New York
Baker Grace V.	12 aughter			1890					dow york
Baker Frank L.		42 -4	Look	1841	0				How York
	COM		· co	10 41	71				
Mary	Howekaepar	**	, an	דיפו	,56	*		0.0	Naw York
Hauscheld W	yead	wm	mau	1853	4.7	mL	12		New York
Hauscheld Carrie L	wife	wit		1855	MS			1.0	New York
Househeld connie H	1) aughter	WE		1883	17				New York
Haux cheld Ann C		WF							
	Paughter			1886	1,3	3			New York
(mith Ca	130arder	WE		1841	7				New York
Smith 7i	Victor	WF	700	1870	30				New York
Taylor H	Head	WM	Oct	1865	34	M	5		Minois
Taylor L	wife			1863	36	M	5	0.0	Ohio
	,			1844				-	Ireland
		•	7.1012			•			2. Citaret
poblic Checter L	Son	Wist	Aug	1883	16				, Now York
Drugy Caroline A	m in haw		Oci		77			11.7	England
bobbe Elic	wanghter		1000		21	<			HOW YORK
12 rury charles 10	13 in Law		Aug		47	*			New York
Hawker Wm E	Laborer	447 004	ian	1446	54				Hew York
Fagan Veter	13 oarder	4.7 04	Oct	1964	45	3			
					100				Treland
13yrnes Thomas	13 oarder		Sept	DTD	51	-			England
Valentine Henry	13 oarder		April		.48	W			New York
Johnson Matilda	130 arder	WF	Ech		21				<i>(weden</i>
Swamon Christine	130arder	WF	mar	1872	28	3			sweden
Collins Tames	Head	WM	Frely	1861	38	W			New Forkey
Collins Annie	mother	WF	seat	1926	73	W		6.3	Ireland
Karah	'Nieco	WF	oct	1881	18	5			New York
						•			
Imizer fritz	Head	wm	Mar	1868	32	M	6		Germany
Imizer Carlina	wife	WE	mar	1868	32	M	6	2.2	Germany
Imizar Claira	Daughter	WI	Jan	1894					New York
Imizer Albert	son		oct		2	٠,			New York
13 unling Harry A	Boarder		April		24	4			marrachineur
4, 7,4		•	•			•			
rouncon Mex &	Hoad	win	oct	1867	32	M	12		weden
Johnson Ida C	wife	WE	.an	1961	39	1+1	12	8.6	weden
Johnson John A	Son	42 11	April	1842	8				New York
Toluncon mary A	naughter	WF	tept	1889	10	4			New York
Tohnion Ida C	12 aughter	WE		1891	9	4			New York
Johnson Amanda W	Daughter	WF	mar		6				New York
Johnson Harry	son		oct		5	*			New York
	•	WE		18 44	10				New York
Johnson maker	wandpree	** ***	*	12 11	12				NOW YORK
Graff Henry	Hoad	win	.can	1233	67	M	28		New . Temen
Graff may	wife	WE	May		50		28		New York
Graff Carrie t	vaughter	WE	noc	1863	36				New York
Graff Alfred ."	'on'	WM	Tiely	1874	25	<			New York
Graff margaret F	12 aughter	WE	1200	1878	21	ζ.			New York
Cit self den er		10.00			~-•	•			,,,,,,,,,,,,,,,,,,,,,,,,,,,,,,,,,,,,,,,
Campbell G .	Head	WM	June	1856	43	M	24		New York
Campbell margaret à	" . <i>a</i>	WF	Tian	1856	44			3.3	HOW YORK
campbell Edna	12 auguses	WE	Oct	1819	20			3	Now York
Campbell Charman	Sou	wm	Feb	1886	14				
	12 aughter	WF	Fah	1843					connecticut
Campbell Ruth	1/ Charles Lander		7 -17	107.7	7	.5			Connecticut

New York	New York				Loans		400	406	400	0	m	H
Hew York	'New York				•	10	400	406	406			•
New York	'New york						401	406	406			
Treland	England						401	426	406			
								-				
( Carolina	New York				Calacman	0	406	406	406	0		H
9												1
Germany	Germany						406	400	400			
New York	New York						426	401	400			
New York	New York						400	400	400			
New York	New York				2 1 - 1 - 1	10	400	406	400			
Germany	Germany				13 ook Jolder	0	404	400	400			
New Terray	New Terray				Artist	0	406	400	400	0	m	u
Ohio	Tennessea				7	•						~ .
	Treland	1477	27				400	406	400			
Angland	presspret	1873	~ •									
new York	New York				At School	10	Her	uge	yes			
kngland	England	1850	50		Nurse	0	406	406	406			
Now York	New York				At college		., .,	1				
England	England				Farm Manager	0	406	406	4401			
Now York	New York				Laborer	0	400		401			
Ireland	Treland	1880	20	1996	Laborer		il.	No	400			
		1882	18				No No	No	404			
Treland	Treland	1002	10	100 (	Laborer		•		400			
New York	New York				Macon	2	400	No	400			
(weden	(weden	1890	10		Cook		400	No	1160			
(weden	Swadon	1894	6		Waitress	0	400	No	406			
Ireland	Ireland						406	426	406	12		H
Ireland	Treland	1857	43				401	426	401			
New York	Ponncylvania	-					406	406	406			
•	***						-					
Germany	Germany	1892	7		Gardener		400	400	406			
Germany	Germany	1892	8				- 3					
Germany	3					2			400			
Germany						10						
Ireland	Treland				General man		401	421	406	0	M	H
4. and a-4	Cando:	100-			Campaulon							
(weden	Sweden	1887			Carpenter		461	400	424			
(wadan	Swaden	1883	17				450	426	400			
(weden	weden						Hoi	404	401			
(waden	(weden						401	406	426			
(weden	(weden						426	401	400			
(weden	(weden						426	406	400			
(weden	weden						NO	No	426			
(waden	weden						HO	No	Na			
England	England				Retired		1101	110	404			
Scotland	scotland						406	1101	400			
Negrona	New York						Hox	400	406			
New Terrey	New York						406	400	Hei			
New Terrey	HOW MINE						400	400	401			
New rerien	Hew York						risi	401	40%			
New York	New York				manufacturer	0	406	406	421	12	M	H
New York	New York				•		406	406	401		•	
New York	New York						400	406	you			
New York	New York						426	404	•			
New York	Haw York											
1017	1017						400	400				

atare Malus at	Mark	Wm Mar 1855	45 M 12	New York
Roce Folm R	Head	WE 1900 1855	WW mt 12 0 0	New York
noss Lucy M	wife	ALC COME AGE	44 M 12 0.0	dow stant
13 enton . I	in Law	WE July 1862	50	New York
13 enton C E	in Law	WE June 1847	52 (	NOW YORK
Brown Annie	corrant	CF April 1881	14 5	Virginia
13 rown 12 weell	130arder	C,m Oct 1869	30 6	Virginia
6.5				
13edell Arthur	Hoad		45 M 16	New York
13 edell & may	wife	Wit may 1855	45 14 16 1 . 1	New York
Bedou Flizabeth A	paughter	M& Juni 1884	15 6	New York
	•	•		
Hendrickson sidney	Hoad	Wm Jan 1858	42 m 21	New York
Hendrickson Julia C	Wile	WF 1201 1860	30 44 71 6 6	den york
Hondrickson	son	WM may 1880		Naw Mork
7,0,10,120,000	•	WE Oct 1881	18	New York
		12ec 1886		New York
dadaickson Baston	son			New York
Hendrickson Bertram	•	WM Dec 1898		No.1 North
Hendrickson Howard A	son .	25 Way 1920	1 K	New York
Hendrickson Tane G	mother	WE May 1829	71 W	New York
13 arnet Nannie	13 oarder	C# April 1879	21 5	Virginia
				40.00
13 reuno Nathan	Head		50 M 30	New York
13 reuno 1200e	Wife	WF Nov 1850	49 m 30 8.5	Ireland
13 reuno catharine G	paughter	WF 100c 1888	21 4	New York
Browno mary A	naughter	WF May 1983	17 4	New York
porcey prancic	130arder	Wm July 1981	18 <	Ireland
Obry marie	Haad	WE May 1842	58 W 4.4	France
Obry Jannie	Daughter	WF Feb 1873		
Obry marie ir	paughter	WF May 1877		
me Carty Ellan	13 oarder	WF Aug 1875		Ireland
mitchell Elizabeth	13 oarder	WE Oct 1864		(witzerland
(canlon Lizzie	130arder	WE NOV 1875	24 '4	Ireland
NEUTRION DIAME	130000000		A4 .	2)-0,0,1
Fredericks Aspart 5	Head	Wm may 1869	31 M 1	Austria
		W = 100 1977	31 M 1	
Fredericks mary	wife	W# (ept 1872	27 m 1 0.0	Germany
Fredericks George t	son	WM 206 1899	良い	New York
the state of the same	460.1	WM 0-1 1010	70 04 5	alo t atomic
Condhoun Eugene	Hoad	WM Oct 1869		New York
Condhaim Helen	wife	WE Feb 1872	28 M 7 2.2	New Jarken
Condhaim Stella	Daughter	W.F. May 1895	.5 ,5	New York
Condheim Mabel	vaughter	WE Aug 1897		New York
(teinbock lophia	130 arder	WE NOV 1875	24 5	Germany
michaele Annie	13oarder	WF Jan 1876	24 5	Germany
Gelpka Emma	13 oarder	WE Feb 1873	27 5	New York
packerty veter	13 oarder	WM Mar 1877	23 5	Ireland
••		•		
milan Robert C	Head	WM (opt 1872	27 M 3	New York
milan maria T	wife	WE NOV 1872	27 IM 3 2.2	New York
milan marrion k	Daughter	WE (cpt 1898	6.5	New York
milan John E	con	WM Dec 1899	6 5	Hew York
,	•	, ,,,,,,,,,,,,,,,,,,,,,,,,,,,,,,,,,,,,,	72 .	
montgomery Charles W	Head	WM 744 1860	34 M 12	Hew York
			941	
monigomery 13 ella 12	wife			New York
montgomery Lee I	Con			New York
Vingling Augusta	130arder	WF (cept 1881	18 .	Maryland
Alanda a navid		Adm (	<b></b>	
Wachburn B David	Head	WM Sept 1848		Маине
Washburn Caroline t	wife		50 M 29 4.1	marrachmetti
Wachburn martha	Daughter	W4 (ept 1873	26	Massachusetss

Coott and	Constant			Heal E 13roker	•	44.04				end.	4.4
Scotland	Scotland			13 roker	0	40%	460	HBE	0	M	,34
Connecticut	New York					404	426	rice			
connecticut	New York			Artist Lady at Homa		400	400	400			
Connecticut	New York			Lady at Home		406	40%	404			
Virginia	Virginia				0	426	400	400			
Virginia	Virginia				0	406	406	400			
New York	New York			Printer+ Pub	0	426	4106	400	0	144	H
New York	connecticut					400	400	406		•	
New York	New York					400	406	401			
	•			-			•				
New York	Now York			Real Estate		400	4126	400	0	M	H
New York	New York					401	400	401			
Naw York	New York					10 400	yei	400			
new York	New York					10 406	404	yai			
New York	New York					10 401	404	404			
New York	Now York					10 400	401				
New York	New York					بر الم		400			
New York	Hew York			Laduat Mound		400	400	400			
				Ladyat Home	-		400	400			
Vingunia	Virginia					400	400	Hor			
*	~								42		4.6
England	Ireland	.00-	-	Gardener	0	400	400	400	12		H
troland	Treland	1895	- 5		_	400	401	400			
New York	Ireland			(tanographer	0	400	406	400			
New York	Ireland					10 400	401	400			
Treland	Treland	1899	1	Laboret	0	401	406	400			
							10				
France	france					424	400	400	0	7	1
						406	400	406			
				100		426	401	400			
Treland	Ireland	1896		waitress		4184	400	400			
(witzarland	<i>(witzerland</i>	1842	8	Cook		400	401	400			
Treland	Ireland	1897	.3	Laundress		404	401	400			
				• •							
Ductria	Austria	1882	17	Coachman		400	400	400	12		H
Germany	Garmany	1888	12	Hurse		426	400	406			
Austria	Germany			• •		400	400	406			
* reserve and a second	-1					-					
Germany	Germany			Lawyer		400	400	1104	12		M
						404	404				,,,
Germany	germany					NO	NO	464			
New York	New Terrey					No	No				
		1892	8	clerk	0	400	406	400			
Germany	Gernary	1894	6	Waitress	0	400	400	401			
Garmany	Garmany	1073		dunce	0						
Cremany	Germany	1000		Coachman	0	Har	400	401			
Treland	Treland	1899	•	Concentration	9	421	400	yac			
Ar and are 1	2			Salaamank	0	400.	44.51		12	F	u
Treland	Traland			Telegraph	U	400	40,6	400	14	7	71
Germany	French					426	400	400			
Germany	French					'No	NO	No			
Germany	Franch					NO	'No	No			
	*								^		4.6
Scotland	England			Real Litate		461	406	406	U	·M	A
nlew York	New York					460	424	400			
Naw York	New York					10 406	424	400			
Maryland	New York					400	404	404			
177											. 4
Maine	maina			rawyer	0	401	400	404	12	14	H
	mastachusette					400	424	406			
Maure	Massachusotts			hady at Home		400	401	406			
•				**							

Tartaglia muchail	Haad	with 1	may 1	860		M 18		Italia
Tartaglia mary	wife	WF	iune 1	861	39	M 18	8.6	Italia
Tartaglia Nover	son		cot 1		17			Italia
Tartaglia Toseph	con	wm.	July 1	884	15			Italia
Tartaglia Tohn	con		April 11		10	*		New York
Tartaglia Frank	COH		Tealer 1		7			nlaw York
Tartaglia Nicholas	con	wm	Tables 18	894	5			New York
Tortaglia Dominico	Son		may 18		- 1	3		New York
Puglia Michail	Head	Nº 94	ian 1	840	60	\$		Italia
Smith Staphon	Hoad	was	ian 1	859	41	M 18		New York
smith many m	Wife	WE	Mar 1	863		M 18	4.2	Now York
mith william G	on	win .	mar I	883				New York
Smith Borcas &	Daughter	WE '	May 1	841	9			New York
Stiner Charles	Head	wm	sept 1	867	32	m B		(witzerland
Winer Tohanna	wife	WF	Mar I	269	31	m A	5.2	Russia
Winer Omala	mangheer	WE.	an 1	815	5			New York
Stiner Johanna	12 aughter	WE	10c 1	896	3			Now York
2,0,100	September 1	4.45		,,	-			
Haset William	Head	wit ess	ian 1	872	28	M I		Poland
Kaset Poulie	wife	x x	1	874	26	M 1	1	Poland
Karst Adam	SOIL	* *		899	1			New York
			- '					
morrow Robert	Head	wom	April 18	867	33	m 6		New York
morrow Harriet	wife	wir	mar 1	875	25	M 6	1.1	New York
Morrow Franklin	Son	AJ 84	Feb 11	206	4			Now Temen
Flagg E	M in Law	222	iune 18	RHH	55	:	4.4	New York
	100 012 12000		10000	• • •				10000
millar undrew x	Head	wm 1	mar is	850	50	M 19		New York
miller annie m	wife		wy 1				0.0	New York
Tohmon Samuel	13 oarder	wm	Oct 12	3 76	13	14	200	New York
					9.00			,,,,,,,,,,,,,,,,,,,,,,,,,,,,,,,,,,,,,,,
Stark Samuel	Head	word !	Aug 19	868	31	ma		(wadan
Stark Maggia	wife	WE	Aug 1	871	28	MB	0.0	Ireland
13 chap Harry	13 oarder	wow !	Aug 11 April 11	815	25			minnasola
Scharopnou Geo	Boarder	wint	an 1	880	20	1		New York
Lent Romr	130arder		cept 1					New York
(adler mathew	130arder		feb 18					new York
TOTAL PARTIES	1,10001000		100 12		•			,,,,,,,,,,,,,,,,,,,,,,,,,,,,,,,,,,,,,,,
Toremio Toseph	Head	40 104	may 1	866	34	111		Tralia
Ferenio Angele	wije	NE	Feb 1	370	30	-	2.2	Italia
Faremio monias	son		mar 1				4.~	Italia
Jeremio Joseph	Son	w'as	Oct 1	247	2	3		Now York
Rockano Tames	13 oarder		ept 18					Italia
To the fame.	" OCH THE							A
Vouce Howard W	Head	wm 1	May 15	854	41	pe		New York
Potter Ethel	Wije	WE	NOU I	861		14		New York
Potter John H	Son	WIM '	Cast 11	946	3	.6		new York
Potter Ethel 7		WE	an 15	209	2	1		Haw York
	Daughter	WE	cab 11	270	25			Ireland
Ellic May 6	130 arder	WM	May 1	400		-		
Carrier william &	13oarder				18	2		Ireland
monaghan (arah	13oarder		april 1	010	24			Ireland

Italia	Italia	1882	18	1898	Makon	0	No			0	£	×
Italia	Italia	883	17				No	No	No			
Tralia	Italia						404	406	404			
Tralia	Tralia						10 426	400	400			
Italia	Italia						10 426	400	400			
Ttalia	Italia						10 400	400	400			
Italia	Italia						NO	No	No			
							.No	No	No			
Italia	<b>Italia</b>	1888	12		Gardener		No	No	No	0	2	H
<i>switzerland</i>	witzerland	L				0	400	404	400	0	14	H
Garmany	Germany						400	404	406			**
New York	New York				clark	0	400	400	400			
nlaw rook	New York						406	400	ujái			
	•						1000					
switzarland	Switzerland	1888	12		RREmployee	0	424	406	400	0	m	H
Bussia	Germany	1882	18				406	400	400			
<i>iwitzarland</i>	nuccia						406	406	yes			
Witzerland	Russia						No	No	No			
Poland	Poland	1001	0		Laborer				11-4			
		189	9		Laborer		400	400	riet			H
Poland	Poland Poland	1891	9				No		40,			
Poland	FOLAMAL						No	No	No			
New York	New York				Painter	0	405	1100	406	0	m	u
New York	New York						400	11.15	yes	-		**
New York	New York						No	No				
New York	New York						4104	400				
do a Marte	alas dese				i a a sala a sa							
new York	New York				merchant		400	Har	400	0	M	м
England	New York						400	400	400			
waden	Sweden						10 400	400	404			
Swaden	sweden	890 1	0		Livery Man		400	400	400	0	m	u
Ireland	`cotland						400	404	400	17		-
minnecota	minnacola				Laborer		406	426	406			
New York	New York				Laborer		401	406	406			
New York	New York				Laborer		400	400	400			
Ireland.	Treland				Blacksmith	2	404	406	400			
Italia	Italia	1894	6		Gardener		No	No	400	2		
Italia	_		6		-,		No	No	400	**		н
Italia	Italia						10 404	404				
Italia	Italia						404	400	401			
Italia		899	1		Laborer	0	NO	NO	No			
da	alous Atrus				4 1 14 4				A STORY			
New York	New York				Architect	0	400	404		12		n
New York	New York				Lady at Home	0	400					
New York	New York						No		400			
New York		000	4		1	3.	No	No				
			2		Murco	0	400	40,6	Her			
		884 1				6	400	404				
	,	895	5		cook	0	404	406	400			

mae 12 onald Gordon	Head	Wm Jan 1856 44 M 18	Canada
mae donald Emolie		WE April 1857 43 m 10 1	Now York
mac donald Holland	Lon	WM may 1887 13 6	New York
mae donald Gordon	Con	W'M Aug 1884 15 6	New York
nichia mary	13.oarder	W.M. Aug. 1884 15 6 W.E. Nov. 1854 45 6 W.E. Sept. 1876 23 6	Ireland
johnson jennie	130arder	WE 'cept 1876 23 'C	(woden
Eggeston Vauline Emily	Boarder	WE mar 1883 17 4	weden
	130arder	WE 5an 1810 30 4	France
Andarson Ingrid	Boarder	WE April 1872 18 6	weden
Andersen Adolph	130arder	Wm mar 1878 22 6	(weden
mcIntoch William	130arder	WM 'Lept 1876 23 'C	
			Treland
Butler Emily 0	Head	WE Feb 1841 59 5	day Made
waltin matilda 14	13oarder	WE MAY 1864 36 6	New York
Waltin Alec W	13oardar	Wm may 1872 28 4	(weden
Awistan Anna L	13oarder	WE June 18 65 35 1	(weden
Holm Ida C	13oarder	W.F. June 1848 X X	(woden
Titus Walter E	Boarder	Wm (ept 1886 13 (	wedan
mecord William C	130arder	Wm may 1879 21 5	New York
Johnson Anna	Boarder		Kancac
Comberg Eva	Boarder		Norway
Robinson John	13 oarder		Germany
	.,	M.M. April 1852 48 .	Ireland
Wilson Valdemark R	Head	Jm *	
Wilson Anna p	wije	With June 1867 32 M 1	
Nordell Carl 19	Boarder		The state of the s
Tye Patrick	Boarder		(weden
Oken Frank	130arder	1	Treland
1sever John	Boarder	4m 10ec 1874 25 6	weden
Johnson Victor	Boarder		treland
•	.,	may 1877 23 x	(weden
Torrence Lawrence D	Head	7m Fan 1867 43 m a	4
Torrence (arah &	wije		New York
Locce Lizzie L	13 oarder		
pelassius wm	130 arder		New York
Anderson samuel	13 oarder	VM 406 1882 18 4	1'oland
Anderson Samuel Thomas	Boarder	Vm mar 1878 22 4	weden
		Vm mar 1878 22 4	Ireland
Carpenter 13enj .7	Head	JM 5440 1847 52 M 23	.1
Carpenter Sarah 13	wife	, , , , , , , , , , , , , , , , , , , ,	New York
Carpenter Ladie	paughter		
carpenter dice	12 aughter		New York
Carpenter Moreph 13	Son		New York
	•	M Aug 1891 18 4	New York
Titus Esther C	Head	0F Aug 1833 66 W 2.1	10000
carpenter Phobe.	lister		new York
Hennessey Katie	130arder		New York
Farrar marrie (	13 oarder		Ireland
		F June 1881 18 (	Virginia
lackatt Hanry W	Mead	m Aug 1853 46 m 13	ala 2 22 -
Sackett Elizabeth 7	wife		New York
relman Tosephine	13 oarder	16	New York
Holmburg Ellen	13oarder	16 14 14 100	weden
		April 1881 19 5	(weden
Brown Ambroice	Hoad	m Jan 1854 46 W	04
13rown Ella	Daughter	'A 1	Maryland
13rown Alice	vaughter	e	New York
Brown Ambroise	con con	m may 1893 7 5	New York
13 erry Clarence	Nephan		New York
	•	M June 1885 14 5	New York

Canada	Canada	1571	29		13 ankar	0	400	426	400	12		×
New York	Now York						406	406	400			
Canada	New York						400	406	yas			
Canada	New York						406	406	406			
Iroland	Ireland	1877	33		Home Koeper	0	406	400	400			
Sweden	<b>Swadan</b>	1896	4		Cook	0	yes	400	400			
Swadan	Sweden	1875	2		Waitress	0	400	400	400			
France	France	1878	12		Maid	-						
Swedon	sweden	1874	6		Laundress		400	Hei	404			
wedon	weden	1876	4		Gardener		400	400	406			
Treland	Treland		q		Coachman		400	400	400			
Ireland	Areiana	1876	7		Coacuman		400	400	400			
New York	New York				Ladyat Home		400	400	400	0	M	F
weden	'sweden				Doctrocc		400	400	406			
waden	Sweden				Civil Engineer		ujac	yeic	400			
(wedon	'sweden	1881	13		Laundress			400				
weden	<i>sweden</i>	1890	10				Hai		400			
New York	New York	.0 10			Ladys maid		400	400	400			
Ireland	Ireland				hab orar	191	0 400	400	466			
4		1000	8			0	400	400	400			
Norway	Norway	1892	4		Cook	0	400	400	406			
Germany	Garmany	1896			Laundross	0	40,0	400	400			
Ireland	Treland	1870	30	1876	Valety Butter	0	400	400	400			
13 gumark	Denmark	1845	5		Gardaner	0	406	400	400	12		H
Denmark	Denmark	1848	2			1	yes	Hai				
<i>swedon</i>	(weden	18 42	8		Coachman		yai	yes	400			
Ireland	Troland	1848	2		Laborer	,			400			
(weden	(weden	1892	8		Gardener		400	400	406			
Treland	Treland	1867	33	1885			400	400	400			
sweden	wedon	1899	1	100.	Gardoner		400	460	420			
, , , , , , , , , , , , , , , , , , , ,					40.00.00.00.00.00.00.00.00.00.00.00.00.0		-1-1-	-1	4-7			
Now York	New York				mill work	0	1100	400	400	0	8	26
New Mork	New York						400	yas	400			
New York	New York				Girt at Home		400	400	yes			
Poland	Poland	1895	5		Laborer		400	400	406			
(woden	Swadan	1843	7		Laborer		426	yes	yes			
Treland	Ireland				Laborer		yes	400	yei			
New York	New York				Imurance		400	400	406		2	
New York	Now York						426	404	406	0	2	H
New York	New York						400	406	406			
Now York	Naw York						400	406	406			
New York	Now York				Clark		404	yes	426			
d	ml = 4 46 4.								100	15	~	.,
New York	New York				rady at Home		400	Hor	1100	0	+	H
New York	new york	•			.1		40,6	400	406			
Ireland	Ireland	1899	1		Nurce		400	400	400			
virginia	Virginia				Ganaral Girl		400	400	400			
Hew York	Naw York				Lawyer		401		400	0	=	=
New York	new York							400		100		
	(wadan	1892	8		Cook	0	400	404	400			
Sweden		1843	7			-	400	400	400			
<i>(weden</i>	weden	,0 7.º			<i>Maitross</i>		400	400	400			
Maryland	Maryland				Coachman		No	No	406	12		H
Maryland	Virginia				At school		6 406	406	406			196
maryland	Virginia				At school		o yes	406	406			
maryland	Virginia				At school		0 406	yes	406			
Maryland	Virginia				At		0 406	426	404			
1. SETLING SERVICE	- or electron				•			-	-1			

Pophan Annie Ti	Head	WE	Testes	1833	66	w		10.5	Vermont
Nopham Annie F	12 aughter			1864					New York
Gunning fred'k H	& in haw	WAL	Mau	1871	29	***			New Terray
Gunning Louise C	12 aughter	WE	Mar	1875	25	-	1	1 . 1	New York
Gunning Frances M	Gr Daughter					1	-		New York
Elemming Imma A	Suter	WE	dos	1836	63	-			Varmont
	Boarder			1881					Virginia
Flain Sarah	13020000	-	*	.00.	,,				o predictor
Welafield Fred'k	stead	A.2 m.	24140	1865	14	-	6		New York
		WE		1870			6		
velatield Annie A	Wife	WE						200	New Temen
		WE		1897					New York
Prika Lundwall	130arder	WF		1875		3			weden
Neustrom Alma	13 oardar			1872		-			(weden
reserven Charlotte	Boarder		Just seed	1878	~~				(weden
C Calan	Mond		Aug	.010	47				da. a 31
Carctenien John	Hoad			1852					Now York
Caritemen Adele	Wije	23.5	1)00	1860	34	in	20		New York
Cartenien Adele	Daughter	44	000	1881	18				New York
Grading Many	130arder	WA	april	1863	37				Ireland
Calahan 13ridget	13 oarder			1876		.5			ireland
metatree Bridget	13 oarder	WF			50	,5			Ireland
12 reist John	130arder	M M	May	1865	35	.5			Ireland
			~ .		23				1
Bartlett Maria	Head	-		1844				2.2	New York
Bartlett minna	12 aughter			1870					Now York
13artlett Frances	Daughter	WE	sopt	1872	27				New York
Stringberg Inga	130arder	WE	nec	1872	27				(wedan
		200							
Turker Geo	Head	Min	Feb	1851	44	M	10		New York
Pursar Sarah	Wife	WI	.an	1867	33	m	10	2.0	New York
Swanson Hilma	130 arder	WF	Tan	1867	25				(weden
Norman Occar	13oarder	WM	May	1881	19				Kweden
Chase Francis	Head	NM	Sept	1831	68	M	31		Vermont
Chase Mary C	wife			1840				1 . 1	Now York
Chase mary L	Daughter	WE	April	1871	29	4			New Hampshire
French Mary	13 oarder	ME	May	1877	23	M		0.0	Ireland
McCormack Patrick	Head	NM	Aug	1877	22				Ireland
Cannon James G	Head	WM	Feb	1865	35	14	19		new York New York
Cannon Charlotte 13	Wife	WE	Oct	1871	28	m	19	3.3	New York
Cannon Charlotte M		WE	April		18	. 4			New York
Cannon Marquerite	Vaughter	WF		1889	11				New York
cannon James Ci Jir		wm	Nov	1892	7	4			New York
Саннон	mother	WE		1826	73	w			New York
madden 19ora	13 oarder	WF		1874	25	6			Ireland
Carahan Nervie	13 oarder	WE	.an	1870	30	1			Ireland
Calahan Bridget	12 oarder	WE		1874	26	1			Ireland
Mc Nally france	Boarder	WE		1865	35	1			Treland
Colline Mary	13 oarder	WF	mar	1855	45	w		1.1	New York
Ritchie Inomas	13 oarder	wm	May		26	6			Ireland
The Free Property					~~				A. C.
Flemming Charles K	Mend	wm	Oct	1832	67	-	34		Vermont
	Wife	WE	Fan	1843				5.4	New York
		WM						2.7	Now TOPK
Floring Charles C	Son maken	WE		1866	34	5			New York
Flomming Eliza A	naughter		Feb		-	5			New York
Flemming Grace	Daughter	WE	"an	1872	18	-			New York
Flemming Many M	manghrer	WE		1875	24	1			New York
Alemning Walter	CON	WIM		1881	19				New York
Tohanson Elida	13 oarder	WF	mar	1874	26	.5			weden

New York	Now York					Hec	Hee	400	0	=	£
New York	Vermont					yes	400	1106			
New York	Pennsylvania			Real Litate		400	400	400			
New York	Vermont			,,,,,,,,,,,,,,,,,,,,,,,,,,,,,,,,,,,,,,,		400	406	400			
New Jercey	New York					No		No			
New York							1.0				
	New York					404	Hec	405			
Virginia	Virginia					400	400	400			
New York	New York			Construction		400	400	400	12		H
N Hampshire				•		406	yes	424			
New York	New Terrey					No		No			
Sweden	Sweden	1893	7	Nursa		406	uja:	400			
cwoden	weden	1844	6	Home maid		400	400	404			
Sweden	weden	1896	4	COOK		404	406	404			
*				Naitroad		7.1	200			44	
New York	New York			Official		406	406	400	0	*	H
New York	New York					406	400	400			
New York	New York					406	406	406			
Treland	Treland	1885	1.5	maid		yas	406	400			
Treland	Treland	1842	8	Waitracc		406	400	404			
Traland	Ireland	200		Cook		400	400	400			
Ireland	Treland	1882	18	Coachman		yes	nes	404			
<b>2. C.</b>	2.042.50		1373			-1	10.	-10-			
Hew York	Massachusett			Lady at Home		426	406	400	12		x
New York	New York			Lady at Home		406	406	400			S. Park
new York	New York			Musician		406	406	yes			
Sweden	Sweden	1899	12	hadys maid	0	400	406	No			
-	41 - 44						1			~	
England	New York			13roker	0	400	460	460	0	2	n
New York	Naw York					400	420	400			
(weden	(weden	1898	2	General Girl General Man		400	426	400			
weden	Iwaden	1899	- 14	General Man		400	400	No			
N Hampshire	Varmont			Clarqyman		406	406	400	0		H
New York	New York			4.2		406	406	yes			
Vermont	New York			Mucician		404	406	404			
Iraland	Treland	1892	8	Housework		406	400	No			
Ireland	treland	1897	.3	Coachman		400	400	1104	12		×
New York	How York			Banker		406	406	400	0	~	H
New York	New York					404	400	400	130		
New York	New York				0	400	yes	400			
New York	New York				2000	yes	Liec	400			
New York	New York					yes	400	400			
New York	New York				,,		1000000	- Total 1 (4) 11 11 11 11 11 11 11 11 11 11 11 11 11			
Ireland	Treland	1884	11	Maid	0	400	400	400			
Treland	Traland	1889	11	Cook		400	400	yes			
Ireland	Ireland	1841	9	Waitracc	0	400	426	NO			
	_				0	400	406	400			
Ireland	Treland	1885	15	Nurco	0	400	426	400			
Treland	Ireland			Laundress	0	400	400	400			
Ireland	Treland	1898	2	Coachman	0	400	40%	400			
Hew York	New York			Merchant		404	404	406	0	F	H
Naw York	New York			Merchant		400	400	yes		- 31	12.7
Vermont	New York			morchant				uei			
varmont	New York			·		426	400				
	New York					404	406	406			
vermont	New York					404	404	400			
Varmont	New York					400	404	404			
Vermont		1000		41	10	404	404	406			
Swaden	weden	1899		Howemork		No	NO	NO			

Opp William	Head	WM	May	1812	28 5		Marrachurette
Mayor James			Tuly		26 5		Varmont
Ballantyne H F White WM C Wing Thomas E			Feb		29 4		Canada
White wm C			April		30 5		New York
Wing Thomas E		win	May	1972	28 4		Nebraska
Calahan Aiva	Boarder	W'E	1) QC	1875	24 4		Ireland
	Boarder	WE	Fund	1872	27 4		
mecouch Kate	k2 Cotto coltra		* . HAME	10 (1	~, .		Ireland
March Carolina C	Hoad	WE	1300	1816	83 W	0.0	Massachwatte
Crane mary &	Niece			1840		10000	Massachusetts Vermont
Smith Emma	130arder		Oct		25 6		
	130arder		Feb				Garmany
Trickson sequa	17020 2021		740	10 (0	22 5		woden
Crane col A 13	Head	WM	April	1933	67 M		Maccachinette
Crane Laura C	wise		Oct		12001 10000	6.6	
						0.0	Carolina
	13 aughter	4.7 =	, 1210162	1267	33 5		New York
Crana Carolina &	Daughter	115	, iuna	1867	24 2		New York
Crane Holon C	13 aughter	W. F	Napi	1868	***		New York
Crane Aurelia L	vaughter			1870			New York
Crane Alex M	son			1871			New York
Crane Laura N	Daughter		Oct		26 5		Naw York
Vernon Laura	Cousin	WE		1840	59 5		( Carolina
Vernon Laura	Niece		rab		10 .5		new York
Colline Patrick	130ardar	wim	May	1873	27 5		Ireland
Lyon Teremiah	13 oarder	Wm	Mar	1877	23 6		Ireland
Thomay North	13oarder	WF	HOY	1876	24 5		Traland
Tuomay mary	13 varder	WF	Cost	1876	30 5		Ireland
Boylan Margaret		*	Dec	1875	24 6		Treland
O keefe Ellen		c	Mau	1874			Ireland
							2.0.00
Gunning Dr T H	Head	2714	May	1847	53 M 30		New York
Gunning Frances M	Wife			1849		4.4	Vannsylvania
Gunning C 7 E	Kon			1872			New York
Gunning Empline A	Daughter	ME	Seat	1875	24 6		New York
Gunning Frances M	Daughter	ME	1200	1987	12 3		New York
	130arder			1878			Virginia
Flim Frances Brown Flla							diaginia
	13 oarder	27.04	A	1882	17 5		Virginia
Nelcon Evart	13 oarder		arid	1867	32 5		(weden
Irish William	Head	2714	Tuno	1462	HT 14 A		Iroland
Irich mary	wife	WE	,,,,,,,,	460	72 M 0	5 6	Ireland
Trick manny Co		22	Cal	1000	47 m 9		Hew Jarrey
Irich mary ir Irich Tohn	naughter	43	100	1092			
	Con	M Ju	Oct	1894	5 .5		New York
Irich maggie	Daughter			1896	3 5		New York
Irich James	con			1898	16.5		Now York
Irish Thomas G	con		Nov		12		Naw York
Johnes Margaret	K in Law	WA	April	1858	42 5		Ireland
Auganiagh at c	Mand			.040			4.00
discorrecth H G	Head	win	mar	שדפו	52 m 25	4 2	Germany
Autonrieth Anna M	wife	WE			42 m 25	4	New York
Autenrieth Anna m Ti	vaughter	WE		1877			New York
Autenrieth Anna Blanch	Daughter	WE	nec	1879			New York
Ausenrieth Flora	vaughter	WF	April	1892	8 4		New York
Reily Kate	13 oarder	WE	May	1868	32 5		Treland
Claricy Cornelius	13oarder	wm	inune	1868	31 5		Ireland

scotland	Canada				merchant	40	4 406	400	12	H
Vermont	Varmont				Engineer	40	4 406	404		
	Scotland				Architect	40	Carlo	406		
New York	New York				Lawyer	40		406		
Nebraska	Nebraska				Lawyer	40		400		
Ireland	Treland	1895	.5		maid	40		400		
Ireland	Treland	1892	-		cook	40	0.0000000000000000000000000000000000000	400		
ma according and					1.1 4.4.			200		
	h Mariachmeth				Lady at Home	40		405	12	H
Massachusen	-					40	400	400		
Germany	Germany				maid	40	4 404	400		
Germany	(weden	1898	2		Housework	40	· yes	400		
massachusatt	i marrachusette				Lawyer	40	4 406	400	0	* *
( Carolina	New York					40		yes		
Marsachurett	Carolina					40		406		
Massachusett						40		400		
	as carolina				Musician	40		400		
	4 ( Carolina				,	40		yai		
	k & Catolina				Lawyer	40		400		
massachuset						100				
( Carolina	Carolina				Maura Manage	110		400		
Carolina	Hew York				House Keaper	10	4	400		
Iroland	Ireland	1844			At school	10 40		Hai		
	treland		2		Coachman	40		400		
Troland		1898	4		Gardenar	40		400		
Treland	Treland	1896			cook	40		1100		
Ireland	Troland	1888	12		Maid	40		400		
Treland Treland	Treland Treland	1894	6		Waitress	40		400		
tretana	riciana	1895	5		Laundress	40	4 404	40,6		
England	England				Physician	40	400	400	0	myl
Ponnsylvanie	1 Pennsylvania					40	A CONTRACTOR OF THE PARTY OF TH	yes		•
New York	Pennylvania				13uilder	40		405		
New York	Pannylvania					40		404		
New York	Pennsylvania					10 40		406		
Virginia	Virginia				Cook	40		yes		
Virginia	Virginia				Waitress	40	The second second	- W- 10- C		
Sweden	(weden	1893	7		Coachman			400		
•	•	,,,				40	400	400		
Ireland	Ireland	1891	9	1898	farmer	40		400	12	*
Ireland	Ireland	1891	9			40	4 yes	404		
Ireland	Ireland					40		406		
Ireland	Ireland					40		400		
Treland	treland							404		
Treland	Ireland									
Ireland	Iroland									
Treland	Treland	1882	18		Waitress	40	1100	400		
Germany	Germany	1848	52		Tax Comm				0	×
Germany	Germany		7.15		. John German	40		405	-	,
Germany	11 <					40		464		
						40		406		
Germany						40		400		
Germany	u ! Treland	1000				40		400		
treland		1845	5			40		400		
Treland	Ireland	1892	8			40	400	rice		

Smith Clarence L	Head	Wm Nov 1860 34 m 14	New York
Smith Grace s	wise	WE May 1869 31 m 14 5.5	New York
Smith Holen &			'New York
	vaughter		
mich Alban 12	Son	WM OCE 1888 11 5	New York
(mith Imogene (	wandhear	W= Jan 1891 9 5	New York
Smith Nicholas E	ion	WM (ept 1894 5 )	New York
(mith Clarence Life	SOLL	WIM FOD 1897 3 5	New York
Andersen mary	13 oarder	WF MAP 1850 50 5	<i>(weden</i>
Andersen Signa	13 oarder	WF June 1884 15 (	<b>Swadan</b>
Hammer Margaret	13 oarder	WE May 1872 28 1	Horway
Carridy michael	12 oarder	Wm Jan 1875 25 6	Iraland
Fitzpatrick Arthur	Boarder		New York
suspaired strong	13000000	Wm May 1870 30 5	New York
42	110-4	idea no corre de a	alast Alasta
Burgess Thomas	Head	WM May 1865 35	New York
Johnston John		WM April 1836 64 W	Ireland
			Admin .
Eich C 13	Head	WM Aug 1854 45 M 20	Now York
Fich Emma A	wife	WE Oct 1855 44 m 20 8.8	New York
Fich Louis 19	son	Wm Jan 1880 20 4	New York
Eich scephen 13	con	WM Mar 1881 19 4	New York
sich stoney van c	Son	WM July 1884 15 4	New York
Fish Annie f	Daughter	WE April 1886 14 6	Haw York
Fish Alice (	vaughter	WE NOV 1887 12 4	
	Daughter		Now York
Fish Vulgers	con		New York
Fish margarise 13	13 aughter	WE 1000 1844 5	New York
fich Dorothy (	Daughter	W. Cept 1896 3	Hew York
Lich (tophan 13	uncle	WM July 1827 72 W	New York
Needhan 13ridget	13oarder	WE April 1830 70 5	Ireland
Lyone mary	13oarder	WE June 1877 22 5	Ireland
Lyon Ellen	Boarder	WE sept 1882 17 5	Treland
Sullivan michail	13 oarder	Wm May 1868 32 1	treland
		7 171 1000 011 1	21-11-11
fish William	Head	Wm feb 1848 52 m 16	Had York
filh Mary H	wife	WE mar 1855 45 14 16 4.2	Pennsylvania
Fish Louis W			when the state
	con		New York
Kish mary w	Daughter	Wa Aug 1845 4 4	New York
Connell Course	Mand	43-4 43 4417 76 7	Wast I
farrell sames	Head	MM 1200 1863 36 M T	Ireland
Farrell Katie	wife	Wif voe 1869 30 m 7 2.2 Wim July 1895 4 4	Ireland
farrell James	son	Wint July 1895 4 6	New York
farroll maggie	Daughter	WE capt 1897 2 6	New York
Cannon Philip	13 oarder	Wm May 1830 70 K	Tretand
Beery Charles	13 oarder	Wm mar 1880 20 5	Ireland
Hantey William	13 oarder	Wim June 1840 59 5	Ireland
Cokoer George	13 oarder	WM Aug 1829 70 m	scotland
weither John	13 oarder	WM Fab 1865 35 5	Germany
Fuerst Anthony	13 oarder	WM mar 1875 25 5	
			Germany
Langgan Timothy	13oarder	Wint July 1884 15 5	New York
Elemina maneira	Hand	WM NOV 1850 HA M 12	m4 mar malaure m48 .
fleming martin,	Hadd		Marrachurette
Framing Mosaphine	wife	WE Aug 1850 44 M 12 0.0	Ireland
me caba Mary A	in Law	WE SHIN 1844 55 W 18 0.0	Ireland
John J	dephew	WM mar 1842 8	New York
13 elcher Edward	13 oarder	WM April 1870 30 4	Russia
Parrett Nohn H	13oarder	WM May 1844 46 W	Treland
			a dec
12 annatt John	Head	WM April 18.50 49 W	England
			44
minch michael :	ucad	WM July 1845 54 m 19	Ireland
Minch Magaie	wife	With Truly 1845 54 m 18	Ireland

			-								
New York	New York				13 milding		400	400	400	0	MF
New York	New York				**		404	406	400	-	
New York	Now York						400				
New York	New York							406	400		
New York	New York						9426	Hee	400		
New York	dew York						9406	404	464		
									400		
Now York	New York	1000	0		Cash						
(weden	(weden	1892	8		Cook		400	400	406		
<i>ewaden</i>	(woden	18 90	10		waitress		400	424	400		
Norway	Norway	1896	4		Maid		464	4es	-100		
Treland	Ireland	1892	8		Coachman	13	461	400	400		
Ireland	Treland				Coachman	0	401	400	400		
England	England				merchant		404	1121	400	12	×
Ireland	England	1855	45		Conchman				400	-	
2000			100				400	400	-1-5		
New York	New York				Real Estate		400	406	400	0	MF
New York	new York						400	406	Hac		
New York	New York			,	N.Y.C. Em		406	406	406		
New York	new York				N.Y.C. Em		426	1124	406		
New York	new York				At School		406	404	400		
New York	New York				At school		401	406	406		
Now York	new York				At school		401	401	496		
New York	How York				At school		406	406	400		
New York	Now York						200		406		
New York	Now York								400		
New York	nan york				Retired		404				
Treland	Ireland	1880	20		Nurce		-10-	400	400		
Ireland	Ireland	1848	2		Laundrass				400		
		1844	ĩ		Waitress			400	400		
Ireland	Treland				Coachman		400		400		
Ireland	Treland	1888	12		Сочениан		404	400	400		
New York	Now York				farmer		400	406	406	12	MF
New York	vonnsylvania	l.					406	406	406		
Now York	Panny Wania	L					401	406	406		
New York	Penny Ivania	-						36.5	400		
			_						No.		
Ireland	Ireland	1892	8		Farmer		400	400	400	12	H
Ireland	Ireland	1892	8				404	400	406		
Ireland	Ercland					16	,		400		
Ireland	Ireland								406		
Ireland	Ireland	1865	35		Laborer	0	400	424	400		
Ireland	Ireland	1899			haborer	0	404	406	406		
Traland	Traland	18 75	25		Laborer	0	406	401	400		
scotland	Scotland	1850	50		Laborer	7.	400	406	400		
Germany	Garmany	1885	15		Laborer		400	406	404		
Garmany	Germany	1845	5		Laborer		406	404	and the second		
Iroland	New York		200				yes	Hai	400		
Lichter							40	-1	401		
Ireland	Ireland				Trainer		404	400	404	12	×
Treland	Ireland	1853	-				406	400	406		
Ireland	traland	1853	47				404	406	406		
Ireland	Ireland					10	404	406	406		
Germany	Germany	1895	.5		Laborer		405	404	406		
traiand	traland	1869	31	1885	Painter	0	400	yes	400		
æ	England	1885		1000	13 utlar						
England	England	1007	1,5	צרסו	iyutidi	0	400	400	401	112 -	H
Ireland	Ireland	1885	15		Gardener	.3	406	406	406	12.0	oom oom
Treland	Ireland	_	12				404	406	yeu		

Bruan Alax	Head	WM	oct	1852	47	M			New York
Bruen Louisa .7	Mother		Sept					1 . 1	massachusetts
dometrong Elizabeth	13 oarder	WE	donl	1870	30	in		3.0	Ireland
Armstrong Robert	Hoad	12 m	May	1879	21	ne		210 0	Ireland
Quiligan mary	13 oarder		Tuno						Ireland
The state of the s	,,,,,,,,,,,,,,,,,,,,,,,,,,,,,,,,,,,,,,,								<b>6</b> ,
Deery , Toreph	Head	1301	Mar	1870	30	**			Ireland
	Wife		Aug					0.0	Treland
Kelley James	130 arder	W 84	mar	1865	35			-	Ireland
merced trans-	130012001		7.460	100,					A - Cortaine
ma -to -co Ducations	Adica	NE	feb	10.70	44	-	-		A a. a 41. 41.
Mahan Pauline	Wife	4.7.44	100t	10 40	7.0		?		New York
Mahan Tohn	Héad		copt	1000		1	^		Treland
Mahan Margarite	naughter	42.44	May	1077	1				New York
Woodstreet Allsort	13oarder	40 100		10 70	21				England
Toyce Tames	130arder	AN INT	ian	פו פי	22				Treland
	411			.0			_		*
coak George	Head		May		49	M	9		England
Cook Annie 2	wife		Feb	1860	40	M	9	4.4	New York
Cook George 13	ion		sept	1841	7				New York
cook Tames H	Son		Oct	1894	.5				Now York
cook Arthur R	Son	WM	inna	1846	3.				New York
cook Herbert 12	son	wm	Feb	1900	1	2 4			Now York
Strickland 13ertram	Boarder	WM	Sopt	1861	38	3			England
Baker Mary	13oarder		May		45				New York
									•
ward Tang E	Head	WE	Ana	1855	4.5				New York
Hohngren Emma	130arder	WF	Ang	1860	40				(wodan
Ballard Ella	13 oarder	CE	April	1874	21				Virginia
west James	13 oarder	CM	Nov	1829	70	100			Virginia
White Henry	13oarder		nec			m			Virginia
Higgins Thomas	13 oarder		April		54				New York
Buckley David	13 oarder		May			3			Treland
Tytechted butter	1,5000,500		1 seed	.00	,,,				z. Charac
Flaherty Barney	Head	-	Oct	10/17	36	-	4		New York
Flaherty Annie									
Howlohan Dennik	Wife 13oarder	WE	A	1862	34		D	0.0	Ireland
Aprilondari a crimin	170araer	~,~	April	1804	00				new york
desert Afillians	Head	4.744		.0.44			_		death and
Mercer William			May	1054	20	7	11	0 7	Ceotland
mercar Ella K	Wife	WA	Jan	1852	78	Int :	"	D. (	Connecticul
mercer William F	COH	w lu	Nov	1874	25				New York
mercer pavid o	COM	win	Tuly	1872	21				new York
Mercer Tennie &	1) aughter		Oct	1881					New York
mercer sessie	vaughter	WE	-		14				New York
mercer Ella	Daughter	WE	, ian	_	12	.6			New York
mercer Charley	Son	Min	mar		10				New York
mercer Frank	Son	wim	may		2	.5			New York
Clark Tames 7	13 oarder	CW	April	1880	20				Vinginia
	46 - 4		9		-	100			
Willets Creo A	Head	MM		1823	10000	w			new York
willoti Geo	SOH	wm	iune		48	w			New York
Burtis Mary W	12 aughter	WE		1860	34	10 1	2	1 - 1	New York
Burtic Hazel M	Grianghia	ME		1889	10				New York
Willett Bertha	G+ Daughter	WE	may	1888	12	6			New York
Willett Goraldina	Grianghia	ME		1890	9	3			New York
					119	1			
mower Louis	Head	Wm	June	1856	43	M 1	9		Italy
mower Lochia	Wija		1000					5.2	Italy
Mower John	Son		Mar		.6	's	1	A 1-10-	New York
mower Colie	Daughter	WE		1899		4			New York
	*								A

New York	Marrachurette				Lawyer		400	404	400		H	
marsachusetts	massachusatte						400	406	400			
Ireland	Treland	1897	3		House Work		400	400	400			
Treland	Treland	1897	3		13 utlar		406	400	400			
treland	Treland	1875	25		Cook	0	406	yac	400			
			0.00				9.00					
Ireland	Ireland				Farmer	0	400	400	400	12 .	= 4	
Treland	Treland	1893	7				yes	400	400			
Treland	Treland	1869			Laborer	0	ujec	yes	404			
			100			3	-1		7			
Garmany	Garmany						400	400	400			
Treland	Treland	1885	15	1893	Farmer	0	406	404				
treland	New York	de ear	0.10	100			NO	NO	Her			
England	England	1897	3		Coachman	2	400	400	400			
Treland	treland	1899			Laborer	o	11777	100000				
~ C.L.	2,0,0,0,0		1			-	400	400	400			
England	England	1871	29		Stock Farmer	0			1101	12	E	
England	ingland	,25 ( .	- 1		House Wife	0	400	400	404	10		
England	New York				,,,,,,,		400	400	404			
kngland	New York						No	400	400			
England	New York						No	No	404			
	New York								400			
England	England	1885	15		a condition of	,	No	No	NO			
England		100-	15		merchant	6	400	400	424			
Treland	Treland				130mectic	0	466	400	400			
das race	ما مده مده ما				Lade at Mama							
New Torkey	New York	1846	4		Lady at Home	_	400	404	400	W.	ms	
(wedan	<i>(wadan</i>	1840			Anale	0	400	1100	400			
Virginia	Virginia				Cook	0	Her	400	400			
Virginia	Virginia				Farmer	0	400	400	400			
Virginia	Virginia				General Man		400	460	400			
New York	New York				Gardener		400	460	404			
Ireland	Ireland	1885	12		Laborer		424	400	460			
Cast I	Tank and				All make consists.	_					ome	1
Treland	Treland		-0		13lacksmith	0	400	400	400	14	Sho	9
Treland	Treland	1872	48		Coachman		420	406	461			
Treland	Treland				Couchman	0	400	400	450			
Contland	Scotland	1850			Farmer					12 1		
Scotland	New York	שתפו			* WITHAN		460	460	400	n A		
new York	connecticut				cie. Employee		460	400	404			
Scotland					Cuytmployae		400	404	400			
Scotland	Connecticut				Grocery Clerk		460	Hai	400			
Scotland					At school		yer	404	400			
scotland	connecticut				At School		400	100 C	Hoe			
Keotland	Connecticut				At school		400	400				
scotland	connecticut				At school	10	400	400	400			
Scotland	Connecticut				1 -4 -4-4		MO	No	400			
Virginia					Laborer		400	400	464			
Now York	New York				farmer							
alast At-ala							400	1100	400		4	
New York	New York				Farmer		400	1100	400	0 )	m f	
	New York						400	401	460	0 1	= E	
New York	New York						404	Hác	400			
New York	New York						400	400	Her			
New York	New York						1150	400	460			
* males	Italy	1889	11	1900	Laborer		400					
Italy	Italy	1894	6	1017			446	406	400			
Italy	tealy	.077					400	401	400			
Ptaly							404	404	400			
Italy	Tealy						No	NO	400			

Galaghar Radger	Head	WM	Aug	1866	33	m 7		New York
Galagher Emily	Wija	WE	voc	1867			3.3	Ireland
Galagher Francis	ton	want	Julu	1894	5		1000	Now York
Galagher mary	Daughter	WE	July	1895	M	'		New York
Galagher Coceph	ion		Aug		-	2		New York
morce Toseph	Boarder	was	Nov	1897	66	3		
	A 4	42 44	***	1076	26	2		New York
Hoey Charles	130arder	,,,,	maq	1875	4.5	,		Ireland
Lefurgy Ausert	stood		*	1046	44			do a starte
Lefurgy Albert	Mead Will			1856				New York
Lajurqu Allie H	Wife	135	Muq	18.57	4%	M 10	0.0	New York
Horton Eliza A	Min Law	74 7	apru	1820	20	w	10.8	New York
atamati aisa	dod		4	1067		5		de e e e
Morrett mar	Head			1853		1		New York
Morrell Mar Morrell Sarah A 13 ardan John M	mother	WE	NOV	1823	76	W		New York
13 craan Toun M	Coucin			1873				Ohio
Livingston Catherine	Boarder	CF	april	1878	22			New York
Fones Laura	Boarder	-	may	18 7.5	45			Naw York
Lang Julius	130 arder	win	Oct	1864	35	w		Norway
Feliman Fred'h	Boarder	WM	may	1879	21			New York
Benson August	13oarder			1862		6		<i>weden</i>
Neilson Carl	13 oarder		Oct			4		<i>weden</i>
harcen Peter	13 oarder		May		22	6		(waden
relictron Charles	Boarder			1879				(weden
	1,500,000	0.0		,		•		• • • • • • • • • • • • • • • • • • • •
Schumacker max	Head	wm	"an	1847	53	w		Germany
fuchs Ida	Homekeeper					4		
Hanaman John	13 oarder	201	24.0	1872	19	2		Germany
vorman Take		22 04		1871	10	2		Russia
portitue time	13 oarder		· ept	10 (1	20			connecticut
Schumacker ingodore	Head	2704	Tan	1844	66	M 24		Germany
						m 29	7 6	der Mante
Schumacker Elice	wife		nec				1.0	New York
schumacker Theodore, in			Mov		26		3.4	New York
Herbert Lena	Daughter		inly		24	M	1.1	New York
Schumacker Emoin L	Jon	14 145	Aug	1880	19			New York
Schumacker Emil	Son	Win	Tan	1883	17			New York
schumacker Livschen	Daughter	WA	Cept	1884	1.5			New York
Schumacker Arthur	Son	MM	Mar	1887	13			new York
Herbert Charles G	, in Law	MW	MOS	1867	32	m		Germany
Herbert George I	Gr son		Oct		1			New York
13utzbach Lena C	13 oarder	WE	, incly	1881	18	.6		Germany
Butzbach Minnie	13oarder	WE	MOV	1877	23			Germany
toritar marie	13oarder	WE	inne	1877	25			Germany
Euright Timothy	13 oarder	wm	May	1865	35	3		Treland
		1,000						
13 oht Albert L	Head	WM	Nov	1843	56	M 28		Prusia
13 oht Augusta	Wife	WE	Oct	1844	55	M 28	6.5	Prusia
13 Oht max w	Son	1314	sept		27	4		1 <sup>2</sup> rusia
130ht William	ton		mar			4		New York
13 oht minnie m	isaughter		cept	1876		3		New York
Bout Klizabeth H	1) aughter	WF	Nov	1881	18	4		New York
13 oht Albert H	Son	12 m	Sopt	1883		3		Hew York
miller Florence	m in Law	wiz	mar	1811	89	i		Prusia
	7.1.070		, , , ,		0.1			rusia
Leturau Tease	Head	wm	Oct	1858	NI	m		da 22 - 12
Lefurqy Isaac	wife	WE	100	1070	30	***	0.0	New York
Archan manth				1870				New York
Archer martha	m in Law	WA		1832			1.1	New York
Leonard Tulia	13 oarder	WE	mar	1870			2.2	New York
Akton Tane 2	13 oarder	WF	May	1850		W	0.0	New Jersey

Ireland Ireland	Troland Troland	1886	14		farmar		400	400	400	12		
New York	Treland	.000					400	MO	461			
New York	Treland					10	426	404	Hoi			
New York	treland						NO	No				
New York	treland				1 0 10 0 000		No					
Treland	Ireland	.0.00	8		Laborer		404	ries	400			
Z)MPIG	Z, Clark	1892	0		Laborer		420	426	400			
nlaw work	New York				Farmer		400	400		0	ME	
Now York	New York						406	yer	400			
New York	New York							M. J. J. J. P. J. C.	404			
	•						400	400	400			
New York	New York				farmer		400	406	400	0 .	ur	
plan york	new York						yei	406	406	- 1		
Ohio	new York				Literature		400	yai	406			
New York	New York				Home Maid		406	400	400			
New York	New York				Home maid		404	yes	406			
Norway	Norway	1885	15	1899	farmer o		404	400	400			
New York	New York				Farmer			404	400			
Kweden	Sweden	1891	9		Farm Hand		404	400	400	na	the same	
weden	(weden	1844	1		Farm Hand		404	Nio			sam	
Sweden	(weden	1896	4		Farm Hand		400	406	401			
weden	<i>iweden</i>	1899	-		Farm Hand		461	NO	NO			
									0.00			
Germany	Germany	1881	19		farmer		401	400	404	0	*	
Germany	Germany	1884	16		House Keeper		400	406	yei	3		
Russia	Russia	1897	3		farmer		yei	Hei	400			
Connecticut	Connecticut				Laborer		404	No	400			

\* not and

Tural and A

Germany	Germany	1865	35	Lithographer		404	40,0	400	0	t
Germany	Germany					400	400	406		
Germany	New York			vacorators		400	401	400		
Germany	New York					406	406	406		
Germany	New York			Banking		400	400	400		
Germany	New York					400	406	404		
Garmany	New York			At school		406	406	406		
Germany	New York				10		400	424		
Germany	Germany	1884	16	merchant	0	406	424	406		
CIEI'IHANY	New York			•						
Germany	Germany	1885	15	Nurse		426	406	406		
Germany	Germany	1885	15	Waitress Maid		400	406	yas		
Gamany	Germany	1897	3	Waitres, Maid		400	406	yes		
Ireland	Ireland		12			No	NO			
1º rusia	Prussia	1875	25	Farmer		400	406	400	12	2
Prusia	Prussia	1874				400	yes	404		
1 <sup>7</sup> rucia	1ºrussia	1896	4	Farmer		400	406	406		
1ºmisia	1º russia			milk	0	404	400	406		
Prusia	Prusia			_		yes	406	401		
1º rusia	Virussia					406	406	400		
Princia	Prussia					406	426	406		
1ºrucia	Vrussia					406	yas	400		
•						-10,0		-1		
New York	New York					406	1101	406	0	ME
New York	New York					404	406	406		
Hew York	new York					406	400	404		
Germany	New York					426	404	yas		
New Forcey	yen gewen					424	400	404		

cillan ename	161	43.04	CALL	1030	40			New York
Grissen Charles	Head	WM		1837	63	M 40	0 -	maine
Griffen Lydia A	Wife	AJ E	Aug	1961	37	M 40	8.6	New York
Grissen Auce	1) aughter	***	Aug	100%		3		
Grillen Amy L	Daughter			.070	21	2		New York
Grissen Austin K	con	wm		1879	20			New York
- ***								
Grillen Texce f	Head			1869			20.00	ala a at a
Griffan Lillian 13	wife	WF	mar	1871	29	M .5	2.2	New York
Grisson Charles C	Son	Wm	mas	1896	4			New York
Griffen watton C	Son	WM	April	1898	2	.<		Maw York
• ,,	7	113	•					
Rosess samuel	Hoad	Win	may	18.58	42	M 14		Germany
Rocell Fanny v	wife	WE	sope	1864	35	P4 14	5.4	Russia
Rosess Alex	son	20/101	NOV	1890	q		3/4/19	New York
Paigu Dana	Daughter	NE	-an	1894	6	*		New York
Rotell Nora Rotell Nora		12 101	Mau	1896	4	3		Now York
1201011 12010	Manaktan		+ cb		2	3		day you
Rosejj Rosa	Daughter		July					New York
Finkinfela Lona	13 oarder				23	.5		Austria
Jancaiago Joseph	13 oarder		sept	1874	25	.5		Russia
Poonessa Toseph	13 oarder	WM		1880	20			Tealy
Walke Julius	13oarder	WM	Auq	18 63	36			Russia
		2000				A		
13 enedict Hiram K	Hoad					M 39		New York
13 enedict Maria	wife	WE	Mar	1841	59	m 39	5.5	NOW YORK
13 anedict France &	Daughter	WE	ian	1870	30	. <		Now York
Gedney 2	in Law	wm	Oct	1872	27	m 6		New York
Galuay Fannia	paughter	WE.	Tiesty	18 73	26	m 6	2.2	New York
Godney Fannie ( Gedney Austin H	Gr con	W 114	ran	1894	6			New York
Gedney Louise marie	Gr Daughter		vec	1896	*	*		New York
demined where here	in Law		mar	IRTH	26	m 2		New York
~		43'5	Aug			m 2		
<b>K</b>	Daughter							New York
A Strain County	Gr (on		ian	1844	1			new York
whitney tames	Boarder		May		-33			Tretand
Goode Patrick	130arder		, an		30			Treland
13 onnest Charles	13oarder	Mim	Oct	10,4	40			New York
	.4 - 4	5000	_					
morrell Toteph	Head	WM.	ian	1861	39	M 11		New York
morrell Ida	Wife	WF	May	1862	38	M 11	4.2	New York
morrell this	12 aughter	WE	Cept	1889	10			New York
morrell Helen	Daughter	WF	April	1893	7	MII		New York
0'Brien Tohn	13 oarder	JA 107	veb.	1824	10			"ireland
Percy John	13 oarder	12 m	NOV	1868	31	6		Now York
Cooper Lydia	13 oarder	CE	Aug	1829	70	3		New Tercey
			, ,,	,	-	•		,
morrell Kate C	Head	WE	Doril	1858	42	w	3.3	New York
Morrell Katharine M	Daughter			1886		6		new York
morrell w Earnest	Son	22 m	Zón	1887	13			don Alank
		12'14	Aug	1889				new York
morrell Herbert 16	Son	4.1.	1	1009				new York
	10-1	42	Acaria	1044	40			days as as
M	Head	34 145	April	1860	40	M 13		Now York
M	wife			1867		M 13	4.4	New York
,ne	Con	10 101	upni	1890		5		New York
M	naughter		iune		8			New York
74	1) aughter			1892		5		New York
M	Con			1897		5		New York
Gateby Mary	13 oarder			1850		4		Ireland
Lee tocephine	13 oarder		Aug		38	*		Carolina
Wilson Sereno	13 ourdar	WE	mau	1869		4		Horway
13 ustin Clara	13 oarder	WE '	Fan	1876	24	1		France
12 emp (Qy May	13 oarder			1873		1		Ireland
Kenan Melma		ME '	Mari	1878	20	3		
THE WATER	13oarder	20.00	Pare	0.0	~~			Sweden

New York	Now York				Farmer		400	406	400	0	4	£
Maine	maine						400	426	406			
New York	maine						426	yes	406			
New York	maine						426	400	406			
New York	маіне				de college		4100	400	401			
						0	400	400	406	0	4	H
New York	New York						400	404	400			
New York	New York							35 G N	16691			
New York	New York											
Germany	Germany	1886	14	1892	manufactures	0	406	404	404	0	M	2
Ruccia	Russia	1886			•		401	406	404			
Germany	Russia					-	0 401	400	400			
Germany	Russia						0 406	400	406			
Gormany	Russia											
Germany	Russia								4			
dustria	dustria	1898	2		House Work	0	426	404	No			
Russia	12ussia	18 49	-		Laborer	0	404	400	No			
Ttaly	Italy	1894	6		Laborer	0	400	400	4100			
Russia	Russia	1890	10		Carpenter	0	400	400	404			
New York	New York				farmer		406	400	400	0	4	£
New York	Naw York						400	400	406			
New York	New York						406	400	400			
New York	New York				Banking		406	401	401			
Naw York	New York						406	406	406			
New Mork	New York					1	0 406	401	406			
New York	New York								-			
New York	new York				maggist	0	406	406	404			
New York	New York				4.21.4		406	406	400			
New York	now york						- 100		1000			
Treland	treland	1895	5		Laborer	0	406	404	406			
treland	Treland	1843	7		Laborer	0	400		406			
New York	New York	_ ,-	100		haborer	0	410	No	940			

New York	New York				Farmer		404	404	400	OME
New York	New York						406	406	405	
New York	New York						400	406	406	
New York	New York						404	406	406	
Ireland	Treland	1860	40	1865	Laborer	1		MO	404	
Scotland			4		Laborar	0	yes		400	
Virginia	Vinginia				Howe work	0	NO	No		
New York	New York						406	406	yas	OMH
New York	New York						406	400	yes	
New York	New York					10	404	400	400	
New York	New York						406	yes	401	
Now York	New York				13anker		400	406	496	0 5 5
New York	New York						401	406	400	
New York	Now York					10	yei	400	406	
'New York	New York					10	404	400	406	
New York	Naw York					R	400	404	400	
Naw York	New York					-	-1	4-	-1	1 mo
Trained	New York	1882	18		maid		406	No	404	- 1 - 1 -
s Carolina	s Carolina				Nurse		400	400	406	
Norway	Norway	1884	16		Cook		400	404	404	
France	France	1899	1		maid		426	406	406	
Ireland	Tretand	1893	7		maid		yes	400	406	
(weden	(weden	1893	7		Waitross		406	404	yes	

McGowan William 12	Head	we may 1863 37 m 16 dew York we may 1860 40 m 16 2.1 New York wm mar 1890 10 c New York
me Gowan Honrietta	wife	WE may 1860 40 M 16 2. 1 New York
McGowan Charles	son	WM Mar 1840 10 c New York
me Namara Tho's	13 oarder	wm feb 1874 26 4 Ireland
• •		Control of the Contro
12 hodes Bradford	Head	wm feb 1857 43 M Venncylvania
12 nodes Caroline	wife	WE from 1858 42 M New York
Hunter Richard 12	Nephew	Wm 19ec 1877 22 4 New York
	*	
Coclo Icabel	Wife	WE Nov 1873 26 M 1 New York
Coslo John	Head	WM (ept 1875 24 m 1 New York
swanson Tmma	130arder	WE April 1870 30 4 Sweden
Anther Charles W	Head	WM (ept 1860 39 m 12 New York
Anther Kliza A	Wife	WF April 1868 32 m 12 6.2 Ireland
Anthor Ambrose A	son	Wm Nov 1889 10 5 New York
Anther Charles W	Son	Wm April 1897 3 New York
	•	
Gary John	Head	Wm Dec 1866 33 m New Tarkey
Connor Veter	Head	WM Jan 1871 29 M 1 Massachusett
Connore Lizzie	Wife	WE May 1872 28 M 1 0.0 Ireland
Gilligan Heddy	13 oarder	wm Jan 1874 26 1 Ireland
Dickerman Nathan	plead	WM Jan 1847 53 M 13 Connecticut
Dickerman Martha E	Nije	WE sept 1847 52 M 13 0.0 Connecticut
(wift camuel	Nephew	Wm 100c 1886 13 \ New York
Mallen Mary	13 oarder	WE may 1860 40 C Ireland
Gillispie mary	13 oarder	WE sen 1870 30 ( treland
Lannan Lizzie	13 oarder	WF May 1875 25 ( Treland
nun maggie	13 oarder	WF July 1871 28 ( Ireland
fleury Lizzie	13 oarder	WE April 1876 24 6 Treland
Orissmina Mary	13oarder	WF may 1865 35 W 0.0 Treland
miller John	Hoad	Cm may 1864 31 M 5 Ohio
miller margaret	Wife	CE may 1875 25 m 5 6.6 New York
Zizar Camec	Son	CM April 1890 10 1 New York
Zizar David	Son	CM Reb 1891 9 ( New York
Zizar Everett	son	CM may 1893 7 k New York
miller Eva v	13 aughter	CF may 1896 4 1 New York
miller (arah	Daughter	C# Oci 1897 2 1 New York
miller John J	Son	CM 19ec 1898 1 ( New York
1 1.1 m	.1.	Aug sa mag
Smith Acob	Head	cm mar 1848 52 m 30 manyland
(mith Karah	wife	CF may 1850 50 m 30 7.5 Maryland
(mith 13ertha	Daughter	CF Feb 1886 14 4 New York
mith Emma	baughter	CE April 1877 23 m 5 1 1 New York Cm may 1896 4 5 New York
Zizer William	Grion	C.m. may 1896 4 . New York
Narr Samuel	Hoad	Wm June 1861 38 m 14 Treland
	-	436 4444 4066 35 34 44 7 6 67 44
Kerr Mary Kerr Lizzie	Wife	WE may 1865 35 M 14 7.6 Ireland WE may 1887 13 5 Now York
Kerr Alice	Vaughter Vaughter	WF Dec 1888 11 5 New York
Kerr Robert	Son	
-	Daughter	
Norr Emily Norr Howard		
	Boarder	
Murphy Robert	170 m 1001	em fab 1870 30 k Vinginia
Harris Samuel	Head	Cm May 1830 70 W Maryland
Nome to the Contract	- march	cm May 1830 70 W Maryland

Ireland	Ireland			Karmar	40	24	400	404	12		of
Ireland	Germany				4		400	404			
New York	New York						400	426			
'Ireland	Treland	1894	6	haborer		à	400	400			
Pennsylvania	Pannsylvania				4	ac	401	404	0	#	2
Massachwatte	Massachusett				4		400	400		7	6-1
New York	New York			13 anking		a.	400	406			
Haw York	New York				4	24	400	400			
new york	New York			Coachman		ei.	406	400	12		×
(weden	sweden	1897	3	Coachman Howe Maid		ė.	400	400			*
Germany	Treland			Coachman	4	e.	400	401	12		H
Ireland	Ireland	1885	15			ėı	406	406	10.5		"
new york	Treland		10.00		104		406	406			
New York	Treland										
Ireland	Ireland			Gardener	4	oi.	404	404			н
Ireland	Ireland			Hottlar	4	es.	No	400			H
Treland	Treland	1888	12			à,	406				1.
Ireland	Treland	1847				ei	400				
Connecticut	Connecticut			Bankar	4	ei	401	400	0	2	*
Connecticut	Connecticut					ai	400	400			**
New York	New York				10 4	200	400	yes			
Treland	Traland	1882	18	Cook	5.7	ei	No	404			
Treland	Ireland	1893	7	House Maid		es	400	400			
Ireland	Iraland	1893	7	Maid	10.00	às	yes	400			
Treland	Treland	1891	9	Waitrass		ei	unic	400			
Traland	Ireland	1890	10	Ladys Maid		es	400	404			
Ireland	Treland	1841	9	Laundracc		ec	404	406			

Indiana	Ohio			Coachman	0		400	404	400	12		H
maryland	New York				- 3		406	400	yes			
Ohio	New York					10	404	400	yes			
Ohio	'New York						400	400	401			
Ohio	New York						400		400			
Ohio	New York											
Ohio	New York											
Onio	New York											
Maryland	Maryland			Farm Hand			No	No	400	0	~	u
maryland	mary land						No	No	400	- 1	-	**
Maryland	maryland			School		10		400				
maryland	Maryland			ichool Teacher				400				
maryland	Maryland											
Ireland	Treland	1881	19	Gardener	0		No	No	400	12		H
Ireland	Traland	1882	18	•	0		No	No	404		4	,
Ireland	treland					10	yes	400	400			
Ireland	Ireland					10	400	400	400			
Treland	Ireland					10	406	400	yes			
Ireland	Ireland					10	400	406	400			
Treland	Ireland					-	404	406	406			
Ireland	Ireland						119					
Virginia	Virginia			Laborer			400	No	404			
maryland	maryland			Laborer	0		40:	400	400	12		H

Stauman Charles .7	Head	Wps	at	1874	26 m 2		Sweden
Geuman Annie	wife	WE	004		24 m 2	2.1	New York
Graman Charles A				1000			New York
CHEEF CO	Kon	min	miq	10 10	1 .5		,
Cuchman N A	Hood	wm	mar	1864	31 M 6		Illinois
Cuchman Annie 13	wife	WE	Cont.	1869	30 m 6	2.1	Ireland
Cuchman & Sylvactor		WM		1994	4 4		New Mork
			Acres	10 10	71 44 46		Vermont
Cuchman Sylvester	father	30 101	aprel	IDAT	76 M 45		
Cushman Caroline A	mother	WE	mar	1835	65 M 45	11-11	Vermont
Cuchman Katharine	cucer	WE	inna	1859	40		vermont
me u are Toseph	130arder	win	Oct	1882	17 5		Ireland
tagan mary	13oarder	WE	oct	1874	20 5		New York
Atilians Anther	Mead			1976	24 M I		Ireland
Williams Arthur		4.2.5	may	.476	24 M I		
Williams Lizzie M	wife	WA	ian	10 17	25 m 1	0.0	Treland
Donnelly 13 H	wife	WE	Hov	1878	21 m 3	1.1	Treland
Donnelly Richard	Head		Tan		24 11 3		New York
Donnelly Clarence Q	son		can		2 '6		New York
Lockland Catherine	•		4		35 %		NOW TOTAL
	Boarder		Feb				NOW TORROY
Wood Annie	Boarder		April		32 5	4	n Carolina
roceph	13oarder	42.00	may	1874	26 M	Away	4 from Home
13ell Edward H	Head	2111	San	1859	41 M 11		England
13ell Cora	Wife	12'2	-		38 m 11		Onio
			Jan	1063	36 6	0.0	Ohio
Glenn Laura F	( in Law	WE	Sept		36 6		
Twony Kate	13 oarder	WE	may	1875	25		Ireland
O Neill Hannah	13 oarder	WE	April		31 5		Treland
Fitz Vatrick John	Boarder	Min	Aug	1866	33 ,5		Ireland
13 arnum William	Hoad	wm	Eah	1856	44 M 21		Connecticut
Barnum Annie V	wife			1856	44 m 21		New York
		W 6	San	TO FORM AND		4.4	New York
Barnum Laura	"aughter	WE	17ec	1880	19 5		Alant Mark
Barnum William H	con	win	April		18 5		New York
Barnum Walter	Con	WM	Feb	1887	13 5		New York
Barnum Phalps	COH	wyn	Aug	1891	8 4		New York
Vaterion Ida	13 oarder	WF	"an	1878	22 6		sweden
Thompson mary	13 oarder	WA	Avril	1870	30 5		Ireland
murphy klizabeth	Boarder	WF	an	1865	35 6		New York
murphy maggie	Boarder	WF	Aug	1874	25 6		Ireland
Smith klise	Boarder	WE	Nov	1863	36 4		Germany
(wanbrock maria	13oarder	WF			40 %		Sweden
Sullivan margaret	Boarder	WE			34 4		treland
Baldwin Fennie 13	Hoad	WE	mar	1850	50 W		Maryland
schofield corephine	13 oarder	WE	1)ec	1855	44 5		New York
(chosield Ida	130arder	WE	May	1858	42 6		New York
Roynolds Patrick	13 oarder	W m		1872			Ireland
Reynolds Eliza	130 arder	WE		1874			Ireland
*****							0110
George Edward Dr	Haad	40 911	Aug	1870	29 M 6		Ohio
(seece mand	wife	WE	HÓV	1872		2.1	Ohio
tracte Studerant H	son	wim	July	1845			Naw York
Suttivan Margaret	Boarder			1865	35		Ireland
Menchun Alica	Boarder		-an		25 6		Ireland
menihum Lizzie	Boarder		Feb		20 6		Ireland
Witton James	Boarder	C. C. Carlonia	~an		30 %		Scotland
7.55	-5 1 20 30-	•	\$ - Bet P				

New York Sweden	New York New York	1892	8				406	No	No.		- 57
Vermont	Vermont	.007			13akin	0	404	400	400	0,	14.4
Treland	Ireland	1887					Hec	400	1100		
Illinou	Treland				Ratirad				4es 4	Own	k in
Vermont	Vermont				namoa		400	464		rook	Lyn
vermont	Varmont						400	460	rier		
Vermont	Vermont						401	400	400		
Ireland	Ireland	1896	4		General Man	0	400	404	400		
Ireland	Ireland				General Man House maid	0	riac	406	461		
Ireland	Ireland	1896	4		coachman	0	400	404	400	12	H
Treland	treland	1845	.5		Home Mile		400	400	400		
Ireland	Treland						400	400	400		
Ireland	Ireland				Lawyer		400	426	400	0	H
united State									16.50		
Treland	Ireland				Hurce		400	426	4126		
N Carolina	N carolina				maid		406	400	404		
,	,				Murce Maid General Man		400	400	400		
England	England	1896	4		Electrical		400	400	424	0 1	u pt
Onio	Ohio		100				400	400	400		
Ohio	Onio						400	426	400		
Ireland	Ireland	1847	3		Cook		400	404	401		
Ireland	Treland	1898	2		Waitrock		406	400	yes		
Ireland	Tretand	1842	8	1895		0	406	406	400		

Sweden 1892 8 1898 Blacksmith o yes yes 42 12 14

Swadan

Connecticut	Connecticut			Lawyer		400	400	400	0	٤,	ł
New York	New York					426	426	400			
Connacticut	Naw York			siniched Ar college		406	406	400			
Connecticut	New York			Ar college		yes	404	400			
Connecticut	New York				10	404	400	400			
Connecticut	New York					yes	400	400			
Swaden	swaden	1898	2	W maid	10.10	406	400	400			
Treland	Troland	1883		Waitress		404	yes	400			
Treland	Treland			Maid		406	400	406			
Ireland	Ireland	1890	10	Ch Maid	10	404	406	404			
Germany	Germany	1887	13	Maid	0						
Sweden	Sweden	1881	19	Cook	0	404	400	406			
Treland	troland	1881	14	Laundress	0	der	400	400			
21 GILLINEL	Library	,,,,,	• •			464	460	400			
Manufaud	Manual and			Selia of					-		
Maryland	Maryland New York			render		1100	Her	400	12	,	•
New York	New York			dama maid	•	400	40,	400			
New York		1000	-	Home maid		400	400	404			
Ireland	Ireland	1845	5			404	400	401			
Treland	treland	1897	3			No	No	400			
Ohio	massachusett	4		Physician	0	404	406	400	2	my	1
Ohio	Ohio			21,		406	400	400	100		
Ohio	Ohio					yes	401	404			
Ireland	Ireland	1880	20	Waitrock	0	406	400	406			
Ireland	treland	1895	5	Cook	0	yes	400	400			
Ireland	Ireland	1896	4	Nurce	0	406					
scotland	scotland	1894	6	Gardener	0		400	Hei			
100000000	, and the same of			Of the Charles	-	dai	400	450			

Heaton William W	Head	w m	May	1845	55	M 31		Onio
Meaton Sarah A	Wife	WE		1846	63	m 31	2.2	Ohio
Heaton William W	con	WM		1873	26	*		New Jersey
Stone Lucy	13oarder	WE		1876	23	4		England
Floming mario	13 oarder	WF		1860		3		Ireland
	130arder	WF		1873	26	3		Treland
Muldoon Mary								
muldoon Kate	130 arder	WF	Det	1876	23			Treland
Johnson Jerry	Head	C.M	Sont	1951	44	M. 22		maryland
	wife	CE	114.044	1440	6.	M 23	1 1	
		cz	100	1977	22	M 23	4 4	New York
Johnson Elena E	naughter		, apr	1000	24		1.1	New York
Johnson Eloise Q	Gr Nicce	CF	, an	1898	*			New York
vunn michaal	Haad	13 m	Ancil	1860	40	M 20		Ireland
12 mary 7	wife	NE	Coh	1962	34	m 20		Ireland
is the property of		•••	~=0	1002	0	, 120		L'I Giornet
Potter Fredk	Head	CM	Aug	1950	49	<		New York
		•				•		
Gains William H	Head	CM	May	1870	30	M 4		Virginia
Gains Susan L	wija	CE	Dac	1864	35	M 4	H. 3	New York
Gaine catherine M	naughter	CE	94/16	1004	6			New York
Gaine William H	Son	CM	104.714	1896	u	M 4		New York
Robinson Thomas		C 444	0.00	1836	64	0		
1.000 min	Boarder	Circ	oce	10.00	0,			Virginia
Rudland Emily	Head	WE	Gan	1876	24	w	0.0	New York
Clife many 19	ylead	WF	Oct	1852	47	M 17	1.1	Connecticus
Miner Fanny	sister		Mar					Connecticul
clife mira é	4 4		Oct					Connecticut
	1) aughter				, ,	•		
Secor Chauncey 7	Head	wm	1000	1844	55	m 4		New York
Secor Henrietta &	wife		Nov				3.2	New York
secor Frances	Daughter	WF	Scot	1847	2	` (		New York
secor Chauncey T	on	10 111	Fan	1899		3		New York
Fish & Bayard	13 in Law		Trely					New York
Gilhooly 12002	13.oarder			1843				Ireland
citational provi	1,70201-0540	W 17	********			•		X - Comme
Mrith OBenjamin	Head	12 101	May	1872	28	M 2		Wyoming
	wife	Wir	Nov	1871	28	m 2	2.2	rngland
13 enjamin may 13 enjamin Alice M	Daughter	WE	Aug	1898	- 1			Naw York
Benjamin Albert &	Son	Wes	April	1900	7			New York
Hased Charles	130 arder	W -	mar	1970	30	1		weden
Marcad Freels		20 00	- an	1981	14			
Marcel Enoch	130arder				40	-2		weden
Leviness samuel	130arder		may			.5		New York
mahoney Charles	130arder	44 141	April	190 (	1.3	.<		New York

Vonneylvanic	1 Pennkylvania			13 anker 4 13	•						
Ohio	Ohio	•		136116661 4 15	0	424	400	400	0		×
Ohio	onio					1100	404	460			
England	England	1000	15	maid		400	400	1100			
Ireland	Ireland	1885				400	404	400			
Treland		1880		waitress		400	400	400			
	Ireland	1894		Cook		420	1100	400			
treland	Tretand	1844	1	Laundress		400	riac	401			
maryland	maryland			Laborer		401	No	401	0	c	H
New York	New York					406	404	406			
maryland	New York			At Home		400	Has				
maryland	New York					No		No			
Ireland	Tretaid	1880	20	Farm Hand		No	No	1100	12		H
treland	Treland	1875	25			-	426				7.
plow York	New York			Laborer			406				u
				20 1/1							-
Vinginia	Virginia			farmer		400	400	444	0	C	H
Now York	New York					400					,
Vinginia	Now York					1 you	400				
Virquia	New York										
Virginia	Virginia			Laborer		No	No	401			
New York	New York					404	401	400	12	m	и
Connacticut	connecticut					404	401	406	٥	m	=
Connecticut	Connacticut					406	404				7
Connecticut	Connecticut					406	406	400			
How york	New York			Farmer					_	•	سع
New York	New York			, 30, 1.00		406	400	400	O	C	~
New York	New York					400	421	400			
New York	New York					NO		No			
New York	New York			cierk	9	No		No			
Treland	Treland	1864	36	General Girl	0	NO		Har			
New York	dew York			Farmer	0	_		1.3	.2		~
England	England	1894	6	Obs		1100			76	pr.	-
Wyoming	England					460	400	426			
Wyoming	England										
(wedan	weden	1894	1	Laborer				-1.0			
(weden	weden			Laborer		46.	401	No			
New York	New York	1899		Laborer		496	424	NO			
Treland	Ireland					400	400	406			
~ PULCONI	ZI-CUIVIU			At School	10	404	400	400			

## 20 Century Owner Since

1850 12 Mar.	George A. Willate		268	282
1953 31 Mar.	Lewis G. Morris		229	175
1858 2 April	James 1. McCabe	Adme.	7	256
1860 31 may	Charles Griffen		738	243
1864 1 April	Hiram King Benedict		571	319
1864 28 July	Oliver d. Hyatt	Will	94	324
1867 1 April	Peter M. Wobbs		654	14
1869 1 Feb.	Daniel Ti. Garth		703	200
1810 1 April	Lonathan M. Carpenter		750	155
1871 25 Kept.	Moseph C. Morrell	Adme	Joh.	101
1871 25 sept.	Mary Anna Morrell	Adme.	JAK.	101
1872 23 Aan.	Annie A Popham		924	420
1873 9 May	Laura Cornelia Crane		838	450
1818 3 May	to rephine wobbs		950	338
1879 3 Feb.	Jarah E. Dobbs		954	371
1880 1 7an.	13 enedict 7. Carpenter		974	87
1880 22 Dec.	Exther E., Johnson		988	190
1861 14 June	Micronder B. Crane	26	996	92
1882 31 Jan.	Nathalie Florence Reynal	will Y	295	484
1882 17 Feb.	George 13 mgess	will	43	491
1882 19 May	Many U. Fleming	will	94	323
1883 1 May	George 7. Willett		1025	404
1883 15 May	Cornelius 13. Fish		1016	167
1884 16 Feb	William Mercer		1039	357
1885 18 Sept.	Chauncey Tomplans Secor	Admir	357	1885
1885 28 Nov.	Theodore Schumacker		1072	230
1887 27 Sept.	Kate C.Morrell		1120	297
1889 5 Man.	Ida 13. Morrell		1155	29
1884 Oct.	Tames Lenox Popham	will	104	465
1884 Oct.	kliza M. Popham	will	109	465
1889 Oct.	G. Morris Popham	Will	109	465
1840 11 July	Welcome G. Hitchcock		1207	2 <del>88</del>
1840 12 Nov.	William E. Kelin Mary Esther Clift		1217	5
1891 26 Jan.	Gilbert W. Dobbs		1228	256
1891 14 Feb.	Frank G. (Wartwout		1260	414
1892 10 Mar.	Esthar C. Titus		1262	34
1842 7 April	Clarence W. Gaylor		1265	353
1892 7 April	Joshua M. Sprague		1266	143
1842 18 may	Marquerite £. Swarthout		1269	374
1892 1 .iuly	Henry H. 13. Angell		1276	408
1892 21 Aug.	Ida C. Angell		1295	442
1892 4 Oct.	Charles W. Dickel	Decree	136	1842
1892 4 Oct.	Charles W. Dickel, Tr.	Decree	136	1092
1892 4 Oct.	Bertha Dickel	10 ecree	136	1892
1892 4 oct.	Albert Dickel	Decree	136	1892
	Clara Dickel	Decree	136	1842
1892 17 Nov.	Sarah H. Purcer		1290	249
1892 9 Dec.	Edward D. Mc Cabe	Will	116	354
1893 17 May	Albert Lefurgy	Will	118	560
1893 17 May	Trace S. Lefurgy	will	418	560
1893 20 may	Houry W. Sackett		1315	144
1893 24 May	Lizzie 7. (ackett		1315	134
1893 28 June	Henry G. Auteurieth		1320	58
1894 25 Jan.	Frederick Van Wyck		1347	5
1894 27 Dec.	marie Obry		1378	409
1895 31 Oct.	Thomas Simpson		1412	151
1896 13 May	Francis M. Gunning		1430	109

```
1896 29 may Charles W. montgomery
                                                                  1429
                                                                         381
1896 26 (ept.
                                                                  1438
                                                                         414
                John H. Ross
1897 30 June
                                                                         140
                                                                  1464
                 Eleanor M. Ford
1897
     19 July
                   William W. Heaton
                                                                  1465
                                                                         205
                                                            Mind 320
1891 22 Dec.
                     Emily Ogden Butler
                                                                         336
1849
     11 April
                      Susanna Tulia Brambach
                                                                  1495
                                                                         224
1898
     11 April
                                                                  1493
                        Ernst L. Brambach
                                                                         227
1898 16 June
                         James G. Cannon
                                                                  1493
                                                                         298
1898 16 June
                           Warner Van Norden
                                                                  1493
                                                                         298
1898 16 June
                             Edmund C. Converse
                                                                  1443
                                                                         298
         .Tune
1898 16
                              Clara F. Hitchcock
                                                                  1493
                                                                         380
1898 28 Oct.
                                13 radford 12 hodes
                                                                  1502
                                                                         274
1898 10 NOV.
                                  Thomas L. Watt
                                                                  1503
                                                                         408
1898 19 NOV.
                                   mary G. Pinkney
                                                                  1507
                                                                         303
1899
     .5 April
                                     Henry 10. Brewster
                                                                         1.53
                                                                  1516
1899 20 April
                                       Nathan A. Cushman
                                                                  1518
                                                                         176
1899 15 dug.
                                     Sarah M. Johnson
                                                                         239
                                                                  1526
1899 15 dug-
                                  Phebe i Peterson
William H. Sage
                                                                  1526
                                                                         242
1900
      1 June
                                                                  1552
                                                                         ITT
1900 22 June
                                John Carstensen
                                                                  1555
                                                                         475
1900 22 June
                                                                         415
                              Adele 7. Carstensen
                                                                  1555
1901 23 feb.
                             Thomas F. Burgess
                                                            Mill
                                                                  138
                                                                         136
      2 .Tules
1901
                           Nathaniel C. Reynal
                                                                  1595
                                                                         47.3
      2 July
1901
                         Eugene S. Reynal
                                                                  1585
                                                                         475
1901 22 Oct.
                                                                  1.59.5
                        Grace Simpson
                                                                         236
1901 13 Noo.
                      Robert Treupel
                                                                  1599
                                                                          23
1901 13 Nov.
                    Antonia Treupel
                                                                          23
                                                                 1599
1902 30 July
                                                                 1622
                                                                         230
                   Henry Otto
1902 10 Oct.
                 Gerard fountain
                                                                  1623
                                                                         413
1902 25 Not
                William W. Orr
                                                                          48
                                                                  1634
1902 25 Nov.
                                                                 1635
              William C. White
                                                                         139
1403
      2 Tracky
                Stephen L. Angell
                                                                 1656
                                                                         369
1904 14 Dec.
                 Elixabeth Caldwell Fountain
                                                                  1694
                                                                         171
1905 20 April
                   Martha Emma Lelurgy
                                                                 1704
                                                                         331
1905
     .s Sept.
                    Harry S. Ford
                                                                 1718
                                                                         493
1905 23 Oct.
                      S. Bayard Fish
                                                                 1727
                                                                          .32
1906 28 June
                        iosephine Valentine Winslow
                                                                          87
                                                                  1762
      1 Oct.
1906
                                                                         327
                         Samuel M. Farvis
                                                                  1774
                           Jennie E. Wunn
1906 20 Oct.
                                                                  1776
                                                                         282
1906 24 Nov.
                             Albert V. Donellan
                                                                  1777
                                                                         444
1907 25 Mar.
                              Lawrence Dunham
                                                                  1797
                                                                          67
1907 10 June
                                William T. 13 reweter
                                                                  1806
                                                                         306
1907 23 July
                                  Theodora Platt
                                                                  1831
                                                                         112
1907 23 Oct.
                                   cames 13 rite
                                                                 1822
                                                                         120
                                  Sarah marlette Bonilace
1908 10 July
                                                                 1844
                                                                         257
     2 June
                                George A. Harwood
1909
                                                                 1874
                                                                         398
1909 21 June
                              H. Rush Wilson
                                                                  1953
                                                                         466
1909 17 July
                             Laura C. 13urgess
                                                                  1881
                                                                         438
                           Tulius O. Lange
1909 AO Sept.
                                                                  1888
                                                                         239
     7 Oct.
1909
                         Philip W. Russell
                                                                  1890
                                                                          12
1910 23 Mar.
                        John W. Dickinson
                                                                  1908
                                                                         49.5
     29 April
1910
                      Tokeph 13. Tooker
                                                                  1411
                                                                         24.3
1910 14 May
                                                                  1913
                                                                         300
                     Herbert Conrad Lakin
1411
    24 feb.
                                                                         123
                   Chester A. Dobbs
                                                                  1942
1911
     17 April
                                                                  1448
                                                                         198
                 Edwin C. Ducenbury
1912 29 feb.
                Fred A. Flagg
                                                                  1979
                                                                         37
1912 29 feb.
              Finily 12. Flagg
                                                                  1979
                                                                         37
      6 April
                                                                          44
1912
                florence H. Bethell
                                                                  1984
1912 13 Sept.
                 1º liny W. Williamson
                                                                         103
                                                                 2567
1913 30 June
                                                                         484
                  Harry M. Lydenberg
                                                                  2024
```

19 13 26 Aug.	Arthur F. Nebard		2032	48
1913 2 Sept.	Ollo A. Grassi		2033	337
1914 30 mar.	fred Lavis		2052	31
1914 4 May	George W. 130th		2052	331
1914 2 July	Thomas T. Harris		2057	407
1914 25 Nov.	leop o Farrell		2070	304
1915 1 ñeb.	diexander M. Crane		2011	2.5
1915 14 June	frank H. 13ethell		2084	344
1916 10 May	Diedrich Gristede		2115	284
1916 14 Oct.	Fred I. Hent		2131	91
1917 29 Mar.	Marie 13. Klung		2142	228
1917 11 duq-	, Margaret C. 13 orden		2152	318
1917 24 (ept.	13 wehard Dutcher		2164	119
1918 23 Feb.	Arthur 13 onijace		2167	129
1918 24 feb.	Gertnide K. Virnie		2192	16
1918 3 April	Orion K.Cheney		2169	.58
1918 12 April	Dixon Hyan fox		2167	410
1918 10 wec.	heorge wifield		2192	427
1914 11 Mar.	Frank Bannerman, Fr.		2188	285
idid ii mar	Mabelle 7. Bannerman		2188	285
1919 17 mar.	Chester 13. Van Tassel		2198	457
1919 24 June	George 13. Clifton		2204	97
1919 24 June	Marian A. Clision		2204	97
1919 12 Aug.	Otic I. Guerncey		2207	426
1919 1 MOV.	Robert E. Christie, Tr.		2224	6
1919 12 was	Arthur F. Wriscoll		2232	9.5
1919 12 1900.	thel 13.10 riccoll		2232	95
1920 28 Feb.	Clarence m. Davis		2240	218
1920 16 Mar.	William A. Hooley		2342	285
1920 30 April	Lora J. Kent		2252	474
1920 1 Tank	Walter K. Pleuthner		2269	231
1921 30 mar.	Alfred W. Haywood		2298	379
1921 25 April	Thomas Schoonmaker		2309	16
1921 25 April	Mortence B. Schoonmaker		2309	16
1922 25 July	Huntington C. Atwater Tames Innes		2377	357
1922 18 (ept.	Eva Costain		2388	170
	žnid Dutcker		2394	, , ,
1923 12 Jan.			2416	14
1923 24 Jan.	1. Spencer Scott		2416	14
1923 23 Feb.	Edna Minsinger (coll Ralph L'Underhill		2417	14
1923 23 Feb.	marion 1) - Underhill		2417	14
1923 9 Aug	Ai Jokon		3450	259
	wm. newey Loucks		2495	31
1924 21 April	Tiane m. Loucks		2 445	31
1924 10 may	manvel Whittemore		2498	372
1924 12 May	water 7. Collett		2496	297
1924 26 May	Caleb Myatt		2502	66
1924 4 sept.	Eliza H.Fleming	Will	94	323
1924 4 Sept.	Grace S. Fleming	Will	94	323
1924 9 Sept.	mary f. Opp	Will	44	323
1924 9 Sept	Walter 1. Fleming	Will	94	323
1925   April	Grace H. Williams		2555	450
1925 27 Aug	John 13. Mapes		2664	67
1925 14 (Cpt.	Tuomas Trick		2603	329
1925 18 1ept.	Emeit Costain		2603	331
1925 18 (cept.	Emily S. Costain		2603	331
1925 19 sept.	12 orothea W. Willard		2606	387
1925 11 Nov.	Susan Farwell Bennett		2670	439
1915 19 NOV	Harrison M. Robertson		2621	374
1926 17 mar.	Henry Szaniawski		2656	91

1926 7 June	Walter Hull Aldridge	2671	365
1926 4 sept.	John Thier	2698	461
1926 4 Sept.	Lillian 10. Thier	2698	461
1926 15 Kept	Nohn A.Krout	2103	6.3
1926 22 Sept.	Elizabeth Bingham Hellman	2707	272
1927 23 April	Genevieve 7. McClelland klviro 18. Hyatt	2714	1.76
1927 31 May	mary 13. T. Andrews	2765	473
1427 27 Sept.	Gaius W. Merwin	2796	330
1427 22 Oct.	Harold U.13ennett	2906	86
1927 5 Nov.	Catherine 13.12ankin	2812	4
1927 22 Dec.	Arthur S. Meyer	2866	256
1928 5 Fan.	12 usell stiles	2819	440
1928 2 Mar.	John M. C. Templeton	2932	493
1428 2 mar.	Sydney F. Templeton,	28.32	48,3
1428 27 mar.	nohn 19. Me Caw	2840	119
1428 27 Mar.	porothy Ann Mc Caw	2840	119
1928 29 Mar.	Klizabeth O, Carrett	2840	174
1428 3 April	reter f. Muryhy	2839	422
1928 3 April	Lillian k.murphy	2839	358
1928 6 April 1928 12 July	Charles A. Vilas Halph mcClelland	2866	408
1928 27 July	žva Hilk katiman	2877	180
1428 8 Aug.	Alfred I. Warren	287.3	344
1428 10 Oct.	Richard M. Lederer	2891	172
1928 30 Oct.	Samuel E. Warby, Sir.	2895	495
1929 10 San.	Ralph E. Pickett	2909	378
1929 22 Jan.	Lindsay M. Goodeve	2912	425
1929 22 Jan.	Lillian Grant Goodeve	2412	42.5
1929 28 Jan.	Willard Winclow	2918	24
1929 1 Aug	Rudolf 19. 13 erle	2962	278
1929 1 Aug	12eq 13erle	2962	218
1924 6 Aug	A. Watson Mc Dowell	2962	349
1929 30 Aug	12obert M. Trich William F. İrich	2975	44
1929 5 Oct.	Holand Franklin Elliman	2977	381
1930 19 April	William F. Mc Dermott	3056	410
1430 27 Aug	cieveland k. Van Wert	3071	399
1931 17 Feb.	Malcolm 1'irnie	3071	399
1931 6 July	Vernon G. Smith	3161	29
1931 6 July	Anna Y. Smith	3161	29
1431 12 NOV.	pella Langan	3215	450
1932 1 April	Henry Block	3226	448
14.72 1 April	Sylvia 12.13 toch	3226	448
1933 4 may	Carrie wikon maxwell EMc Dowell	3334	484
1433 1 Sept 1433 7 Oct.	G. Herbert me Cracken	3342	129
1933 7 Oct.	Helen 16. me Cracken	3342	129
1934 2 7am.	Juliette f. Wachiman	3354	392
1934 24 May	Folin K. Starkweather	3377	119
1934 24 May	13 lanche M. Starkweather	3377	205
1934 8 Oct.	7. Lester Van Name	HOHE	492
1934 7 10cc.	margaret, S. Kingsbury	3413	209
1935 4 April	Harvey 13. Carter	3434	.56
1935 8 NOV.	Lawrence Ottinger	3477	30
1935 21 1966.	Warner W. Kent	3486	293
1936 2 Mar.	Laura Caddell Ingalk	3502	267
1936 27 Mar.	11.13each Carpenter	3534	264
	Margaret A. william	3540	231
1936 19 Sept.	Alfred H. Phillips Marion M. Phillips	3540	233
المراجع الماء الماء الماء	The state of the s	3.2.4.	

1936 21 Sept.	Gilbert C. Lamb	3540	233
1436 21 sept.	margaret K. Lamb	3542	232
1436 30 Sept.	Emil Schwarzhaupt	3551	304
1936 14 Oct.	Bracebridge H. Young	3566	430
1937 25 Jan.	roceph A. Nickerson		-
1937 5 page	wonald L. Wobbil	3574	163
1937 5 Mar.	Virginia Thurlow Bobbie	3574	163
1937 13 mail	C. F. Heitmann	3591	14
1937 21 July	George W. Cornell	3608	453
1937 9 Aug-	nocaph 12. Faindel	.7611	490
1937 10 May	Hoy kllinghouse	3612	216
1938 28 Mas.	Thomas J. Gragan	3717	254
1938 28 Nos.	Mary 12. Grogan	3717	254
1934 10 Feb.	Harriette Krantz	37.32	100
1939 6 April	Charles 5. Hoff	. 742	479
1929 6 April	Virginia A. Hoff	. 8:6	221
1939 17 April	Harry & Humphreys, in	3748	148
1939 17 April	myrtle 12. Humphreys	3748	148
1939 12 Sept.	Sidney B. silleck	3779	263
1939 12 Sept.	maude 13. Silleck	3779	263
1939 13 12ec.	d. Chauncey Newlin	3799	290
1940 3 Jan.	Willie f. Knighton	3808	369
1940 3 Jam.	Isabel 13. Knighton	3808	369
1940 11 April	Gertrude 12. Surey	3825	11.5
1940 12 July	Harry Winston	3844	129
1940 13 July	Burnham Linney	3845	238
19 NO 20 Aug-	Oliver A. Kingsbury	3857	295
1940 23 Sept.	Henry N. Longley	3862	387
1940 10 Oct.	Horman O. Wynkoop	3865	415
1940 10 Oct.	Nan 12. Wynkoop	7865	415
1940 31 1946.	Addison H. Wilson	3882	276
1941 2 .Tan.	Ralph & Carpenter	3983	332
1941 2 Tan.	Cynthia 12. Carpenter	3883	332
1941 21 Jan.	Willard 1? Scott	3888	464
1941 29 mar.	Charles A. Perera	3905	407
1941 5 May	Ora de Lima	3910	103
1941 15 May	John K. Herrmann	3923	81
1941 15 May	John E. Mumper	3939	46
1941 10 Sept.	Robert S. Gordon	3944	114
1941 20 16pt.	many tione muniper	3948	432
1941 1 13ec.	Walter f. Fogo	3974	90
1941 1 1200.	Katherine C. fogg	3974	90
1442 26 feb.	Maurice Silverstone	3984	150
1942 1 may	Toseph A. Tordan	1997	162
1942 1 May	vorothy H. Tordan	3997	142
1942 27 June	Kobart N. Mackett	4004	460
1942 27 June	"ane W. Hackett	4009	460
1942 17 Aug.	martha f. Sudaka	4020	226
1942 21 (ept.	Frank Veith	4026	220
1943 10 ieb.	Tobias Seem	4049	376
1943 5 May	Wilhelm Weinberg	4064	162
1943 8 Sept.	Harris L. Wolford	4092	316
1943 8 Sept.	Estelle G. Wolford	4092	316
1943 13 Sept.	Norman Weil	4099	132
1943 30 Oct.	H. Palmer Starner	4108	_
1943 30 Oct.	Alice V. Starner	4108	62
1943 B Nov.	Paul H. Lang	4108	261
1943 8 Nov.	Anne recheux Lang	4108	
	W. Paul Allen	4129	261
1944 7 feb.	mortimer Rothschild		191
1944 T Mar.		4173	417
1944 7 Mar.	Amelie (. Rothschild	H133	417

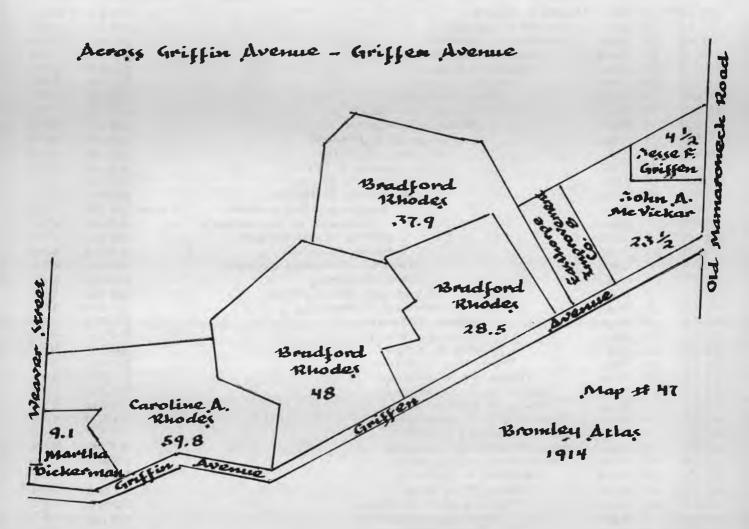
1944 15 April	Priscilla Wallace Schuttler	4154	387
1944 20 June	Louis C. Lustenberger	4167	143
1944 31 Aug.	Helge S. Johnson	4186	18
1944 20 Oct.	moud H. Harvey	4202	493
1945 18 Jan.	Henry A. Lockwood	4243	252
1945 18 Jan.	Blanche M. Lockwood	4343	252
1945 1 Feb.	irwin Rankin	4233	401
1945 19 feb.	borothy liversione	4233	109
1945 26 Mar.	Philip L. Carret	4238	109
1945 9 April	Wellman E. Roys	4248	12
1945 15 May	Arthur ". Etzel	M253	3.5
1945 15 May	Alice v. Errel	4253	35
1945 22 May	Gaston S. Sudaka	H255	228
११मंद्र ११ जन्म	Donald I. Ball	4276	293
1945 19 July	Virginia Arnold Ball	4276	29.7
1945 29 Oct.	4. 19ean Hildebrandt	4309	225
	18uth 13. Hildebrandt 13arbara S. Marks	43.36	406
1946 24 Fam.	Richard L. Kops	4340	109
1946 28 5 an.	Llinor M. Kops	4340	104
1946 1 may	vercy L. Smith	4402	236
1946 2 May	Clifford G. Dalzell	4378	3 93
1946 2 May	Carol S. Walzell	4378	393
1946 28 Tune	Cornelius 13. Hoss	4405	327
1946 1 Tuly	Hugh Heathley Wilson	4406	101
1946 1 July	Katherine 13. Wilson	4406	101
1946 26 July	Howard Husk	4418	275
1946 26 July	Gladys H. Rusk	4418	275
1946 9 Sept.	(amuel Huboff	4433	405
1946 9 Sept.	tlizabeth E. Duboff	4433	405
1946- 11 12ec.	mewille K. Gill	4472	427
1946 11 Dec.	Evangeline C. Gill	4472	427
1946 13 Dec.	Archibald 13. Shaw	4424	175
1947 B .ian.	Max Schling, 3r.	4463	85
1947 8 Jan.	norothy 7. Schling	4483	8.5
1941 31 3am.	idward Ingalls	4489	240
1947 14 April	Susanne Gay Linville	4508	MOB
1947 24 June	Frank MacGregor Smith	4533	346
1947 24 June	frieda 130es Smith	45.3.4	346
1947 15 July	Hugh murray Savage	4538	47
1947 15 July	porotky peli savage fronklin tendon	45.38	97
1947 8 (ept.	Stephen Habbe	MESS	308
1947 15 Sept.	Karla C.Habbe	4563	316
1947 15 Sept.	Alan 12. Cartoun	4562	316
1947 26 (ept.	Anne C. Cartoun	4562	280
	Walter L. Kidd	4583	258
1947 18 dos.	Hanny E. Vocs	4604	420
1948 3 Feb.	florence d. voss	4604	420
1948 4 Feb.	Robert A. Stromberg	4605	242
1948 4 400.	Lvelyn 13. Stramberg	4605	242
1948 12 July	George i.13uckbee	4633	121
1948 12 July	Ruth 12. 13uckbee	4633	121
1948 29 July	Thomas 12. Callery	4660	472
1948 29 744	Tean G. Callery	4660	472
1948 21 Sept.	Eleanor d. Finney	4675	292
1948 24 Oct.	Clement G.1°etercon	4688	155
1948 29 Oct.	Doris L. Peterson	4688	155
1948 30 Dec.	George 11. Baylies	4707	117
1948 30 Dec.	i. Ochoru Baylier	4707	117
1948 31 Dec.	Morris Wantz	4706	64

1949 27 Jan.	Willard 13. wean	4714	271
1949 16 THE	Robert E. Delany	4354	127
1949 16 june	Francis I. Velany	4254	127
1949 25 Oct.	Albert F. Cabral	4798	180
1949 25 Oct.	Kathryn C. Cabral	4798	180
1944 18 Oct.	William Sheldon	4796	495
1949 18 Oct.	Louise Sheldon	4796	495
1949 30 Mov.	Gibcon M. Allen	4805	388
1949 6 1000.	imil Bavidson	4807	271
1949 6 1086	mildred Davidson	4807	271
1950 5 jan.	Richard M. Lederer, ar.	4816	392
1950 5 7am.	Carol G. Lederer	4816	392
1950 15 May	John K. Turcott	48.55	461
1950 15 May	Thyrza S. Turcott	4855	461
1950 28 Tune	Charles W. Beane	4873	206
1950 30 June	Genera Van A.Follett	4891	299
1950 21 (ept	ioku 13. Dwand	4907	151
1950 21 (ept.	10 rolly M. Wurand	4901	151
1950 5 Oct.	George M. Szabad	4415	147
1950 5 Oct.	Shirley M. Szabad	4915	147
	Lloyd Living Isler	4915	429
		4415	428
	Sylvia Isler 120bert Sutherland	4916	119
		4916	119
	Annie Sutherland	4931	355
	y. Thomas Me Grath margaret Cahill Mc Grath	4931	355
1950 30 Nov.		4961	362
1951 14 mar	Lloyd Griffin	5001	427
1951 6 Tuly	Henry L. Ugherta II	5037	109
1951 16 Oct.	Rosemary L. Kukhnan	5045	461
1951 21 Nov.	Borothy E. Kukiman	5105	
1952 11 June	Stanley Newhouse	5105	279
1952 11 June	rda L. Newhouse	6139	279
1952 25 Jept.	tart L. Wibble	5157	3.5
1952 17 NOV	George W. Huldrum	-	121
1952 17 Nov.	Marye Gordon Huldrum	5157	121
1953 9 Jan.	Sidney 13. Silleck, 7.	5172	444
1953 10 Jan.	Frank M. Gordon	5174	271
1953 10 Tan.	Dorothy 13. Gordon	5174	271
1953 5 mar.	Edwin A. de Lima	5280	381
1953 8 June	wean 12mk	5212	493
1953 8 June	Vinginia F. Prusk	5218	49.
1953 25 June	margaret A. Karau	5227	242
1953 29 Aug	Alvin V. Robert	5254	52
1953 29 Bug	Norma R. Roberts	525H	52
1953 2 Nov.	Winston Bradshaw	5270	214
1954 1 mac	rolu P. Ware	5306	.365
1954 1 mac	many 13. ware	5306	365
1954 11 Man	myron m. Zizzanua	5328	352
1954 11 May	Leona M. Zizzamia	5328	352
1954 14 may	Edgar S. Preston	5329	108
1954 14 May	marion G.Preston	5329	108
1954 14 May	Robert A. Furey	5331	253
1954 14 May	iessie L. furey	5331	253
1954 24 June	Dudley Kirk	5351	403
1954 24 June	12uth Louise Kirk	5351	403
1954 2 Tuly	John 7. Hodges	5351	399
1954 2 Tuly	Anne Christia Hodges	5351	399
1954 9 744	Judson G. Therrill	5350	274
1954 9 , 144	Gillian M. Sherrill	5350	274
1954 17 Tuly	Vivian L. Kidd	5354	322
			•

					• • • •
19.54		" seely	12 radjord Clark	53.55	286
		To called	Claire 1'help: Clark Venny L. Sondheim	53 55	286
		Tully	Gloria (. (ondheim	5359	271
		July	Sayre I. Ross	5370	4
1954		tept.	Harriet Hoss	5370	4
1954	2	sept.	Ralph H. Dunas	4389	58
1954			Tulia K. Dumas	5389	.58
1454		Oct,	zulia 13. fee	5434	464
		Mar.	Gordon C.Inskeep	5453	20
1955		May	Cora G. Inskeep	5453	20
1955	_	May	Du Pin Cayce	SHEM	265
19.55		May	Mary E. Cayce	SUSU	26.5
1955		Truly	Robert I. Hume	5484	20
1955			Marion W. Mayer Wil		1955
1955		duq-	1804 C. (wingle	5521	359
1955		Oct.	Diane C. Swingle	5521	354
1955	-	19ec.	Somande V. Carnavale	€ 5.36	326
1955	14		Either (Carnavale	5536	326
1956	-	Jan.	William 1? Wallas	6549	39
	_	Jan.	Estelle L. Vallas	5549	39
		June	Laurence Gomme	5.591	160
1956			Florence Cornell Gomme	5591	160
1956	B	Tune	Alfred Rowe Clark	5592	50
1956	20		Samuel L. Feder	5617	263
1956	20		marie V. feder	5617	263
1956		Aug.	Lowell Famer Tooley	5617	470
1956		Aug.	marceil Louise Tooley	5617	470
1956	.30	Nov.	Grady E. Tensen	5652	487
1456	30	Nov.	mary wilber Tensen	1652	487
1957	15	Feb.	Kohert Abramson	5675	69
1957	15	Fch.	Hilda Abramson	5675	69
1957		May	Lewis M. Krohn	5701	392
1957		inne	Paul H. Mottage	5709	91
		"una	Kuth L. Nottage	K709	83
1957		Aug.	Helen Clark Severinghaus	5737	322
1957		Sept.	meyer Kabban	5745	322
1957	14	Sept.	Lucille Chitman Rabban	5760	344
1957		Oct.	Stephen 13. Wilson	5760	,
1957			welca W. Wilson	5755	362
14.57		Oct.	Kenneth K. Uyeda	57.55	362
1457			Nora S. Uyeda Henry 12. Webel	5757	220
1957	0	Mov.	Georgianna L. Webel	5757	220
1957			Hobert V. Fisher	5764	N2
1957		April	Lizabeth T. Kuhlman	5744	235
1958		June	Hobert H. Cox	5814	ME
1958		Tune	130ra M. Cox	5814	47
1959		mar.	Charles L. Schultz	5889	382
		May	kloise 13. vibble	5007	120
		May	John K. Neill	5412	411
1959		May	Mary 13. Neill	5412	411
1959	19	June	Henry C. Otto, Tr.	5920	434
1959	19	Tuna	ilizabeth v. Otto	5920	434
		Sully	Emanuel Gerard	5932	125
1959		Touly	Judith Gerard	5932	125
1959		Aug	John Mc Knight	5939	146
1959		Aug	Cornelia Mc Knight	5939	146
1959	27	dug.	13aprie Mabie	5942	158
1959	21	Aug.	Gloria Mabie	5942	258
			•		

1959	30 sept	Robert Kampton III	5955	2.34
1959	30 lept.	Harriet 12. Hampton	5955	239
1959	8 Oct.	Alan Schulman	3455	446
19 4 9	8 Oct.	Sophie B. Schulman	इवाइट	446
1959	18 Oct.	13 oine 7. Tohnson	5457	47.5
1959	18 oct.	Barbara C. Johnson	5957	475
1959	e das.	Irwin 13. Crosman	696.9	490
1959	5 Nov.	Ailden Crosman	5969	490
19.59	13 NOV.	John V. Torpici	5967	368
1959	13 Hos	avelyn 13. Torrice	596Y	368
1960	1 pear	Gardiner Angell	6015	151
1960	1 Mar.	Helen H. Angell	6015	151
1960	17 Mar.	rederick d. Yonkman	5997	312
1960	22 rune	Paul W. Knaplund	6022	189
1960	24 June	Roderick C. Richards	6031	92
1960	10 Aug.	William H. Sullivan	6071	258
1960	10 Aug.	Adele Woodhouse Sullivan	6071	258
1960	6 13ec.	idwin C. Weinraub	6070	384
1960	6 19ec.	Elixabeth H. Weinraub	6070	389
1961	1.5 mar.	Henry Block, Fr.	6092	122
1961	15 mar	Flean in 13 lock	6092	122
1961	28 Aug.	Clarence Russell Shoemaker	6137	486
1961	28 Aug.	Edith Elizabeth (houmaker	6137	486
1961	27 vec.	Shirley Krohn	6172	188
1962	8 may	Theodore Cherbuliez	6204	248
1962	8 May	Susan Cherbuliez	6204	248
1962	19 june	Sigmund +. 13ajak	6236	445
1962	19 june	19 orothy Bajak	6236	445
1962	30 Nov.	Stanley in Onloff	6261	148
1962	30 Nov.	13 evenly Orloss	6261	148
1963	30 Aug.	Bonald Saunders Otto	6335	457
1963	30 Aug.	Ann M. Olto	633.5	457
1963	30 (ept.	Claire 12. Kingsbury	6343	332
1963	30 Oct.	Clark H. Williams	6353	332
1963	30 Oct.	Adele 11. Williams	6353	332
1964	7 feb.	rohn menke	6182	6.2
1964	Treb.	13 ety, menke	6182	5,3
1964	21 April	ioseph m. vel Gaudio	6396	9
1964	21 April	Anne H. 13el Gaudio	6396	9
1964	14 May	iackson 13. 13 rowning	6402	230
1964	14 May	Armanda C. 13 rowning	6402	230
1964	1 19ec.	Leonard C.R. Langer	6466	94
1964	•	Nancy 13. Langer	6466	94
1464	30 Dec.	Robert 13. Nemerall	6419	239
1965		13 etty Nemeroff	6479	239
1965	14 May	Llizabeth Helmer Nickerson Alexander C. Burgess	6476	82
1965	14 July	Cont of Manual Control	6506	26
1965	13 Aug.	Carl H. Vjorzheimer III Sames Cardinal	6525	394
1965	13 Aug.	Sheila Ann Cardinal	6536	
1965	23 May	Kenmone Jobbind	6536	499
1967	15 June	idwin J. Curran	67.06	
1967	15 June	Barbara Shay Curran	6711	370
1467	16 7une	13ernard Albert	6711	370
1967	16 une	1seue Albert	6711	372 372
1967	15 Aug.	Anthony f. Lazzara	6726	
1967	15 Aug.	urxula C.Lazzara	6726	30
1967	13 dos.	Gail L. Smith	6746	341
1968	2 Feb.	13 unton M. Fendelman	6761	223
1968	2 feb.	Helaine W. Fendelman	6761	_
		,	- ( - )	223

```
Marold Haids
1968
        2 Feb.
                                                                    0761
                                                                            455
                 Elaine K. Haidt
                                                                    6761
        2 Feb.
                                                                             455
1968
                   Hubert ... Horan
                                                                     6791
                                                                             170
1968
       24 June
                                                                             170
1968
       24 June
                    many Ellen Horan
                                                                    6741
1968
       24 June
                                                                             454
                      Robert Islan
                                                                     7559
                       Nancy L. Kear
                                                                             454
       24
          aune
1968
                                                                     7559
                                                                             141
1968
                         Ches Gould
                                                                     6805
          Sept.
                                                                             141
1968
                           Diana L. Gould
                                                                     6805
          Sept.
                                                                             458
          Sept.
1968
                             David S. Alcome
                                                                     6805
1968
                              Winifred L. Alcorn
                                                                             458
        4 Sept
                                                                     6805
       30 Oct.
                                William . Soter
                                                                     6818
                                                                             429
1968
       30 Oct.
                                 Margaret S. Soter
                                                                             429
                                                                     6818
1968
       18 fels.
                                   Borah ... White
                                                                     6840
                                                                             152
1464
                                    maring B. White
                                                                     6840
                                                                             152
1964
       18 Feb.
                                       Allison C. Eckerman
                                                              Adme: 1942
                                                                             123
1969
       13
          Mar.
          Bessel.
                                                                     6866
                                                                             142
1969
                                         Robert G. Matthews
        5
                                       mary 13. Matthews
                                                                     6866
                                                                            142
          Truck.
969
                                     Gladys 13 ushin
                                                                     6864
                                                                             639
1969
       25 june
                                   Harold Haliday Costain
1969
          1986.
                                                                     6900
                                                                             139
                                  Tiomes A. Arey
        7 pec.
1970
                                                                     6962
                                                                            713
                                Elizabeth Ann Aren
1970
        7 Dec.
                                                                     6962
                                                                             713
                              Laurence f. Donino
                                                                     6987
1971
                                                                             292
          May
                            Ruth T. Doning
                                                                     6487
                                                                             292
1971
          May
                           Thomas Sobol
       24
                                                                     1015
                                                                             437
1971
          Sept
                         maria A. Kobol
                                                                            437
                                                                     7015
1971
       24 Sept
       16 Feb.
                        Borothy L. Allen
                                                                     7041
                                                                             667
1973
                                                                    7135
                      John M. Williams
                                                                             224
1973
       26 Mar.
                                                                             224
                    Carol Ann Williams
                                                                    7135
       26 Mar.
1973
                                                                            434
                   James & Holland
                                                                    7150
       21 Aug.
1973
                                                                            434
                 Timmie C.13. Holland
                                                                    7150
       21 Aug.
1973
                                                                    7170
                                                                            759
        3 May thot fremont . Smith
1973
        3 May
                                                                             759
                                                                    7170
                 Leda Fremont - Smith
1973
                   Robert 12. Kingsbury
                                                                    7202
                                                                             134
       18 June
1974
                                                                    1270
                                                                             181
                    Howard I. Buchin
19 75
       24 June
                      Hahn Key Kim
                                                                    7289
                                                                             709
       24 Sept.
1975
                                                                             709
                       Young .. Choi . Him
       29 Sept.
1975
                                                                    7289
                                                                             133
                         Andrew Milano
                                                                    7316
1976
          Mar
         'Mar:
                           Toan Milano
                                                                    7316
                                                                             133
1976
       8 10cc.
                                                                    7368
                                                                            422
1976
                            Limice Beyeredory
                                                                    7409
                                                                             183
       23 Tune
                              Edward Schneiderneye
1977
                                                                    7409
                                                                            183
1977
       23 June
                                Ann M. Galvani
                                 Myon Taik Cho
                                                                    7425
                                                                            319
        7 Oct.
1977
                                   seung du Cho
                                                                    7425
                                                                            329
        7 Oct
1977
         Mar
                                     Frank T. Cicero
                                                                     7456
                                                                             523
1978
       13
                                       JOANN M. CICERO
       13 Mar.
                                                                     7456
                                                                             523
1978
                                     nudley 1. Doernberg, ir.
                                                                     7512
                                                                             200
1978
       31 Oct.
                                   Nanette L. Doernberg
       31 Oct.
                                                                     7512
                                                                             200
1978
                                  William A. Certilman
                                                                    7524
                                                                             761
       14 Dec.
1978
                                Nancy I. Certilman
                                                                    7524
                                                                            761
       14 Dec.
1978
                              Peter Schweich
                                                                    7593
                                                                             133
       16
         Oct.
1979
                                                                             133
       16
                            Glenn Askin Schweich
                                                                    7593
          Oct.
19 79
                           AudreyTopping
                                                                    7616
                                                                             635
1980
       21 Jans
                                                                     7637
                         Louis C. Golme
                                                                             794
1980
       12 June
                                                                             794
                        Linda C. Golm
1980
       12 June
                                                                             339
                                                                    7689
                      Hickard C. Veith
       24 Dec.
1480
                                                                             339
                                                                    7680
                    Frank J. Veith
1980
       29 Dec.
                                                                    7680
                                                                             339
                  Margaret ?. Veith
       29 Dec.
1980
                                                                            339
                 Katherine K. Veith
                                                                    7680
       29 Dec.
1480
                                                                             165
                                                                    7729
               Georghe Lonescu
       30 Sept.
1981
                                                                    7729
                                                                            165
       30 sept
1981
                 macrine Toneccu
```



Throughout the beginning years of the 20 Century all Scardale land along the bound line marked by Griffen Avenue and the adjoining plots bordering Griffin Avenue belonged to 13 radford 12 hodes all except the far corners at Mamaroneck 18 oad and Weaver Street.

The parcel identified as Caroline A. Rhodes was bequeathed to Bradford Rhodes by his Wife Caroline A. Rhodes by her Will dated 12 August 1897 and signed 25 August 1897 three months before her death 24 November 1897.

202-300

File No. 878-1917

map 18 47 delineates the stretch in keeping with the lay-out of early farm land

Cornell Lands ~ Griffin Farms ~ Old 1º Lace ~ Banker Farm

		Tosiah Quimby	Richard Cornoll		cohn Cornell			stephen Comell	43:15: Annual of the Common of						William Cornell	William M. Stiller Gilbert C. Makied			Caroline A. Rhodes	Stadfold Min
					Joseph Guffin			Joseph Griffin	Foceph Griffin	Kobert Griffin					Noseph Griffin Nobrac. Griffin	Richard N.W. Gniffin	Charles L. Schufferdecker Charles 10. Shepard	Louisa Cahon	Bradford Rhodes	
		Hoisigian	John macfarling	Gohn Mc Farlin				Peter Me Farland John morrell Jane Morrell	THOU.	John Morrell					Daniel Griffen	Filiah S. Jompking	more deligen	Charles 19. Shepard	Bradford 12hodes	
	Francis Helson	Jonathan Milk William Barker						form Barker Edmund Ward	Abraham Banker		Benjamin Cornell	roceph W. romphone	John Morrell		John morrell Vaniel Griffen					
1700	0 0	W,	9	98	9	01	80	9	008.3.3	•	70	0 %	40	05,	9	01	80	G	000	

William M. Barnum 15 April 1902 : 100 23 553	Lauretta I.E. Nextlor 11 Mar. 1908 !, 100 23 553	, тови, А., те Viehar 1 Feb. 1909 ; 100 23 553	John A. Me Vickar 2019ec. 1909 ; 184 Myles. J. Fierney 30 June
charles Griffon and Wife hydia A. 38.2 acres 70.10 Griffon William H. Russell 26 Oct. 6. Aug. 1899 5 1 1 38 1901 5,2000 7 34	Gorhand 12.13 Lume 7 may 1908 1,4000 13	many w. Tyler 9. Jan. 1909 : 1 7.34	Easthorpe Improvement Company 30 June 1909 i 10 7 3
charles Griffon an 38.3 Jesse F. Griffon 26 Oct.	Amos M. Gover 28 14ar: 1906 \$ 1 158		
Charlet D. Shepand 13 Sept. 1883 5 474 3161			

934

Francis 13ucoudray 27 Aug. 1919 \$ 100 31 811

Nineseenth Ward Realty Company

Affidavit
of
Charles Griffen

24 Mar: 1908 15 feb.

1909 12ecorded The Deposition regards
the right of way mentioned in Deed
given to William M. Barnum
by Charles Griffen.

"CHARLES GRIFFEN, being duly sworn deposes and says that he is the son of Daniel Griffen, the grantor mentioned in the deed --- in liber 738 of deeds page 243, and is the grantee mentioned in said deed, which said deed conveyed parcel designated "A"

that deponent was heretofore also the owner of parcel "13" ... which said parcel was originally owned by deponent's father aforesaid and was conveyed by the deponent as one of the executors of his father's last Will and Testament in the year 1878 to one Elijah S. Tompkins ... and in the same year was conveyed to the deponent by said Tompkins

--- 10 eponent further states that parcel "13" composes the whole of the "Old 1"lace" mentioned in the deed given his father 10 aniel Griffen

That a certain right of way --- was located and ran along the extreme southwesterly side of said parcel "A" from Griffen Avenue to the land of Archer.

At the present time it runs along the extreme southwesterly side of "A Prime" a portion of Parcel "A" which was conveyed by deponent to William H. Russell --- in the year 1898 and is immediately adjacent to the land now of 13 radford 12 hodes designated --- as parcel "C" which said parcel was formerly owned by --Toseph Griffon "1862.430

## Repeated Mention of Harrist Latten

The map of scaredale, Plate 20, in the Atlas of Westchester County, New York published in 1901 by George W and Walter, S. 13 romley registers changed owners of those small parcels of land lying along the far end of Saxon Woods Road. Names inscribed at the beginning of the 20 Century read Robert Purdy Estate, Robert McCready, Harriet Latten,

The Bromley Atlant of 1910, Plate 7, Charte the stretch de property of Sarah M. Tohuson, Esther F. Tohuson, Phebe Peterson and Tohuson.

For nigh unto a century the name of Marriet Latten persists, perpetuated in Land Records. Descriptions of her one time bound acre repeat, repeat her name as mentioned in the 1seed given in 1854.

Nobert McCready

wife Aques McCready

of North Castle

frederick K.Potter, Ar. Of Harrison

2 March 1881 \$525. One acre

989 - 295

mabel C. Johnson

formerly Mabel C.Potter one of the heir of Frederick Potter+ William Potter to

William P. Sellars Of Harrison

16 10ec. 1927 : 10. One acre

Clifford 7. Potter Administrator for Frederick Potter deceased William 1? Sellars of Greenkboro, N.C. 5 Fan. \$3,500. One acre 19.30 3000 - 357 William 1? Sollars + Wife Bertha W. Sellar of Greensboro, N.C. Peter J. Kaufman of white Plains 31 Jan. 100. One acre 1930 3003 - 488 Peter J. Kaufman of white Plains Sarah 13. Sollars cometimes 13ertha W. Sellars of Mainaroneck John H. Strong + Wife Eliza L. M. Strong of Larchmont 23 Jan. < 100. One acre 3566 - 367 John H. Kerong 4 Wife Ellen L.M. Strong of Larchmont William Mccreery Strong 176 Saxon Woods Road 2 Jan. 1940 \$ 1.00 1.158 dcres 3803 - 50

Deed copies original bounds and adds more particular description.

#### Release

10

New York State Tax Commission 23 March 1941

3937 - 315

This record is the last to carry the name of Harriet Latten in the description of bounds.

Florephina ( Strong

of Larchmont

I. Harlsert Case

176 Saxon Woods Road

11 March

1942 \$ 100.

3990 - 202

Will

Irving H. Case

of Searcdale

is march Letters of 10 May

> 1945 Administration 1978

File No. 1978 - 897

Internal Revenue Service

Irving Harbart Case

176 Saxon Woods Road

11 March Date of death

1975

7514 - 457

Paul Cace - Administrator treate of Irving H. Care

late of 176 faxon woods Road

1) avid S. Taubin

of scaredale

31 Oct.

1978 \$ 113.500.

Kuher E. Johnson Phobe Ji. Peterson Sarah M. Tohuson 15 Aug. 1899 (1.00 1526 - 239 1.092 acres Sarah M. Tohnson Phebe J. Peterson Tether E. Johnson 15 Aug. 1899 \$1.00 .7.32 acres 1526 - 241 Sarah M. Johnson Esther E. Johnson Phabe ... Veterson 15 Aug. 1899 (1.00 0.812 acres 1526 - 242 sarah m. Johnson kethark. Johnson Phabe i. Peterson 26 May 1900 \$1.00 1.042 acres 1568 - 156 same as 1526 - 239 Esther E. Johnson Sarah M. Johnson Phobe .. Peterson 2 June

.732 acres

sameas

1568 - 158

1526 - 241

\$1.00

939

1900

## Exther E. Johnson of scarsdale

to

Howard W. Tohnson
of scardale

24 Aug.

" 13 EGINNING at a point on the southarty side of the Saxon Wood Road where the same unitersected by the westerly line of land owned by 12 obert 71. Mohuson thence south 9° 15' oast 161.85 feet along the land of the said Robert J. Johnson so land of Hiram 13 enedict thence along land of Hiram 13 enedict north 85°00' west 28.86 feet to land of Merry Johnson thence along land of the said verry iohnson north 9° 15' west 153.59 fact to the southerly side of the Saxon's Wood 120ad to a cross marked on a fact stone of the stone wall along said highway north 78° 22'.30" east 28 feet to the point or place of beginning."

1851 - 100

120bart in Tohnson of Scarsdale

24 Aug.

" commencing at a point on the coutherly side of Saxon's Wood Road at a cross marked on the foot stone of the wall on said highway adjoining the easterly line of other land of the party of the first part thance running along other land of the party of the first part south 9°15'east 170.12 feet to the land of Hiram Benedict thence along land of Hiram Benedict north 85000 west 28.86 feet to land this day conveyed to Howard W. Tohuson thence along the land conveyed to Howard W. Tohnson north 9015' west 161.85 feet to the southerly side of said Saxon's Wood Road thence along the southerly side of said saxon's wood Road 18° 22' 30" west 28 feet to the point or place of beginning."

Noward W. Fohnson Widower

313 Saxons Woods Wood

10

Theodore Pitt

Mary 17itt

New York, New York

11 Leb.

1957 \$ 100.

5675-341

Theodore Pitt

formarty

313 Saxon Woods Road

now

12. D. # 1 West Grove, Pa.

40

Mary Vitt

313 Saxon Woods Road

12 Mart

1969 \$ 10.

6845-538

12 abert F. Fohnson. of 13 ridgeport, Conn.

to

Meredith Albert Tohnson + Wife Susie Tohnson of Scarrdale

9 Nov.

1922 \$ 10.

2399-328

Sucia Clark Tohncon

widow of

Meredith Albert Johnson

311 Saxon Woods 120ad

to

killian Marie Hill

of Stratford, Conn.

26 July

1978 : 10.

Esther E. Mohmon 307 Saxon Woods Road 10

Robert T. Mohmon
of 13 ridgeport, Conn.

25 Aug.

"13EGINNING at a point on the Southerly side of Saxtons Wood Road at the Northeast corner of the land now or formerly of larah m. Tohnson; running thence North Seventy - nine Degrees, forty minutes East (N. 79° 40'E.) Thirty-two (32) feet; thence running North Seventy Degrees, fifty-four Minutas Rast (N. 70° 54'E.) One Hundred Forty-three and Two. Tenths (143.2) feet; thence running fouth Twelve Degrees, Forty-four minutes East ((1.12044/ E.) Two Hundred fifteen and five Tenths (215.5) fact; thance running North righty-eight vegrees forty-four minutes West (N. 88° 44'W.) fifty-two and Three Touthe (52.3) feet; thence running North žighty-seven pegrees, Twenty-one minutes west (N. BT 0 21'W.) Ninety. one and (ix Tanth (91.6) feet; thence running North Righty-eight Dagrees, Žighteen Minuter Wort (N.88° 18'W.) Thirty-five and Five-Tenthy (35.5) feet; thence running North Twenty-one 13 egrees, Forty-four Minutes West (N. 210 44'W.) One hundred fifty-three and leven-Tenths (1.5.3.7) feet to the point or place of beginning.

Boing the same premises conveyed to Esther E. Johnson by Sarah M. Johnson and Phabe J. Peterson by deed bearing date the 15th day of August, 1899.

Excepting thereout and therefrom that portion of said premises described in two deeds one to Nobert 3. Johnson Liber 1851 - 102 the other to Howard W. Johnson Liber 1851 - 100 3939 - 467

```
Release
```

of Lien on Estate Tax of Robert T. Tohnson

12 are of death

10ecamber 11, 1949

3249- 329

Mosalyn W. Toomey

of Mount Vernon, N.Y. Administratoix of Grace Tohnson

10

Maudie C. 12 alcon

of White Plains

14 Aug.

1953 53000.

5249 - 330

Maudia C. Valton

of White Plains

10

mildred Thomas
of White 12 lains

31 Aug.

1453 4 10.

5249 - 254

mildred Thomas

of white Plaine

10

michael Luongo

of White Plains

2 April

1968 . 10.

6771- 17

Michael Luongo

of White Plains

10

Michael Luongo William Luongo

noseph Luongo

all of white Plains

2 April

1968 . 10.

Milliam Luongo
William Luongo
all of White Plains

Michael Luoygo
Of White Plains

31 May 1968 : 10.

6785 - T50

michael Luongo of White Plains

Tugane Thingar
of White Plains

1968 : 10.

6787 - 184

Rugene Retinger
of Riverdale, N. V.

Fan - Bul Construction Corp. of Scarsdale

20 Mais. 1977 \$ 10.

Another portion of the Robert Purdy Estate was conveyed as three separate parcels by

Emery E. Johnson George T. Johnson

> both of stowartstown York County, Pennsylvania

Charles Herbert Johnson

of white Plains

Everett E. Fohnson of Norrisville

13 altimore County, Maryland

10

Eugene Pataryon

of white Plains

1 July 10-A 1909 ( 1. Parcels 10-R

10 - C

"pieces and parcels of land allotted the parties of the first part hereto under partition action of Sarah M. Johnson against Esther E. Johnson, Phebe J. Peterson, Emery E. Johnson, Charles Herbert Johnson, George T. Johnson, Gertrude E. Ford "1898 - 72

Émery É. Johnson

of Stewartstown

York County, Pennsylvania

10

Eugene Peterson of White Plains

16 Oct.

909 . 1. Parcel 10.A

1898 - 71

Eugene Poterson.

+ Wife Julia A Paterson of White Plains

to

County of Westchester

6 3014

1926 \$480. 0.138 deres

#### Engene Pererson died 22 November 1934.

13eulah Peterson
George Peterson
Toseph Peterson
Oscar Peterson
13avid Peterson
Alfred Peterson
Elwood S. Peterson
Clementine Tackson
formerly Peterson

Julia Peterson

Widow of Eugene Peterson deceased residing Saxon Wood Boad, Scardale

17 wee. 12. A 19. 
3419 - 122

Julia A. Peterson

Widow of Eugene Peterson deceased residing saxon wood 120ad, Scarsdale to

George W. Paterson 1816 - 8th Avenue New York

5 April

1937 \$100. 0.2037 acres

3580 - 347

George W. Patarcon 299 Saxon Woods Road

ro

George W. Peterson + Wije Tessie Peterson 299 Saxon Wood Road

1955 5 1.

which sarah M. Johnson held at the time of her death is declared in her Last Will and Testament. The Will signed 19 April 1926 in the presence of Austin K. Griffen and Edmund Jr. Veterson was presented 5 march 1928.

"--- my property and extate, as well real as personal --- I give, device and bequeath unto my husband. IARRET F. MOHNSON, for and during his natural life.

upon the death of my said husband FARRET F. FOHNSON, I give, device and bequeath ... my property and estate ... unto my daughter LENA E. ALLEN

Thereby nominate, constitute and appoint my said daughter LENA É. ALLEN Executriz..."

File No. 1928 - 430

Tarrett Tohnson Widower of Mamaroneck and

Lona É. Auen

ako known as

Elona Allon

of Mamaroneck o

N.E. Vail 4 Company, Incorporated of Mount Varnon

30 Fuly 1930 & 10. 1.092 deres

3065 - 101

N. E. Vail 4 Company, Incorporated

of Mount Vernon

Sigrid Lundmark of White 12 Lains

1 Tuly 1931 \$ 10. 1.092 acres

Sigrid Lundmark of White Plains Rainhold & Lundmark of White Plains 28 (Opt. \$ 10. 1.092 acres 1943 4097 -417 Reinhold ... Lundmark of White Plains Helen M. Hansen of White Plains 15 Sept. 1947 ( 10. 4557 - 232 14 Nov. need of Correction 1947 4580 - 304 Helen M. Hansen of White Vrains Louis A. Serada + Wife Mabel (trada of Harrison 14 Nov. 1947 \$100. 4580 - 269 Louis A. Strada + Wife Mabel (trada of scarsdale Jaspan 13. Parnell of Hartidale 1.5 Aug. 1955 5 10.

inat 0.812 acre parcel of the Robert Purdy Estate convoyed by Sarah M. Johnson and Esther E. Johnson to Phebe J. Peterson was sold by her heirs.

1°reston 1°etarson Lillian Allen Edella 1°itt Frances 13rown mand Petarson mildred 1°etarson

being all the heirs at law of 12hebe in 12eterson, deceased, and of Ada 12eterson, deceased, all residing in the Town of Scarsdale, Westchester County, New York

Edmund T. Peterson

of Scarsdale

17 May 1921 \$100.

"13 £ GINNING at a point on the Southarty side

of Saxon Woods 12 and at the northeasterly corner of land

of Esther £. Tohnson, thence running N. 70° 54' £. 41.9 feet;

thence in a Southarty direction and parallel with the line.

of said £ sther £. Tohnson's land to land now or formerly

of one Benedict; thence N. 88° 44' W. to land

of said £ sther £. Tohnson; thence N. 12° 44' W. 215.5 feet

to the point or place of bequining.

The above described premises being a part of the premises of which Phabe in Peterson died seized and which Ada Peterson died seized of an undivided interest therein."

3066 - 323

Edward Poterson

#### A Recounted

"A sew rock north of the Morris homestead stands the charming residence of Mrs. Lewis C. Popham. This venerable mausion was built by major William Popham in the year 1785, two years after his marriage to Miss Mary Morris. It contains many fascinating antiques, among which is a China plate belonging to a dinner set presented to Gen. Washington by hafayette after the latters return to France. The plate, which is now in the possession of Mrs. Lewis Popham was given to Major Popham by Washington himself. It bears the insignia of the Cincinnati society of which the Major was for several years President General.

The Pophams trace their ancestry back to Gilbert Popham, of Popham Manor, England, who stourished in the fifteenth century. The descendants of this man held high offices of state in the reigns of Henry III, Edward III, Henry IV. In the reign of Queen Elizabeth, one, Sir John Popham, was Lord Chief Justice, of all England. Another John Popham was made a Gentleman of the Privy Chamber at the Coronation of Charles I.

During the great Rebellion, John Popham, great - great - great - great - great - great - great grandson of the Lord Chief Justice, became Colonel of a regiment under Cromwell. Motwithstanding this, his father, für Francis Popham, was created. Knight of the Bath at the coronation of Charles II, in recognition of his loyal and unselfish devotion to Church and King.

upon the restoration of the royal family.
Colonel John Pophan was peremptorily banished. He removed to Treland where he purchased the Brandon Estate. He named his eldest son Ichabod, i.e. Inglorious on account of his banishment.

Now ropham, son of Ichabod, became a linen draper in Cork. He was eminently esteemed for his great bearing and piety. His second son, William the father of Major Popham -

married a daughter of William Millet, a Presbyterian minister. This lady was one of a family of nineteen daughters and three sons.

In the year 1804 Major Popham established his law business in New York City. He eventually became Clerk of the Court of Exechequer. In 1811 he retired from business, spending most of his time at his home in Scarsdale, until he died (1847) at the age of ninety-six, in his city residence, 122 Waverly Place, New York City. Major Popham was intimately acquainted, both politically and socially with many of the most prominent men of his time. Among those who enjoyed his charming society were Alexander Hamilton and Aaron 13urr.

Shortly after the occurrence of the awful tragedy in which there two men were the principal actors, the latter paid a visit to "The Locusts," to see Major Popham on business and the Major with Characteristic hospitality, invited him to spend the night, as indeed he had done before. Mrs. Popham, however, was not pleased with the thought of harboring such a villian, and declared that Mr. Burr should occupy the room in which Mr. Hamilton had slept the last time he visited (caredale, the coutheast room. the thereupon removed the bust of Alexander Hamilton from the room which she and the major occupied and placed it in the room assigned to Mr. Burr. We may well imagine the effect that the presence of this bust would have upon the mind of Burr. We can safely quess that it must have called forth feelings most painful to him. It is seldom that the sleap of one who has committed such a deed is either sound or refreshing. The next morning at breakfast Mr. Burr recounted his strange and uncomfortable experience. On awakening in the night, he saw the casement open, and a pale beam of moonlight shone full upon the calm white features of Alexander Hamilton. . Soon he became aware of the presence of "a little man all ingray" Manding beneath the mantel and pointing to the bust of Hamilton. Burr rubbed his eyes and looked again but could not make the apparition disappear. Its outline became clear and distinct taking unmistakably the features of Alexander Hamilton and it seemed to gaze at him reproachfully. Shortly after Mr. Burr related the circumstance, the post came, bringing news of the death of Mr. Hamilton's daughter, Theodosia. [Sic

Among other anecdotes of the house, we are told that major Popham's fourth son, Charles, who was a sailor, had a pet bull, which he used to harness with a bit, and drive before a fulky. The bull would trot along the road muttering and grumbling, and at times bellowing, to the great consternation of those whom he met, most of whom discreetly sought the shelter of the nearest stonework or tree.

The railroad came through the Popham extate in the year 1847. The first survey went straight across the lawn between the house and the Post Road. The final survey was very nearly the same as the present route. A platform was built just south of where the station now stands, and trains were stopped on signal. It was called by the railroad men, "Pophani's Gate."

In the winter of 1858 the old mill on the Bronx Kiver just opposite the site of the station was burned to the ground. Is happened just after a light fall of snow, and made a very grand spectacle, though a sad one to many, to whom it meant the destruction of a venerable landmark with which were connected many pleasant associations. It was originally intended for a grist mill; later it was turned into a saw mill, and at the time it burned, was being used as a cotton mill. The old mill stone is now in the possession of Mr. Tames G. Cannon.

William Merbrook Popham, second son of the Major, was born at his father's house in 1793, and died in 1885 at the age of ninety-two in the came room in which he was born a remarkable circumstance in this country.

"His unaccumed humility and simplicity of manner charmed all with whom he came in contact, and made his loss both to his family and to the county in which he lived, an irreparable one."

His con, Lewis C. Popham, who died December 12, 1899, inherited all of his father's most charming characteristics, and was "justly reckoned among the most popular citizens of Westchester County

His loss was equally lamented.

# The delightful old family nomestead has harbored five generations within its hospitable walk, and together with its surroundings stands just as it was built more than a hundred years ago."

WHITE PEATING NEY

LOCAL HISTORY.

PAPER VIII.

HISTORY OF THE RESIDENCE OF MRS. LEWIS C. POPHAM

Written Expressly for the Scarsdale Inquirer

-Bv-

WALTER STORER FLEMING.

A few rods north of the Morris homestead stands the charming residence of Mrs. Lewis C. Tophani. This venerable mansion was built by Major William Popham in the year 1783, two years after his marriage to Miss Mary Morris. It contains, many interesting antiques, among which is a china plate belonging to a dinner set presented to Gen. Washington by Lafevette, offer the latter's return to Francols, she plate, which is now in the persession of Mrs. Lewis Pon-Fam. was given to Major Popham by Washington himself. It bears the insignia of the Cincinnati' society of which the Major was for several years President General.

The Pophams trace their ancestry back to Gilbert Popham, of Popham Manor, England, who flourished in the thirteenth century. The descendants of this man held high offices of state in the reigns of Henry III, Edward III and Henry IV. In the reign of Queen Elizabeth, one, Sir John Popham, was Lord Chief Justice of all England. Another John Popham was made a Gentleman of the Privy Chamber at the coronation of Charles I.

During the great Rebellion, John Popham, great-great-great-great-great-great-great-great-great-great-grandson of the Lord Chief Justice, became Colonel of a cavalry regiment under Cromwell. Notwithstanding this, his father, Sir Francis Popham, was created Knight of the Bath at the coronation of Charles II, in recognition of his loyal and unselfish devotion to Church and King.

Upon the restoration of the royal family, Colonel John Popham was peremptorily banished. He removed to Ireland where he purchased the Brandon Estate. He named his eldest son Ichabod, i. e., Inglorious, on account of his banishment.

John Popham, son of Ichahod, became a linen draper at Cork. He was eminently entermot for his great let rains and plety. Alls second son William—the father of Major Popham—married a daughter of William Millet, a Presbyterian minister. This lady was one of a family of nineteon daughters and three sons.

In the year 1804 Major Popham established anis law business in New York City. He eventually became Clerk of the Court of Exechequer. In 1811: he retired from business, spending most of his time at his nome in Scarsdale, until he died (1847) at the age of ninety-six, in his city residence, 122 Waverly Place, New York City. Major Popham was intimately acquainted, both politically and soclally with many of the most prominent men of his time. Among those who enjoyed his charming society avere Alexander Hamilton and Anron Burr.

Shortly after the occurrence of the pwful tragedy in which these two men were the principal actors, the latter paid a visit to "The Locusts," to see Major Popham on business, and the Major, with characteristic hospitality, invited him to spend the night, as indeed, he had done before. Mrs. Popfrom however was not pleased at the thought of barboring such a villian, and declared that Mr. Bury should every the room in which Mr. Hamilton had slept the last time he visiten dem z, the southeast room. She thereupon removed the bust of Alexander Hamilton Arum the broom which abe and the Major occupied, and placed it in the room assigned to Mr. Burr. We may well imagine the of-Spot-that the presence of this bust would have upon the mind of Burr. We can rafely guess that it must have called forth feelings most painful to him. It is seldom that the sleep of one who has committed such a deed is either sound or refreshing. The next morning at breakfast Mr. Burr recounted his strange and uncomfortable experience. On awakening in the night, he saw the casement open, and a pale beam of meonlight shone full upon the calm white features of Alexander Hamilton. Soon he became aware of the presence of "a little men all in gray" standing beneath the mantel and pointing to the bust of Hamilton. Burr rubbed his eyes and looked again; but could not make the apparition disappear. Its outline became clear and distinct, taking unmistakably the features of Alexander Hamilton, and it seemed to gazo at him reproachfully. Shortly lafter Mr. Burr related the circumstance, the post came, bringing news of the death of Mr. Hamilton's daughter, Theodosia.

Among other anecdotes of the house, we are told that Major Popham's fourth son, Charles, who was a sailor, had a pet bull, which he used to harness with a bit, and drive before a sulky. The bull would trot along the road muttering and grumpling, and at times bellowing, to the great consternation of those whom he

(Continued on Page Four.)

Scarsdale Inquirer
December 18, 1902

met, most of whom discreetly sought the shelter of the nearest stonewall

The railroad came through the Popham estate in the year 1847. The first survey went straight across the lawn, between the house and the Post Road. The final survey was very nearly the same as the present route. A platform was built just south of where the station now stands, and trains were stopped on signal. It was called by the railroad men, "Penham's Gate."

In the winter of 1853 the old mill on the Bronx River, just opposite the site of the station was burned to the ground. It nappened just after a light fall of snow, and made a very grand spectacle, though a sad one to many, to whom it meant the destruction of a venerable landmark with which were connected many pleasant associations. It was originally intended for a grist mill; later it was turned into a saw mill, and at the time it burned, was being used as a cotton mill. The old mill stone is now in the possession of Mr. James G. Cannon.

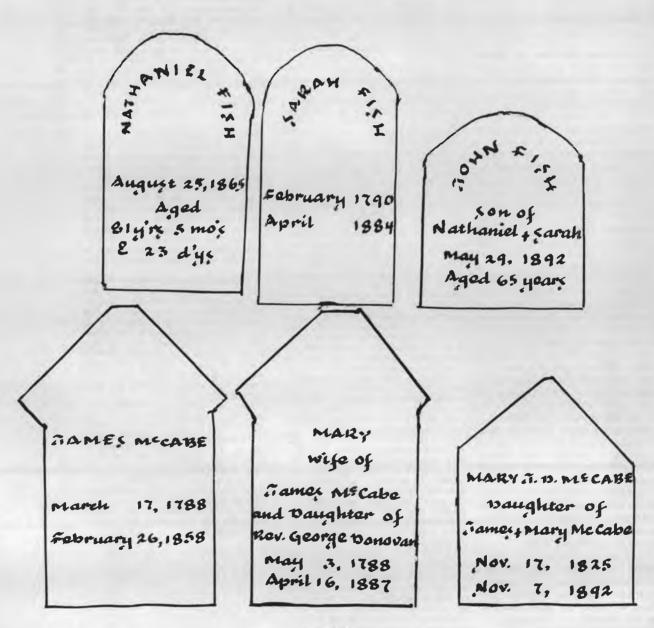
William Sherbrook Popham, second son of the Major, was born at his father's house in 1793, and died in 1885, at the age of ninety-two, in the same room in which he was born—a remarkable circumstance in this country. "His unassumed humility and simplicity of manner charmed all with whom he came in contact, and made his loss both to his family and to the county in which he lived, an irreparable one."

His son, Lewis C. Popham, who died December 12, 7899, inherited all of his father's most charming characteristics, and was "justly reckoned among the most popular citizens of Westchester County." His loss was equally lamented.

This delightful old family homestead has harbored five generations within its hospitable walls, and together with its surroundings, stands just as it was built more than a hundred years ago.

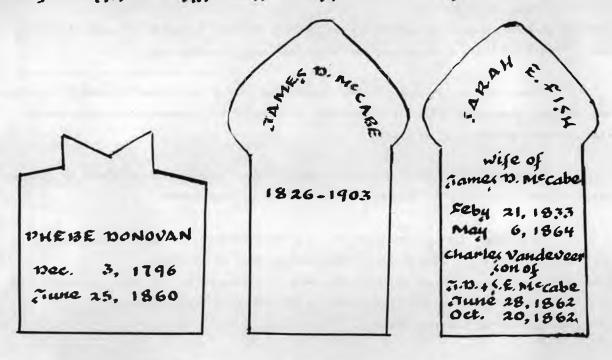
### Centuries Chiseled in Stone

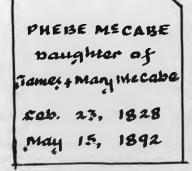
Early maps show a road branching off White Plains Street, now 13 roadway, and running westward below Travis Hill ~ Cometery 170ad. Along it lies the old burial ground called the White Plains 12 wal Cemetery.



#### Memorials

Next one of the winding roadways may be read sears dale history. Here repose generations of the Mc Cabe family along with kinfolk. Tombstones styled timewise engrave a record of the family genealogy across nearly two centuries.





ELLEN A MCABE

vaughter of

iames + Mary Mcabe

April 23, 1830

Nov. 7, 1906

MC CA13E

Edward Devereux Madeline Bartol

1863-1946 1866-1953

# Thomas Timpson

"The Momas Simpson House stood on the Southeast Corner of Mamaroneck and Old White Plains Road " reads a note written by Mr. Stephen LeRoy Angell.

The 1910 Map shows a circular driveway in front of the house which crosses the road to wind among surrounding buildings.

The same Map shows Thomas Simpson and Grace S. Simpson, his Wife, owners of many acres crossed by Mamaroneck and Old Mamaroneck Roads.

Simpson, land parcels that had long identified as Cornell and more lately Willets, 13 enedict, Morrell.

Thomas Simpson is the last to create a land empire in the locality. His ownership was short-lived. Caught in the trend of the times, under Simpson signatures the lands became the property of others including Development Companies.

Conveyad to Arrow Holding Corporation April 4 1920 acres 2249 - 401	Eda 13. Morrett 10 Nov. 10 19 04 aeros Simpson Land 130velopment Corporation 8 7 was 46.335 1931 aeros	mamy E. white  27 from. 3.95 1904 acres, 2485-144  The Town of Scaredale  50r (aston's Woods Road 2 (602) 1902 (2006) 1902 (2006)	9 Sept. 58.393 1925 acros. 6.907 acros. 2602-19
31 Oct. 51 31 Oct. 5	1 0ct. 48.327 1901 acres 8	20 may 3.474 20 may 3.474 1902 acres 1668-232 5axton Wood, 120ad as straightened pridened 31 Oct. 1014 1903 544	60 acres 119 5 acres
Grantee George, i. Villek 153	Albert S. Lefungy +Wife Allie Isaac S. Lefungy +Wife M. Emma 560	Hiram 16. 13enediet + Wife Louise m. Hiram C. 13enedict + Wife Munie 46 Himam 16. 13enedict + Wife Louise m. 319	4 Wife Eda 13. 331 Grace?. Simpson 236
George Willet	Léane rofuigy viit 118-	George A.Willota 1.548. Kiram 13enedict 5711-	issi. Josephe, morrell isqs.

## Emily O. Butler

The bequest of Charles Butler declared in twenty-five words made his daughter knily Opden Butler, sole owner of his entire titale.

in title 1900 dates the beginning of a career in realty carved by Emily O. Butler turning acres to dollars, transforming Scarsdale.

On the 23 june in the year 1900 kmily 0. Butler gave consent to the highway commissioners of the jown of scarsdale to alter a road known as fisher screet, by prolonging the same across my premises

"BEGINNING at a point on the easterly line of the Old White Plains Post Road at the corner formed by the intersection of the lands of Émily Butler formerly of Fackson Wright, with what is known as the school House lot, and running thence south 50° 50' east 143 36 feet on a straight line to the westerly line of the present New York and White Plains Road South 21° 32' west 52 60 feet; thence north 51° west 159 fo feet parallel to the first above mentioned line to the easterly line of the old White Plains Post Road thence northerly along said easterly line of the Old hite Plains Post Road north 38° 52' east 50% feet to the point or place of beginning."

29 Mune 1909 for a quoted consideration of \$10. Emily O. Butler sold to scarsdale Estates a parcel of land south of Fenimore lying along the easterly line of the New York Post Road. The plot is further identified as part of the premises conveyed to Charles Butler and Welcome G. Hitchcock in 1893 by stephen L. Ward and Nancy Carlock.

1879-199

At long last, 13 April 1910, that last parcel of the original farm once owned by Fonathan G. Tompkins came under the Builder name. for "100 and other good considerations" that lot of land "with the buildings and improvements thereon" was sold by Katherine W. Tone to Emily Ogden Butler.

The Deed of Cale twice identifies the premises.

In words registered in the conveyance dated 2 june 1885 given by Mary K. Inc Grath to "ame ( ). Sedqwick "--- lying west of the so-called 'Old Post Road' and bounded on the north, west and south by the lands now or late of Charles Butler'?

updated, the same bounds declared 25 years later
"Righning at a point on the north westerly side
of the road leading from White Plains to New York
known as the Old Post Boad, where the same is intersected
by the northerly side of land now or formerly
of Charles Butter running thence along the said land
of Butter and along a stone wall the following courses
and distances:

```
North 58° 49' 20"
North 57° 36'
                          west
                                   234.88 feet
                           West 397.70
West 274.02
                                    387. 70 feet
North 580 001
North 56° 35'
                          West 106.01
                                                feet
North 35 ° 39'
North 56 ° 35'
North 56 ° 21' 20"
                           West 125.68
West 162.50
West 88.09
                                                feet
                                                feet
                                                feet
North 55 " 49'
                            West 200.19
```

to other land of said 13utler; running thence still along said 13utler's land and a stone wall the following courses and distances;

```
North 25° 11' 50" fast 222.50 feet
North 24° 53' 20" kast 439.47 feet
```

thence still along said 13utler land and along a stone wall the following courses and distances

```
feet
 Youth 550 08'
Touth 55° 08'

Touth 54° 21' 30"

Tast 164 · 01

Touth 51° 48' 30"

Tast 167 · 08

Touth 53° 34' 40"

Tast 135 · 32

Touth 50° 48' 30"

Tast 10 ·

Touth 52° 21' 10"

Tast 63 · 02

Touth 56° 01' 50"

Tast 58 · 24

Touth 46° 20' 20"

Tast 119 · 36

Touth 52° 30' 30"

Tast 182 · 08

Touth 54° 48' 20"

Tast 141 · 15

Touth 53° 19' 30"

Tast 666 · 87
                                                                       rast
                                                                                               .36 . 47
                                                                                                                              feet
                                                                      tact 167.08
                                                                                                                            feet
                                                                                             135 . 32 feet
                                                                                                                           feet
                                                                                                                           feet
                                                                                                                           feet
                                                                                                                            feet
                                                                                                                            ceet
                                                                                                                            seet
                                                                                                                            feet
```

to the northwesterly side of the road mentioned thence along the northwesterly side of the said road along a stone wall the following courses and distances:

```
south 38° 48' 30" West 342. 78 feet south 39° 37' West 190. 01 feet to the point or place of beginning."
```

1908\_260

In exchange for One vollar to each other in hand paid an Agreement between Emily 0.13 utler and (caredale Estates as tenants in common of lands in Scaredale and Greenburgh was signed 10 may 1910. Eight pages set forth detailed restrictions and regulations concerning the so-called white Property 65.913 acres, the Anthony 13 yrue Property 6.579 acres and the Ward Property 2.017 acres.

Restrictive covenants prohibit

"any brewery, distillery, dram shop, saloon, barroom, or other place for the manufacture or sale of liquors, or any noxious, offensive, undesirable, or dangerous trade or business, manufactory or occupation, or any nuisance whatsoever."

The parcel of land described in schedule No.2.4 acres "shall be forever maintained for the purpose of a park, and the same shall not be built upon but shall be kept open at all times to the public."

The parcel of land described in Schedule No. 3 prior to 1. Tanuary 1925 may not be used for business purposes, residences only are permitted, the dwelling houses to be crected costing not less than \$ 7000. excepting stables costing not less than \$ 1000. or garages. Apartments are denied.

the parcel of land described in schedule No. 4
prior to January 1920 is permitted businesses not noxious...
conducted in buildings... stone, brick, cement or half timber
costing not less than 20 c per cubic foot before 1915 and
25 c per cubic foot if erected between 1915 and 1920.

Parcels No. 5 and No. 6 are restricted until 1 Francary 1920 for business use. Houses erected on Parcel No. 6, the White Property, are to cost not less than & 4000.

1925-405

for "One Dollar" all its undivided one half interest in the Ward House standing on the East side of the Old Post Road.

1, July 1910 Imily O. Butler for "\$100, and" conveyed to scardale Estates her undivided one half interest in the so called White Property \_ tracts of land in scarsdale and Greenburgh and the Byrne Property in scarsdale on Fisher Street bounded by land of Gilbert W. Dobbs, Henry D. Brewster and James D. Mc Cabe. The sale acknowledged before Alexander M. Crane, Notary Public, Westchester County on 16 August was recorded 17 September 1910.

Bearing even date with the Deed of Sale a Mortgage Deed was signed by Scarsdale Estates to Emily 0.13 utler. Releases for parcels East of Bronx River, the sluiceway to leggo Lithograph were set at \$2000, per acre or portions thereof at \$1000. for plots North of the Mill Pond and Sluices.

mtg 1574-298
Two obligation for \$82 391.25 was discharged 24 September 1922.

Discharges 334-31.5

Certain peeds relate:

27 November 1911 Émily O. Butler for < 1. granted
the Town of (caridale the right to construct and maintain
a slope consisting of earth, gravel and other solid material
to support an elevated road bed to carry Hartsdale Avenue
from fenimore Road over the tracks of the New York Harten Railroad.
1973... 270

23 April 1912 Émily O. Butler and Scaredale Éstates granted the Town of Greenburgh the right to construct and maintain a portion of a steel highway bridge to carry Hartsdale Avanue "over, above and across the road bed and tracks of the New York and Harlem Railroad".

3 December 1912 Emily 0. Butler and Scaredale Estates signed an Agreement amending regulation regarding the Park parcel. privilege of selling to Town of Scaredale or Bronx Parlway Commissioner or corporate successor or successors if maintained as a park right of a public highway or bridge across the Bronx River And "--- the so-called Groenacres Tea House --- shall not be deemed to be a violation of any of the restrictions in said agreement -- but this stipulation or provision shall not be construed to permit the sale of spirituous or intoxicating liquors

26 November 1913 Agreement lifts restrictions on the Park Lot.

2010 - 19

in the said Tea House."

Roleages by Emily O. Butler to Scarsdale Estates

	1	Role	acec b	4 Emily 0.1	Butler to Scarsdale Estates
	1911				
3	1942 54	16	feb 5	2000	fenimore. Walworth
	1912				
2	2010 15	23	Apr		Bronx River. Hartidale de. Marlem Railroad
				1	Bronx River. Fenimore Harkdale Avenue
3	1989 111	12	Fune	1.00	Walworth. Greenacres
4	1992 393	12	Truly	1000	Walworth. Colvin Place
.5	2003 233	8	Oct	1000	Walworth. Berkeley
6	2004 35	16	Nov	1.00	Walworth . 13erkeley
	1913				
7	2005 355	1 1	Tan	1.00	Walworth . Greenacres
	2014 46	23	Tan	1.00	Walworth . Berkeley
9	2020 116	10	Apr	1.00	Walworth . Greenacres
					Walworth. Colvin Place
					Walworth . Greenacres
					Walworth . 13erkeley
10	2021 89	29	Mor		Walworth . Fenimore
					Walworth . 13erkeley
1.1	2021 315	5	May	1044	Walworth . Greenacres
					Walworth . 13erkeley
12	2033 289	2	sept	1.00	Walworth . Berkeley
					Walworth . Berkeley
13	2035 210	19	Sept	1.00	Walworth . Fenimore
	1914				
14	2045 159	3	Tan	1104	Walworth . colvin place
					Walworth. Fenimore
	2078 325		, inne	1,00 and	Walworth . Greenaeres
16	2081 57	- 5	Tune	1.00 and	Walworth . Berkeley
	2057 297		Tune	1.00 and	Walworth. Greenacres
18	1082 49		Sept	1.00 and	Walworth. colvin Place
	2077 3		Oct	1.00	Walworth . Fenimore . Greenacres
	2073 216	30	Nov	1.00 and	
21	2073 147	1 1	pac	960	Walworth . Berkeley Bronx Parkway
					Walworth . 13erkeley
22	2073 214		1966	1.00 and	Walworth. Colvin Place Bronz Parkway
23	2017 334	26	Dec	1.00 and	Walworth . Bronx Parkway
					Walworth. Cowin Place
	1915	_	42.		
	2017 173		feb		Walworth. Colvin Place
25	2074 166	2.5	Mar	1.00 and	Walworth, Greenacres
					Greenacres . Walworth
26	2083 83	1	Apr	1.00 and	Walworth. Fenimore
					Walworth . Fenimore
					Walworth . Fenimore
		-			Walworth. Fenimore
27	1081 54	- 5	Apr	1.00 and	Walworth . Berkeley
					Walworth. Berkeley
					Walworth . Berkeley
					Walworth . Berkeley
				1	Walworth . 13erkeley
28	2093 82	23	Apr	1,00 and	Walworth. Colvin Place
	1916				
	2104 329		"an		Yarkway Drive . Walworth
	2113 52		fab		walworth. Berkeley
.51	2119 23	.5	Time	1.00 and	Walworth. Greenacres. Hitchcock
					memorial Church

962

```
1916
               14 Jan
                          1.00 and Halworth . Parkway Brive
 1 2104 329
               23 feb
                          1.00 and Walworth . Berkeley
 2 2113
         70
                          100 and Walworth . Ferrimore
 3 2121 406
               21 June
 4 2121 208
               25 July
                          1.00 and Walworth . Berkeley
 5 2122 210
                          1.00 and Walworth . Berkeley
               25 Tucky
                          1.00 and Walworth . Berkeley
 6 2139 65
               20 Nos
          68
               20 HOV
                          1.00 and Walworth . Berkeley
 7 2139
               18 Dec
        70
 8 2139
                          100 and Walworth . Berkeley
 9 2139
         7.3
               18 Dec
                          1.00 and Walworth. Berkeley
       1917
               s dos
10 2174 142
                          1.00 and Walworth . Hitchcock Memorial Church
       1918
11 2167 371
               12 Apr
                          1.00 and fountain Terrace. feminione
               12 Apr
12 2167 373
                          1.00 and fountain Terrace. Fenimore
       1919
13 2221 447
               27 Oct
                          1.00 and Parkway Wrive. Walworth
                          1.00 and fountain Terrace. Greenacres
14 2232 420
               18 ncc
       1920
               11 Feb
15 2244 176
                          1.00 and Walworth . 13 erkeley . Bronx Parkway
               16 feb
                          1.00 and Brook Lane. Walworth
16 2240 211
17 2260 448
               31 Mar
                          1.00 and Fenimore. Walworth
18 2248 314
                2 Apr
                          1.00 and Parkway Drive . Walworth
19 2249
               2 Apr
                          1.00 and fountain Terrace. Ferrimore
        46
                                  Greenacres . Fountain Terrace
                2 Apr
                          1.00 and Parkway Drive. Walworth
20 2251 179
               9 Apr
                          1.00 and Greenacres . fountain Terrace
21 2252 308
                                  Brook Lane. Walworth
                          1.00 and Walworth . Colvin Place
22 2253 306
              23 Apr
23 2264 371
               9 June
                          1.00 and Parkway prive. Walworth
                          1.00 and Walworth . Locust
24 2266 17
               9 June
25 2267 430
               12 Aug
                          1.00 and Walworth . Berkeley
26 2280 390
                          1.00 and Walworth. Berkeley
               20 Sept
       1921
               8 Feb
                          1.00 and Greenacres. Locust
27 2300 472
                          1.00 and Walworth . 13 ronx Parkway Commission
28 2310 263
               21 Apr
               21 June
13 July
24 2316 151
                          1.00 and River Road (formerly Parkway Drive)
                          1.00 and Walworth . Berkeley
30 23 22 177
31 2327 249
                          1.00 and Greenacres, Locust
               8 (ept
       1922
                          1.00 and Brook Lane . Locust
32 2349 478
               9 Feb
33 2362 3
              18 Apr
                          1.00 and 13 rook Lane. Locust
```

By the River bank at Scaredale Station atop a protricion of ancient quarted somber gray rock glinted with tiniest mica stakes is set a monument that commemorates an historic sale.

13rony 12iver Parkway 12eservation 2stablished 1913

Madison Grant William White Nikes Tamas Graham Caunon Commissioners

ing powner

1913, march 12, Emily 0.13 utler conveyed 25.077 acres for "1. and" to the 13 ronx Parkway Commission.

The Deed bounds in detail the strip of land from Fenimore Road. Southward to Railroad Company lands.

The Beed sanctions provision for "An Act to provide for the Preservation of the Waters of the Bronx River from Pollution creating a reservation of the lands on either side of the River authorizing the taking of lands for that purpose."

An express condition of sale requires "that the grantee shall within a reasonable time ... build and thereafter maintain perpetually a roadway running north and south through the parcel of land".

The grantor is entitled to connect lateral roads therewith not less than five hundred (500) feet apart --- adjoining said premises on the east. The easterly boundary shall not be fenced without consent of the grantor.

further the grantee may within ten years on written request from the grantor convey to NY HR Co. a site for a station adjacent to lands of the RR not to exceed 2 acres. Access to station or stations across parkway lands shall be afforded.

Is conditions, set forth in Deed are violated, rights are forfeited.

On 9, inne the same year, 1913, Emily 0. Butter for < 20 972.34 granted Broux River Parkway Commission an additional 13.836 acres adjoining other parkway land.

2041 - 3

Also on q inne 1913 with exchange of One Dollar the Town of Scarsdale and Emily 0.13 utler agreed on proposed culverts to be constructed under Past Road "one just south of the entrance to Wayside Lane and the other just south of Sherbrooke Road".

2038.355

24 July 1915 Emily 0. Butler conveyed a 4 acre plot bordering the West side of Post Road to the Board of Education of the Town of Scarsdale for \$ 20000.

"13 EGINNING at a stone monument set in the ground at a point in the north westerly side of the New York tost Road (which said point is 762.08 feat northerly measuring along the northwesterly side of the New York Post Road from another stone monument located at the intersection of the northwesterly side of the said New York Post Road with south easterly side of Wayside Lane) and running thence by a curve to the right with a radius of 28.0 feet 58.71 feet thence by a curve to the left with a radius of 891. ofeet 439. 80 feet to another stone monument set in the ground at a corner, thence N. 45° 28'£. 339.09 feet to another stone monument set in the ground at the division line between the property herein described and other property of Emily 0.13 utler, (.46°38'40" £ 447.69 feet to another stone monument set in the ground at the intersection of said division line with the north westerly side of said New York Post Road thence still continuing along the northwesterly side of said New York Post Road by a curve to the left with a radius of 11 475. 4 feet 203.62 feet and 1. 42° 20' 20" W. 13.17 feet to the first mentioned stone monument and the place of beginning. Containing 4 acres of land."

2091 - 85

That parcel whereon the original section of scarsdale High School was built, 13utler since 1853, theretofore Caleb Tompkins, retains its initial bounds. The same 4 acres conveyed 21 Transary 1808 by Tonathan G. Tompkins in consideration of Matural love and affection and "One Dollar" are described

"13 eqinning at a stake standing by the road, leading from White 19 lains to New York on the West side of the road and running westerly a straight line to a small crooked Apple tree standing in the hollow from thence nearly the same Course a straight line to the said caleb Tompkins's land to a point thence easterly by and with said Caleb Tompkins's land as the line runs to the aforesaid road to the place of beginning." 943.164

The 1808 need was recorded necember 13, 1877 at 3:15 P.M.

Emily 0. Butler signed a Deed of Dedication to the Village of Scardale 22 May 1917 granting land for public highways as shown on certain Maps by F.W. Terhune.

Map of Wayside Lane

from Post Road to Church Lane

map of extension of Wayside Lane

between Church Lane and for Meadow Road based on a survey by Eric Wallin

map of fox meadow Road

within the boundaries of Church Lane from Crane Road to Wayside Lane

2161-298

31 May 1918 dates yet another grant by Emily 0. 13 utler to 13 ronx Parkway Commission. For \$1.00 she conveyed, donated two parcels 7.193 acres and 0.128 acres crossed by "Fisher Brook" and "Fox meadow Brook".

2173-458

16 May 1919 with a Deed of Gift Emily 0. 13utler made "Wayside Cottage" property of the Village of Scardale. A Map drawn by F.W. Terhune cited as part of the conveyance was filed 17 may 1919 as Volume 49 of Maps page 50.

2198.349

31 July 1920 for a consideration of \$100. Emily 0. Butler conveyed to the Village of Scarsdale 25.127 acres from Church Lane running along the northerly side of Wayside to White Plains Post Road. Uses specified

"athletic fields, playgrounds, recreation and community centers, community houses, village Hall and other Village buildings and a school"

2270-365

meanwhile, names familiar, names forgotten affixed to Deeds record negotiations whereby Emily 0.13 utler repeatedly granted individual ownership of small plots.

A sale to Crane, to Wilson in 1911, a sale to Downer in 1914, Ross in 1918 precede a run of sales that crowd the years 1919-1924.

Singled out from more than half a hundred listings is one that lays claim to heritage status.

The Deed executed by £.0.13. 23 March 1925 sounded the death likell of the fox meadow tetate. for a quoted consideration of " < 100. and" £mily 0.13 utler signed away the remainder of her inherited holding to fox meadow Estates Inc. of 524 fifth Avenue, New York.

The land granted lay within the bounds of fenimore Road and Wayside Lane between Post Road and Bronx Parkway Land.

Stamps affixed to the detailed five page document

- 1 for \$ 1 000.
- 3 for 100, each
- 1 for 10.
- 1 for 3.
- 1 for .50

2558\_ 263

A mortgage Deed bearing even date imposes an obligation on for meadow Estates for one muchod sixty seven thousand two mundoked (\$1067 200) to be paid 31 march 1931 with interest 4% 200 2nd year 5% each year after due 30 september and semiannually.

meg 2323. 377

Thereafter Index Listings record Release after Release granted on the mortgaged land lately laid out with a crisscross of winding roadways named to reflect the historic heritage of Scarsdale.

## Releases to Scaredale Estates

```
2575 310 29 May
                                     fenimore. Tompking
                          100, and
  2575 312 29 May
                          100. and
                                     Wayside Lane. For meadow
  2609 247 29 May
                                     Tompking . fenimore
                          100.
   2585 126 22 THE
                          100. and
                                     Brite. Cohawney
   2585 127 22 Tune
                          100.
                                     Brite. Cohawney
   2585 130 22 Tuna
                                     Cohawney. Tompkins Brewster
                          100. and
   2593
          93
               9 July
                          100. and
                                     Oak Lane. Cohawney
                          100. and
   2600 347 27 Aug
                                     Cohawney. Brite. Oak Lane
   2600 349 27 Aug
                          100. and
                                     Wayside Lane . 13 rite
   2600 350 27 Aug
10
                                     Cohawney. Hampton
   2600 352 27 dug
                          100.
                                     Highland Way. Oak Lane
   2600 354 27 Aug
12
                          100.
                                     Cohawney. Hampton. Chawnee
   2606 359 24 sept
2614 15 15 Oct
                          100.
                                     cohawney. Kensington
  2614
                          100. and
                                     Charley. 13 rite
Charterfield. 13 rite. Oak Lane
   2650 141 29 Oct
15
                          100.
                                     Chesterfield. Oak Lane. Brite
16 2627 286 15 Nov
                          100
        1926
17 2632 352
              8 Tan
                                     Oak Lane. Cohawney
                          100.
                                     Tompking, Fenimore . Kensington
18 2632 354
                          100. and
19 2638 191 17 Jan
20 2638 293 17 Jan
                          100.
                                    Cohawney. Brite. Oak Lane. Highland Way
                          100.
                                     13 rite. Cohawney
21 2639 470 28 Tan
22 2640 196 4 Feb
                                     Brewster. Cohawney. Hampton
                          100. and
                          100. and
                                     Chesterfield. For mendow
23 2647
         46 26 feb
                          100. and Brite. Checkerfield. Chawnee. Hampton. Brewster
24 2731 203 22 mar
                                     Chesterfield. Brite. Oak Lane
                          100. and
25 2656 105 13 Apr
26 2657 30 16 Apr
27 2657 31 16 Apr
28 2657 246 19 Apr
29 2659 481 24 Apr
                                     For Meadow. Olinited
                          100.
                          100. and
                                    Brewiter. Cohawney
                          100. and
                                     chesterfield. Fox meadow. Oak Lane
                          100. and
                                     Oak Lane. Wayside Lane. Fox meadow
                                     13 rite . Wayside Lane
                          100.
          49 21 may
30 2670
                          100. and
                                     Oak Lane. Highland Way
31 2681 450
32 2681 461
               9 July
                          100. and
                                     Oak lane. Chesterfield. Olmsted
              9 July
                          100. and
                                    13 rewiter. Checlerfield
33 2732 113 22 Nov
                                     Olmsted . for meadow
                          100, and
34 2728 303 14 Dec
                          100. and
                                     Oak Lane. Olmsted
35 2728 306 14 Dec
                          100, and
                                     fox Meadow. Highland Way
        1927
36 2732 492 10 Tan
                          100. and
                                     Fox Meadow. Olmsted . Chesterfield
37 27.52 229 28 mar
                                     Olmsted. Brewster. Kensington
                          100. and
38 2752 231 18 Mar
39 2760 346 4 Apr
40 2766 141 17 May
                                     Highland Way . Fox Meadow
                          100. and
                          100, and snawner. Olmited . Chesterfield. Brewster
              17 May
                                     Brite. Harcourt
                          100, and
41 2768 330 31 May
                                     Kensington. Charterfield. Tompkins
                          100, and
42 2775
                                     Kensington. Chesterfield. 13 rewster
           76 31 May
                          100, and
43 2775
                                    Kensington. Chestersield. Olmsted
          79 31 May
                          100. and
44 2774 208 7 June
                                     Chesterfield. Brewster. Kensungton
                          100. and
                          100. and
                                     13 rite. Ogden
45 2774 324 22 June
                          100. and
                                     Church Lane. Wayside Lane. Brite
46 2774 407 28 June
              8 Tuly
47 2778 327
                          100. and
                                    Tompkins. Chesterfield
48 2778 330 8 July
                                    Kensington. Chesterfield
                          100.
49 2811 BS 3 Nov
                        5 000, and Butler Brewiter, Kentington, chesterfield
50 2822 161 31 Dec
                        5 000, and Paddington. Wayside Lane
                                   Olmsted +. Overlook
51 2822 164 31 Dec
                        5 000. and
```

<sup>\*</sup>formerly Olmsted +formerly Butter

```
Releases to fox meadow Litates
        1928
52 2818 155
52 2818 155 8 Feb $5 000 and 53 1840 468 19 Mar 5 000 and
                                  Chesterfield. Brewster
                                  Harcourt . Hampton
54 2844
                     15 000 and chesterfield Tompkins . Kensington Brewster
         191 29 mar
         194 19 mar
                                  Fenimore. Tompking. Cohawney
                     5 000 and
56 2844 189 29 mar
                     10 000 and
                                  Butler. Brewster. Tompkins
         186
              6 Apr
                     5 000 and
                                  Hickory Lane . Olmsted
              9 may 10 000 and
58 1848 443
                                  Butter. Paddington
59 2863 268
              7 June 10 000 and
                                  Overlook. Hampton
              7 June 10 000 and
60 28 64 136
                                  Hickory Lane . Butler . Olmsted
61 2871 378 19 June 10 000 and
                                  Kensington. Chesterfield
                                  New York Post Road. Harcourt. Brewster
62 2871 381 10 July 10000 and
                                  New York Post Road. Brewster. Olmsted
63 28 70 443 24 July 60 000 and
64 2876 358 31 july 5 000 and
                                  Butler Breweter, Hickory Lane
                Tealer
65 2876 361 31
                    5 000 and
                                  Harcourt. Hampton
66 28 93
         9.3
             4 Oct
                      5 000 and
                                  Oak Lane. Butter
                                  Hampton. Church Lane. Harcourt
67 29 01 392 16 NOV
                     10000 and
68 29 15 103 16 Nov
                      10000 and
                                  Brewster. Olmsted
                      5000 and
69 2901 389 20 Nov
                                  Overlook. Olmsted
                                  Brite. Charterfield, Chawnee
70 29 03 323 26 NOV
                      5 000 and
        1929
71 2918 393
                      5 000 and
                                  for meadow. Butler. Brewiter
             28 Tan
72 2918 445
             2 Feb
                      5000 and
                                  Hampton . Harcourt
                                  Brewster - Butler
                      5 000 and
23 2918 447
              2 feb
74 2418 341
              7 feb
                      10000 and
                                  Brite. Chesterfield
75 29 23 330
             9 Feb
                                  Harcourt. 13 rewiter. Hampton
                      5000 and
76 2924 367
              6 Mar 10000 and 6 Mar 5000 and
                     10 000 and
                                  Whig. Overlook. Ogden
17 2924 369
78 2924 372
                                  Cohawney. Kensington
              6 mar 5000 and
                                  Highland Way . For Meadow
                     5 000 and
79 2924 374
              6 Mar
                                  Butler. 13 newster
80 29 26 185 16 Mar
                     5000 and
                                  Butler. 13 rite
81 2931 31 21 mar
                     10 000 and
                                  Olmsted . Hampton
B2 2931 163 21 Mar 5000 and
                                  Butler, Hampton. Brewster
83 29 29 459 26 Mar
                    5 000 and
                                  Overlook
84 2937 336 19 Bpr
                     .5000 and
                                  Ogden. Church Lane. Paddington
85 2937 341 19 Apr
                      5000 and
                                 Hampton. Ogden. Church Lane . Brewiter
86 2937 344 19 Apr
                      5 000 and
                                  Brite . Congwhey
81 2937 359 22 Apr
                     10 000 and
                                  Brewster. Butler
88 2946 485 31
                      5000 and
                                  Butler. Paddington. for meadow
                 May
                      5 000 and
89 1946 488 11 June
                                  Brite. Chawner
                                 Hampton. Butler. Brewster. Olmsted
90 2946 490 11 June 25 000 and
91 2957 256 26 June
                      5000 and
                                  Paddington. Ogden. Church Lane
                      5 000 and
                                  Whig. Ogden. Overlook
92 2963 456 29 July
93 2980 328 21 Oct
                      5 000 and
                                  Highland Way. Fox meadow
94 1483 416 1 Nov 5000 and
                                  Overlook . Whig
95 29 91 411 3 Dec 5000 and
                                  Ogden. Church Lane. Paddington
96 29 92 316 18 Dec
                      5 000 and
                                  Mampton . Olmsted
        1930
97 3061 440 8 Jan
                                  Whiq . Hampton
                      5000 and
98 3000 348 13 Jan
                      .5 499 and
                                  Hampton. Overlook
99 30 19 380 26 Mar
                      5000 and
                                  Ogden. Hampton
                                  Overlook . Olmsted
100 3038
         62
             9 May 10 000 and
101 3040 74 16 may 5000 and
                                  Ogden . Hampton
          71 21 May 15 000 and
102 30 40
                                  Obusted . Hampton
103 30 85 442 29 Sept 5000 and
                                  Fox meadow. Ogden
104 31 02 90 29 NOV
                                  Horsequard Lane . Paddington
                     5000 and
```

```
1431
105 3132 469 24 mar
106 3151 79 22 may
107 3168 10 27 July
                        .5 000
                                     Butler. Oak Lane
                                      Olmsted . Paddington . Beverly
                       5 000
                                     Brewster. Chestarfield
                        5 000
                                      Chesterfield . Oak Lane
108 3 182 53 21 Sept
                        5 000
104 3 186 102 5 Oct
                        5 000
                                     Brite. Butler
         1932
                                     Butler. Oak Lane
110 3250 200 6 July 5 000
         1933
111 3293 490 31 7an
                                     Hampton . Butler
                        5 000
112 3332 430 21 Aug
                                     fox meadow. Highland Way
                        3 500
113 3345 38 24 Oct
                                     Fox meadow. Highland Way
                        3 500
         1934
114 3276 146 14 May 3500
115 3407 453 29 Oct 2287.25
                                     fox meadow. Highland Way
                                     Olinsted. Overlook
                                     Butler. Brite
         1935
116 3421 304 9 feb
                        3500
                                      Overlook. Olmited
              by Samuel M. Goldsmith
117 3431 108 12 Mar
                            1.00
                                     Brite . Olmsted
118 3431
                                     Highland Way . fox meadow
                            1.00
          112 12 Mar
119 3441 283 13 May
                           1.00
                                     fox Meadow. Larch Lane
120 3456 94
                                     Butler. Brite
               16 July
                             1. 00
         1936
121 3495 471 11 Feb
122 3503 44 26 Mar
                             1,00
                                     Whiq . Odden
          44 16 Mar
                             1.00
                                      Olmsted. Beverly
123 3507 280 31 mar
                             1. 00
                                     fox meadow. Butler
124 3520 248 11 Tune
                             1. 00
                                     Ogden. 13 rite
125 3535 237 10 Aug
                             1.00
                                     Brite. Ogden
126 3546 85 14 Oct
                             1.00
                                     Brite. Whiq
127 3551 330 10 Hod
128 3551 406 10 Hod
129 3558 163 9 10ec
                             1.00
                                     Brite. Olmsted
                             1.00
                                     Brite. Ogden
                             1.00
                                     Brite. Olmsted
130 3563 336 4 pec
                             1. 00
                                      Whig. Brite
131 3563 339 9 Dec
                             1. 00
                                      Paddington . Olmsted
132 3563 259 30 DEC
                             1. 00
                                     Homequard Lane. Paddington
         1937
133 3568 253 19 Jan
                             1. 00
                                      Overlook
134 3568 330 19 Jan
                             1. 00
                                     Whig. Hampton
135 3579 397 19 Nan
                                     Horiequard Lane . Brite
                             1. 00
136 3570 157 1 Feb
                             1. 00
                                      for meadow. Oliveted
137 3570 281 1 feb
                             1. 00
                                      Bronx River Parkway. Highland Way
138 3573 log 1 feb
139 3573 log 1 feb
                             1. 00
                                      Overlook
                             1- 00
                                      Brite. Whiq
140 3575 44 1 Feb
                             1- 00
                                      Kent. Oqden
141 3577 131 12 Mar
                             1. 00
                                      Paddington. Olmsted . fox meadow
142 3578 33 12 mar
                             1. 00
                                      Overlook
143 3585 227 21 Apr
                             1. 00
                                      Ogden . Kent . Bronx River Parkway
144 3600 209 12 May
                             1. 00
                                      Fox Meadow
145 3623 362 17 Aug
                             1. 00
                                      Olmsted Beverly
146 3625 382 8 Oct
                             1. 00
                                      Brite. Tory Lane. Horseguard Lane
```

1938 by Fred M. Stein 147 3673 336 21 dpe Brita . Oqden 1.00 148 3682 7 11 Tune 1.00 Brite . Ogden 4 Aug 144 3694 5 Tompking. Hickory Lane. Butter 1. 00 150 3694 471 14 Aug 1.00 Horsequard Lane 151 3725 238 19 Dec 1.00 Paddington. Horsequard Lane 1939 152 3730 378 25 5am Brite. Hampton 1.00 153 3730 427 25 Jan Fox meadow. Butler Park. Olmsted 1.00 154 3745 331 25 3an 1.00 ferimore. Fox Meadow. Bronz River Parkway 155 3732 426 1 feb 1.00 Brite. Butler 156 3734 307 8 feb 1.00 Butler. Brite Olmited , Beverly 157 3744 200 30 Mar 1.00 158 3750 165 21 1.00 Hickory Lane. Olmsted. Tompkins 159 3750 85 2 May 1.00 Butler. fox meadow. Bronx River Parkway. fenimore 160 3750 88 2 May for meadow. Fenimore. Highland Way. 1.00 Brong River Parkway Brewster. Harcourt. Ogden 161 3757 126 26 May 1. 00 162 3778 56 1 Sept 1.00 Parksield. Highland way 163 3795 195 22 NOV 1.00 Brita 164 3196 325 27 NOV 1.00 Kent. Bronx River Parkway 165 3801 480 20 Dec 1.00 Olmited . Paddington 1940 166 3807 189 19 Jan 1.00 Hampton 167 3870 379 20 Feb 1. 00 Brite. Butler 168 3818 431 27 Mar 1.00 fox Meadow.Butler. Bronx River Parkway 1941 164 3885 52 10 Jan 1.00 Horacquard Lane 170 39 14 Overlook. Olmsted 62 14 May 1, 00 Olmsted . for meadow. Paddington 171 3926 365 10 June 1. 00 172 3926 361 30 June Brite. Fory Lane. Olmsted 1. 00 173 3937 51 11 Aug for meadow. Paddington. Olmsted 1. 00 174 3937 55 11 Aug 1. 00 Whig. Brite. Vaddington. Beverly

## Post Road School

134 the turn of the century scarsdale had outgrown it schoolhouse.

The school Board in 1904 asked a selected group Thomas Simpson N.A. Cushman Chauncey T. secon James G. Cannon to study school buildings. Miss Emily 0. 13 utler Col. Alexander B. Crane and Welcome G. Hitchcock also joined the study group.

In february of 1905 , 6 000 was voted for purchase of a building site and \$ 20 000 for the building and equipment.

The Deed for the land conveyed by G. Morris Popham and Eliza U. Popham dates 2 may 1905. For 5 6 000 they sold 2.093 acres to Union Free School District No. 1.

The plot bounded and described in style of the day "13EGINNING at the corner formed by the intervection of the westerly line of the New York Post Road with the northerly side of Depot Road (said depot road leading from the New York Post Hoad to the New York Harlem Railroad Company Depot) thence north 75°1' W along the northerly line of said 10 epot 12 oad and a wall 195.33 feet to land of G. Morris and Eliza H. 1'opham, thence running along the land of said Popham North 16° 4'30" east 467.35 feet to the extension of the Crane 120ad; thence south 52°26'30" east along the southerly side of said Crane 120ad 260.5 feet to the westerly line of the New York Post Road; thence along the westerly line of the New York Post Road on a curve to the right with a radius of 947.77 feet 136.24 feet; thence still along said New York Post Road south 21°51' west 235.47 feet to the point or place of beginning."

1707 - 331

The land granted by 12eed given under the 12 pham name was never part of the Crawford - Morris Popham estate. The plot conveyed is part of Parcel No. 11 on the 1774 Map. It traces as that small piece lying West of the road.

(ince 24 April 1833 when Elizabeth C. De Lancey (old Parcel No. 11 to Framer Griffen of Pennsylvania the School Lot has been owned in turn by

Tames Griffen, Tr.		April	
		1838	81 . 118
Nathaniel underhill	.5	April	
		1839	81.262
Roiwell milli	29	march	
		1847	118 . 464
Algernon (. Farvic		19ec.	
		1850	155 - 226
William H. Popham		April	
		1851	170 - 247
Éliza 4. Popham		-11-	
George Morris Popham		čian.	
Frames Lenox Popham		1894	1345 - 278

, march 1906 Post Road School opened

A sketch on a 1910 map shows the building soon to be remembered as "Old Post 120ad School".

The Post Road School bridged transition years. It belonged neither to the era of the one room school nor to neighborhood schools that follow.

17 July 1919 both outdated school plots along Post Road with the buildings thereon were sold to the Village of scarsdate "in consideration of an undivided share, part or portion of the sum of \$ 26 000 and other valuable considerations". The 10 eeds are signed

12hilip W. Russell Alexander M. Crane George A. Marsh

The weed conveying the Post Road School repeats description of the premises, quotes the Popham Indenture of 1905 as recorded in Liber 1707 - 331.

No former Deed repeats for conveying the old fox ineadow school. The habendum of the Deed of 1919 describes, establishes by survey exact bounds of the early school Lot.

"13 EGINNING at a point formed by the intersection of the northerly side of feminore 120ad, with the westerly side of the White Plains Road, which point of beginning is in the southeasterly corner of the property herein conveyed, running thence north 51°0'west along the northerty side of Fenimore Road, one hundred and forty-three and to feet to the easterly side of Tompkins Road, thence north 38°52' east along the easterly side of Tompkins 12 oad two hundred and ninety seven and feet; thence south .53°16' east along the southerly side of Tompkins 12 oad, forty-nine and 18 feet to the westerly side of the New York Post Road; thence south 21° 32' west along the westerly side of the New York Post Road, three hundred and fourteen and 18 feet to the point or place of beginning. Containing 663 of an acre of land be the same more or less." 2206.363

#### Nickelodeon 12 ays

An early issue of the scarsdale Inquirer carried a story headlined LANDMARK GONE subtitled Old Building with an Interesting History so Familiar to Old Presidents of Scarsdale and Hartsdale Now in Pluin and Said to Be Nearly Two Centuries Old.

"The little old ramshackle one story building known as "The Castle" located on the side of the hill near the house and on the property of ex-Judge 120bbs of Fisher street, and long looked upon as an eyesore by the neighbors, has at last succumbed to the ravages of time and the ruthless hand of man.

In its day the building was of some note and has proven a good example of the lasting and thorough method of building that was indulged in by our forefathers. All of the beams were of oak and the masonry of granite.

In later years it has been called "The Castle" but where it derived its name not even the oldest resident can tell. Certainly not from the fact that it was once a school, nor because connected with the name of a famous author.

As nearly as can be accertained the building was erected about the year 1738, which would make it about 170 years old. The late studge McCabe knew more about its history than any one, but he has been dead for five years and most of the authentic history of the place has disappeared with him.



About a century ago a Frenchman named he Perchant conducted a school for the teaching of advanced languages there and the institution was known as the "Scarsdale Academy?" Five or six was the greatest number of scholars that were ever enrolled at once for the people that could afford to have their sons taught advanced languages were scare in Scarsdale at that time.

Later on we find out that G. Fenimore Cooper, author of the "Leather stocking Tales," and the first American author to be recognized in Europe, started his famous novel "The Spy" in the old academy. The book was finished in the old house on the 13 muen place on the Mamaroneck Road.

Since the time of cooper the house has been unoccupied and in recent years used as a tool and general store house. 12 uring the summer of 1905 a troupe of actors and actresses came up from New York with the paraphernalia for producing moving pictures and used the old house as a setting for a sketch called "The Horse Thief." They acted out the whole plot, which was reproduced on a kaleidescope film. The horses, costumes, firearms and various decorations added to the realism of the story enacted and the result was pleasing to the promoters, for the sketch was used all over the country. first being produced at a "nickelodeon" on 125th street, New York.

About ten year ago "The Castle" was partly torn down, but was not entirely demolished until a few days ago, when, owing to the neighbors complaining of the unsightliness of the runs, the structure was reduced to the ground.

Only the quaint granite fireplace with its old fashioned hooks stands now to mark the spot when the ancient smench projessor dispensed erudition during the war of 1812.77

The Scarsdale Inquirer Vol. VII No.42



Asketch of "The Castle" alias "120bbs Mansion" made 30 Tanuary 1892

A print of "The Horse Thief" 1905 a 16 mm silm acclaimed for unusual camera use is in the Motion victure Section of The Library of Congress. The purchase price quoted 1976 is 46.95 for a copy of 287 feet of flickering history.

Described in "Motion Pictures from The Library of Congress
Daper Print Collection 1894\_1912"

"The film begins with a close up "two shot" of a beautiful saddle horse held by the reins by a young woman as though being introduced to the audience. This is followed by a scene of the young woman riding through the country side. She stops at a farmhouse for a glass of water, and returns to the stable. One of the two men who had seen her at the farmhouse decides to steal the horse, which he does. The remainder of the film photographed from many camera positions is devoted to the pursuers on horseback and on foot chasing the horse thief, he finally is captured and led off to jail. The heroine is played by Laura 13 urt who had been a leading lady with Sir Henry Erving. It was photographed on the Westchester estate of sidney Holloway, using his champion horses, and other blue ribbon winners. Mr. Holloway also appeared in the picture."

P. 193

### Richard C. Samuel S. Stephen 13 enjamin 2 Richard

Richard C. Cornell and Phebe Susan Mott

Franklin 7. 1852 – 1867

Stephen Samuel Sarah W. Disbrow

Walter Howard Mary Carpenter

Carrie Samson 1861 - 1867 Richard C. Cornell

1822 - 1905

1.11 11.2

Richard C. Cornell Homestead on Quaker Ridge in the Town of New Rochelle.

The house pictured in Scharf Volume I Jacing page 696 is on the Jarm his Grandfather bought of John Cornell in 1775.

Richard C. owned a small plot across the road in Scarsdale bordering on Quaker Ridge.

When he died in 1905 Letters of Administration were granted to his son Stephens.

The sons, Staphen (and Walter H., sole surviving heirs, sold the Scarsdale property 1035 acres to 204 A. Swain 26 February 1906.

Two days later 1204. Swain of Yonkers sold the same to Matthew M. Looram
The bounds

- H Charles Carpenter
  now Joanna W. Purdy
- k Antonia Treupel
- & Theodore Schumaker
- W Weaver Street

1765 - 167

weinberg Nature Center to Be

Sold for the last time as 47,00 acres in 1906. Therewith the farm endowed with stability of two centuries was caught in the sweep of 20 Century changeover years.

Furt less than two years after that part of the Banker farm was sold to Walter F. Theridan of New York, he and his Wife Margaret W. Theridan conveyed the Scarsdale purchase to Helen M. Waldo of New Rockelle "for S. I. and other valuable considerations". The Deed cites a Mortgage lien of S. 5.000. held by George A. Willets, Special Guardian.

That, as if a portent, for the same day, 1 May 1906, Helen M. Waldo signed a Mortgage Deed to Marion Smith for \$18,000. The Agreement therein granted Release in parcels of the land between the Archer Farm and the Isaac Hall farm "not less than six hundred (600) feet deep and running not less than Two hundred (200) feet on the White Plains Road on payment of \$3,000"

On 17 une 1907, Helen M. Waldo signed a Mortgage Beed to Claire Gerli of Manhattan for "stand"


Claire Gerli transferred the Mortgage, \$ 37 000, to Title Guarantee and Trust Company. In turn, it passed to Westchester and Bronx Title and was next assigned to Adelaide Johnston 16 February 1911.

17 February 1911 Helen M. Waldo sold 12.116 acres to Emma Sjostorm for a stated consideration of < 100.

For five decades names come and go. 10 October 1927 Julia Hilder sold 4.626 acres for \$ 15000 to the County of Westchester for Saxon Woods Park. And she sold the remaining plot in 1941.

Unlike other owners Wilhelm Weinberg never sold, died seized. The Village of Scarsdale took title 10 November 1958 from his Executors. Weinberg Nature Center, his memorial.

Claire Gerli				
Helen M. Waldo	1 Tune	12.116	12elease	1935 - 425
7	1907	acres		
Helen M. Waldo				
Helen M. Waldo Emma I. Sjostrom	17 Feb.	12.116	\$ 100	1935 - 443
****	1911		.,	
Emma I. Sjostrom				
Emma I. Sjostrom Charles W. Moore	14 10ec.	12.116	\$ 1.	1976 - 61
	1911		••	
Charles W. Moore				
+ Wile Edith				
moore + moore Inc.	15 Tan.	12,116	ξ 1.	2012 - 54
*	1913		*	
moore + moore Inc.				
Moore + Moore Inc. Arthur 12. Loveridge	2 Oct	12.116	\$ 10	2122 . 438
	2 Oct 1916		100	
Arthur 12. Loveridge				
Arthur 12. Loveridge + Wife Vera f. Jacob Hilder				
Pacob Hilder	28 Feb.		\$ 100	2240 - 208
	1920			
~acob Hilder				
ñacobHilder ñulia Hilder	5 Tuly		Love +	2386 - 436
	1922			1
Aulia Hilder			•	
Harry Ackerman	23 May		100	3915 - 14
Irving Platt	23 May 1941			
Harry Ackerman				
Irving Platt				
Wilhelm Weinberg	5 May		\$ 100	4064 - 162
9, 14 \$6	1943			
Withelm Wendserg				
Executors				
Kichard Netter		Sec. 21		
Carl Weil		1310ck 1		
Sol L. Frieder		Lot 7		
village of scaredale	10 NOV.	6.605		5860 - 443
	1958	acres		
	40-			
	480			



The seal of the Village of Scaredale adopted by the Board of Trustees 14 July 1915

Will of Laura C. Granz

Laura c. Crane plotted, shaped the Crane story of Juture years, signed it into her Will 10 February 1902.

following her death in 1917, Tanuary 26, and proving of her Will March 13, the words of Laura Cornelia Crane

"I give, device and bequeath to my beloved husband Alexander 13. Crane my house and land at scarsdale used and occupied as my family residence and homestead containing about sixteen acres more or less with all the buildings and improvements thereon and all the furniture and property in the house, excepting the silverware and also all the personal property on the said premises.

To Have and to Hold the same during his lifetime and to receive all the rents, interest and income thereof for his use and benefit during his life, and upon his death I give devise and bequeath the same and all my real and personal estate howsoever the same may be invested to my children

flizabeth G. Crane
Caroline E. Crane
Helen C. Crane
Aurelia 13. Crane
Alexander M. Crane
Laura V. 13urgess
to be equally divided among them ...."

Alexander 13. Crane is nominated sole Executor.

Will 494- 178

### Roadways nedicated

Anna 13.13arton Menrietta Colvin Bruggemann Lester G. 13ruggemaius Adele 7. Carstenson Henry W. Chapman Marie Louise Chapman Katherine Clarke William F. Clarke 12 orothy farnum Culver Rudolph C. Culver Alexander 13 axter Crane Laura C. Crane August C 13 aum Pauline M. Daum John W. Dickinson mary E.W. Dickinson kmma ?i. Worcher William Boscher Jay Downer Helen Winthrop Emery John C. Emery margaret 7. Emery Ethel 13. Field Charles K. Fleming Mary Hill flaming Frances M. Gunning Abby L. Harrington Grace H. Harwood marjorie . Hebard

Charles E. Herrmann Louise Sture Holloway Matilda Hoykendorf Edith Huggins Wilfrid Huggins Caleb Hyatt Ann H. Laight Elizabeth A. T. Luke Alan N. Mann Theodora Platt W. Popham Platt Kliza H. Popham J. Lenox Popham Sarah H.Purser Charles A. Reed marion A. Reed William 7. Reed Ona Small Russell Agnes Frances (chultze Leonard Schultze Allen H. S Lucy K. S Agner Weich 13avid Welch Mary Wilgue William J. Wilgus H. Ruch Wilson Lillian K. Wilson Rush Wilson

2160 - 379 - 400

Schook



School	vate	Grantor		Amount	1 <sup>2</sup> lot	Liber
Greenacres	28 April 1915	Scarsdale Estates		,	acres	2090_
High School	24 Fuly 1915	Émily 0.13utler		20 000	4 acres	2091_
Édgewood	27 (ept.	minnie A. Wiles		30 000	6 aerei	
Edgewood	27 Sept.	Eleanor, M. Ford	***	1,500	4739 59.Jt.	2160_
Edgewood		William Mercer	• • • •	150	37.3.5 \$9.51.	2257_ 96
Edgewood		₹leanor,M. ford	•	100	27.	5 52
Greenaeres	5 Zuly 1923	Searsdale Estates		•	6.213 acres	
maple Lawn	14 ، تسابر 1923	frank H.Bethell 4 Wife Florence	* 4.0	26500		475
High School	20 June 1924	Emily 0. 13 utler		3000	along Post Roa	
ædgewood	15 Tuly 1925	Le Roy Boxstates		10	Lote 1-2-3.4 Blocky	2606.
Edgewood	31 Aug.	(ven Brunberg + Wife Louise Alexander Brunberg + Wife Florence Faile		2	Lok 12 - 17 inclusiv 13lock	117

Edgewood	ı	1 Sept.	Georg	ge Hill		\$	L	otc	2600-
		1925		ife , ma	4 '			7.8	217
							WI	ock4	
							4		
Edgewood	l	29 Sept.	Westo	ver Lan	d i	10	1 1	ots	2606.
		1925		any, To				- 18	240
							1 -	ucive	
							3"	ock 4	
							Σ		
Junior His	gh	1 Mar	SOL 13	eringer		30 780	bou	nds	2742 -
		1 ,Mar 1927		L	ic.			ւկ	485
Fox meade	ow	28 Apr.	Kox !	meadon	7 6	1			2760.
•		1927	Æ,	meador tates	1,		aci		393
			•	•					
High Scho	ool	10 July	FOX !	moadou	7 %	100	11	1/2	2869-
		10 July 1928	Æ,c	tates	*		acı		85
			•	•				•	
fox moad	ow	2 Fuly	FOX 1	Meador	, ;	1	0 L	ote	4649-
		2 Fuly 1948	Sale	co. Inc.			37	718.	74
			• •					3.219	
							1	re of	
								+220	
								•	
fox mead	low	4 May 1	awren	ce Ottine	ler (	Gift	Le	ptc	4978-
•		1951		•				100-103	
							yd .	_ 109	
							4	usive	
Heathcote	2	22 June	Ville	ige of	<	16 800	S.	016	5003.
		1951		dale	- 1				279
мар 3	001		•		мар	3926			
153	154	157	159	160	53	.54	57	59	60
163	164	166	167	168	61	66	67	68	64
169	174	175	176	177	74	75	76	77	80
180	182		268	269	82	167	169	172	17.3
272	273		275	276	174	175	176	180	184
280	284		286	297	185	186	187	188	189
288	289		296	297	1 42	196	197	198	203
298	303	_	306	307	204	206	207	208	222
308	322	•							

Hoathcote	26 June 1951	Emanuel Ornstein	\$ 5 000	6 Lote 1 = 101 2 = 102 61 = 161	5003. 236
Hoatheote	26 jiwa 1951	Patrick Cotler Mary Cotler	\$ 800	% Lot	5015 <sub>2</sub>
Heatheote		William A. Heller Exther C. Heller	100	0 kote 8, 21.3 214 215	5003_ 174
Heathcote		mary A. Collins		o Lot 0, 190	5015_
Heathcote		Frances W. Gowdy		0 Lot 0 217	5006
Heathcote	11 Tuly 1951	mary W. Welling	<u>.</u> .	0 Lot 6. 280	.5006- 179
Heathcote	11 July 1951	Esther C. Hanlon	: 10.	0 Lot 1, 221	50 15 . 98
Kox impadom		Thomas 13. Simpson Estate of	Nelease of Lien on Estate Tax	144 145 13lock 1	5027_
Heathcote		Lillian H. Wilson France Tunce	: 100	žast Line Innes Ave.	.5020_ .54
Heathcote	15 Sopt. 1951	13ortha Heill or 13ortha Heil	400	% Lot 216	50252
Heathcote	9 10ec. 1951	William P. Goldman	: 18750	5.6.7 555.56	5050 - 257

Heathcote	28 Dec.	Ralph Ginsberg	S 1.	3001	Lot	
	1951				13	122
Heathcote	G feb.	Albert Lightstone	¢ 1,	926	Lot	5069 .
	19.52			P	4	70
Heathcote	9, iune	Margaret Gathy	· 1.	-	Lot	5108 -
	19.52	Margaret Gathy	· 1.	P.	217	373
Heathcote	14 June	Namey Chisari	\$ 1.	-	Lot	5108 -
	1952	Mancy Chicari		3001	62	306
Heathcote	16 June	Victoria Chafftelli	\$ 1.	-	Lot	5108 -
	1952	Victoria Chafftelli	•	3001	65	308
Heathcote	19 sept.	Raymond K. Farnham	\$ 1.	80	Lots	5222 -
	19.52	Raymond K.Farnham Virginia B.Farnham		2.5	36.37	308
Edgewood	9 Dec.	The County Trust Co.	. 2 422	.28	inah	5166 -
	1952	Emil H. flickinger		43.5	Map 3435 Femelij	374
		Zinia jir i mada i i i i		M	remen	·}
for Meadow	6 Fan.	for meadow	\$ 1.	2	Plot	5189 -
	1953	i, states		Ma	Plot Butler#d	. 143
Junior High	30 dpr.	sane M. Louchs	\$95000	0	tstate	5206 -
	1953			IM	Road	eck 169
Heathcote	17 June	Raymond K.Farnham	i 1.		499.0	5222 -
	1953	Virginia 13. Farnham			, q. ft.	.306
Junior High	27 Sept.	Village of	48320	,	Parcels	5510 -
	19.55	Scaredale			1+2	96
Tunion High	15 vec.	Walter Petschek	£ 10.		Lat	5537 -
	1955				24	485
For meadow	21 Mar.	Mangaret H. Windish	\$ 10.		Lots	5566 -
	1956				201	143
					parts 20	
		988			202.20	3

Fox meadow	28 (sept. 1957	Toseph V. Hardie	<u>.</u>	Parcel Chesterfield + 13 utles	5810 - 14
Fox meadow	30 Sept. 1457	Harry N. Wessel	. i.	Parcel Chesterfield † 13 utler	5810 _
High School	25 Feb. 1958	village of scaredale	\$5000	Parcel North of Wayside	5795 - 481



16 May 1919

Wayside Cottage became property of the Village of Scarsdale.

The historic landmark, a beloved Village symbol was conveyed by

"for the purpose of creating an historical park and for the purpose of providing for the maintenance

and preservation of the ancient building now existing thereon

and for the use thereof for educational and historical purposes

and for the purpose of fostering a general public and democratic spirit in the community of providing a center for civic welfare of the village

and for providing a club house, club rooms, or lycoun for use by people of searchale for such purposes

and for maintaining a museum or reading room thereon"

The plot of ground measures 135 x 235 x 107 x 231.72

198-349

### "Wayside"


#### as nestored

It is believed that the uprights and beams mark the exact size of the original house.





Sheathing rather than plaster, either correct for the time period, was chosen.



The first fireplace belongs to a simple "keeping room" type with oven placed at the side of the chimney.



tong cearred by cabre cut was rehung incide.

The Harvey 13 irch Room

restored by

Harvey 13 irch Chapter N 10 A 12 in keeping with the spirit of the original house.

when the old Kitchen sureplace was uncovered a penny, 13 ritish 1746, was found.

Alto found on the wall flanking the fireplace imprint of a stairway, ladder-like steep, with high risers and narrow treads.



one lintel hown from one huge log denotes, dramatizes the fireplace size.

An old post card shows the porch which was added at a later date.

The Dutch door back of the little doq open into the so-called Harvey 13irch 1200m.





Estremely long 36 inch hand hewn shingles that overlap 18 inches were used for siding.

Henry Noble Mc Craeken when Precident of Vassar wrote nostalgically remembering a Summer vacation stay at Wayside in 1887.

His latter sent
on the occasion of the qift
of the cottage to the Village
told that when a boy
he dug Revolutionary War bullets
out of the clapboard shingles.

Since 1952 The Funior League of Scarsdale, Inc. is the Village approved Custodian of Wayside.

#### Colonial Sentinels

Beyond Sheldrake crossing Griffen. Griffin Avenue angles, runs a diagonal course to Weaver Street across land identified as Cornell for a century and more. Midway, close by the roadside, stand two next door houses which incorporate early stone dwellings from these bygone years.

At the end of the 18 hundreds both houses identify with the name of Khodes - Caroline A. Khodes.

when sold by William Cornell, 1 April 1864, the houses stood on that parcel of land conveyed to Gilbert C. Halsted, land which adjoined the 41 acre plot William Cornell sold the same day to sames M. Fuller.

525 - 289

525 - 297

In 1868, Tames in Fuller acquired the old stone houses along with 17 acres of land - the Scarsdale part of his Hakted purchase.

681-290


The ensuing in -between years are dominated, charted by the name fuller.

134 terms of his Will proved 15 since 1887 sames M. Fuller bequeathed his estate to his Wife same Augusta Fuller.

Dads Libere 1158-354

caroline A. 12 hodes bought her family Homestead in 1896, March 18, from her Mother's Executors.

13 radford 12 hodes, Zacariah 13 elcher and George 12. Howe signed the Deed of Sale, granted 113 80 acres for \$67000.



Bradford Knodes 10 Samuel Kerr 16 April 1420 2248 - 221 13 radford 12 hodes + Wife Bertha 13. Samuel Kerr and mary Kerr 16 April 1920 \$ 15 000. 2248 - 164 Samuel Kerr twife mary Llizabeth Kerr Alice Kerr Lillian Kerr Storm Emily Kerr 26 NOV. .376 acre 3635 -305 1937 Elizabeth Kerr Rogers Dlice Kerr Lillian Kerr Storm Emily Kerr Alfred E. Davidson 46 Griffin 24 Sept .376 acre

Alfred t. Davidson Ivetorzer D. Teodorvic 26 Jan. 1462 6 6228 -151 10. Netozar Teodorovic and Mary M. Teodorovic Gwenther/Gunther Gnatzy and Le Vonda Gnatzy 24 Aug. 1967 \$ 10. 6727 -733 Le Vonda Gnatzy -10 Robert O. Lehrman and Jane Lehrman section 24 14 Oct. 10. 13 lock 1471 Lot No. 7 7019 - 444 Robert O. Lehrman +Wife Tane

Grace G. Camuti

1977 \$ 10. 7470 -293


46 Griffin

5140.265

9 wec.

Qualier Meeting House reads the plaque on the old cornell your still standing on Grand Park Boulevard

1950's Home of John K. Turcost Thyrza S. Turcost



# Will of knily Q. Butler

13ut five weeks clapsed between signing away for meadow and the signing by Emily 0. Butler of her Last Will and Testament 27 April 1925. The document declared and signed in the presence of Alexander Gaw, Charles Engel and Laura Spring directing distribution of remaining real and personal estate was presented by Franklin 13. Kirkbride 29 September 1927. The 16 page copy returns Emily Ogden 13utler.

Grandchildren of deceased Cousins, Aunts, Uncles - some 42 odd.

Clause five grants mathilda K. Wallin i 90 000.

Crame lie bestows 14 legacies naming 16 people.
Contrary to previous grants, with 3 exceptions bequests lapse if recipient is deceased.

	\$ 1 000 \$ 2 000 \$ 5000 \$ 20 000	
# 6	krik Wilhelm Wallin	\$ 5 000
#10	Elizabeth A. Power of Dublin, if deceased to son	\$ 5 000
#11.13	bequests to persons "if in employ"	
	\$ 100 \$ 500 \$ 1000 \$ 5 000 \$ 10 000	
#12	John Roger - Chauffeur "if in employ"	\$ 5000
#13	Louise Klaer, tmil William Klaer or Survivor	500
#14	Charles John Robinson, Elizabeth A. Power	\$10 000

Trust fund - New York Trust Company

# Clause Seven lists grants to Institutions I grants to be paid in full

. Society for Relief of Half Orphans and Destitute Children	\$ 60 000
2 Corp. 13 rich 19 resbytærian Church - permanent endowment	\$ 25 000
3 Corp. Brick Presbyterian Church	\$ 25 000
y New York Homeopathic medical College free bed in Flower Hospital for Sister "Éliza Anna Butler 13ed"	\$ 7500
5 Home for Incurables "Even McNolly 13ed"	\$ 7500
6 pr. mathilda K. Wallin Vr. Maria L. Chard	\$ 50 000
7 New York suiversity	1100 000
Clause Light _ 1.f	
1 New York University 2 Union Theological Seminary in New York	\$400 000 \$150 000

If recidue is i 550 000 1/2 to thion Theological Seminary

## Clause Nine \_ 15. 15 grants 4.5.6.7.8 are paid in full, then

4	Church Extension Committee of Presbytery of New York	5 10	000
2	Board Home Missions	\$ 10	000
	Board Foreign missions	\$ 10	_
	Am. Watensian did Society	1 10	
	N. Y. Auxiliary	24	000
	Wilson Industrial School for Girls		-
		94	000
7	Children's Aid Society		000
25	union settlement disociation	**	000
9	Presbyterian Home for Aged Women	3. 5	000
10	Chapin Home Aged and Infirm	\$ 5	000
1.1	Mome - Consumptives	4 5	000
12	House of Mercy (Inwood)	\$ 5	000
13	13erry (chool (Ga.)	3 4	000
1 54	13 oy Conservation 13 ureau	2 5	000
	Assn. Improving Conditions of Poor	1 2	000
16	13 Lind "Lighthouse"	2 5	900
	National League on Urban Conditions among Negroes		000
10	Am. Seamen's Friend Society	7	000
10	Presby Sanitorium Albuquerque, N.M.	**	000
		20	
	mission kepers	**	000
21	Prison Ass'n	\$ 5	
22		5 10	000
	Turkegee Institute	5 5	000
24	utica Normal 4 Industrial Institute Mississippi	3 5	000
25	Northfield Schook	3 5	000

#### 16.16.16 If any property is left

fairmont College	Wichita, Kansas	\$ 10 000
Huron College	Huron, South wakota	\$ 10 040
Idaho College	Caldwell, Idaho	\$ 10 000
Jamestown College	Tamestown, North Dakota	₹ 10 000
13 erea College	13erea, Kentucky	\$ 10 000
Tusculum College	Greenville, Tennessee	\$ 10 000
Atlanta University	Atlanta, Georgia	\$ 10 000
Hastings College	Hastings, Nebraska	\$ 5 000
Albany College	Albany, Oregon	
Westminster College	Salt Lake City, Wah	\$ 5 000
whitworth college	Spokane, Washington	\$ 5 000
Billings Polytechnic	Billings, Montana	\$ 5 000

If grants 1-11 are paid in full whatever is left is given in equal shares to New York University
Union Theological Seminary

Clause Ten Legacies are free from tax or commission.

Clause Eleven Executors are empowered to lease or sell real estate at public or private sale.

Clause Twelve mathilda K. Wallin may continue to occupy without payment of rent for as long a period as necessary and Executors are to pay wages of servants she may "desire to retain".

The Executors are granted i 35 000 each in addition to legacies.

Clause Thirteen
"I hereby nominate, constitute and appoint my cousing
Willard Parker Butler and Franklin B. Kirkbride Executors..."

"I hereby revoke all former wilk and Textamentary instruments..."

Murse Ereda Carstens (if in employ) \$2500 Nurse Laura G. Spring (if in employ) \$2500

"Having sold my residences, No. 78 Park Avenue, New York City, and for meadow House at Scarsdale, New York and leased said residences at a fixed annual rental by written lease for the term of my natural life and six months thereafter 1 direct my executors to pay the rent

Signed I November 1926

#### Alexander 13 axter Crane

born 23 April 1833 died 16 April 1930

Mix will proved 14 may 1930 is dated 3 August 1917.

"I que, devise and bequeath to my four daughters Elizabeth G. Crane, Caroline E. Crane, Melen C. Crane, and Aurelia 13. Crane, share and share alike, my homestead house and land in the town of scarsdale ... containing about eighteen and eight hundred and thirty six one thousandths acres of land, more or loss, the said land herein intended to be devised to my said four daughters is described and set forth in the following described deeds:

mary m. carmar	Alexander 13. Crane	22	June		
			1881	996.	92
Lewis C. Popham	Alexander 13. Crane	4			
+Wife			1885	1069-	68
Sucan 13. Nelson	Laura C. Crana	9	May		
			1873	838-	450
Henry 7. 104kman	Laura C. Crane	27	Aug.		
				1285.	2

And I also give, grant and devise to my said four daughters, and their assigns, the right to use water from the spring and on land hereinafter devised to my son, as it has been used for years for the household, stable and other purposes, and as now connected on the premises with said spring

And I also give and bequeath to my said four daughters, share and share alike, all my household furniture and personal property and effects in my homestead house and including the horses, carriages, cows, hens and farming implements, and all other personal property on said premises so devised to them

I give, device and bequeath to my son, Alexander M. Crane, the house and the land, part of my homestead, where he now recides, and which was conveyed to me by Phebe Me Donald by a certain deed bearing date the 4th day of October 1883 in Liber 1033 of Deeds at page 300, subject to the right of my four daughters, as owners of my homestead, to the use of the said spring water as above provided. I also give, device and bequeath to my said son all that piece or parcel of land described as Plot 2 in the deed ... made by Henry 7. Dylaman, Referee, to Laura C. Crane bearing date the 27th day of August, 1892, and recorded ... in Liber 1286 of Deeds at page 2, and which last parcel contains about nine hundred and ninety-nine one-thousandths of an acre

Tako give, device and bequeath to my said son the old homestead house and land in the 70wn of 13erkley, in the County of 13ristol and state of Massachusetts.

I also give and bequeath to my said son, the gold watch and chain presented to me by the 85 th Indiana Regiment of Volunteers at the close of the Civil War and also all my law books, furniture, safe and property at the law office in New York City.

I give and bequeath to my daughter Laura C. 13 urgess, the sum of Twenty-five thousand 1201 lars, with interest thereon from my death."

A. 13. C. granted legacies ( 1 000 to Sisters Emma 12. 13issett Helen H. Arcais

Rebecca 1? Eastman

daughter in law Ruth Crane son in law Thomas F. Burgess

"as a memorial present"

Church of St. James the Less White Plains Hospital

\$ 500 40

nephew Alexander C. Eastman

niece Florence Bissett

niece Clara C. Woughty

Emil muens

T. Essie McMahan

\$ 300 to

Patrick Collins
Albert Forbell

\$ 1000 to

Grandchildren to be held in trust + invested until 21

Alexander C. 13 urgess
Thomas F. 13 urgess, ir.
Valeria D. 13 urgess
Alexander M. Crane
18 ichard Crane
Elizabeth Crane

" should child die, to parents"

Alexander 13. Crane appointed

his son Alexander M. Crane and his daughter Caroline E. Crane Executor and Trustee. Further, he designated his daughter Elizabeth G. Crane replacement "if either fail".

Wm. C. White John 12. Ross

witnessed the signing of the Instrument by Alexander 13. Crane.

Will 253. 279

Trinity Lutheran Church

In the year 1941 on the last day of February Caroline E. Crane and Aurelia 13. Crane signed the homestead and its surrounding eighteen acres to Wayside Estates Inc.

The veed recounts the bequest of Alexander 13. Crane that granted the premises to his four daughters.

The recital continues, narrows ownership exclusively to the Grantors. The one-fourth interest of Helen C. Crane was devised to her three sisters by her hast Will and Testament admitted to probate 12 January 1931 as Will in Liber 259 - 371. Elizabeth G. Crane devised her one-third share thereafter to her two sisters by her hast Will and Testament admitted to probate 18 October 1933 as Will in Liber 287 - 448.

3896-452

This single record only relates to Wayside Estates Inc.

On January 9, 1943 Pliny W. Williamson as Referee conveyed Crane holdings in Greenburgh and Scarsdale to Scarsdale Gardens, Inc. for \$ 125 150.

4046 - 369

The same year, 14 August, Scaredale Gardens, Inc. conveyed a part of the homestead property to Hazel Barton Me Clintock.

4086 - 460

when plazel Barton me Clintock in turn conveyed to Stonehouse Farms the last day of September 1947 the premises were a subdivision laid out in 62 lots.

from stonehouse Farms, on 29 march 1950, Trinity Lutheran Church of scarsdale took title to the Carmer .. Crane House. The 19eed signed by Maxel 13. Me Clintock was recorded 31 March 1950.

Holmhurgt, the Crane homestead, at Chase and Crane Roads is encircled by Stonehouse Road and Kingsley Lane.

When Colonel Crane enlarged the original house he built with stone quarried on the Crane Farm in Greenburgh.

With additions the house took on the form of a Cross a suitable symbol for converting, transforming the old house into a Church.

#### In Remembrance

Names taken from Death Records filed at Village Hall during the first half of the 20 Century recall longestablished folk who belong to transition years when farms and Estates were turned to House Lots.

Laura Harris 6 June 1859 \_ 16 June 1910

Theodore Schumaker 27 June 1843 - 2 Mar. 1912

Hiram King Benedict 8 Jan. 1837 - 13 June 1916

Totaph Carpenter Morrell
12 April 1860 \_ 31 May 1918

Mary T.W. Vickenson 4 Oct. 1851 - 17 Aug. 1931

Amma Atkinson Popham Fish 26 Oct. 1855 - 18 feb. 1932

Sarah Abby Ketcham 14 July 1853 \_ 21 Nov. 1933

Trade Sherman Lefturgy 28 May 1865 - 13 Dec. 1934

Warren 19. Cornell 25 April 1856 - 9 April 1936

Agnes S. Carmer 2 Dec. 1981 - 2 Sept. 1940

Gerard Fountain 25 Oct. 1862 \_ 27 Sept. 1944 Marie Obry

b. Lyons, France - 26 July 1910

Sarah I. Weed 16 April 1842 - 15 Sept. 1914

Laura Cornelia Crane 13 Oct. 1833 - 26 Jan. 1917

Alexander 18. Crane 23 April 1833 - 16 April 1930

Cornelius 13. Fish 3 Aug. 1854 - 19 Nov. 1931

Thomas F. Burgess 1 Nov. 1863 - 27 Dec. 1932

John B. Ross 31 mar. 1856 = 31 Oct. 1934

Tohn Hills Fastman 30 Jan. 1910 - 29 May 1935

Margaret E. (wartwout 8 vec. 1865 - 13 Oct. 1938

Éliza A. Fleming 24 Feb. 1868 - 12 Aug. 1942

Elizabeth C. Fourtain.
14 Mar. 1874 - 18 Sept. 1945

Cornell Descendants

The Cornell Family established in Scarsdale during early manor Days is represented still by descendants of Richard Cornell and Hannah Thorne.

1°0st card history pictures two of their Great - great - great - great - great Grandsons who trace ancestry to Peter, son of Richard 2.

Grandsons
of
George Cornell
of
Scarsdale

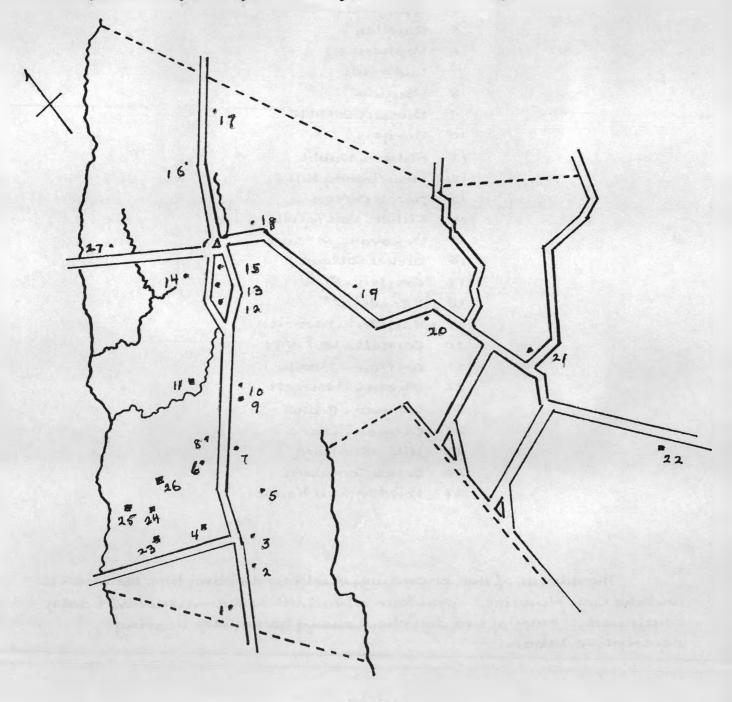
in Evergreen Forest near 13ronx River



Richard Cornell by his Will, 31 October 1756 proved 4 May 1757, ensured that his lands continue under the Cornell name. Long his Will held sway.

Amid relinquished lands old houses from farmhouse days stand scattered about next door to newer mansions.

Tantalizing glimpses of the revered scaredale treasures to be seen along early roadways return the 12 ast.



- 1 Cudner-Hyatt
- 2 Cudner- Weed
- 3 12 rake
- 4 Crawford Morris
- 5 120wsley
- 6 Popham
- 7 underhill
- 8 Waysida
- 9 13 urgess cottage
- 10 Burgers
- 11 fisher- 10 obbs
- 12 Strawberry Hill
- 13 Macob Carson
- 14 Eicher-Van Taccel
- 15 120novan\_Mecabe
- 16 wickel Cottage
- 17 Griffen-fish
- 18 "Angevine"
- 19 Hatfield-Morris
- 20 Cornell- Le Furgy
- 21 Griffen 13rown
- 22 Oksen-Bennett
- 23 Carmer Crane
- 24 Carmer Crane
- 25 Hill-Fleming
- 26 Caleb Tompking
- 27 Powder Mill House

The advent of the 20 Century marks no dividing line Isetween it and the Gay Nineties. Grandour attendant to Farms turned kstates continued. Maps of the day chart many home sites bearing descriptive labels.

Nathaniel Brown land belonging to Benjamin Archer was mapped Peach Grove Farm

The Old Farm of 13 enjamin Cornell as property of William Archer became Archer Place

Frances (ecor named his large farm Locust Grove

Lucius P. Eastman bought "Angevine" or " "ine Cooper Place" and built a house to replace the Bruen residence. Gate pillars marked Axon wold

Benedict Carpenter and Charles Carpenter chose the names

Elm Lawn

Elm Grove

The Griffen-fish House called

The Grange

belonged to Cornelius 13. Fish.

Parcel No.9 while wickel owned was known as

Cedar Hurst Farm

The plot of fisher-Dobbs land that became

Strawberry Hill

of William 1? Tompking was renamed by Bertha M. Windmill Hilhome

Benjamin F. Butler built his estate

Maplehurst

on land once part of the Monathan Griffin Tompking farm. The mancion of Charles Butler was

Evergreen House

his fox meadow Estate Evergreen farm

John Carstensen named his property

Old Orchard Lodge

7. v. Mc Kune, a daughter of Madam Obry, lived at the corner of 12 rake and Heathcote Roads at

Sunny 13 rae

12. A. Wood called his old home by the 120st 120ad.
Crest Lawn

A near by neighbor C.W. montgomery owned four acres

Sixty acres, formerly Cudner-Weed, are charted G.P. Nekon Locust Farm

Holmhurst

identified the Crane homestead the much remodeled carmer house.

The selfsame years came under the spell of changing times. It farm after farm vanished, so too, flourishing landed estates also surrendered. One by one they became the property of speculator and Developer.

1925 March 23
the for Meadow Estate of Charles 13utler was signed to for Meadow Estates by Emily 0.13utler.

2558 - 263

The amount entered on the Deed, (100., is magnified by Internal Revenue Stamps required and affixed

1 for \$ 1000.
3 for 100. each
1 for 10.
1 for 3.
1 for .50

And a mortgage weed bearing even date for 1 067 200.

2323 - 377

Sixteen years thereafter the mortgage cleared 175 Releases given for meadow Estates.

48		29	May	8 July	1925	16
Roleaces	Emily 0. 13 utles		1925	1927	1926	19
					1927	1.3
9		3	Nov.	6 April	1927	.3
Releases	Franklin 13. Kirkbride Executor of Fmily 0. Butler		1927	1928	1928	6
	Executor of Emily O. Butler					
6		9	May	24 . Tuly	1928	6
Releases	New York University The Amion Theological Teminar		1928	24 . Tuly 1928		
	The union Theological Teminar	4				
24		31	July	9 Feb. 1935	1928	7
Releases	New York University		1928	1935	1429	27
					1430	8
					1931	5
					1932	2
					1933	2
					1934	2
					1935	1
30		12	March	8 Oct.	1935	4
Releases	Samuel M. Goldsmith Uolder of mortgage		March 1935	1937	1936	12
	Holder of mortgage				1937	14
28		21	April	11 Aug.	1938	5
12eleases	Fred M. Stein		1938	11 Aug.	1939	14
	Fred M. Stein Substitute Trustee				1940	.3
					1941	6

Open House Day sponsored from time to time on special occasion unlocks old doors. Owners graciously enable the quest\_visitor to live, to relive days of yore.

## Gunyses from the Past

Owners of Scarsdale Veritage Yomes in Bicentennial Year

	Cudner - Hyatt	937	Post	The Scarsdale Historical Society
2	Cudner - weed	972	Post	Mrs. Emanuel Gerard
.3	ve lancey. Brake	1000	Post	Metime. Leonard C.R. Langer
4	Crawford - Morris	60	Crane	12r.+ mrx. Robert 13. Nemeroff
5	Rowcley	37	10 rake	The Scardale Womans Club
6	1ºopham	1015	Post	Met Mrs. Robert J. Abramson
7	Underhill	1020	Post	Mayma Edwin a. Curran
8	Wayside	1039	Post	Village of scarsdale
	13 urgess Cottage	2	13 urgess	May Mr. George S. Gordon
10	Waring-13urgess	.3	13 urgess	Mr. 1 Mrs. Robert R. Kingsbury
11	Vail-Tompkins	42	Olmsted	Mr. Mr. Eliot Fremont-Smith
12	fisher - Dobbs		Tompking	Mr. Mr. Carl H. 17 orzheimer 3d
13	Tompking veith	32	Tompking	mr. + mr. Frank Veith
14	Fisher-Van Tassel	40	Cohawney	
	Carcon - Ward		Tompkink	Mr. + Mrs. 7. Michael Hammer
	Donovan - Mc Cabe		Post	Dr. + Mrs. Theodore Cherbuliez
17	wickel Cottage		Post	
	Griffen - Lich		mamaroneck	Dr. T.F. + Dr. T.C.N. Holland
	cooper. Bruen. Eastman		Mamaroneck	Mr. + Mr. Wavid 13. Carmel
	Hatfield - Morris		mamaroneck	mr.+ mr. Robert G. Matthews
	cornell_hefurqy		mamaroneck	May mrs. Borah 7. White
	Griffen - 13rown		Mamaronock	Dr. + Mr. Edwin C. Weinraub
	Olicen_13ennett		Elmdorf Drive	
	Carmer - Crane	3.5	Church Lane	mr.+mrs. Harold Haidt
	Carmer - Crane		Crane	Trinity Lutheran Church
	Hill Fleming Cottage	4	Rectory Lane	mesma. 13 rad Porking
	Powder mill House	6	Fountain Terrace	met mrs. Alan Shulman

What destiny awaits is secret. Fach olden house still defies the grasp of Time as it stands undaunted on the edge of the Future.




Cudner-Weed House 972 Post Road



13 Post 12 oad

Tompking House
42 Olmsted
Site of Vail House
13 inthplace
of
Daniel 12 Tompking





Hyatt - Hadden - Varian Spencer - Butler - Village



Miss Carrie Drake C. 1880



Old Mulestone reset in protective boulder reminds of the days of 1°0st Rider and Stage Coach



Ferncliff House Site of De Lancey Tenant House Drake Homestead 1000 Post Road



Tompkins Donovan McCabe
1209 Post Road



Rowcley William Bailey Lang 37 Drake Road



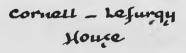
Griffen-Fish Home



The Grange



Morrell House out Mamaroneck near roadway



Mamaroneck and Saxon Woods Roads 257 Mamaroneck Road



crawford - Morris House

In 1907 on 23 July Popham hairs G. Morris Popham, Eliza H. Popham, J. Lanox Popham and L. Hosford Abel as Executor for Lydia Abel, formarly Lydia Popham, sold 60 Old Orchard Lane homestead of the late William Hill Popham.

The house that perpetuates memory of samuel Crawford and which after brief tenure by Sands Raymond is distinguished as the home of the Honorable Richard morris had added to its provenance nigh unto a hundred years of Popham ownership when it became property of Theodora Platt.

The name of 1 latt whispers 1 opham.

încodora Platt

great granddaughter of major William Popham through William S. whose daughter Laura Sherbrooke Popham wed Lewis Canfield 17 latt.

The Popham name lingered, persisted, cast lengthening shadow for "miss Platt" spoken with deference usually evoked the addendum "a Popham descendant".

Theodora Platt in after years diminished her holding, sold off land surrounding the historic house.

She conveyed

to the Village of Scarsdale 1941 April 7
option 3911. 464
Oct. 17
3966. 240
Oct. 28
3957. 244
to Stephen L. Angell 1946 May 31
4391-152

31 may 1946 Stephen L. Angell Conveyed a portion of his purchase the part that bordered on Popham Road to Trustees of Scarsdale Friends Meeting. 4390.389

6 November 1947 Theodora Platt betokened the end of allied Popham Family ownership. Her will sounds the knell.

"All the rest, residue and remainder of my estate both real and personal --- I give, devise and bequeath to my nephew (tuant 10 ean Platt and to my niece, Laura Platt 13 rown in equal parts, share and share alike."

Further, the names the devisees her Executors the son of her brother William Popham Platt and the daughter of her brother Lewis Canfield Platt adding

"I hereby authorize and empower my executors as such to sell any and all real estate of which I may die seized and to give a good and sufficient deed or deeds therefor."

Proved 15 September 1948

Will

II July 1949 Laura 12 latt 13 rown of White 12 lains and stuart wean 12 latt of Sharon, Connecticut as Executors signed a 1200d of Sale to Cornelius 13. 12055 of 5 Heathcote Road. The sale of 60 Old Orchard Lane for \$ 17 500 was recorded the day following identified as 60 Crane Road.

13 oundaries are described with reference to a 1914 Survey Map No. 2109 and to land sales by Theodora Platt.

"--the northeasterly corner of Lot 17 as shown on said map. Thence along the southwesterly side of Crane Road (.51°37'20" £.191.77 seet to a corner; thence along land of the Village of Scarsdale (.22°14'30" £. 284.09 feet, thence along land of Stephen L. Angell N.74°40'50" W. 218.81 feet to the southeasterly boundary line of Walnut Grange as shown on said map; thence along said boundary line the following courses and distances N.25°41'40" £. 5.85 feet; N.22°50'30" £. 126.27 feet and N. 29°56' 40" £. 233.76 feet to the southwesterly side of Crane Road and the point or place of beginning. Containing in all an area of 1.54 acres more or less."

4760 - 467

Transfer from long established family lines quickened anew an awareness of the significant place of the Crawford Morris House as Scandale Heritage.



A Game Table stands within the bay window which faces West.



A Pair of Globes
set in floor cradles
made by T. and W. Cary
Celestial 1799
Terrestrial 1806
adapted to year 1800
features track + discovery
of Captain Cook, Vancouver
and L. Pérouse.



While repairing the old house pur and Mr. Ross found the original ceiling beams lying on a vacant lot next door.

from the junk heap they retrieved and replaced the discarded timbers.

restored and invested with fitting elegance
The Front Parlor



The fireplace with mantel adorned by carved griffing is one of nine and numbers among the five restored.

The Back Parlor



The low 13 ench Seats are furnishings from the Morris Home.

The 13 reak front hower a collection of rare fam.

Off the Back Parlor is the Library. Startling the contrast. From French windows that overlook Post Road to window shutters hung inside and painted rose pink. Decorated porcelain knobs pull open the shuttered doors of the corner cuplocard which conceak the Television Set. Over the fireplace mantel hangs a picture of Clive marching into India. Constructed with pressed paper the representation resembles an ivory carving.

13 eyond is the Kitchen - modernized. Long ago it located on the ground floor.

The Dining 1200m to the left of the Hall and opposite the Front Parlor is in the house section toward Crane 120ad.

The large oval rug matches the wall color.



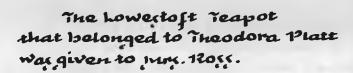
Out of view

the light above the table

designed like

four old style lanterns

the Hunt table in the bay window





Out of - doors invades the room. Each window portrays a landscaped setting of changing beauty that becomes part of the singularly gracious room.

Upstairs

The Master 13 edroom with double windows that face toward Popham Road occupies the front section of the house.

Wallpaper in an unusual shade of blue makes the room at once arresting and charming.

The fireplace lends additional loveliness. Above the mantel hand Pennsylvania German Fraktur Certificates of Birth and Baptism. Ornamental Folk Art inscribed for Martin Heitler, for David S. Bower was chosen to accentuate Time related years.

A mahogany sewing Table of master craftsmanship beside a comfortable chair wasts return of the mistress.

Off the bedroom a small living room is furnished as part of the large room. The floor boards, the original flooring, are fifteen inches wide.

Next to the master 13 edroom is the Guest Room. Its floor is restored, laid with pine boards which once were attic floor.

A long hallway extends through the opposite end of the house, stretches like a corridor of Time. Authentic the quide posts old floor boards to modern bathroom candle light dimmed by electric glow fireplaces no longer in use

small rooms to left and right remind of missing folks to whom they once belonged. A collection of miniature toys entivens one. A sampler stitched more than a century ago is prize of another.

Lured to peer out the old style gable windows the framed glimpses with startling suddenness give back the 12 recent, betray many a bygone year.

Views to the East, views to the West replaced. Change takes over both within and without.

Down the front stairway makes return into the Entrance Hall that bids welcome and farewell.

Linger, fix in memory its captivating beauty.

Hoseate gleams from the glass shade of the hanging lamp reflect, repeat in the wall covering. The wory tinted background of the paper is patterned with rose colored design.

The fireplace fascinates. The mantel shelf is carved with a deep border of alternating cubes in checkered rows.

Opposite, a decorative wall clock ticks Time away.

13 eyond the threshold within the shelter of the stoop a bronze tablet is affixed beside the old 10 utch door.

THIS HOUSE

WAS BUILT 1766 13Y

CAPTAIN SAMUEL CRAWFORD WHO HERE

ON OR ABOUT OCTOBER 23,1776

ENTERTAINED AT LUNCHEON

GENERAL GEORGE WASHINGTON

ON HIS WAY TO WHITE PLAINS

1790-1810 IT WAS THE HOME OF RICHARD MORRIS
CHIEF JUSTICE OF THE SUPREME COURT
OF THE STATE OF NEW YORK


SCARSBALE WASHINGTON BI.CENTENNIAL APRIL 30, 1932

Tradition, old tradition only, supports the reference to Washington recorded in Scharf prefaced by "it is said". Accepted by some, it is declaimed by others.

A Veranda girdles the south and East sides of the house and roofs a sheltered portice for ground floor rooms that nestle against the hillside.



The Cold Room
with stone floor and great beams.
The door allows ventilation
that helps preserve provisions.





The fireplace in the Original Kitchen

furnished in Colonial setting

At the fireside, it is believed Samuel Crawford

contemplated, planned his role in the forthcoming struggle

for Independence.

Conflicting, contradictory accounts entangle truth and misconstrued fostered belief that the house built by samuel Crawford was incorporated within the Morris homestead.

"The mankion erected in 1790, is a spacious wooden structure, and occupies a very secluded position in a picture sque hollow, surrounded by groves of locust trees. The Bronx enlivens the estate upon the west. Here is situated a valuable mill seat, once occupied by an extensive beaver dam. The calm solitude of this beautiful spot is increased by the overhanging woods and the low murmuring of the river over its stony bed.

1301ton, 120bert. The History of the County of Westchoster from its first Settlement to the Present Time.

p. 123 Volume II 1848

Allan M. 13 utler wrote

"... on the 13 ronx Kivar ... are the ruins of a grist - mill and its dam ... built prior to the Revolutionary War and was used as a grist and saw-mill, a dam about sisteen seet high intercepting the river at this point and surnishing good water power. This belonged to the estate of the Honorable Richard Morris, whose home was not far distant, and one Crawford by name was employed as miller. Here was the timber sawn out of which the Morris house and several others of the old mansions were built...."

Scharf, A. Thomas. History of Westchester County.

p. 661 Volume I 1886

And again

"The morris House ... Although more than a century and a half old, ... still stands firmer and stancher than many a more modern building. The mansion was constructed about the middle of the last century by a man named Crawford, the material being prepared at the old saw-mill heretofore mentioned. The frame is composed of oak and locust, with oaken joists and is covered with cedar shingles put on with wrought-won clinched nails."

scharf, T. Thomas. History of Westchester County.

P. 673 Volume 7 1886

Frank L. Crawford in his book relating family history names Samuel Crawford the builder. He cites convincing proofs that the house was not materially changed after its sale by the Executor of Samuel Crawford. He concludes, substantiales with a footnote

"The tradition in the Popham family is positive that Richard Morris did not build the house." "Morris D'Camp Crawford and His Wije Charlotte Holmes Crawford."

1939



only the Waterfall remains to mark the mill Site owned by Richard Morris.

The mill associated with the Scarsdale estate belongs strictly to morris and 1°opham years.

With marked contract curvives

On 10 December 1952 Cornelius Ross gave a Warranty Deed to Élaine L. Ross, his Wife. The record was entered 26 December 1952.

5168. 283

At the year's end in 1964 - 10ecember 30, Elaine 12011 conveyed the Crawford - Morris House to 12obert 13. Nemeroff and his Wife 13etty 3. Nemeroff.

6479 - 239



Richard Morris

The house on which a bust of fame settled the home of or and mrs. Robert B. Nemeroff

Theirs to cherish
Theirs on which to lay their touch
Theirs the house to which
descendants of Samuel Crawford
make unexpected return

Symbolic of dedication which ownership demands is throw back.

With broken (word Richard morris declared allequance to the cause of Independence. The shards signify that only matching servor suffices in the care and preservation of the old house now become a Scaredale heritage treasure.



Old evergreens stand sentinel\_like over 60 Crane 120ad

as in day of 60 Old Orchard Lane

as in day of Richard Morris



Swaying branches Sigh Samuel Crawford

then hang motionless drape in silence

# Popham House















The state of the s



Annie 11. 12 opham Executors

Cornelius B. Fish

Annie Fleming Popham

Lawrence Dunham

25 Mart

1907

17 500 4.372

acres 1797. 67

Lawrence Dunham

Athelais 12 unham

26 Mar.

1917

5 Plot 100 Vol.28 p.28 2163, 31

margaret 13. Ediall Thomas E. Tancon, Tr. Executors of Athelais Dunham

Dupuy F. Cayce mary Elizabeth Cayce 1 Fab.

1949

\$ 34 000

4716 - 279

Du Puy F. Cayce Mary Elizabeth Cayce his Wije

Robert J. Abramson Hilda Abramson his Wife

15 Feb.

1957

\$ 47.500

5675 - 69

1º awder Mill Home

10 1444 1910

Émily 0.13utler and Scarsdale Éstates Signed a long, detailed Agreement regarding certain Lands that Charles 13utler and Welcome G. Hitchcock had held in common.

1925 - 40!

1 auly 1910

Emily 0.13 utler conveyed all her undivided one-half interest in the premises shown on a "map of property belonging to the Scaredale Estates and Emily 0.13 utler" situated in Scaredale and Greenburgh.

1925. 412

1 muly 1910

with full title verted in scarredale Estates as owners of Powder Mill Property 65.193 acres and 13yrne Property 6.579 acres the company executed a Mortgage 12eed to Emily 0.13utler for \$82.391.25 to secure payment of the purchase money.

Mortgage 1.574-298

134 1910 that Powder Mill Property no longer prompted use of the name of Haubold. The plot was sold and mortgaged as "White Property" formerly owned by John s. Coles. Nonetheless the mansion built by E.F. Haubold appears in Deeds of release and sale.

3 Dec. 1912

A modified Agreement signed by Emily 0. 13usler
to scarsdale Estates includes reservence to the house — then
"the so-called Greenacres Tea House
now existing and maintained --- " 2010-19

18 Nov. 1913

The 190ed for release of 32.453 acres sets bounds with mention of the house under "rented" name.

"13eqinning at a point by the intersection of the northerly line of Fenimore 180ad.

(formerly Fisher Street) with the westerly line of a private road running northerly between fountains and Old Leggo Mansion..."

ine fate of the Powder Mill House under ownership of the Scarsdale Estates is told in the Deed whereby they conveyed the mid 19 Century Mansion on 12 April 1918 to Dixon 12yan. Fox.

Tex land diminished to house lot size

"BEGINNING at a point on the easterly side

of Fountain Terrace, distant 167.71 feet northerly

from the intersection of the northerly line

of Fenimore 120ad with the easterly line

of Fountain Terrace ---

The said premises are conveyed subject to a cortain lease at \$ 125 per month given by the party of the first part to mus Flixabeth O. Toombs, expiring October 1st 1918.

It is understood that the party of the first part is to lease said premises from the party of the second part for a term of three years from October 1st 1918 to wit: October 1st 1921, at a monthly rental of \$ 150\_\_\_ with the privilege of terminating the lease October 1st 1920."

Fountain Terrace - the name alone endures.
The 30 foot wide private road runs from Greenacres Avenue.
134 common consent of owners of the four houses along it
the roadway comes to a 120ad End 100 feet from fenimore 180ad.

A short stroll to Northward remain relics, mere pawns of Time, which link the stucco covered house to the Past.

The wooden mill wheel beside the mill 12ace



At the home of Mr. and Mrs. Alan Shulman the old house ventures a Juture highlighted with headlines.



#### Powdermill Previews

#### Old Landmark Put to New Use: Scarsdale Mill a Recital Hall

In 1840 a stone house, now 6 Fountain Ter., was the industrail center of Scarsdale.

Now, 120 years later, the same house is destined once again to become a village landmark - this time as a musical center with unique potentialities!

"Powder Mill House" was built in 1840 by E. F. Haubold, owner of Scarsdale's, leading Civil War industry, the powder works, which provided powder for the govern-ment in the Mexican War in 1846, as well as dynamite for the building of the New York and Harlem Railroad.

Today Powder Mill House has a new owner, Alan Shulman. prominent American cellist and composer, who plans to restore the cultural heritage of his historic home. The house will provide a setting for Powdermill Previews, a series of informal musical evenings designed to give professional artists an opportunity for per-formance prior to public appear-

"I plan to make this house a showcase for talent," Mr. Shul-man explained recently. "The idea came to me when one of my colleagues mentioned that he had to start doing some intensive work on a forthcoming recital. I asked him how he would like to try the program out at my house-and he jumped at the chance!"

Powdermill Previews was inaugurated early in September when the violinist Charles Libove, a member of the Paganini Quartet,

gave, a concert. It will be continued with a recital by David Sover, cellist, and Harriet Wingreen. pianist, both members of the Musical Art Quartet, on Saturday evening, Oct. 29, prior to their Town Hall recital on Nov. 18.

Space Limited

Due to limitations of space in the music room of this old house, the audience must of necessity be select. Although he now terms himself "a poor man's master of reremony" and proposes merely to introduce the artists, Mr. Shulman is himself a distinguished performer.

Alan Shulman is perhaps best known as a composer, listed in both Who's Who in America and Baker's Biographical Dictionary of Musicians, where he gleefully points out that an alphabetical index gives him the distinction of appearing between Shostakovich and Sibelius, His orchestral and chamber works have been performed and recorded by leading

In addition to these he has written the music for a documentary film series and other incidental music.

Educational Music

His latest interest is in the field of educational music and he recently completed a group of piano pieces for this use.

"Now that my own kids are growing up, I am very conscious of the need for good teaching material," he says.

His 11-year-old son, Jay, a student at the Scarsdale Junior High School, is studying cello, while 9year-old Laurie, who attends Greenacres School, has been studying piano since she was five.

The two youngest members of the family, Marco and Lisz, find that music is an equally important part of their lives. Their mother, the former Sophie Bostlemann, is both a pianist and progressive music educator. She met her husband when they both held fellowships at the Juilliard School of Music

Mr. Shulman, a native of Baltimore, where he studied at the Peabody Conservatory of Music. came to New York City in 1928. He was awarded a New York Philharmonic Symphony scholarship in 1929 and a Juilliard Fellowship in 1932, where he studied cello with Felix Salmond and composition with Bernard Wagenaar, graduating in 1937.

He joined the Kreiner String Quartet in 1935 and was cofounder of the Stuyvesant String Quartet in 1938, making numerous recordings with both groups. A charter member of the NBC Symphony, he played for 17 years under the direction of Arturo Tosca-

Dedicated as a showcase for promising young talent, the historic stone house, which he has owned for less than a year will also contain his own studio, where filing cabinets filled with manuscripts line the room and photographs of the greatest artists in the world of music cover the

#### Private Concerts Set In Scarsdale

of private concerts will be initiated in Scarsdale at the historic Powdermill House, now the resi-dence of Mr. and Mrs. Alan Shul-

In the course of their activities, the "Powdermill Previews" were created by the Shulmans.

Mr. Shulman as composer and 'cellist, and Mrs. Shulman as progressive music educator, work with gressive music educator, work with many artists who give concerts and recitals in New York City. These artists are aware of the importance of a "test run" — the breaking in of a program prior to a public appearance. The Shulmans are placing Powdermill House at their disposal for "test runs" for an invited audience. Previews" are planned annuallys Three or four "Powdermills".

Three or four "Powdermille The invited guests will consist of people active in Greater New York music circles.

York music circles.

David Soyer, 'cellist, and Harriet Wingreen, pianist, will play a sonata recital at Powdermill House October 29. They will play the same program at Town Hall November 18. Charles Libove, violating winner of the Fragra Mem. linist, winner of the Enesco Memty or nearby villages in the com-Bucharest, 1958, and Nina Lugovoy Libove, planist, will be heard January 8. They will play at Judson Hall January 10.

#### Powdermill House Begins A Second Season of 'Prevues'

SCARSDALE-

The Powdermill House, 6 Fountain Terr., is inaugurating its second season of "prevues" tomorrow, Mr. and Mrs. Alan Shulman, owners of the historic landmark, have invited Miss Evalyn Steinbock, cellist, and Miss Beverly Shuler, pianist, to preview their Town Hall recital scheduled for

Miss Steinbock is the daughter of Mr. and Mrs. Reuben Steinbock of Buckingham Apartments, Eastchester. She received her early training at the Manhattan School of Music and the Juilliard School where she studied with Leonard Rose. In the first competition spon sored by the Violincello Society of the Mexican and Civil Wars.

New York in 1959, she was awarded first prize, an honor which sent her to Zermatt, Switzerland, to study with Pablo Casals. Miss Shuler attended the Con-

cordia Conservatory of Music in Fargo, N.D., and has studied at the Yale School of Music and the Matthay School of Music in England. Their program will include works by Bach, Stravinsky, Beet-hoven, Chopin, and a first New York performance of a sonata by English composer, Racine Fricker.

The Shulman home was built about 1840 by E.F. Haubold, a German political refugee, who bought 80 acres of land and harnessed the waters of the Bronx River for the manufacture of gunpwder used in blasting a path for the Hudson River Railroad and in The front 1000 with double panels swings on original hinges. Framed by four top lights it is a study in elegance with silver knob and key.

side Wings, Walls 18 inches to 2/2 feet thick, large entrance Hall, double 1000% once hung with strap hinges, 12 foot Ceilings, casement Windows, deep "reveals" at Windows and Doors, oak Floors, 5 brick Fireplaces, 3 Chimneys keep, repeat with special charm the original House.

The recessed Porch with brick floor measures 81/2 feet x 32 feet.

The original Kitchen, the width of the Hall and North Room, is now the Pantry.

On the second floor a wooden bridge leads to a Terrace Garden which is 10 feet higher than the graded front lawn. The footbridge spans a narrow areaway that varies in width from 4 feet to 10 feet between the house and the retaining wall.

The grounds of the house plot 150.60 feet x 93.7 feet still retain an old reservoir about 15 feet square made of brick and cement.

Water brought by gravity from 13 ronx River supplied the fountain in the formal Garden along the Parkway.

This, too, has slipped into history.





The Powder Mill House 6 Fountain Terrace

from afar the impressive stone house is unmistakable with its great stone columns.

conveyed by

Marian O. Fox

40

Herrick 13. Young

27 Oct.

1945

1308. 49

Herrick 13. Young

10

William G. Connaughton

20 Jan.

1955

5418 - 50

William G. Connaughton

10

Alan Shulman

Wife sophia 13.

8 Oct.

1959

Liheage Acres

As part of Cornell Lands title to the portion that includes 13 oulder 13 rook was bequeathed by Richard Cornell to his for 13 enjamin Cornell.

will Nyc. Liber 20-251

Benjamin Cornell in turn deviced the farm to his son Benjamin Cornell.

WILL N.Y.C. Liber 28. 62

The "New" Farm so called was one of three farms
13 enjamin Cornell and his Wife Permelia Cornell assigned to William H. Cornell and Thomas H. 13 urling on 10 January 1833.

The Assignees sold all three of the Mortgaged Premises the same day.

13 enjamin Cornell

+ Wife Permelia

Assignees of

to

Thomas Ketchum

May

1833

119.1.23 acres

51 \_ 192

William Morrell, son of John and Jane (prefarland) Morrell married Sarah A. one of the four Ketchum daughters.

After the death of Thomas Ketchum

Sarah A. morrell

Phebe S. Ketcham

Boreas S. Ketchain

Mary £. Ketcham

only heir at law of momas Ketcham

10

Elijah Tompkink

12 April

1859 \$12000

119.1.23 acres

Elijah Tompkurs William Morrell 12 April 1859 12 000 119.1.23 acres 405 - 433 Thomas K. Morrell mary Anna morrell Joseph C. Morrell 23 Jan. part of farm 60 acres 1885 1055 - 416 North of Road Toseph C. Morrell Sarah A. Morrell Widow Marianna Morrell 5 march 1888 < 4 500 65 acres 1131 - 422 marianna Lange Charles Morton 30 Sept. 1909 \$ 1. 65 acres 1888 - 226 Charles Morton

inlink O. Lange Marianna M. Lange

30 Sept.

65 acres 1909

Marianna M. Lange made a Will, drawn by Gardenhire and retmore. The fee including the service, & 250., was not paid. Julius O. Lange refused payment. The petition states he is named the sole executor and the sole and only legatee.

WILL 1911 - 535

inree mortgages

marianna, m. Lange 26 march 1909 \$ 15 000 to Laura C. Crane 1512 - 308 Julius O. Lange marianna Lange 1910 5 10 000 to 13 aroness 1577 - 362 Rosa Von Zimmerman Julius O. Lange, Widower 28 feb. 1914 & 7 000 to Laura C. Crane 1707 - 150

The mortgages were reassigned several times and at length satisfied - February 1926.

Fulius O. Lange

4 Wife Louise 13. Lange

Robert Gardner Mc Gregor

+ Wife

Lona Lydia Mc Gregor

14 fab.

1916 \$ 100 64.384 acres 2108 - 7

The same premises were released and conveyed by

Edmund S. Twining Giraud F. Thomson

Robert Gardner Mc Gregor

+ Wife

Lena Lydia me Gregor

13 May

1924 5 1.

Robert Gardner Mc Gregor + Wife Lena Lydia Mc Gregor

Peter J. Mc Keon

22 May

1924 \$ 100

2501 - 306

1ºctor J. Mc Keon

4 Wije kuon 13. me Keon

Christopher T. Chenery

22 Nov.

1428

2902 - 420

Pater 7. Mc Kaon

+ Wije Ellen 13. Mc Keon

Christopher T. Chenery

9 13ec.

1930 \ 38000 4.3 aerec 3111 - 69

Christopher 7. Chenery

Boulder Brook Club Realty Corp

27 march

1931

3131 - 375

same as 3111 - 69

Peter A. Mc Keon

+ Wife Ellen B. Mc Keon

13 oulder 13 rook Club

Realty Corp

17 March

1931 4 10

Peter A. me Keon

+ Wife Ellen 13. Mc Keon

10

Saxonshire Country Chib

6 march

1930 \$ 100 7.313 acres 3014 \_ 101

Satonchire Country Club, Inc.

10

Boulder Brook Club, Inc.


14 Sept.

1931 \$ 1. 3181 - 21

## Colonial Treasure



400 Mamaroneck Road



Center Hall

from noor



Front Door



Back Door



"rainway




molding wining Room



Noutheast Chimney Base in Actic




Southeast Side



fireplaces




Chimney Baje 1042



Stairway to Attic



Attic netail



Southeast Corner



Plaster



foundation Detail

1043

### Home Again



some years ago a little old lady out of the Past walked up the path, knocked on the door and requested permission to step into her childhood home.

The return of the great granddaughter of Bavid Weed quickened memories to share.

the it was, minnie A. Wiles, who sold the homestead.

me house, old when wavid weed bought the fast portion of the cudner farm was built in once upon a time years.

When sold by Minnie A. Wiles in 1920 the house then was but a dozen years short of centennial status under Weed Family ownership.



Home remained - both changed and unchanged.

As seen on the return visit the old house from manor Days standing between Ferncliff and Edgewood Roads has become 972 Vost Road.

The Stair Door off the entrance hall remains as of old.

familiar again the fireplaces, all three built around the great central chimney.



Entrance Hall



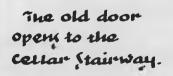
Living Room



Library



Dining 1200m



Recollections ~ quotes from a Letter of 1962 written by Louise 13riggs september 24 to Mary Andrews pictures the house of Cudner-weed years.

"-- before the Edgewood section was developed and before Edgewood road was made I distinctly remamber the double row of trees and the signs of a former drive way

we made some structural repairs a new roof and extensive work done under the house to repair damage

the area under the dining room was dug out to be a crawl way

we extended the wood shed beyond the kitchen to provide a photographic dark room

we built the large closet in the small room off the dining room

the closet opening off the central hall was made

we did nothing to the two front rooms

we found the cupboard doors that had been removed from the dining room dish closet when glass doors were put in

stairs went up into open attic with two front bedrooms both only finished in part

there were remains of old slave quarters in the open attic low ceilinged latter, hand-hewn and cowhair plaster sagging and falling down "

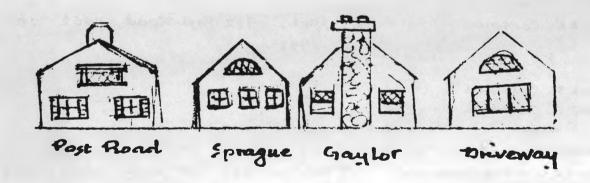
Minnie A. Wiles			
40	47.64		44/2
Edward V. Conwell	23 Suly		2267 - 441
	1920		
Liewnoe Holding Corp.			
64			
Edward V. Conwell			
40		Lot 24 13 lock 4	
Ferris Briggs		soction 11	
Louise M. 13riggs	1 April	972 Post Hoad	3579 - 424
2,41	1937		
Farris 13riggs			
Louise M. Briggs			
10			
melville K.Gill			
Evangeline C. Gill	12 10ec.	972 Post Road	4472 - 427
	1946		
melville K. Gill			
Evangeline C. Gill			
10			
Alan 12. Cartoun			
Anne C. Cartoun	29 Sept.	972 Post Road	4562 - 280
	1947		
Alan R. Cartoun			
Anne C. Cartown			
10			
George W. Huldrum fir.			
marge Gordon Huldrum	17 Nov.	972 Post Road	5157-121
	1952		
Coanso 12 Maldrens To			
George W. Huldrum Tr. Marge Gordon Huldrum			
xo			
Emanuel Gerard			
Judith Gerard	24 July	972 Post noad	5932-125
	1959		- /c / - /
	, 10-1		

Gone!
Frank G. Swartwout incorporated, preserved the old house made it part of his homestead when he built a new section fashioned of wood and stone.



Barker- [wartwout House

The gables shingled in patterns of scallop and diamond shapes are individual in design.



A driveway North of the house marked at Post 120ad by tall stone laid pillars crosses to Gaylor 120ad.

Thereby the swartwout House is designated 906 Post 120ad
165 Gaylor 120ad

A front door facing the driveway opens into a large hall, a reception hall with a fireplace decorated with marble. The bay window has a window seat. The stairway is designed with raised landing. The spindles of the banister and the woodwork are carved. Another door opens on the south.

To the right of the hall is the hiving room with a high wooden dado painted white. Around the fireplace is red Italian marble. The windows overlook Post Road.

The Dining room with its many windows is on the left of the hallway in the stone part of the house.

The North was built in 1905. 13 ack rooms were added in 1935. Improved and remodeled the house came to have 12 rooms, 72 windows and 39 doors, 6 fireplaces and 3 Chimneys.

The entrance from Gaylor Road leads past the garden and to the oldest part of the house. The Kitchen and Pantry Center around a large chimney. The old fireplace once used for cooking has long been closed. From the South door of the Kitchen a stone walk is laid to the Well.

Steep stairs lead to the Cellar. Great hand hewn beams in the basement and in the attic indicate the age and shape of the original structure.

When the house was built there were four Dutch doors. When the house was repaired the Dutch doors were taken down and placed in the attic.

The old house is invested with mystery however questionable. Lore added a secret passage its entrance long lost sealed off by Time presumed to be in the wall back of the furnace.

After 44 years of Swartwout family ownership the house that remained the authoritic representative of Parcel No. 13 was again sold.

Sold at auction.

Charles M. Wavis

Referee

The 13 owery Savings 13 ank

7 feb. Lots 3494. 165

1936 < 15 000 17 18 19 20 21 22 42 43 44 45 46 47

13 Lock Two

The 13 owery (avings 13 ank

NO

John K. Batstone

17 Oct. Lok 3869-488

1940 ( 100 17 18 19 20 21 22 42 43 44 45 46 47

Block Two

John 16. 13 atstone

40

Lauchlin Curria

+ Wife

12 orothy 13 acon Currie

8 July Lots 4418. 130 1946 \$ 100 17 18 19 20 21 22 42 45 44 45 46 47

Block Two

Lauchlin Currie

t wife

10 orothy 13 acon Currie

John 19. Durand

+ wife

Dorothy M. Durand

21 (opt. Lots 4907. 151

1950 \$ 100 17 18 19 20 21 22 42 43 44 45 46 47

Block Two

The Certificate acknowledging the sale was given by Lauchlin Currie in the City of Bogota in the Republic of Colombia on 21 September 1950 at the Embassy of the United States.

Dorothy Bacon Currie made acknowledgment of the sale 27 September 1950 before a Notary Public for Westchester County.

John 19. Burand

Dorothy M. Durand

his Wife

29 April

5207- 340

1953 \$ 10 17 18 19 20 21 22

42 43 44 45 46 47

Block Two

worothy M. Durand

165 Gaylor Road

George A. Piazza

29 Bradley Road

4 .ian.

Lots

6174 - 181

1962 10 17 18 19 20 21 22 42 43 44 45 46 47

Block Two

With this sale the old house took the count for the last time. woom befell.

12 emolition of the old part was conducted by request with special care. No traces of a one time tunnel were found.

Gone for all time with the wrecker's ball "the house on the knoll" from whence the manor line is said to have been surveyed to 13 roux 18 iver.

Gone beyond reclaim that remainder of heritage history with the loss of the house frequently hailed as "scarsdale's oldest".

# The Kearsdale Historical Kociety



The old farmhouse whose fields extended Westward to the River Bronx surrendered its land, survived year after year midst quickened change to become at last property of The Scarsdale Historical Society.

The old-fashioned house preserved and augmented by Mr. and Mrs. Caleb Hyatt who cherished the family homestead wherein they lived the present artistically with the past confers, bestows a heritage upon the Village from many a bygone day.

26 May 1924 Oliver A. Hyatt and his Wife Sarah C. Hyatt conveyed the house for the stated consideration of \$ 100.

The Deed recorded 27 May 1924 refers to the Deed of 25 July 1891. That Deed restored Hyatt title following sale by Heirs. The house, after four days belonging to The North End Land Improvement Company, returned to Hyatt ownership.

The two Indentures span the years

"beginning at a point formed by the intersection of the Northwesterly side of the White 12 lains 12 oad with the Southwesterly side

1924 of a new street now laid out and known as hee Avenue,

1891 of a strip of land intended for a new street
and shown on a map ... which point is distant
two hundred and fifty five feet southwesterly
from a point where the southwesterly side of the lands
now or late of one 13 arry intersects the Northwesterly side

1924 of said white Mains Road

1891 of the White Plains Road
thence running fouthwesterly along the Northwesterly side

1924 of the said white 12 tains 12 oad

1891 of the White 12 laws 120ad

1924 one hundred and ninety (190) feet;

1891 100 hundred feet
thence North forty nine degrees

1924 forty-four minutes

1891 Jourty-four minutes
and fifty seconds West

1924 and parallel with said hee Avenue three hundred (300) feet

1891 three hundred feet,

thence North thirty degrees, fifty four minutes, and twenty seconds East

1924 one hundred and ninety (190) feet

1891 two hundred feet

to the Southwesterly side

1924 of said Lee Avenue

1891 of proposed new sureet

thence running along the Southwesterly side

1924 of said Lee Avenue

1891 of the same

South forty nine degrees forty four minutes and fifty seconds East three hundred feet to the point or place of beginning."

1924 2502. 66

1891 1242 - 14



The graceful curve of the tiny entrance Hall repeats in reverse curvature in the Dining Room.



The Living 1800m fireplace is set with a Franklin stove. The Tea 180t is an Antique. The Mortar and 180stle are fashioned of wood. The Candelabra are hung with cut glass prisms.

Other furnishings include a 12 uncan 12 unfe sofa and in a Corner Cup board is a 13 owl from the Mayflower.



ine handmade Deck is a family Heirloom.

13y Elisha Hyatt's Will,

open on the Deck, it passes by inheritance to the oldest son of the oldest son.

old spectacles, framed tintypes, a dragon candlestick, silhouettes, a lusterware mug are companion pieces for the old spinning wheel in the corner.



Sampler embroidered by Sarah Hyatt



Entrance way to the house which faces 13 oulevard reportedly added by Caleb Hyatt.

Hearby
Hyatt field, Village owned,
commemorates
the Hyatt name
as part of Scarsdale history.



ine original mantel is decorated with a collection of Toby jugs. The paintings are signed Elvira Hyatt.

In a lean to section adjoining, an old bedroom is converted to a Library. Offit is a Workshop. On display are Surveyor's Instruments used by Oliver A. Hyatt.



sackstairs off the Kitchen

Other Age signs

vertical board panaling
worn stone hearth
window and door casings
flush with plastered walk
period locks and hinges
metal sink

hand pump to bring water from the well

### Owners of the Cudner-Hyatt House

Makiah Cudner	Tenant manor of Scarsdale 1757  1900d C. 1774			
	13eed		c. 1774	
	.Not Recorded			
Rouben Cudner	Will			
	Liber . C - 162	23	April	
Sarah Cudner	Will		1803	
*	Liber - C - 162 Will Liber - 10 - 144		Feb.	
			1814	
Caleb Yyatt	need		Mar.	
	10cod 65 - 401 Will		1836	
Carale Sugar	Will		,,,,,,,,,,,,,,,,,,,,,,,,,,,,,,,,,,,,,,,	
Sarah Hyatt	Liber . 48 - 97			
Heirs	will	5	1206	
Oliver A. Hyatt	libon 40 AT	•	19ec. 1886	
Élisha Hyatt	Liber-48 - 97		1880	
Sarah Hyatt				
The North End Land	1300d.	21	Sule	
1)evelopment Company	1256 - 210	~ .	1891 1881	
is a version of the party	,,,,,,,		.011	
Oliver A. Hyatt	19eed	25	July	
	1242 - 14	~~	1891	
Caleb Hyatt	veed		ман	
	2502 - 66		1924	
Heirs	7.7811		. 124	
100.2	WIII Liber			
	Abei			
Mary Calabrece	19ced	8	Feb.	
• • •	7108 - 435		1972	
Gionto and Sons	Deed	3	Tuly	
	7205 - 579		1974	
	(700)		, , (1	
The Scardale Historical Society	19eed	16	19ec.	
		76	_	
	7239 - 140		1974	



mr. and Mrx. Caleb Hyatt

The photograph by Mary Andrews is inscribed in and Mrs. Caleb Hyatt celebrate their 60th Wedding Anniversary ".

A featured story written about the Hyatt Family by Maureen McKernan published in 1951 in Yonkers and White Plains newspapers relates

"mrk. Hyatt, who was Elvira Pierson of Buffalo, first saw the house when she came there to her own wedding reception in 1906 and cows were grazing on the lawn."

Fehrer Flock in Randezvous

At the far end of Richbell Road a narrow roadway along the edge of a ridge leads to a recluded two acres.

Close by the threshold of the plot a group of great stones stand like solem sentinels, stand beneath a shelter of Hemlocks dwarfed by towering Ash and Maple. Long hidden, concealed, entangled in sines and underbrush they emerged to excite admiration and wonder.

On authority of The American Museum of Natural History and Columbia University Geology Department these rocks identify as Presambrian. Brought from afar during the Wisconsin glaciation the Ice Age Boulders have long maintained squatters right.

Twin stones of somber charcoal hue, alike with folds ages old — the one deserted, while atop the other a pygmy stone dinosaur lies summing if imaginings are believed. Contour lines of another resting on a stone platform suggest a gigantic froglike creature long extinct. Markings on the largest boulder surrounded with a newly laid stone collar hint it may have once been a ceremonial rock. Faces distinguish it. Timeworn lines resemble a lion with streaming mane like unto a headdress worn by a carved head. A monkey, that? There a pair of hollow eyes return stare for stare. The other side of this curious rock portrays a head in profile. And in totem pole fashion is descried a face and yet another above a shaclowy form.

Tree stump stook invite lingering to quell awe which the stones evoke. Tiny Chipmunks, unmindful, scurry over and under the rock giants who never arouse, never stir. (marked and twisted roots dangling like long streamers belong to lost companion trees. Intricacy of tangled designs hung on trunks of surrounding evergreens adds a touch of whimsy. A Tree stump family gaze from a far corner at the rocks Time is slowly cloaking in gray-green lichen. Whether tree nymphs and woodland elves dance Night away with the nodding flowers is their secret, their alone.

13eyond an open gateway of a low stone wall a path climbs a slope to a flight of seven steps. The stone stair ascends to a terrace lookout set with benches. The vantage offers an overview of Apple Tree 13arn Gardens.

The landscaped wooded setting features natural beauty of terrain. An expanse of lawn doubles as an outdoor auditorium for theater and dance. Its stage, the flat cement roof of a onetime root cellar. Its backdrop, tall evergreens.

The stretch of green long dramatized by an age old Julip tree has been styled and restyled in keeping with fate. Shattered by lightning stroke a remnant only survived, survived in ruin. The tall trunk stood like a lone pillar festooned with blooms \_ slower clusters of White Wisteria Vine. The prey of storm winds when overthrown lay a deserted prize beyond reclaim. An Arbor marks the site and the Vine entwines the leafy bower.

Where the land falk gently away stone steps here, there numbering two, three, four join the plot to the green below \_ a Garden of Memory. The circular area ringed with trees and shrubs banded with color by a low border of rose bushes becomes a haven attuned to solitude. Against dense green hedge matched sets of wrought iron furnishings gleam white. Near a portal a small White Wisteria Tree \_ a flowering umbrella enshrines remembrance of the late Murray Silverstone.

Like a garland, dainty Impatient flowers of white encircle the base of a Queen Anne Sundial that dominates the green. At the far end on a pedestal fashioned from a tree stump topped by a swirl of wooden slabs stands a cherublike figure cast in bronze. He gleefully carries a nest of three excited goslings, flees but a step ahead of the anxious, protesting Mother Goose. This a fountain that spouts tiny graceful streams that arch, leap farther and farther outward, and falling break in sparkling veils of spray. Nearby, a little brown rabbit sits statue posed unafraid, then hops away.

Mere still abides the peace of centuries. Amid the sevenity stands Apple Tree Barn. Old? No. Old? Yes. 1059



A large mud gray boulder placed in the stone wall opposite becomes a comfortable sofalike seat from whence to gaze in bewilderment at the rock garden and dare to conjure return of lost mystery.

nectined for destruction by observers, the abandoned, dilapidated structure was saved, not restored, saved by Mrs. Murray Silverstone.

Its sagging roof lifted back in place, its walk repaired, broken boards of its three double doors carefully refitted, pieced together, its original windows kept.

A balcony added from which the flag flies. The addition half roofs large flagstones laid like a welcome Mat. The open porch is furnished in keeping with matching red wooden benches and lounge chairs.

plant the porch, roofed only with sky and trees locates the Picnic Grove. A patio with two specially constructed grills becomes an outdoor kitchen. The adjoining area defined with a border of Variegated Pachysandra is set with grouped tables and Chairs.

Kenewed, the small 13 arn becomes at one with surroundings. A Nuthatch alights inside on the door left ajar, peers about, then darts away.

The Carriage 1200m of 13arn 12ays is today's Reception Hall. Its walk abound with memorabilia. On the far wall hang tributes inscribed Murray Silverstone presented when he was President of 20th Century— Fox International. The signed parchment scrolls dated 1944 from Latin America and South America and Mayalasia along with awards from Spain 1949 and from Singapore and Mayalasia 1951 testify to far-flung influence and achievement.

Enlarged cutout portraits reproduced from 1928 news photos of Mr. and Mrs. Silverstone garbed in wedding finery, an anniversary gift, dominates news accounts of their London wedding. Wedding Day reminders include the Cablegram received from Frances and Samuel Goldwyn and another signed mary and Douglas.

A framed cover of Newswork titled White House Wedding features a photograph of Patrick and Lucy Nugent made by Marilyn Silverstone, daughter, and Fournalist - Photographer.

Side walk are turned into oversize pages of a Visitor's Book. The Silverstone Children - Susan, Barbara, Marilyn drew the trunk and spreading branches of an Apple Tree on the West wall. Guests from the World around are invited to hang an Apple on the tree. Mary Pickford's Apple signed M.P. 1950 wears long golden curls. Autographed Apples picked from many Dorothy Gordon, Moderator of The New York Times Youth Forums - Tom O'13 rian, Irish Parliament 1948 - Toe Lococo, Argentine 1952 - Father Frank Shea 1952 - Dorothy Oraper 1955 - B. Lampros, Greece and India 1955 - Cauvin, Africa - Ossie Davis 1969 - Clotile Colmont, Honduras 1970.

The opposite wall is a symphony of sound.

A Concert by a 13 ind Orchestra, a presentation by marityn silverstone, is in full swing. The imposing maestro holds his baton high.

Under its sway, artists all the musicians that perform.

A feathered trio at the Piano, a Master of the keys, resplendant, wearing a distinguished Cockscomb, a gifted flute Player sways, and an accomplished Drummer heats the rhythm.

Another bird, petite and charming, plays the Harp.

The Cellist plays his special score from memory exactly as the tune repeats and floats above his head.

The soloist elevated on a soap box sings listily.

The Fiddler deigns not to hold his violin under his chin, lays it at his feet and plucks the strings with his bill.

Apropos, off-stage, the Rev. mr. 13 oynton sketched his version of The-Chicken-or-the-Rgg query. Togeth Chang added strotting Chinese Figures accompanied by a proud, strutting Rooster.

Mearby, silent, the Electric Organ stands on a platform and awaits a Guest Organist to give a rival performance. Or perchance along with Guests listen to old\_time records from countries far and near.

Tables large and small make the room gay with covers chosen for varied red apple designs. Table charts, display bulletins review Barn happenings. Arts and Crasts items made on the premises decorate. Numerous Apple whatnots repeat the theme.

The small windows admit subdued light.

Kerosene oil lamps set in wall brackets and old style lanterns hanging about retain the mood of Barn days.

In contrast, a Motion Picture Projector, a film slide Projector and a wide screen stand ready for instant use. Casual chairs placed around tables double as box seats in the Barn Theater. Likewise updating Time the telephone rings. Its setting a glass top table under the wide archway. The high linter above the open doorway becomes a valance. Across it brown Wedgwood plates of unusual design picture animals native to South Africa.

The adjoining room formerly a Chicken Coop was moved and converted into a film haboratory. Here are stored films all neatly filed and catalogued that link to the name of murray silverstone. O'er them he wielded power of a svengali, albeit a benevolent (vengali.

The film collection he inspired and supervised includes a documentary of scarsdale in World War II.

Familiar flash the locations — Train Station, Churches, Homes, Schools, American Legion Post used to dramatize how the whole Community unites under stress.

The actors are recognized neighbors or Villagers.

The Junior Committee of Children to Palestine, sponsors of the film, aided research, gleaned background information needed from old copies of The scarsdale Inquirer.

In the proloque mayor Arthur E. Vriscoll sets forth the purpose of the film that portrays local war effort.

The record depicts happenings from Pearl Harbor to V-Ways, ranges from Victory Gardens to buying of Mundarbolts, and concludes with dedication of the Scarsdale Honor Roll.

The film produced in cooperation with fox movietone News was narrated by Lowell Thomas.

A copy of the film precented to mayor H. 13 each Carpenter at an annual 13 enefit 12 erformance in the scansdale Theater is preserved in historic archives of the Village.

Two other notable films contribute to good fortune.

A gift made ICCY sole beneficiary from the distribution in Israel of the Academy Award winning film entitled. "The Eleanor Roosevelt Story".

In 1967 exclusive distribution and exhibition rights of the feature film "The funniest Man in the World" for the State of Israel were donated to ICCY. The story of the career of Charles Chaptin was deemed especially significant and appropriate his art of pantomime crossing all language barriers.

Youth the keynote. "That They may hive" enacted by young people of Scaredale antedates the World War II production.

Another film in Color records the visit to Israel of the High school Bramatic Group. Liza Minelli as Guest Star portrayed the role of Anne Frank in the production of "The Biary of Anne Frank" presented at the Center.

Mrs. Murray Silverstone accompanied the students on the six weeks tour.

Augmenting tilms is the collection of old records. Stars of yesteryear sing again in revival appearances at Sunday Afternoon Musicals at Apple Tree 13 arm.

Shelver also stock, store unusual hosters items - a Camera to lend, a Motion Picture Projector to use, an Accordian, a Banjo to strum, and, and

Not a tolltale feather longer remains as a token of former days.

A Horse stall off the Kitchen area is turned into a storage closet.

A long counter against the wall provides work space - a 13 arm 16 itchenette. To escape mundane chores one needs but climb that Tacob's ladder stain to the old haymow overhead. More intriguing though to go up outside and enter the haymow by its front door.

That worothy Silverstone shared, shares her husbands interests and dedication is ever apparent. On the wall hangs the award bestowed at the Venice film festival for her film "The Magnetic Tide" a forerunner in human relationships. This documentary on the Holy Land opened at the Noxy Theater in New York late in 1950.

Billed as a film featurette in Cinecolor with sound the twenty minute presentation has been rated timeless and its impact beyond power to declare. Translated into 18 languages, shown in 57 countries, it has been seen by an estimated 15 000 000 people throughout the world.

All income from the film on the 13ible Lands established the initial fund for building in rerusalem the International Cultural Center for Youth and the International vionysia Gardens.

In 1966 the Vy. Rev. Migr. Thomas Me Govern wrote "The magnificent historic production would be a welcome addition to the Vatican Library."

International Cultural Centers for Youth founded in Scardale 1944 won worldwide support numbering 88 countries that contributed to its work in some way.

Gala Benefits reflected universal appeal. 13 etween 1957 - 1967 countries were honored in turn in recognition of aid given to child victims of World War II - namely France, Italy, Britannia, Sweden, Holland and U.S.A. Plaudits of many are incorporated in the louvenur Book of the International Gala Benefit of October 1, 1966. The star studded subilee commemorated the 6th anniversary of the vilot Project in Terusalem. The film presentation of "THE 1313LE" at Loew's State Theater in the City of New York marked the World Premiere of the Dino De Laurentin production.

In keeping with the Scarsdale beginning appreciation for the work of "THE BIBLE" committee bear the signature Murray silverstone ICCY President

The haymow now a loft is a treasure trove filled with mements, acquired on World Travels.

Ablaze with color, the rafter hung with displays - hand embroidered window panels and door ornamentations, hand woven fabrics, banners, scrolls, bells of Hawaii, Korea, India, hats, hats from Hong Kong, Vietnam, mexico, New Orleans.

On the shelves collections are grouped, arranged according to subject or country ~ carved wooden figures from India, decorative plates brought from India, England, Holland, Costume wolls of Honduras, Korea and Fapan.

Homespun amid foreign setting appear two glass milk bottles found in the 13arn. Now gone out of style, long outmoded they are saved as curios.

A beloved keepsake hung in memory is the Air 12 aid Warden Helmet and Whistle that belonged to Mrs. Silverstone's Mother, Sarah Littman.

A large Hope Chest by the wall is tagged for a Granddaughter.

dearby an open storage area becomes an Art Gallery. Canvases, landscapes and portraits, crowd for notice.

On a low cabinet by the back window is displayed a collection of small statue figures made by Barbara Silverstone.

Silverstone since 19 February 1945.

Highlights of ownership comprise an Album History.

Scrapbooks in the bookcases keep story after story of this far corner of the once 13 urgess Farm.

water was a dire need. A Well 320 feet deep was driven from which clear, cold, delicious water flows at the first stroke of the pump. A treasured photograph shows the silverstone family with 12abbi David de sola Pool at the reverent ceremony of blassing the water. An old style hand pump is used as well as modern electric mechanism concealed within artistic stonework.

Circular blocks sawed from large tree trunks fashion walkways to a row of sheds back of the 13 arn. They, too, transformed, each distinctive in design and use.

The first is turned into a Workshop which Community Groups are invited to use.

The second divided, is partitioned into separate Art Studios. One for Mrs. Silverstone, the other for her daughter Barbara, Barbara Garrison. There the took that etched illustrations reproduced in color for "The Sultan's Perfect Tree" as told by Tane Yolen. Also reminiscent of distant lands are two books for perusal. Photographs by Marilyn Silverstone illustrate tests by Luree Miller, lure the reader into the mountainous domain of "Bala: Child of India" and into Nepal realm of "Gurkhas and Ghosts".

Different the Studio next door.

Anvils—shoemaker lasts of iron. Sheet metal scraps and

Anvils\_shoemaker lasts of iron, sheet metal scraps and buckets with handicraft took entice the visitor. A patio laid with cement blocks enlarges work space. Folding chairs quickly furnish the out\_of\_door studio that rings to the tap of the hammer.

The insignia above the door of shed three identifies, declares it Tractor 13 am.

The last is reserved for the Gardener, his Tool shed.

"Tree Stumps and Poetry," muses Borothy Silverstone, "is part of the Juture plan." And still planning the Juture adds "One day a walkway will surround the entire plot."

The future dominates leave-taking - the future hand in hand with the Part.

Across stapping stones along the hodge, here and there Time stands still. A draught from the Well is marked by its deep, cool depths. Hearby the Georgian Bird Bath with antique Sundial continues elegance centuries old. The outdoor stage set with everyday props, garden styled table and chairs mingles now with then.

A relie, an old map retrieved during construction is believed to have hung in a stall and fallen between partitions. It shows "Gedney farm Hotel" in White Plains which burned in 1924 and other nearby Westchester Country Clubs of the day with distances given in miles.

Many photographs and featured news reports
recall outdoor presentations and lawn parties. Among them ~
13 ritish War Kelief Garden Party

for benefit of the Sarah Welano Roosevalt Nursing Home for Children in bombed areas of London

Spiritual Laadare Toin Frienck of The ICCY
A Gathering of Eagles - American Indians
'Fiddler' to 13e Presented by East Harlam Youths
foreign Exchange Students Honored
Inspiring Vay in the Country
Cultural Committee to Honor Black Youth
Senior Citizens Visit
Yuly 4 - Annual Birthday Celebration for 11.5.A.
Rededication of the Garden of Memories
ylanting a memorial for
Susan Farwell Bennett
Harold Hotchkiss Bennett

12hotographs of the great silver 13eech free that once stood in the driveway and a slab of wood its gray bark scarred from old cuts preserve a bit of jackknife history. No longer possible to decipher the carved initials, but 1804 is the accepted date and the tree a century older.



1068

The rock marked boundary line, parallel and close by the roadway glimpsed through a screening of Azalea and Rhododendron long outlives the memory of its builder.

the great silver Beech long stood prompts reflection.

Its one time presence seems convincing that thought is more enduring. Thought, thought onto dreams, housed at scarsdale Apple Tree Barn Gardens Cultural Center touches days to come.

Lost Years Enthroned

19 Lynwood Road with its ancient talisman returns days that are claim of ages.

The Deed however, in no way revealed Time? touch when Earl L. Dibble took title 25 September 1952. Nor had any need which conveyed the property ever hinted at its old, old mark of antiquity.

stripped of entangled vines the telltale treasure emerged. Wild grape and honeysuckle uprooted. Poison Try destroyed. An embankment of accumulated soil laboriously moved by hand using only shovel, basket, wheelbarrow lest mechanized took damage. A sheer rock cliff of untold age and grandeur appeared.

The great outerop of highly complex metamorphosed queixs rises above ground where wibble property begins and continues three hundred feet trending Mortheastwardly along their land before ending in a gigantic sculptured fold.

Inspired artistry sumed the great rock cliff into the backdrop of a Shade Tree Garden of singular beauty and enchantment.

The base slope is terraced in three levels, each fashioned in keeping with the lay of the land, each traversed by pathways that link terrace to terrace.

Wood chips floor the ground level laid out as the Picnic Area and the Play Area with side nooks furnished for outdoor enjoyment.

13 eyond, the pathway for sakes its woodsy seclusion. No longer bordered by dense screening of hemlock and rhododendron it is defined by low retaining walls built of hand laid stone. Twists and turns lend settings for Dibble treasures—folk art finds collected on travels in distant lands, now contentedly at home in the Garden. Thaloe, Toltee rain god, bestows majesty.

1070

Eleven steps down onto the roadway dispel enchantment while a flight of twelve steps upward continues its spellThe stone stair adds a rustic charm. Its balustrade is fashioned
Of unusually long, gray weathered, horizontal bars. The log rails
rest securely threaded through oval shaped holes that pierce
matching posts. Growing as side border in wood framed beds English Try
and Showy greens contrast with the hillside clad in Pachy andra.

Off the landing is a retreat designated "The 19ell"\_
its rock wall patterned with lichens and bordered by ferns,
its floor Pine needles, its low walls and settings stone,
its garden wild flowers. A side trail leads to the "Sun Deck"
from whence to view the Play and Picnic Areas below.

Another slight of steps set gracefully asked climbs the high terrace. Its path above tree tops crosses a sky realm which establishes a strange intimacy with the cliff.

Its lure, companion of the downward climb, is acknowledged with many a look backward. Destined to become a haunting memory is a farewell glimpse from a vantage along the low pathway. The great spear leafed Yucca growing atop the high ledge whose slowered spike towers imprints its image as if etched on the cliff.

Thoughts aroused are lutted to dreams beside the tiny pool. The plunge of a waterfall creates bubbles that dance and mingle with mock counterparts moving aimtessly to and fro. The unusual finds, hand blown glass floats lost from nets of Japanese fishermen, drifted across the Pacific and were retrieved on the Oregon coast. Two very small exploding bubbles betray "Lynwood" the little green frog that claims the pool and when frightened dives to safety of its depths, but quickly dares return for two big eyes peer from a rock recess thosen as a hiding place.

Long, narrow rock slabs set upright panel the steep far side. Amber tinged, the stones become a joil for medallion like clusters of Creeping Candytuft. The low encircling border is planted with christmas fern. Winter acronites and Johnny-jump-ups. At the edge of the pool stand a pair of Cranes, Cranes cast in bronze. One ventures to the very brink, dutifully spouts a tiny stream of water whose tinkling fall entices birds by day, receons by night to his haunt.

The while, the Cranes, possessed of legendary wisdom, might well be contemplating the mystery of the shade Tree Garden and its ancient heritage.

The little green frog could easily be Heget sacred in Egyptian mythology as goddess of fertility. So muses George Michanowsky, explorer.

That renowned author also explains
that shade Tree Gardening goes all the way back to the sumerians
of ancient Mesopotamia. Such a garden's first ever written mention
is found on a clay tablet, inscribed in cuneiform script,
now in the Museum of the Ancient Orient in Istanbul, Turkey.

The wedge - shaped symbols on that tablet tell of a Gardener named Shukallituda who tended his garden with diliquet care. Even when dusty winds from the mountains struck his face he duq canals to water his plants. Yet, nonetheless they withered and died.

The despair, he sought "wisdom in omens" written in the sky. Inspired by the Stars he planted Sarbatu a tree so large it east shade "from dawn to noon to dusk". Thereafter his garden thrived - no longer exposed to fierce rays of the Sun.

The precise botanical identity of that large tree still awaite discovery, but shade Tree Gardens like the one sheltered by the wide branches of sarbatu have flourished. flourished for thousands of years.

As if in keeping with its birthright, when darkness climbs the cliff the Garden is spangled, agleam with lights hidden high, hidden low that illumine to portray special beauty.

"is then, when stark roof the Patio, that the far end of the great rock becomes a living tapestry. Concealed lights single out selected plantings from the array at its base and feature some aglow, some in shadow against the gray facade flooded with light.

A stroll through the Garden conjures visions of its ever changing beauty.

Be it springtime, the White Birch is hung with cathin tassels, ferns stand anew curted in fiddleheads, burgeoning buds drape the vale in filmy green and voqwood blooms gleaming white become a canopy.

Summer robed in green of every hue, shade and green, green and shade, flashes sudden color as birds that claim tree tops dart o'erhead.

When birds have flown and ripening voqwood seeds turned rid betoken fall september kindles Autumn fires that blaze through October. In the mystic haze red and yellow leaves mottle the evergreens before they fly and flutter down that footsteps may rustle to their sound.

Autumn pays Year tribute. Cricket song intones a dirge.
The Willow alone delays, weeps golden tears. Countless its leaguess, a miser's hoard, that cling to long, dangling stems. Distant, en masse, a billowing tree top flecked with yellow accounted by surrounding black branches bave, brightens bleak November.

13 ays turn cold. Winds blow shrill. 13 are trees shiver. 13 hododendron leaves droop. Tattered stalks of faded flowers stand like tramps, forlorn beggars waiting.

One day lone monflakes twirl aeross the sky, advance quards of the oncoming blizzard. Soon frenzied flakes whirt, swarm, possess the sky. Then in dark of night, in stillness unbroken the storm transforms the Garden into a snow Gallery. Shrubs and trees and rocks in stronge disquise play charades, lost in a world of white. Each twig ridged deep turns treasure. Icicles that fringe rock ledges cast rainbow light. The pool whose waterfall never freezes glistens.

No fragile, so fleeting the beauty that vanishes before Winter's low circling sum. Its mask discarded, the Garden again garbed in familiar quise awaits the next touch of magic bestowed by the round of seasons.

And yet another luster attaches to 19 Lynwood - old, yesterday old.

Once belonging to the manor of Phillipsburgh the plot is charted on the 1880 map drawn by M.K. Couzens as part of the farm purchased from the Commissioners of forgeiture by the Honorable Richard Morris 18 May 1786.

As such the parcel passed to Popham ownership William, William S., William H., and lastly his Heirs.

13 romby Atlas 1901 designates the land G.M. Popham. User the death of G. Morris Popham the other Heirs sold the tract lying in Scarsdale—Greenburgh—Ponkers 9 June 1909 to Scarsdale Real Estate Company for \$ 35 000.

Inereafter ownership passed from the scarsdale Company to its successor the scarsdale - Edgemont Corporation.
The land laid out and developed began a new history.

Hence

Earl L. Wibble and Eloise 13. Wibble bequeath to all and to posterity

a most spectacular reminder steeped in Creation itself.

The Time marked face of the great rock cliff with darting tongue; tongue; once molten, commune, with the present. The wall of granite old, old beyond reckoning, cons of years older than the River Bronz that flows below, bears contorted features that signify estaclysmic origin.

Somber beauty of the stone weathered to mud gray is patterned with a tracery of wandering lines of white queiss. Its face is sometimes streaked rust color by oxidized iron and sometimes smudged by garnet crystals. It sparkles faintly, set aglitter with myriads of minute pinpoints of mica.

In an Age yet to come, Time will outrun the old rock giant, grind it to finest sandstone. Vanquished, the majestic Cliff will lie at rest.

Alfred	w.	Haywood
--------	----	---------

A. Chauncey Newlin

3					
- <del>2</del>	- 2				*
3		1920	American Legion Post No. 52	2	7
ス	3	177	Business section begun	1 14	3
9	74		rear dale National Bank founded	7.5	1.
2	. +		'Clas' pipad in	7 5	-
1	13.5		Planning Commission	7 -	Z
14	7 %		Wayside Players of Scarsdale	8	
3	7. 2		Tablet Unveiled in Butler woods 16 October	74.	2
Ž	1.2		Hutchinson River Parkavay		
*	25	1021	The League of Women Vaters	7,	4
<b>2</b> =	141	1922	Building Zone Ordinance	_	- 5
•	7		marker to "The Spy" at Cooper Green		7
4	2	1423	Rotary Club of Scaredale	3	64
.4	~	1,47	Ralph I. underhill takes charge of schools	5	
4	23		Sprague Road fire Station abandoned	3	
0	-	1924	Brong River Parkway opened to Public	4 4	2
	-	1425	1º aluce Court set up	7 %	3
3	9	14.2	Amblemed site on Crossway	.5 %	2
.7	9		fire Headquarters Post Hoad and fenimore	44	4
3	*	1426	Muses replace Trolley Car	2	1
3	ž		N 310 Arz. Hanvey 12 ireli Chapter	ă	2
ž	Q	1927	Broke Road-Lagewood Neighborhood Association	5	8
#		,,,,,,	Old Village Mail demolished	**	3.
1	7 4	1928	Cearedale Woman's Club bought Rowcley 3 Farmary		
4	40×		Wither mayor deighborhood Association	*	
alph	47		For Meadow Neighborhood Association For Meadow School	5	0
न	· 3		fox Meadow school	7	2
2	7.		searedate rost Office first class	7	5
-	*		Near Carlo Tuble Library	P	1
	Z		Immarulate Heart of Many School	T	. 70
4.	*		george sield rame	7 6	Y
4.	Ö		Cooper Green purchased by Village	5.	Higging
3			Platform Tennis	5.	4
Ž,		1929	Robert Rakine Christie, in Mayor	2.	2.
7	7,		Stock Market Crack	7	**
3-	9.	1930	map of Village of Scarcaale Impril	3.	
. •	3	1931	Community saptist Church	•	
	N. 7.		Carada High Chool addition	0	.0
7	2.3		The Kardole Woman's Exchange	62	7
	7.3	1932	tall regradue neighborhood bisociation	70	4
2	++	1933	Searcale Bowl - Lecter W. Nelson	62	2
5.	34	19.74	Scardale Bus Company - Service to Matton	4- 4	7
4	Cha		Williamsky to Canool	70.6	
80	27	1935	A History of Scaredale by Alice Hobien's 6 Grade	* X	5
4	*	1936	Quaker Ridge Neighborhood Association	FP	7
0	4		ment of a second of the second	7 7	7
George	1	1927	The Scars date chamber of Commerce	Z	angan
9			Secon Farmy Neighborhood Association	62	4

creveland A. Dunn Henry M. Dyckman Lucius C. Kastman

John W. Dickinson H. Ruch Wilson

Harry 1:4-Risanor

Marry M. Lydenberg Pliny W. Williamson

1077

```
Laurence 4 xlorence cornell
                                                                                                Charles A. + Ruch 15.
                   Andrew L. Meaden
                                                           Vincent F. Dempsey
                       scaredale High School Bramatic Group to Terael
               1962
                       scaredale Heritage Chark-13oard of Education
               1963
                       Railroad fare to New York ! 1.25 commutation : 30
                1964
                      50 Anniversary of the Village - 25 May stephen L. Angell Village Historian
               1465
                      Mary Andrews Photographs - Westchester Co. Vale Book
               1966
                      Reserendum - Swimming Pool
               1968
                       Burning Leaves Illegal
                      "Living with Antiques" by Frank Mas Gregor Smith
               1968
               1969 Village Hall Corneratione Laying Ceremony 23 March "Fiddler on the Roof" produced by Lica Krohn. Grade H
                                                                                                Lloyd
          Cora Lee
               1970 19229 Population
                      Hallowe'en Window Printing Contest
               1971
                       Nailroad High-rise Platforms
Hoff-Barthelson Music School opened
                                                                                                +. can
               1972
                       The Scarsdale Historical Society
               1970
               1974 Biegele Sundays
1975 Cudner-Hyatt House to The Scaredale Historical Society
Devoc-Popham Indenture 6 Tune 1789 recorded
          Z,
                       Addition to Library
                      Bicentennial Year Celebrations
               1976
                       Wanier 13 Tompking Marker relocated Nort + Tompking
                       "Of colonists and commuters"- A History of Scaredate
                      Reconstruction of 1818 Quaker Meeting House "Buy It For Hyatt" "The Place Names of Westchester" Richard M. Lederer, Tr.
               1977
               1978
               1979
 Forephia. + Bonothy H.
               1980
                      Exhibition - The Evon Horse of 1846
                       Creorge Michanowsky Tath "The Once and future Star"
               1981
                1982 Keansdale Bowl - John Thies
                      counie Junker as Emily Wickinson. "The Belle of Ancherer"
                                                                                            Barrie, Gloria Mabie
               1983
                                                                                               Hubert Marye.
               1984
         .toylee Barthelson
               1985
               1956
                     Fire - Hitchcock Memorial Church
               1987
               1988
                1484
               1990
               1991
               1492
  + Dorothy
               1943
                1994
               1945
         Vinginia Hoff
                1996
                1997
                1448
Sigmund E. 4.
                1999
               2000
                    Templeton
                                                  Thies
                                                                         Turcott
             John H.C. 4 Sydney F.
                                            Mohn of Lillian 13.
                                                                     John K. 4 Trypzas
                                Shaw
                                                                     Sobol
                  Archibald B. 4 Dorothy
                                                               Tuomas 4 Harriet
                                                          Henry A. Lockwood ir.
             Carl Albert Newlin
                                                  1078
```

## Pilgrimage through Timeless fancy



To the recounding tread of patriot coldiers who walked past the Colonial homestead still standing beside the old Tuckahoe Road renamed in memory Old Army, authentic toy coldiers of the Third New York Regiment that Jought on Chatterton's Hill re-enact the historic march.

The Munic remained loyal to the Crown throughout the Revolution. Joshua Hunt joined the British Army his uniform the green and white designated officially. He served as a Guide in Colonel Emerick's Corps. He died in September 1777 of wounds received at the Battle of Brook Line.

Toshua's Widow is among Loyalists who fled to Canada seeking protection of the king. As Martha Lawrence she asked restitution for losses suffered. In War Claims her Memorial dated Halifax 5 April 1786 is signed Martha Hunt, Thos Lawrence & Toseph Gidneys mark. The itemized account lists various articles belonging to the Personal Estate of Toshua Hunt, deceased, taken by the Rebek at Sundry times during 1776 and 1777.

by the	e Rebels at Sundry times during 17	176 and 1777.
	Pair of Oxan	£ 22.
3	Horses	48.
1	Iron bound Cart	14.
2	New (meni) (adles	7.10
80	lb. 13utter	6.
100	lb. Cheece	5.
	Household furniture	
	and Clothing	327. 8. 6
	Wheat	
	in the Straw 30 Bushele	
	Sown supposed to yield	
	13 Bushels place is	
	390 Bushels a) 6/6d	126.15
.30	Acres Indian Corn	
	supposed to yield	
	1.5 13 ushak p dere	
	450 Bushels at 2/6a	56.5
1.5	Tous Fresh Hay at 321	20.16
300	lb. Flax	7.10
	Coopers Stuff Work half done for	
	400 Barrels	36.
,30	Bushels Rye + Oats	4.10
	Coopers Took	
	and Farm Utancils	25.
	Wheat	
	in the Straw 12 Acres	
	supposed to yield	
	12 13 ushels p Acre	
	144 Bushels a) 6/6d	46. 6
		£ 7506
	1080,477	manuscript Vivision

upon martha lawrence waiving claim for Improvement on leavehold Premises Israel Hunt father of Fioshua Hunt was allowed to sell. Both Hunt Farms, nearly four hundred acres, forfaited, thereafter link to Scarsdale history.

The Commissioners of Forsaiture for Westchaster County in 1785 on the 22nd of December sold the Israel Hunt Farm, 136 acres, for £ 426 to the Honorable Richard Morris of the City of New York.

Abstract of Sales

Commissioners of Forseiture Westchester County

And on the 18th of May 1786 Richard Morris acquired the Foshua Hunt farm for £ 1098. The 244 acres between Brook River and Froublesome Brook are described as "formerly possessed by Foshua Hunt and forfeited to the people of the said state by the Attaindor of Frederick Philipse late of said County Esquire."

Abstract of sales No. 2 p. 28 commissioners of Forseiture Westchester County

The jochus Hunt house became the home of Robert Morris, cecond son of Richard Morris. 19 May 1794 Richard Morris, Esq. of Scarsdale for 10 shillings conveyed to Robert Morris of the Jown of Greenburgh that part of his farm lying on the West side of the road "as the same is now in the possession and occupation of the said Robert Morris and all the houses, outhouses, barns, orchards, meadows, easements, profits, commodities, advantages, emoluments, hereditaments and appurtenances to the same belonging."

L - 414

1lichard Morris further confirms the transaction in his Will written 23 1secomber 1809, proved 11 June 1810.

"I give and bequeath all that part of my farm in Phillipsburgh in the Town of Greenburgh lying to the Westward of the public road or highway (that passes Northerly by Nicholas Underhills and William Underhills commonly called the Tuckey Hoe Road) to my son Robert mornis his heirs and assigns forever."


Thereafter adds "I go into these Devises least there should be any loss of or defect in any of the Deeds by me heretofore executed."

£ - 89



family Record
of
Robert Morris and Frances Ludlum

mary Morris		
Tulia (arah moi 13 (apt. 1788	rric d. young	m. William Broughton Ludlow
13 topt.	16 Fan. 1874	
1788	1874	
mary morris		m. Mamor Alexander Hamilton
25 Doc.	24 May	m. Famox Alexander Mamilton
1740	1869	
1790 12aughtar		
	d. young	
Richard Robert	Morris	m. Martha Lynn Taylor
22 April	22 Nov.	
1794	1874	
Tames Ludlum	Morris	m. Lucretia Armania Crary
10 Aug.	23 Jan.	
1796	1878	
Frances Wickhai	m morric	m. Thomas W. Ludlow
24 Mar.	May	
1 (99	1868	
Daughter	4	
41 -1	a. young	A 24'
16 Col	All Oct	m. Ann Eliza moncon
1902 day Voel	AT 000.	Mayor of New York 1841-1843
William Lawis	Mannie	m. Mary £. 13abcock
13 Tuno	26 Annil	m. Mary E. Babcock
1804	1964	
12 April 1794 22 April 1794 23 Amax Ludlum 10 Aug. 1796 4 Francex Wickham 24 Mar. 1799 120bert Hunter 15 Feb. at 1802 New York William Lowic 1804 Lowic Gouverne	Marie	w Fuile Louisland
19 Aug. at	ia Sout	m. Emily Lorillard
19 Aug. at 1808 Claverack	1900	Owned morris Momestead
1800	1400	(caridala Nacidant



221 Old Army Road

The early Westchaster farmhouse that belonged to Israel and Toshua Hunt. Jather and son, stood on land rented from the Lord of the Manor of Phillipsburgh.

The house was built soit could be moved.

Construction details place it sometime after 1740. Under structure, attic beams marked with Roman numerals, wattle and daub placter, windows with wide muttons all indicate Middle 18 Century.

when two centuries old the pre-Revolutionary house turned a dream world real. Mr. and Mrs. Frank MacGragor Smith acquired and took possession of the house they had singled out and cherished for eighteen years. Mindful of the legacies bestowed by its heritage they restored and reclaimed it quided by dictates of its past.

Provenian	ice of the Histo	ric Homestead	L
To Shua Hunt	,	•	Learahold
Commissionare of Forfaitur	<b>2</b>		No. 2 0 24
Hon. Richard Morris	18 May 1786	I 1098 244 ac	No. 2 p. 28 1300k
Richard morris Esq.		10	1 414
Robert Morris	19 may 1744	shillings	will € - 89
Robert Morris			
To caph Levinece	1801 or before	2	unrecorded
Toroph Leviners  Rlizabeth Leviners  10			
Nathaniel bobbs	13 April 1804	< 150 10 ac	DE 784-124
Nathaniel Bobbs			
Hannah, Tane wobbs	15 190c. 1865	1 20 des	ec 697_447
Nathaniel L. Dobbs			
Stephen C. Luck	8 (ept. 1871	\$5.550 19 ac	rei 784 - 70
Stophen C. Luck Augusta A. Luck to	9 (est 1971	\$1500 19 acı	e: 784 - 45
Hanry Bodorer	, july of the	1	(5)
Henry Bederer	<b>2 2</b>	1 11. 95	4 10(4 44)
Lucy 13. Dederer	е <sub>с</sub> , ан. 1404	: 10 44 95 10 de	1860-250
Lucy 13. 10 ederer		\$ 100 44 95 100 44 95	
margary W. Burton	10 лан. 1910	100 41 600	1895_398 rec
margery W. Burton			
Frank Lord	2 feb. 1920	and more ac	00 2237-462
Frank Lord			~
mildred L. Cosmus malcolm 13. Lord		all	
Russell C. Lord	14 Nov. 1946	real out	ste Will 419- 95
Mildred L.Cormus Malcolm B. Lord Maude Lord Russell C. Lord Anne H. Lord			
Frank MacGregor (mith	24 ***** ****		Weat Tu
Frieda Boot Smith	24 June 1947	100	4533-346

Each room of the house is restored in keeping with history. True to a glorified past each emits an aura of authoriticity mid antique charm.

The front door, a toutch half door bordered with fan window and corresponding rows of four sidelights, dates to the third addition to the house. Stepping over the doorsill into the entrance hall the mood for a visit is set.

A walking stick and black tricom. on the Queen Anne chair betoken the arrival of an earlier quest. The name on the hatband reads

The facsimilie signature assures that Time is turned backward.



The wall rectored to white accent furnichings of matching simplicity and design that give back older days.



Old time treasures extend a gracious welcome.

a Queen Anne drop leaf table of Maple C. 1740 made in 124mouth, Massachusetts

a New England Queen Anne Looking glass c. 1740

an English looking glass

wall sconces with reflectors fashioned of tin

silhouettes from the Charles Wilson Peale Museum in Philadelphia

a springfield 12ifle with flint lock

a Hessian bayonet

a Powder Horn

made by a Revolutionary Coldier 12. C. Horton

portrait of Robert Branford an English Sea Captain
by Carolus Delin
who had Studios in Antwerp, Rotterdam and Amsterdam

watch box of 1800 conceals the thermostat

bodtime condlex with which to climb the stair, candle in hand

Oriental rugs and carpet

The old door at the back opens into a narrow passageway with exits north, south, east and west.

Spaciousness of the Hall is emphasized by two wide companion archways before the stairs. Through the framed entrance on the left five steps descend to the Living Room level. Beyond the opposite archway is the wing comprising the original house.

The early 18 Century home centers around a large fireplace chimney.



Wide featheredge sheathing of Pine in random width restores the room now the Library. Unusually wide floor boards of Oak measure 13", 14" and 142". Thirteen beams cross the ceiling.

A Maple deck on frame occupies a fireplace corner. Atop it toy soldiers representing Regiments that fought at White Plains are billeted. Garbed in coak of gray these Veterans of the New York 3rd Regiment join as of old with compatriots wearing blue and green and brown regimental colors that contrast sharply with the British Red Coats of Delancey's Company.

Old spectacles that once belonged to Albert Crary await use to read a war crime letter. Quill pens such as used to write the appeal and hand dipped candles make a setting for the historic missive dispatched by Chief intice Richard Morris to Governor George Clinton. The letter of marcy dated New York inne 15,1785 was sent to save a man from hanging - one john Griffin from Bedford, earlier from Scarsdale. Governor Clinton did not pardon Griffin. An act of the Legislature accomplished it. He appears in the Census of 1800 for Bedford.

18 century bricks from a Churchyard in Bristol, Khode Island restore the fireplace. A tiny gray mouse that escaped an antique 17 hundred trap sits motionless on the bolection molding.

A brack bad warmer leans against the fireplace. At the side within easy reach hangs a decorated large size ballows. On the hearthstone a metal rack holds a collection of long stemmed white clay pipes known as Tavarn or Church Warden Pipes.

The portrait by Carolu Delin of an American Sea Captain, his name unknown, excites a feel of mystery.

The Chippendale chair covered in red moreen is spitzy's choice. The gorgeous Tabby maps under the watchful gaze of the Captain until visitors arrive. Than, she follows them about on tour.

Out of camera range on a side wall hangs a map engraved by Hanry Popple C.1740 entitled "British Possessions in North America".



On the tall table in the far corner stands a Bible Box. The large size Bible printed in Edinburgh in 1775 belonged to Tioseph Purdy this wife Winefred Gedney of White Plains.

Decorative plaques "Plaster of Paris" done as a side line by Henry Christian Geyer, stonecutter of 13 oston have carved images of George III and Charlotte his Queen. These large ovals between the windows remind of loyal Colonial ties of 1770.

An antique cabinet encases, conceals Television. Above it an old print portrays capture of the British Spy major John Andre by Bavid Williams, John Paulding and Isaac Van Wert.

In the bay window added in the 19 contury by Nathaniel Wobbs is placed a low Butters by table, a museum piece. On it an old card game possessed of all its counters waits evening fun when its carved wory sich chips catch the glow of the rush light that burns in candlestick. A wine glass sparking lamp harks to olden courting days.

The room at the back of the chimney marks the end of the original house. As restored ceiling beams of Chestnut are again exposed.

A wall strip is left to show old construction - wattle and daub plaster and lath scarred with nail marks.



chair, around the table are Mudson Valley Dutch

Queen Anne.
The 1<sup>2</sup>ine board is often set with goblets that belonged to the £arl of Sandwich

1718 - 1781.

An old fashioned posset bowl once used for serving a spiced, hot drink of milk curdled with wine or ale is a curio.

So, too, tall white sugar cones cut with shears.

A tray holds relics, relics retrieved while making repairs ~ hunks of wattle and daub turned hard as stone and shards of blue and white delstware. Thereby the Pine pewter supboard c. 1790 displays a set of delstware, blue and white.

into a recessed wall cuploard.

Dutch polychrome chargers flank either side.

Stored within is the Tea Set that belonged to Clement Clarke Moore who penned "Twas the Night before Christmas".

The decorated Tronstone sorvice is painted with winged strokes that stem from red and purple blooms accented by one bright blue flower:



Round wall sconces of tin, a pair, gleam with six lights. The wooden chandelier with candles above the table is an authentic reproduction.

Window curtains, swaq drapes copy a style that inomas iefforson introduced from France.

Robert Morris

built the first addition

to the house, a lean-to.

Agreat rock outerop beneath raised the floor level by four steps ~ a railing stair.

Floor boards measure up to 15" and 18" in width.
The low ceiling slopes
from 7' to 5'2'.



As the Study it becomes a Mamorial to the Past.

a Check (et made in Paris, 1750, with its original leather box as a playing board. A duplicate set in the National Museum belonged to Washington.

a Notice to Tenants of a rent increase

signed Fred Philipse, Yonkers, 7 February 1760 a Document of George M dated 4 Feb. 1762 in the second year of his reign appointing a public Official is signed and annotated by Fra. Barnard Governor of the Massachusetts Bay Colony

a Copy of the Declaration of Independence

printed by John Holt, patriot printer, read at White Plains Copies of the original papers of the André-Arnold conspiracy now in Albany and reproduced on 18 Century paper

a Philadelphia newspaper of 1787
Grouped about the 19esk
an engraving of George Clinton by Saint Memin
a portrait of Richard Morris by Lemet 1804
a medallion of Lord Howe 1817

an engraving of James Monroe, pr. Smith's ancestor, a document signed by him as President when Lieutenant in the 3rd Virginia Regiment he walked past the house enroute to White Plains Selected from the Bookcase

books on Antiques, Old Houses, Early Furnishings, the Revolution, Westchester County, Great Americans On exhibit is displayed "Testimony of the Trial of British soldiers in Boston, Massachusetts" Copyright 1807 regarding the Boston, Massacre - noteworthy with John Adams, Lawyer for the Defendants.

Down three steps to enter the Kitchen.

A modern stove and electric ceiling lantern link past and present a past that clings to candles, blue checked tablecloth and
hand loomed rag carpet.

12 ine floor boards used to restore cabinets are from a house in Middletown, Connecticut where Washington once stayed.

So Mr. and Mrs. Smith contend that Washington Walked on their cupboards. The hinges are "H" and "H+L" style.



ing chairs around the treatle table are speraton Windsor.

vishes decorated with the Clover and Rose pattern match a set in the Kitchen at Mount Vernon.

13 unl bowk one 14"
the other 20" whether
filled with applex or
merely empty + beautiful
claim a place on table
or counter.

The old fireplace alcove houses a low Butternut wood cabinat - a spice euploard that lends fragrance - Sassafras - Vanilla - Nutmeq - Sage - Cloves having long since made redolent the wooden drawers. Long handled decorative wooden utensils hang on the back wall. Pieces of old Kitchen equipment, some puzzling, all fascinating, make a can - you - name - this collection. A mortar and Pestla, a box for carrying the Queen Bee c. 1820, a Sand Glass c. 1830. Among familiar items is a wooden Butter Scoop that was made by Gershom Leviness who was born in the house. The Dinner Boll is the very one rung by the Dederer Family for forty years.

The Butlers Pantry turns into an 18 century Bar. Tavern License 1790 is signed by Bichard Varick who served as Aide to Benedict Arnold at West Point. Later he became the first mayor of New York.



The doorsill beyond magically divides workaday hours from moments of luxurious pastime.

The formal Bining 1200m captures and returns beauty and olegance envisioned with the name Queen Anne.

A mahogany Banquet Table doubles the charm of its appointments by mirrored duplicates in reflected images. The Table, the tall graceful Candlesticks of silver and the antique bowl holding flowers come from England. All else is American.



The gleam of the dinner setting repeats in the fireplace at the far end of the room, repeats with the tuster of shining brass.

A large fire back with the tulips of its design as sprightly as when cast in a Pennsylvania foundry in 1764 intensifies the sheen of burnished brass. The large Andirons with a memorable Past are from the Searsdale home of Richard Morris.
The Dutch Ember Sleeper, designed for carrying hot coals, is a Hudson Valley find. The Ember Tongs claim 1780.

The mantelpiece painted gray brown is bright with color. A Tobacco Tar with "beehive" top is Dutch.
Taper in brass Candlesticks illumine 1690 portrait cartoons of William and Mary, King and Queen, that decorate rose water dishes.

The long wall space presents the dramatic setting for a maple Highboy made in Connecticut in 17.50. On either side delftware flower Pockets c. 17.50 and reflecting sconces adorn the wall.

Two serving Tables were also made in Connecticut.

One constructed of Cherry wood is shell carved.

On it a Punch Bowl of delfeware is surrounded by six silver beakers. The portrait above it, a Lady in Colonial dress of blue who might well have graced such a room. The work is attributed to Thomas Mc I worth.

Above the other side Table is a delicate pastal of late 18 Cantury by Thomas Bluget de Valdenuit. The hady beautiful in profile wears "Goya brown" her garment enlivened with a white sichu and white lace bonnet.

The artist served on the staff of the Marquisde Lafayette as cartographer and engraver. He worked at a studio in New York in 1797/8.

On the server stands a silver coffee service, reign of George II, and Pearlware plates.

The side Chairs, Queen Anne, made of maple with Spanish feat and painted black number ten. Six are from Connecticut, four from West-chaster County.

West windows overlook an expanse of rolling lawn shaded by trees grown old. The framed pictures make out of doors part of the room.

The outside door open onto a porch whence the view is unobstructed. The red brick floor is furnished in outdoor style as two undivided areas. The lounge section with gaily upholstered matching sofa and chairs the dining quarter with glass top table and chairs.

Return, to cross the Dining Room's third doorway.

Here the original front door, wood patterned with double crosses is relung. It measures 35"x 42" and stands ajar at the entrance to the Living Room.

1093

The Living Room bear lingering marks of Dutch tradition. In manor Days it was Munt property - their Carriage House that stood nearby.

Later, for a time, it howard the first Greenville fire Engine.

When the structure was moved from Mt. Foy Avenue and made the Living Room the fireplace wall was built.

The Living 1200m measures 20'x 30'.

The narrow summer beam, midway, supported by vertical posts remains, indicates original Dutch construction.

Knije blade style Andirons - Initials I.C.



furnishings not only depict Dutch influence that prevailed in early days but by intent include purchases of former Old World luxury that the trading ship could have brought to those shores.

Thus mingle



a Uhak carpet glowing with jewel like colors

a Highboy
of Curly Maple c. 1790

Folk Art by itinerant artists
portraits in pairs
13 rother and Sister
painted in 1862 by 1. H. Keely
of rlew Hampshire
a second pair
undated and unsigned



a pianoforte like one in the Victoria and Albert Muceum made in London by Augustus Lonkfeld a German

rulie Ruggles primly dressed in pantaloons painted in Connecticut c. 1840 listens to its muted bell like notes

a tall case Clock, a moon phase calendar Clock 8 feet 2 inches high ticks in time ~ the family heirloom was made in Kentucky by 12 obert and Alexander Fraser

a shoraton sof a

a Chippendale settee

an old Church banch

a Lowestoft Tea set of Chinese Export

Tea Kattle with the legendary Phoenix bird dates c. 1740

a large spoon of coin silver with initials PVC Pierre Van Cortlandt, from the Van Cortlandt manor House in Croton

table displays of many small treasures

each setting gay with Mrs. Smith's exquisite flower arrangements

120whitairs, upstairs - upstairs, downstairs regardless the times going up or down the Hall stair the beautiful arched window midway would stay once steps.

The landing view portrays the beauty and charm of the old front doorway. The landing window frames a view, a veiled view of the backyard seen as if screened through the diaphanous antique curtain.

13ut harten, 12liny (locum call from the upper Hall lest one mix the Highboy of maple which he owned and signed in 1814.



On top two large hatboxes still colorful in old wallpaper covaring are akin to the distant years.

Only a nod to the New York merchant painted on wood and don't dream of sitting on one of the Chippendale Chairs.

Haste on, for all rooms leading off the Hall on the second floor present countless varied glimpses of other days when darkness was brightened by candlelight.

The "Lajayatte" Room

maple beditead with pencil posts

canopy of crocket,

a reproduction of Deerfield net

coverlet of linsey-wookey

butternut color

reat pads made from a horse blanket

Polychrome Silhouette of Lafayette C. 1835

The West Room

maple bedstead with pencil posts

bed hangings and canopy
in printed blue and white

coverlet of linsey-wookey
dark blue

Old embroidery frame Large wooden Sea Chest 2 Windsor Arm Chairs + 1 Side Chair Owned by 12 ichard Morris







The Master 13edroom

Woodwork deep blue
Maple beds

Moolen bedspreads

embroidered by Deborah Kichards 1810

2 Tole sconces

4 Stat back Arm Chairs with Mushroom terminals Portrait - The Hasbrouck 13rothers Civil War Period

Painting - The Martling House that stood in Tarrytown whose brightly lighted windows shine no more save here

13hua Flower China Bowl ming Dynastyc. 1368 The oldest room on the second floor once two rooms runs the width of the original house. Made immediately distinctive by its three small windows set with squared glass panes under a low slanted drop cailing it becomes

The Muxeum Room

red quilts made of English chintz in the savantean hundreds, so timeless and charming with partridges amongleafy trees

a hanging Wall Box of Pine

a red jacket with reejem of brown velvet and pewter buttons worn by a pre-Revolutionary militiamen of Connecticut hangs beside an old rifle



The fireplace retains utmost simplicity. Its rare Indian irons stand resolutely and with store gaze confront keepsakes, relies on the hearthstone from the culture that dispossessed them ~

an old bootjack
a pair of equare toed choes
dainty kid slippers
silk stockings
a homemade candle stand
a man's flame stitched pocketbook
Continental money
a slat back fireside chair

Elsawhere in the room

tous of clay or papier maché a candle box a candle snuffer a racquard coverlet rent receipts given tenants of vivilips burg Manor mementos of the Cartwright family one time neighbors — copybooks from Mary's school days and George Cartwright's buckskin breeches "iucke he Road" Map No 11 made at the Command of Washington by his Cartographer General Robert Erskine to aid movement of troops to White Vlaims a Child's dress made of old linear copied by Mrs. (mith from one at Winterthur antique shaving glass a shockorn, 1612, oldest dated piece in the house

Outside the grounds rival, yet are the foil for the old house wherein not a room loses touch with the Past.

Against the hill, beside the rocky ridge of the high road stands the Slave House believed to be one of two remaining in Westchester.

The stone and frame structure said at one time to have housed eight slaves is furnished again in the manner of its day.

The latch string is out, that proverbial welcome.

The overhead floor of loft quarters entered by the door on the upper level is removed.

Rafters arch the ceiling. Handmade nails show in the beams.

Bay is ended.



"ine large Wool Wheel bearing the trademark "i. Kipp" stands idle against the sparkling whitewashed wall.

A 13 irch 13 room carved from one stick leans lazily by the hearth.

A small table is set with a loaf of bread, a wedge of cheese, pewter plates, old knives and two type forks, set as if awaiting a visit of slaves from the farm up the road.



From the pale of its Cabin days remain relies that Time turned into startling reminders of reality.

a Bill of Sale signed by 12hilip Van Horne 7 December 1751

for a Slave girl mary and her Child for £ 68

to Tokeph Tompkink who owned the farm adjoining
a Census of Slaves made by Tokeph Horton in 1755

12 leas for Freedom
a Cameo of a Slave in Chains by Tokiah Wedgwood
Manumission Edict Tuly 4, 1827

Outside, as of old, is a lone planting - a Hop Vine climbs a pole.

The Kitchen yard is the setting for an Herb Garden,

## An Antique Garden.



A wide walk frames thriving clumps of green and gray. A walkway divides the culinary bed of savory herbs from the decorative bed of fragrant varieties.

midway of the crosswalk a low stump fashions a padestal for a Sundial whose guomen casts its shadow marking sunny hours.

A border of harbs in window box beds outlines the outermost edge.

(tepping stones make an intimate pathway amid an array of plantings which include artemesia, santalina, English wy, woolly gray lamb's ears, sweet woodruff and calendula.

In another group are parkley, lage, rolemany, thyme, chivel, tarragon, oregano, burnet, lovage, bacil and mint.

Lavander, rue, johnny-jump-up q.r.o-w-i-n-q! All evoka nostalqia for Old World Gardans from whence they come.

13ut, walking away thoughts turn reverently homeward as one follows the Kitchen path laid with stones from the farm home of Nathan Hale.

in Sheffield in old England and the Oak Chest in which George Cartwright brought them to America turn a Shed built in 1871 into a Tool House.

The display of Took typical of ones used by Colonial Craftsmen features more than 200 pieces. Old fashioned planes, hammers, chisels, files, drills and knives arranged in graduated sizes are shiny bright kept in perfect state of preservation.

Flags of Revolutionary days add to once upon a time.





The Grand Union Flag

the flag Pole Green.
One a two-pounder
made in Germantown
in 1776 for Anthony Wayne,
Carronade Bulldog Smacker,
the other, was made in
falkirk, Scotland C.1781
at the Carron Tron Works
for the British Navy.

Against the high sence of upright pickets large size Clags commemorate moments of history. Displayed — a replica of the White Plains Battle flag, the first Stars and Stripes a frayed banner with 13 Stars in alternate rows of three and two, and the flag with the seal of the Town of Greenburgh designed by Frank MacGregor Smith when Town Historian.

Several gravestones rescued from the Churchyard of the first Greenville Church lean against on old stone wall. The beauty of the wall rated mention by Robert Morris in the Deed given by him to I case seely 8, Tune 1801. He describes as the North bound "a hand some stone wall where it joins the land deeded by 12 obert Morris to Toseph Leviness."

The very stones that have endured generation after generation ask the question who is there, what is there "that doesn't love a wall?"

A path beyond an open gateway in the stone wall crosses a Vicnic Ground to an old Barn now dignified by the name Horticultural Hall. The 13 arm is completely transformed. From the beams in decorative rows herbs hangto dry. Colorful Tapanece prints reproduced on rice paper picture the plants in bloom.

selected pages from a viderot encyclopedia show early farming utancile here brought to life by artistry of display.

a long handled rake a wooden shovel a cickle wool shoars wooden Maple Sugar molds wooden trays Well hook carvad bird decoys watering can a Copper Watering can a cucumber (traightener a barrel fashioned from a tree trunk backets large + small plain + fancy an Ox yoke Cooper's took Conectoga Wagon jack snow shovel 16aw Garden 13rint Sunflower Kew Garden Print Artichoke large green glass bottle

18 Century Engravings



Not a straw remains to be found in the haymow. There now are stored other old utansils.

a Cradle for harvesting grain

a flax wheel for spinning

a wooden snow shovel

a "frow" for splitting shingles

a shoemaker's last

a Cheece prece

hoes

rakes

saddle bags

And more, all are ready on cue to re-enact remembered role; from days of yore.

The old Well on the front lawn is about thirty feet deep.

It one time long sweep is no more, but the old caken bucket hangs in place, restored when its pieces sound lying at the bottom of the Well were retrieved.


Now housed in a latticed framework, the old Wall stands like a sentinel, is first to welcome the visitor, last to bid farewell.



From tree top height the wooden butch Weathercock of red perched on the gable of the original trig little house sees the visitor disappear from sight.

He the first to waken with the dawn, hails each new day, resumes his watch up and down Old Army Road.

Chanticleer, betwist and between 1'ext and future, responding ever to winds of Time, keep your vigil.



## **INDEX OF FAMILY NAMES**

This is an index of family names of Scarsdale residents, sojourners and others associated with its history. The number following each name is the page of its first appearance. The spelling of some names changed with the passing years or within the family. Each change in spelling is treated as a new entry.

Abramson 1027	Baldwin 918	Blackmore 813	Bromley 641
Ackerman 563	Bannerman 924	Blanchard 375	Bronson 611
Adams 201	Barker 78	Blanck 742	Brooks 169
Addams 300	Barlowe 74	Blank 700	Brower 353
Adriance 602	Barnard 544	Bleeker 98	Brown 60
Alexander 92	Barns 67	Bloodgood 31	Bruen 540
Allair 97	Barringer 997	Bloomer 56	Bruggemann 592
Allan 236	Barrington 220	Blumer 437	Brunberg 985
Allen 220	Barry 540	Boardingham 809	Brundage 490
Aller 741	Barnette 803	Boda 551	Brundrige 545
Allgood 741	Bartlett 737	Boht 912	Brush 521
Alliston 544	Barton 50	Boid 281	Buckbee 927
Alsop 281	Bates 297	Boidace 281	Budd 29
Alstyne 540	Batstone 1050	Bonat 150	Buds 150
Amory 627	Baugnioux 11	Boncker 321	Burling 87
Anderson 11	Baxtry 546	Boniface 923	Burnet 130
Angevine 102	Bayles 123	Bonker 194	Burnett 92
Andrews 1046	Baylis 97	Bonnet 128	Burpo 565
Anjevine 545	Beach 327	Borden 924	Burr 227
Archer 540	Beattie 649	Boston 749	Burt 977
Armbruster 625	Bedell 629	Bouton 720	Burtis 690
Arnold 467	Bagnall 703	Bovee 465	Burton 1084
Arrowsmith 750	Bell 918	Bowne 111	Butcher 542
Ashfield 99	Belsha 123	Boyd 123	Butler 52
Astor 195	Benedict 299	Boynton 1062	Byrne 742
Atherton 542	Bennett 466	Brady 706	Cadle 242
Atterbury 605	Benson 76	Brambach 923	Campbell 177
Atwater 1077	Berian 34	Branden 177	Cahan 769
Atwood 26	Berke 541	Brasher 158	Calabrese 1056
Autenrieth 592	Berle 1077	Brehm 806	Callagan 742
Avery 123	Berry 704	Brenan 806	Callahan 649
Babcock 1082	Besly 133	Brent 219	Callan 699
Bache 327	Betcham 547	Brewster 752	Camman 745
Badeau 146	Bethell 923	Breuno 898	Cammann 606
Baer 746	Billings 150	Bridd 97	Canby 71
Bailey 242	Bingham 27	Bridges 365	Cannon 605
Baites 436	Binns 708	Briggs 1046	Carhartt 96
Bajak 930	Birdsall 118	Britt 648	Carle 747
Baker 520	Blache 705	Britton 750	Carlock 596
20101	2		2.2.202.2

Carmer 375	Clussha 150	Crosby 617	De Voo 75
Carpenter 30	Cock 208	Crowell 521	De Vouw 267
Carrett 925	Coffin 498	Cruger 141	Dibble 268
Carson 231	Coggeshall 298	Crumpton 151	Dickinson 1076
Carstensen 904	Coill 803	Cudnard 201	Dike 542
Cartoun 927	Coldin 53	Cudner 297	Disbrow 97
Cartwright 1098	Coleman 363	Cudney 36	Dixon 534
Cary 150	Coles 122	Cuer 51	Dobbs 262
Casewell 546	Collett 924	Culver 808	Dobs 587
Cassibey 900	Collier 15	Currie 1050	Donellan 923
Castairs 123	Colmont 1062	Curtis 711	Donino 931
Castello 742	Colvin 466	Cushman 568	Donnelly 743
			•
Causton 118	Colyer 267	Cutham 547	Donop 169
Cauvin 1062	Comb 163	Cypher 807	Donovan 262
Caywood 591	Comings 822	Daigon 750	Doughty 133
Cazanas 764	Compton 198	Dalton 943	Doury 743
Celly 150	Comuti 995	Dan 163	Dowd 807
Chaddardon 56	Conecter 150	Dana 870	Dowing 343
Chafftelli 988	Conkling 206	Daniels 805	Downing 151
Chalmers 1076	Conlon 700	Dann 510	Downs 11
Chang 1062	Connaughton 1033	Danzey 802	Drake 39
Chaplin 1064	Connelly 749	Darby 437	Draper 1062
Chapman 234	Converse 923	Daum 983	Drewry 807
Chard 998	Cook 706	Davis 123	Driscoll 1063
Charles II 88	Cooke 19	Day 11	Droilhet 11
Chatterson 123	Coolidge 793	Deacon 569	Duaty 541
Chatterton 507	Coon 141	Deal 151	Ducoupray 934
Chear 547	Cooper 136	Dean 118	Duer 508
Chenery 1037	Corbet 705	De Cay 300	Duffy 807
Cherbuliez 1012	Cornel 84	Decker 236	Dumas 929
Cherry 316	Cornell 87	Dederer 515	Dunaway 338
Chisari 988	Corwell 84	Deegan 744	Duncan 363
Cholwell 26	Corson 794	De Kay 304	Dunham 923
Christianson 751	Coslo 916	De Lancey 73	
	Cosmus 1084	Delafield 904	Dunlap 151
Christie 924			Dunning 675
Church 381	Cotler 987	Delevan 508	Durand 1050
Churchill 123	Couzens 1074	Del Gaudio 930	Durka 806
Clancy 527	Cozens 26	De Laurenliis 1065	Dusenberry 338
Clapp 118	Crabb 151	De Long 609	Dutcher 924
Clark 42	Craig 750	Denies 80	Dykman 786
Clarke 51	Crane 99	Denn 98	Eastman 925
Clarkson 26	Crary 1082	De Peyster 26	Eaton 707
Cleator 31	Crawford 61	De Raet 18	Ebener 814
Clerinion 751	Cree 541	Dering 401	Egan 685
Clift 557	Crompton 201	De Sola Pool 1066	Edmondes 219
Clinton 221	Cromwall 118	De Veau 75	Ellinghouse 926
Clowes 43	Cromwell 218	DeVoe 55	Ellis 719
			/ 2/

Elsworth 872	Flinn 803	Gee 48	Hackett 213
Embree 281	Flint 730	George III 88	Hadden 48
	Florence 475	Gerretse 375	
Engel 997			Hading 97
English 700	Flueides 151	Gerti 979	Hagan 151
Erskine 114	Flynn 699	Gibb 111	Hagherty 749
Erwin 738	Fogg 926	Gidney 33	Haickson 805
Esler 747	Ford 629	Gilbert 700	Haight 89
			T .
Ettinger 944	Forginson 59	Gilooley 709	Hail 742
Etzel 927	Foringtone 808	Gilgun 802	Hains 151
Evans 606	Forkill 745	Gilhuey 807	Haliburton 650
Faile 371	Forster 29	Gilluly 806	Hall 505
Failes 566	Foster 90	Ginsberg 988	
			Halsey 730
Falconer 151	Foulke 540	Gionto 1056	Halstead 118
Falkoneer 151	Fountain 373	Glacius 894	Hamilton 92
Fallain 750	Fowler 29	Glacking 804	Hammer 598
Fanning 65	Fox 168	Glaklin 747	Hampton 99
Farley 780	Frank 1064	Glauson 803	Hancock 160
•			
Farnham 988	Franklin 96	Glover 166	Hankels 27
Farrell 744	Franz 522	Gnatzy 995	Hansen 948
Farrington 111	Fredericks 898	Goldman 987	Hardie 989
Farwell 593	Freeland 236	Goldsmidt 627	Harriot 347
Faucott 11	French 26	Goldsmidth 627	
			Harris 176
Feake 127	Frey 706	Goldsmith 1011	Harrison 233
Feeley 894	Frieder 980	Goldwyn 1061	Harsen 269
Feindel 926	Fuller 525	Gomine 929	Hartman 242
Feldman 861	Furlong 751	Goodeve 925	Harvie 236
Fell 545	Fusman 151	Gordon 1062	Harwood 744
Fenno 171	Fusten 151	Gorman 802	Haskell 428
Ferdon 927	Gaffney 743	Gough 744	Haslet 169
Fergusson 236	Gaines 177	Gover 934	Hatfield 59
Fferris 83	Gains 920	Gowdy 987	Haubold 522
Ffowler 18	Gale 113	Graff 896	Haviland 96
Field 27	Gallatin 608	Graham 163	Hawbott 587
Finlay 634	Gallaudel 774	Grant 964	Hawes 676
Finning 747	Galloway 709	Grassi 924	Hawthorne 749
Fish 213	Gandal 551	Gray 11	Hawxhurst 419
Fisher 53	Gardner 744	Green 166	Hayes 831
			•
Fitch 613	Garvis 589	Griffen 302	Hayns 122
Fiths 808	Garner 242	Griffin 31	Hays 163
Fitzpatrick 703		Cristada 024	Hazen 221
Five 1078	Garniss 242	Gristede 924	TREECH
	Garrison 1067	Groves 11	Headon 123
Flammer 566	Garrison 1067 Gass 1076	Groves	Headon       123         Health       653
Flammer         566           Flanagan         804	Garrison       1067         Gass       1076         Gaw       997	Groves	Headon       123         Health       653         Heath       170
Flammer       566         Flanagan       804         Flandrea       113	Garrison 1067 Gass 1076	Groves	Headon       123         Health       653         Heath       170         Heathcote       4
Flammer         566           Flanagan         804	Garrison       1067         Gass       1076         Gaw       997	Groves	Headon       123         Health       653         Heath       170
Flammer       566         Flanagan       804         Flandrea       113         Flandreau       436	Garrison       1067         Gass       1076         Gaw       997         Gaylor       890         Gayner       744	Groves       11         Guernsey       924         Guines       704         Guion       631         Gunion       51	Headon       123         Health       653         Heath       170         Heathcote       4         Heaton       920
Flammer       566         Flanagan       804         Flandrea       113	Garrison       1067         Gass       1076         Gaw       997         Gaylor       890	Groves       11         Guernsey       924         Guines       704         Guion       631	Headon       123         Health       653         Heath       170         Heathcote       4

Heill 987	Hurley 152	Kim 931	Lennon 803
Heitler 1020	Hurst 798	King 101	Lenox 516
Heitmann 926	Hustes 123	Kingsbury 925	Lent 542
		_ ·	
Hellman 925	Hyat 51	Kinsey 99	Le Perchant 976
Hendrickson 629	Hyatt 538	Kirkbride 597	Leviness 552
Hening 700	Hyde 711	Klaer 997	Levinis 541
Hennifield 813	Ingalls 925	Kling 924	Levy 391
Henning 541	Innes 924	Klurich 745	Liebschner 525
Henwood 360	Ireland 599	Knap 30	Lightstone 988
Herriott 197	Irish 906	Kniffen 152	Linville 1077
Herrmann 983	Irving 977	Knight 27	Liotti 1078
Herter 894	Iselin 729	Knighton 598	Littman 1066
		9	
Hialls 34	Jackson 749	Kogh 522	Livingston 99
Hicks 100	Jacobs 597	Koon 627	Lochte 810
Higgins 544	James 123	Kops 927	Lockwood 122
Hill 48	Jamison 41	Krohn 840	Lococo 1062
Hillard 748	Jarvis 356		
	_	Krout 925	Logan 591
Hilliker 551	Jay 158	Kuman 699	Long 707
Hitchcock 597	Jenkins 460	Kunjefsel 710	Looram 773
Hoban 807	Jenny 577	La Blanche 219	Lord 1084
Hobard 158	Jeremio 900	Lakin 923	Lorillard 600
		_	
Hodges 1077	Jewet 393	Lamb 530	Losee 353
Hoff 1078	Johnson 561	Lampros 1062	Louks 706
Hoit 40	Johnston 27	Lancaster 83	Loutzil 706
Holbrooke 749	Josling 810	Landirin 445	Lovelace 7
Holden 83	Judge 281	Lane 146	
			Loveridge 980
Holms 80	Juel 177	Lang 540	Luango 943
Holt 130	Karver 803	Lange 1035	Luary 703
Hompe 747	Kaset 900	Lanier 613	Lucus 805
Hook 90	Kaufman 937	Lapp 810	Ludlo 542
Hooley 924	Kay 746	Latten 639	Ludlow 490
· ·			
Horsey 219	Keany 705	Lattin 639	Ludlum 600
Horton 87	Keamey 329	Laughlin 516	Lundmark 947
Hosier 122	Keeley 750	Lauzun 509	Lurting 26
Howard 669	Keife 5	Law 802	Lusk 1084
Howe 166	Keith 539	Lawranc 57	
			Lustenberger 927
Howell 363	Kelland 88	Lawrence 528	Lydenberg 27
Hoyendorf 983	Kellog 411	Lazzara 524	Lynch 113
Hubbs 281	Kelly 680	Leavitt 242	Lyon 129
Hudson 745	Kanecott 123	Le Baron 576	Mabie 929
	Kennicutt 510		
Huggeford 738		Lederer 608	Mabin 703
Hugon 219	Kensey 92	Lee 15	MacKaroy 706
Huldrum 1047	Kent 246	Lees 569	Macfarland 101
Hull 141	Kerr 995	Le Furge 394	Mackferlin 101
Humes 635	Kervin 748	Lefurgy 298	Magfarling 79
Hunt 83	Ketcham 455		
		Leggo 779	Magire 544
Hunter 510	Ketchum 452	Lehrman 995	Maher 745

Maitland 232	Meredith 750	Nestler 934	Peterson 411
Malcolm 171	Merrill 169	Netter 236	Petscher 988
	Merit 97	Newman 163	Pfeiffer 793
Mallaby 342		-	
Malone 705	Merritt 108	Newlin 1076	Pforzheimer 1012
Mann 428	Merry 579	Newport 711	Philips 692
Mapes 924	Michanowsky 1072	Niclos 544	Philipse 58
Marcellin 530	Michelson 213	Nicoles 89	Phinney 635
	Milan 898	Nicoll	
Marselis 249			Piazza 1057
Marshall 147	Milk 527	Niles 964	Pickford 1062
Mathews 26	Mill 543	Nugent 1061	Pierce 730
Matthews 123	Miller 163	Oakley 163	Pierson 1057
Maurend 123	Mills 31	Obrey 680	Pine 61
-	•		
McArdle 144	Minch 908	O'Brien 706	Pinhorn 89
McCabe 515	Minelli 1064	Obry 898	Pinkney 52
McClintock 1003	Minthorne 188	O'Donnell 743	Pitt 941
McClure 613	Mitchell 691	Ogden 611	Platt 163
McCracken 925	Mompesson 89	Ogilby 18	Pleuthner 607
McCready 640	Monson 1082	Oliver 803	Popham 75
McDermott 401	Montgomery 465	Olsin 700	Poppleton 365
McDonald 167	Moore 610	Olsson 569	Potter 605
McDougall 169	More 610	Onderdonk 342	Powell 811
McFarlam 101	Morgan 298	O'Neil 807	Prior 281
	Moreland 65	Ornstein 987	
McGehan 700			Puglia 900
McGewan 699	Morrall 101	O'Rorke 742	Purdy 15
McGowen 744	Morrell 189	Osbrey 559	Purser 521
McGown 249	Morris 94	Osbry 173	Putnam 526
McGrath 552	Morrow 900	Ottinger 925	Quigly 700
McGregor 1030	Morse 805	Otto 923	Quimby 933
McHidden 465		Packwood 391	
	Morton 1035	_ ·	Quinby 83
McIlvaine 16	Mott 15	Palmer 57	Quincy 681
McKenny 743	Mowar 910	Park 759	Raferty 805
McKernan 1057	Mowatt 329	Parmelee 532	Raffan 743
McKune 680	Mulchay 803	Parnell 948	Raill 888
McMahon 705	Mulhall 742	Parsons 7	Rall 168
McManas 742	Mullin 545	Passavant 764	Rankin 925
McMann 703	Mullinex 83	Patrick 791	Ravaux 146
McMurray 544	Mullington 19	Patterson 593	Raymant 199
McNally 703	Mumper 926	Paul 997	Rayner 745
McNeil 749	Munzing 747	Paulding 526	Read 166
	-		
McNulty 262	Murray 93	Paulet 219	Reddock 153
McVickar 934	Munro 239	Peasley 69	Redner 465
Mead 292	Munroe 241	Peck 739	Reed 130
Meay 541	Neally	Pell 77	Reid 99
Meighan 742	Neary 745	Penhorne 89	Regan 743
	-		
Meigs 342	Neilson 88	Penior 33	Renier 886
Mellon 11	Nelson 31	Perrine 748	Reynal 760
Mercer 604	Nestell 465	Perry 329	Reynolds 188

Rhoads 20	Sandiland 236	Shute 74	Stowe 595
Rich 201	Sanford 743	Sicard 145	Strada 948
Richards 447	Saxon 700	Silverstone 1069	Strang 649
Richbell 5	Saxton 47	Sillack 610	Stromberg 927
Ridau 703	Scharf 99	Simcoe 508	Stubling 890
Rider 13	Schenck 18	Simmons 510	Stumbler 324
Rily 544	Schereman 153	Simms 546	Sturdeson 153
Risher 391	Schiereman 153	Singleton 793	Sturdysan 153
Ritzema 169	Schilling 892	Sjostorm 979	Sudaka 926
Rivington 130	Schling 927	Skidmore 742	Sullivan 699
Roake 709	Schramme 680	Slater 26	Suse 793
Roberto 750	Schufferdecker 768	Slidell 242	Sutherland 928
Robertson 736	Schultze 983	Slocum 1096	Sutter 18
Robinson 133	Schumaker 772	Slossen 367	Sutton 97
	Schureman 79	Smallshanks 123	Suydam 693
Robjent 810		Smallwood 169	•
Rochette 749	Schurman 305		Swain 772
Rock 708	Schuttler 927	Smith	Swartz 741
Rodes 646	Schwarzhaupt 926	Smyth	Sweet 596
Rodman 85	Scofield 747	Sniffen 153	Swift 605
Roe 201	Scott 100	Snyder 184	Sykes 794
Rogers 74	Scureman 153	Sobol 1078	Syms 20
Rongy 861	Seacor 545	Soliss 306	Szaniawski 924
Roods 30	Seaman 277	Sondheim 898	Taimar 545
Rooney 751	Secor 122	Sone 761	Talbot 699
Roosevelt 1064	Secord 138	Space 703	Tartaglia 900
Rorke 744	Sedgwick 596	Spaulding 706	Taubin 938
Rosch 169	Seeny 748	Speed 18	Taylor 35
Rosebach 810	Sellars 936	Spellman 802	Templeton 925
Roseff 769	Seney 726	Spencer 168	Ten Broeck 183
Rosell 667	Serengham 697	Sprague 894	Teodorvic 995
Rosella 692	Seymour 299	Spring 47	Theall 320
Rothschild 926	Shamsson 123	Stanton 34	Thectla 39
Rouse 709	Sharpe 528	Starkweather 925	Themble 329
Row 123	Shaw 709	Starnen 926	Thomas 81
Rowsley 672	Shay 153	Steenwyck 88	Thorn 163
Roys 927	Sheldon 510	Steese 918	Thorne 1006
Rudland 920	Shepard 768	Stein 1011	Timans 709
Ruggles 1097	Shephard 166	Steuben 221	Titus 259
Ruschen 153	Shepherd 526	Steuman 918	Tobin 709
Rushton 153	Sherbrooke 326	Stevens 99	Todd 153
Rusten 153	Sheridan 790	Stevenson 39	Tode 153
Ruston 153	Sherwood 434	Stiles 725	Tomkins 31
Rutherford 99	Shields 281	Stiner 900	Tompkins 36
Ryer 808	Shoemaker 930	Stingwater 745	Tonsend 90
Sackett 755	Sholly 541	Stinso 892	Tooker 556
	Shotwell 401	Storm 995	Toomey 943
Salmon 11			
Samson 697	Shoup 708	Storms 113	Torrence 556

Townsend 60	Vogel 523	Wilgus 983
Trappell 246	Voris 563	Willard 924
Travese 36	Vruyn 269	Willet 43
Travis 356	Wachsman 925	William III 13
Travise 513	Wade 703	Williams 96
Traviss 542	Waldo 979	Willis 522
Tredwell 179	Wallers 26	Willmer 793
Treupel 729	Wallin 997	Wilsey 76
Trivet 219	Wallis 142	Wilson 902
Trott 764	Walsh 803	Win 29
Tryon 65	Walton 235	Winans 591
Tuft 607	Wand 177	Wincott 869
Turcott 996	Wanser 209	Windmill 1009
Turner 445	Ward 72	Winfield 745
Turstin 219	Waring 202	Winn 30
Twining 1036	Washburn 383	Wofford 926
Tyler 629	Washington 164	Wolf 541
Ughetta 928	Waters 742	Woodmancie 389
Ulhman 742	Watson 411	Woods 62
Ulman 810	Watt 761	Woodworth 768
Underhill 118	Webb 128	Wooll 123
Vail 52	Webber 180	Wrede 699
Vaile 416	Webster 636	Wright 483
Valentine 356	Wedgwood 1100	Wyllys 99
Van Allen 236	Weed 299	Wynkoop 926
Van Cortlandt 91	Weinberg 979	Yates 158
Van Horne 1100	Weinraub 1012	Yeaker 841
Van Name 925	Weise 806	Yeoford 220
Van Norden 923	Weldon 806	Yerick 523
Van Pelt	Wems 53	Yerks 699
Vanschoorehaven873	Wessels 989 Wessels 47	Yolen 1067
Van Tassel 1012	Wessels	Young
Van Wart 445	Whalen 709	Youngs 153 Zuckerman 680
Varian 75	Wheeler 604	Zyve-Hertz 1076
Varick 1091	Whelon 749	Zyve-Heitz 10/0
Varton 227	Whistler 581	
Veasey 16	White 129	
Veith 1012	Whittingham 576	
Vendermak 805	Whitmore 153	
Venredem 99	Whitney 650	
Verplanck 629	Whittemore 924	
Vestine 542	Wiggins 546	
Viand 706	Wilber 925	
Villepontoaux 11	Wildey 452	
Vincent 511	Wiles 629	
Vimie 924	Wiley 403	
,	100	